
Landscaping General Arrangement









BUSCONNECTS DUBLIN CORE BUS CORRIDORS INFRASTRUCTURE WO

BRAY TO CITY CENTRE CORE BUS CORRIDOR SCHEME

LANDSCAPING DESIGN

DRAWING SERIES DESCRIPTION


DRAWING SERIES NUMBER(S)

BCIDB-JAC-ENV_IX-0013_XX_00-DR-LL-0001 BCIDB-JAC-ENV_KP-0013_XX_00-DR-LL-0001 BCIDB-JAC-ENV_LA-0013_XX_00-DR-LL-0001 to 0054 BRAY TO CITY CENTRE CORE BUS CORRIDOR SCHEME. LANDSCAPING DESIGN. COVER SHEET BRAY TO CITY CENTRE CORE BUS CORRIDOR SCHEME, LANDSCAPING DESIGN, KEY PLAN BRAY TO CITY CENTRE CORE BUS CORRIDOR SCHEME, LANDSCAPING DESIGN

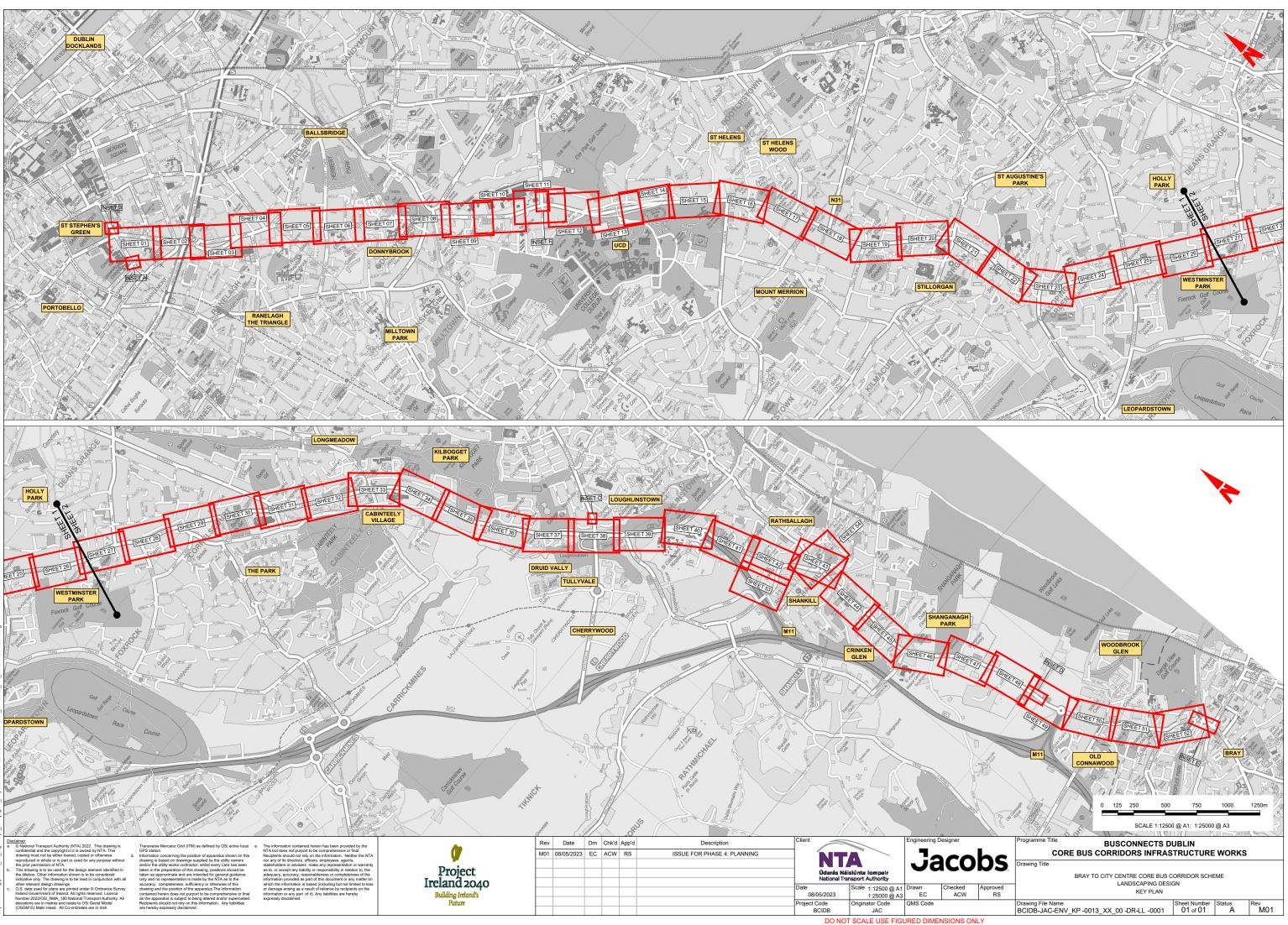


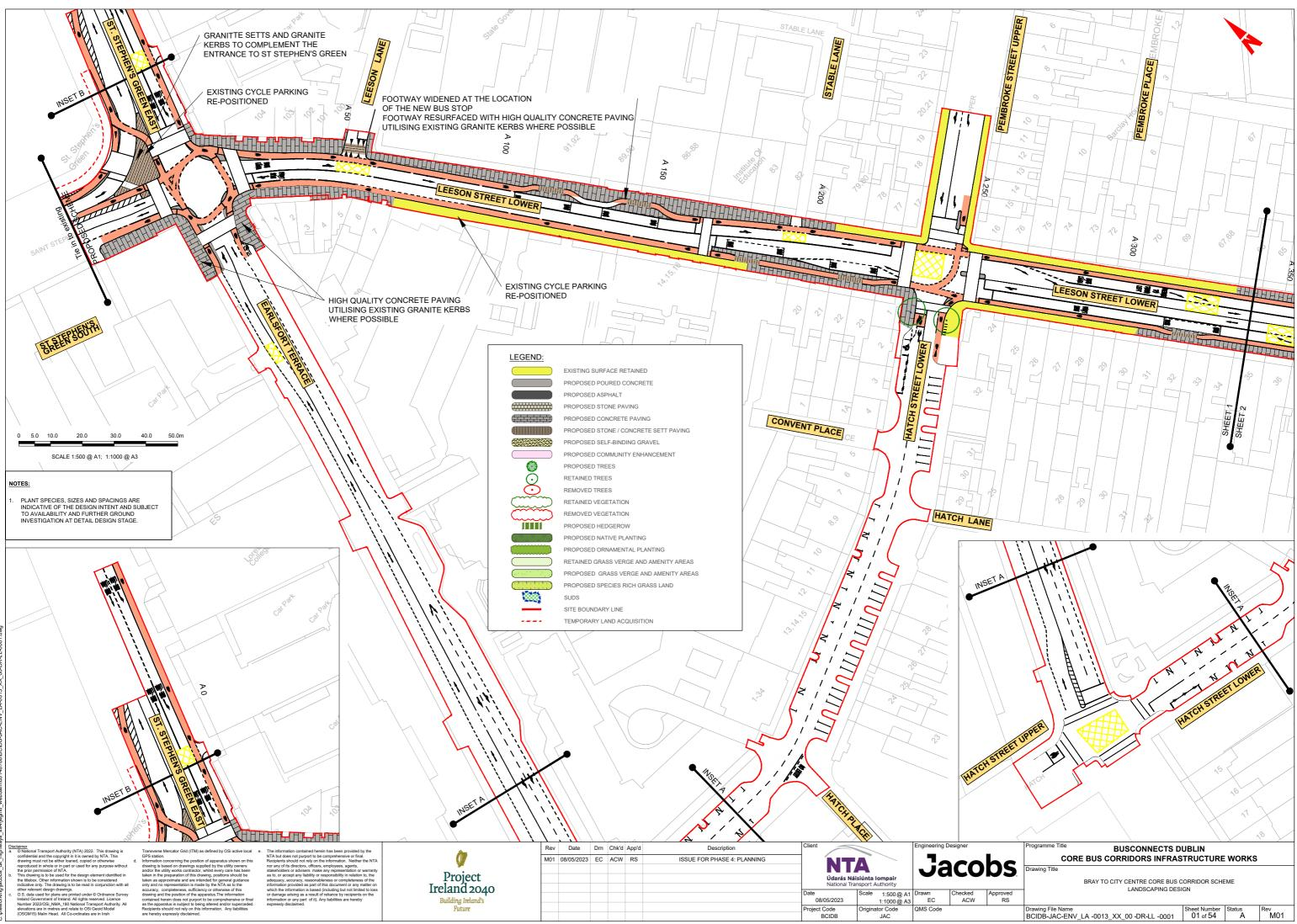
Ø
Project Ireland 2040
Building Ireland's Puture

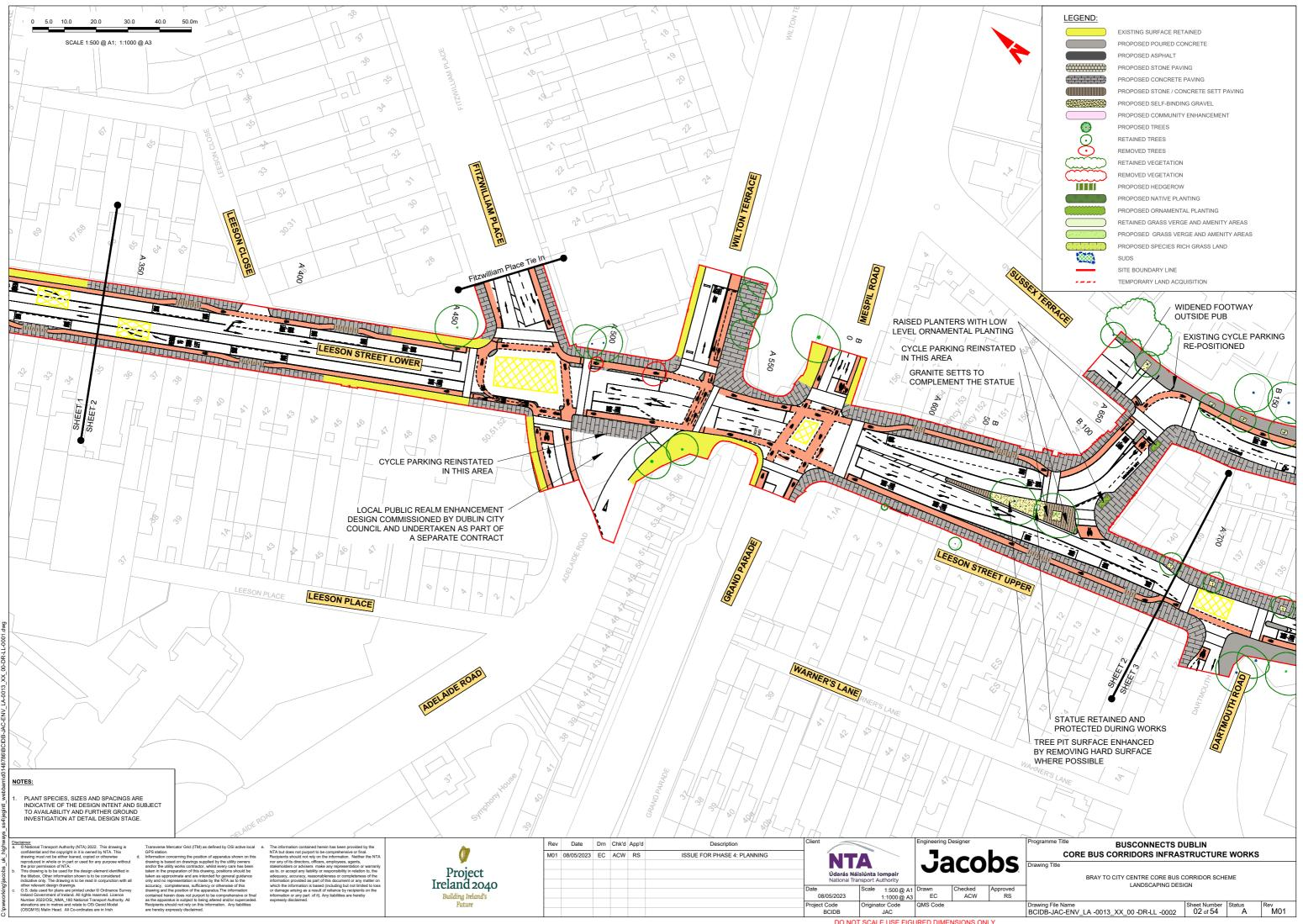
Rev	Date	Drn	Chk'd	App'd	Description	Client	
M01	08/05/2023	EC	ACW	RS	ISSUE FOR PHASE 4: PLANNING		NT
							Údarás Néis National Tran
						Date 08/	05/2023
						Project (Code

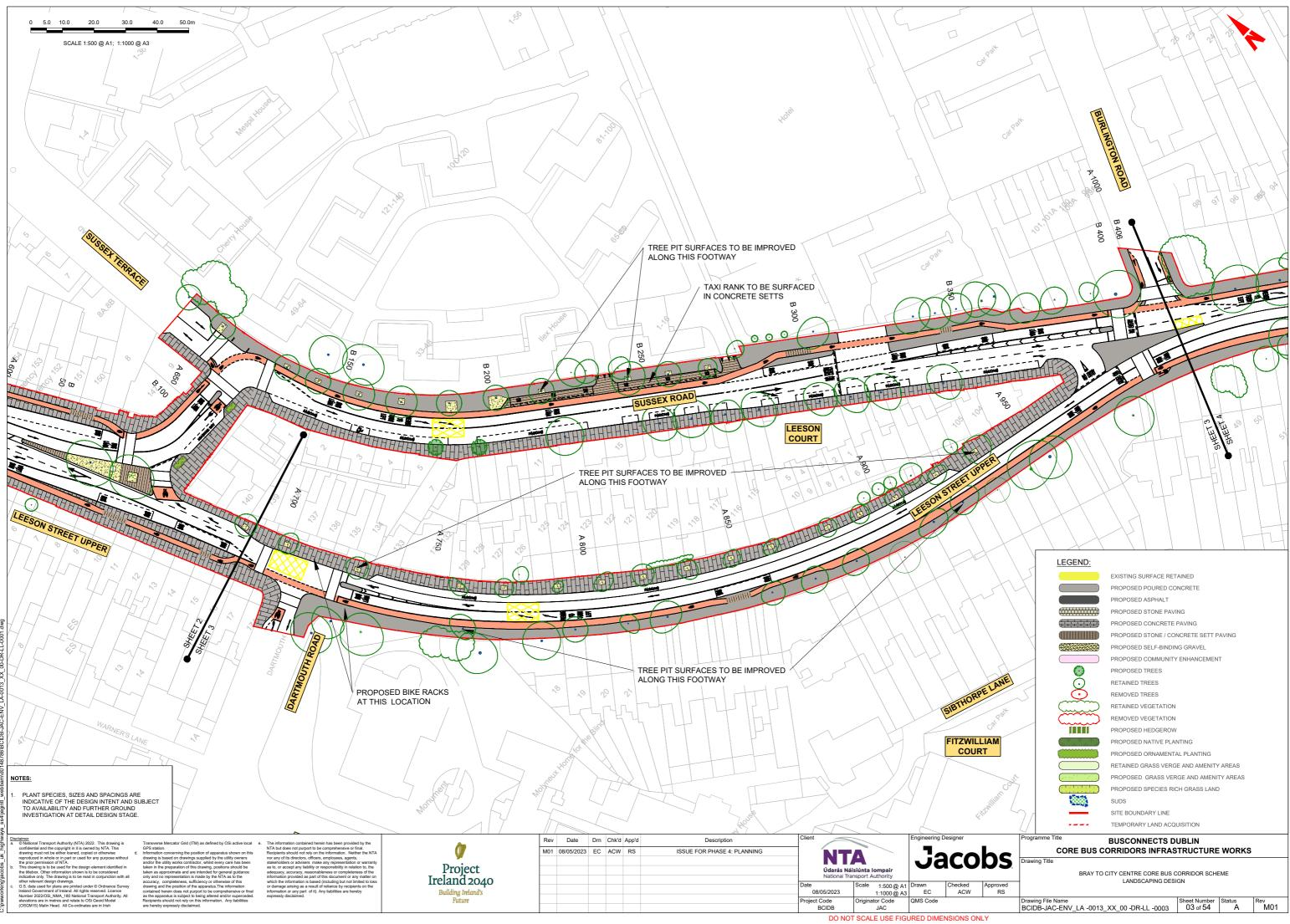


_	
	DS
U	
North Second	
R	
30	
S	
Z E	
Mulit	OPRE'S CHANNEL
(<u>A</u>
	٥ ٥
	9
	API
	2
<i>თ</i> ,	
7	Programme Title BUSCONNECTS DUBLIN
bs	CORE BUS CORRIDORS INFRASTRUCTURE WORKS
Approved	BRAY TO CITY CENTRE CORE BUS CORRIDOR SCHEME LANDSCAPING DESIGN
RS	COVER SHEET Drawing File Name Sheet Number Status Rev BCIDB-JAC-ENV_IX -0013_XX_00 -DR-LL -0001 01 of 01 A M01

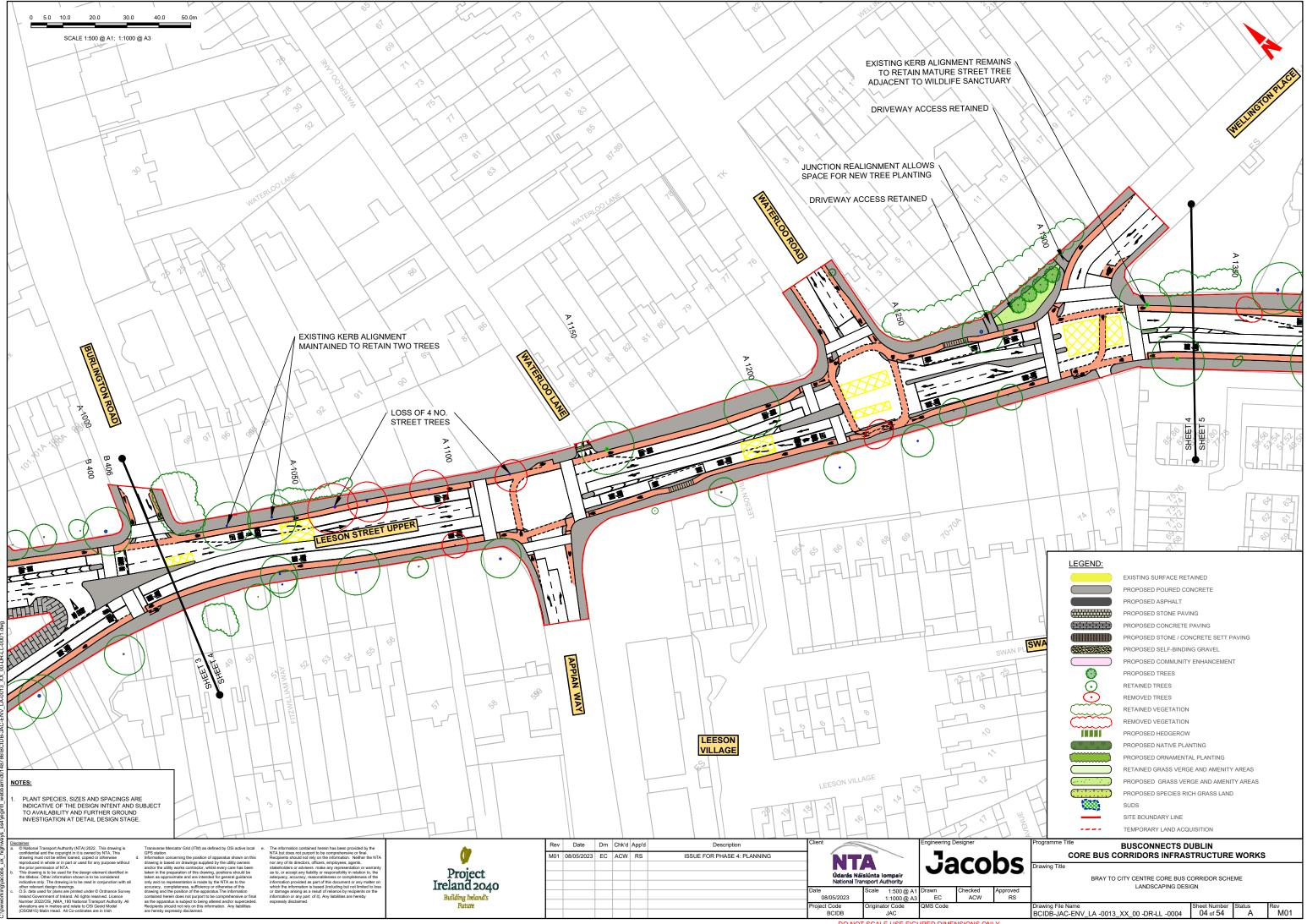


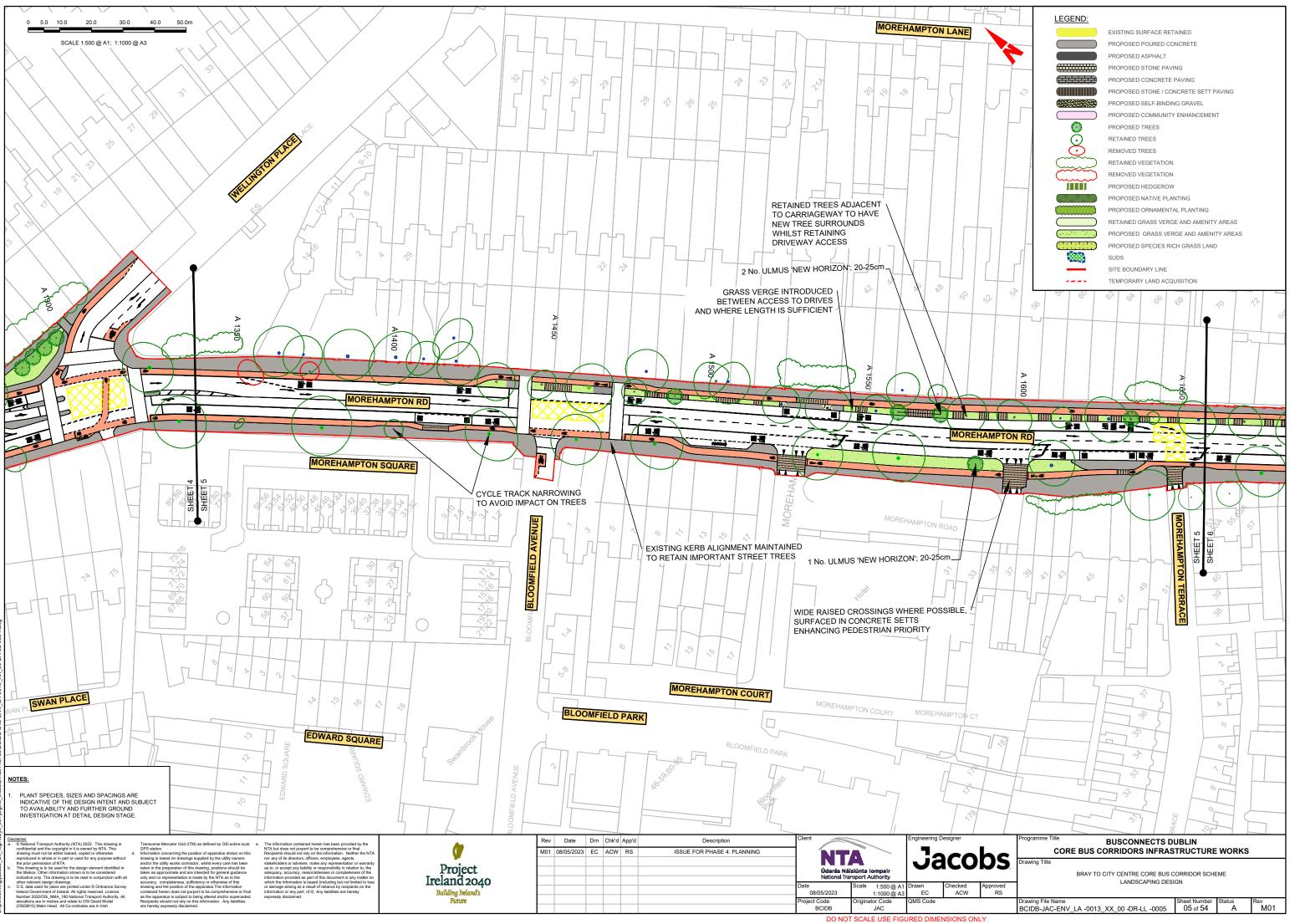


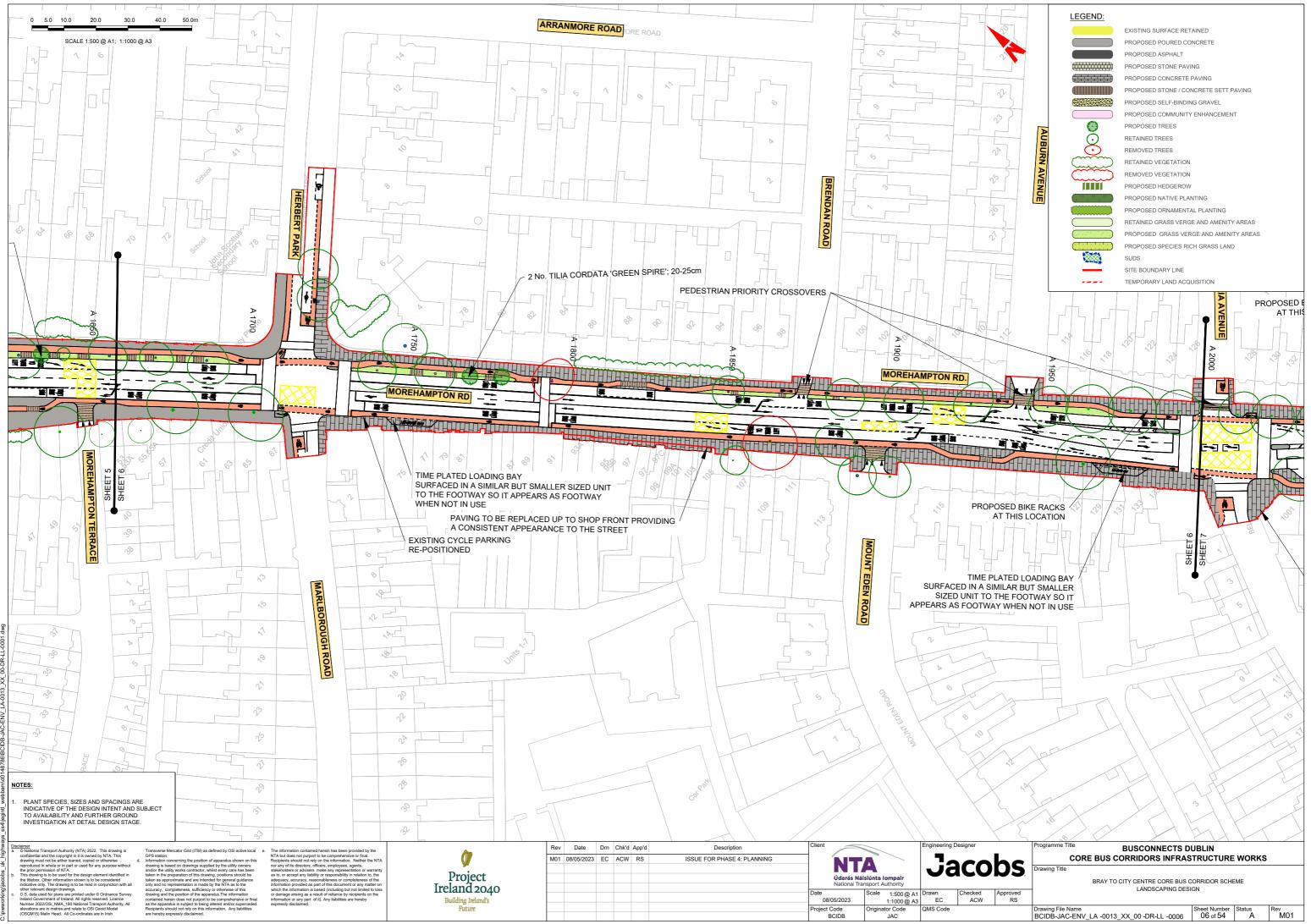


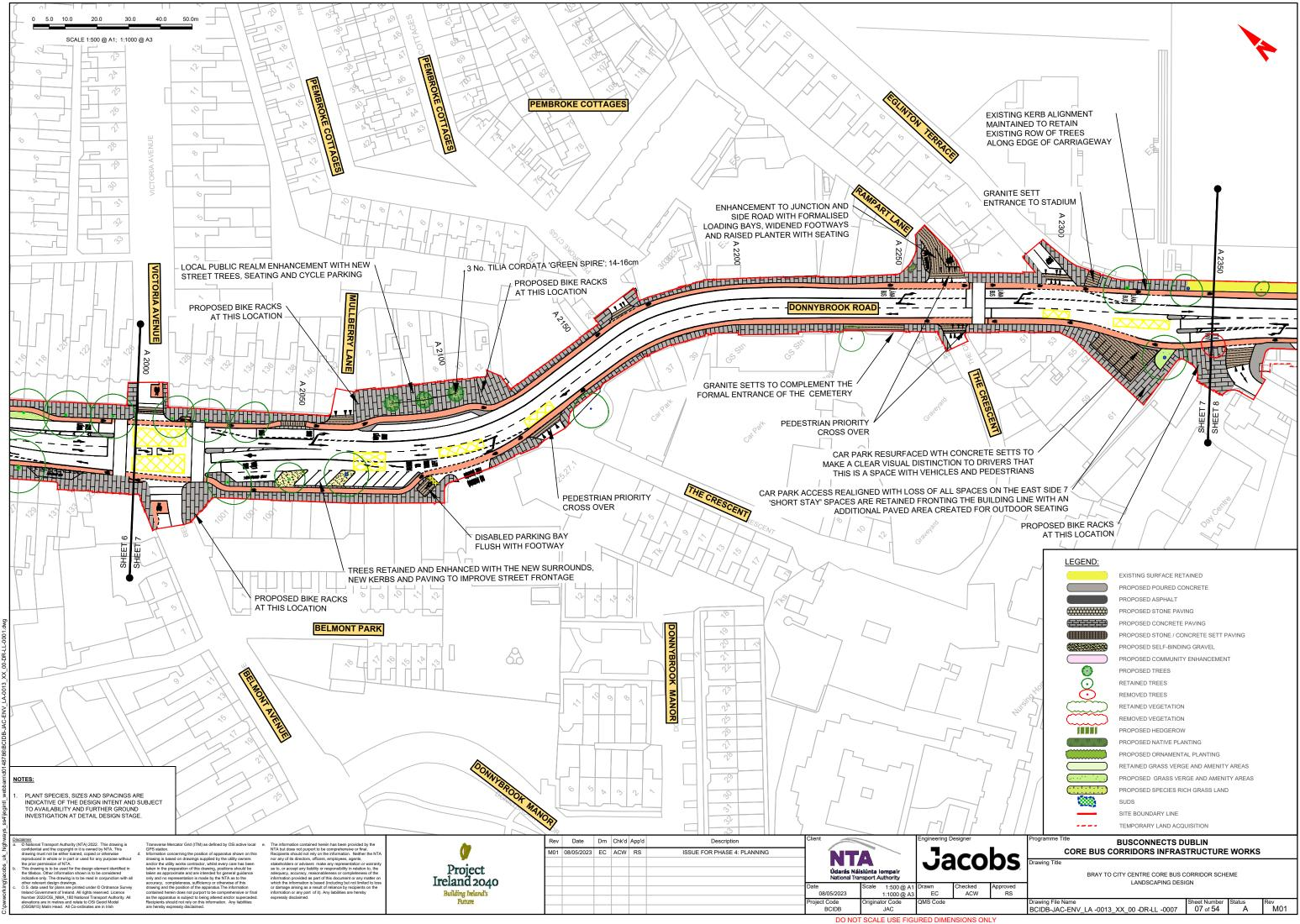


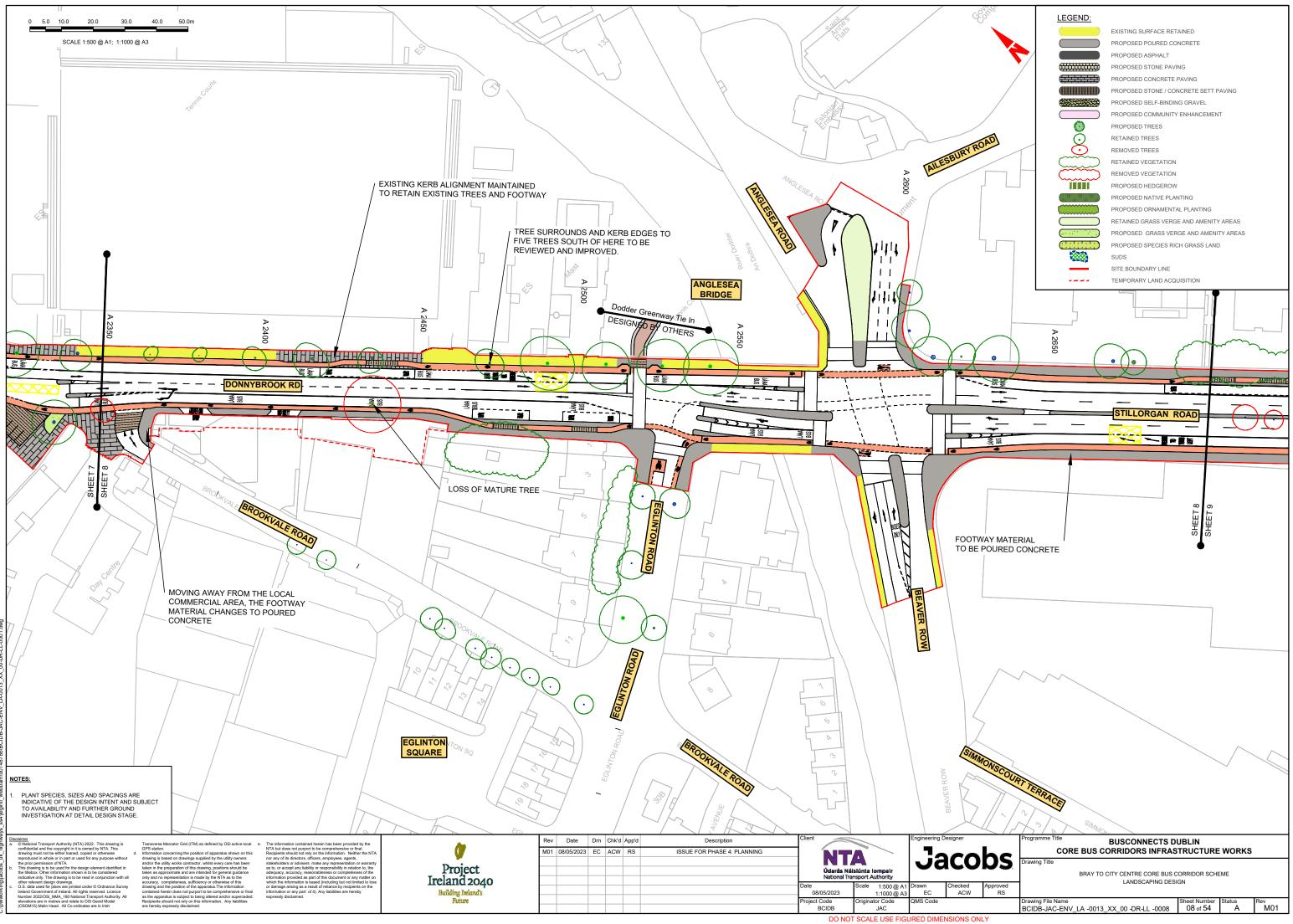
			EXISTING SURFACE RET	AINED		
Th.	\rightarrow		PROPOSED POURED CO	NCRETE		
~ \			PROPOSED ASPHALT			
, \			PROPOSED STONE PAVI	NG		
\backslash			PROPOSED CONCRETE F	PAVING		
			PROPOSED STONE / COM	ICRETE SETT P	AVING	
			PROPOSED SELF-BINDIN	G GRAVEL		
			PROPOSED COMMUNITY	ENHANCEMEN	т	
		0	PROPOSED TREES			
ANE		Õ	RETAINED TREES			
PELANE	5	$\overline{\odot}$	REMOVED TREES			
*	Ŭ C		RETAINED VEGETATION			
2 Pali	L Č	\sim	REMOVED VEGETATION			
Co			PROPOSED HEDGEROW			
LIAM			PROPOSED NATIVE PLAN	ITING		
RT			PROPOSED ORNAMENTA	L PLANTING		
			RETAINED GRASS VERGI	E AND AMENITY	' AREAS	
1			PROPOSED GRASS VER	GE AND AMENI	TY AREAS	
tavillarn	7 🖸		PROPOSED SPECIES RIC	H GRASS LANE)	
illion			SUDS			
interne L	γr	. 44	SITE BOUNDARY LINE			
			TEMPORARY LAND ACQU	JISITION		
	Programme Title		BUSCONNECTS D	JBLIN		
h a	со	RE BUS C	ORRIDORS INFRAS		WORKS	
bs	Drawing Title					
		BRAY TO (CITY CENTRE CORE BUS C		EME	
Approved	1		LANDSCAPING DESI	GN		
RS	Drawing File Name			Sheet Number	Status	Rev
			XX_00 -DR-LL -0003	03 of 54	A	M01

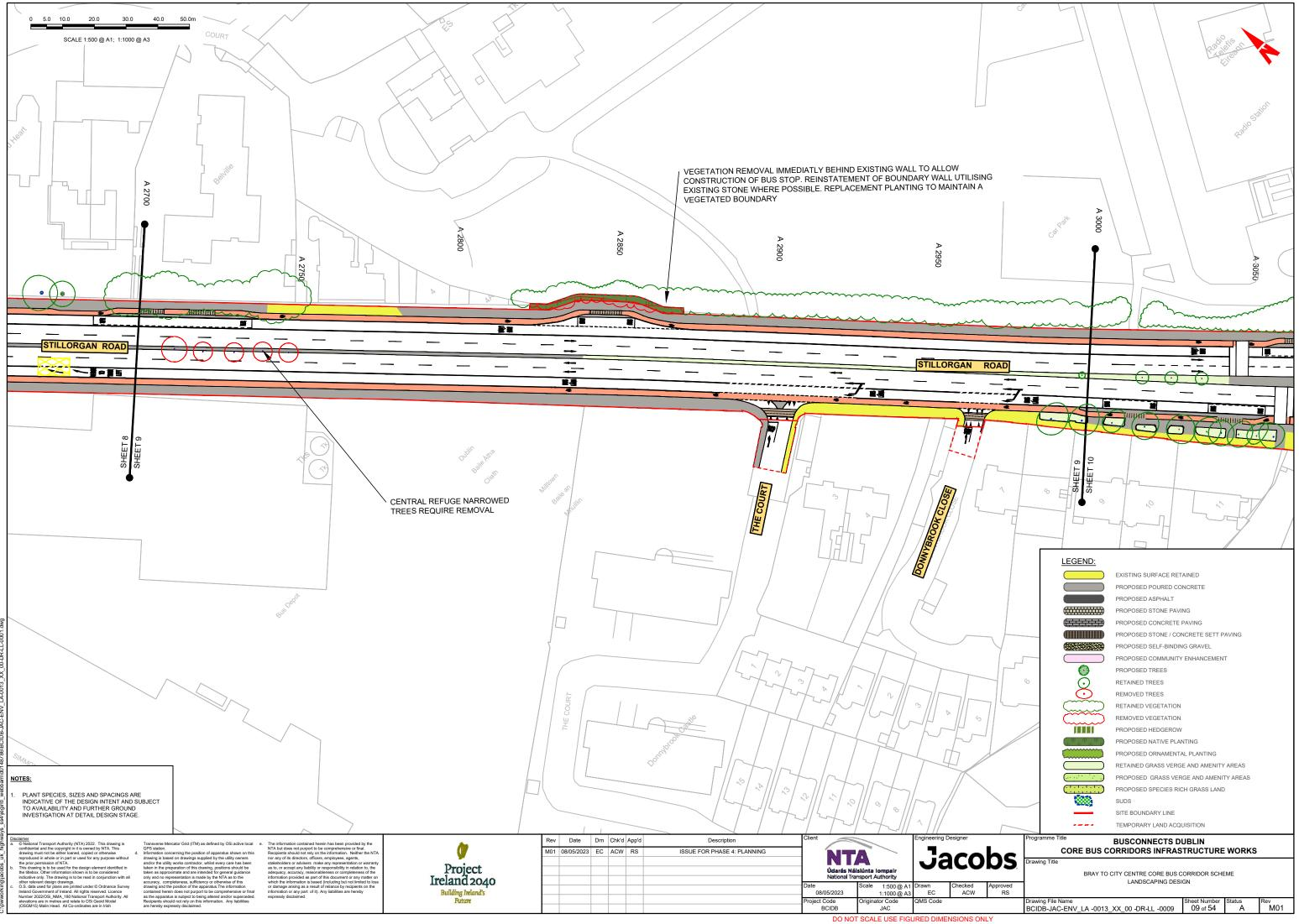


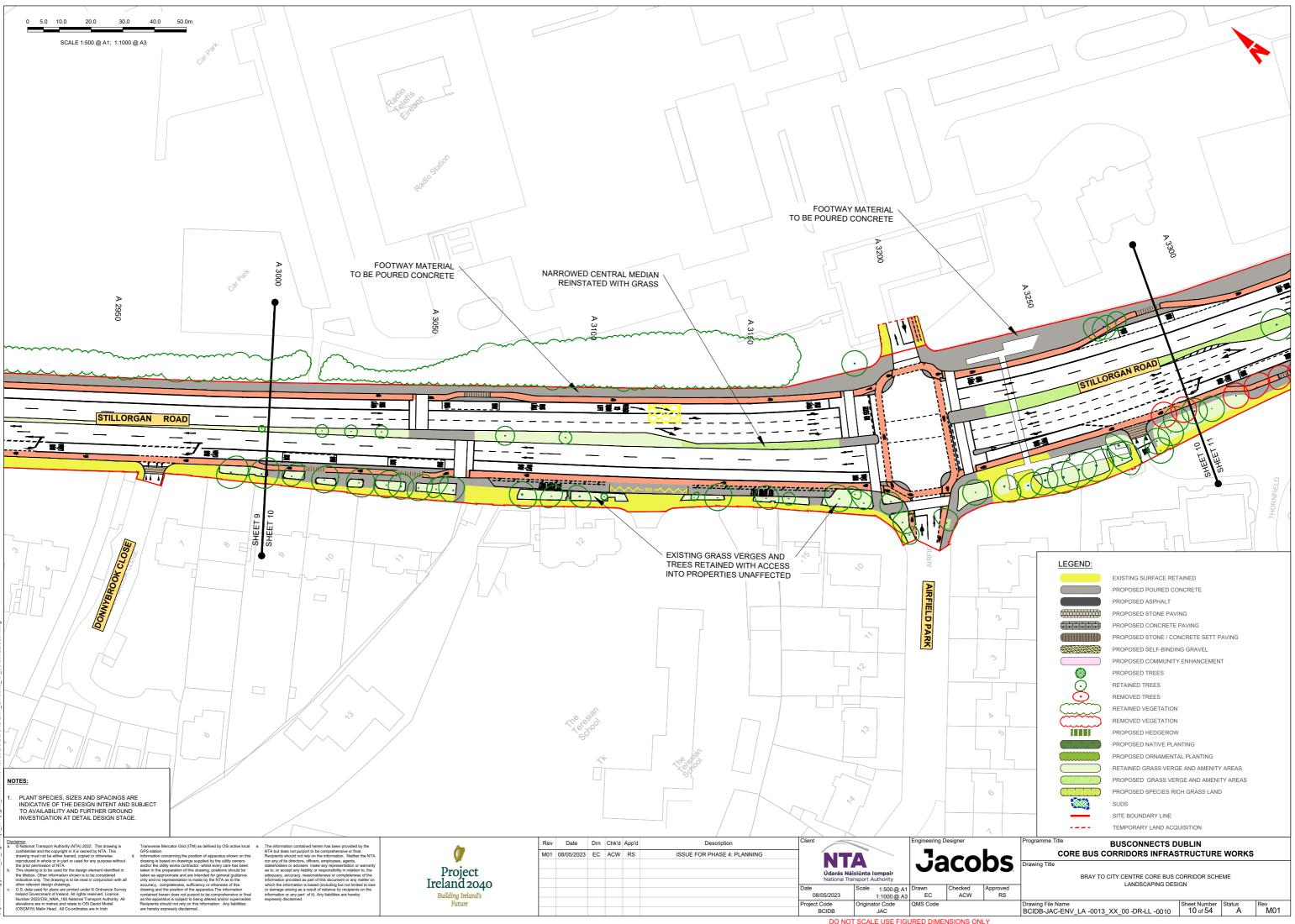


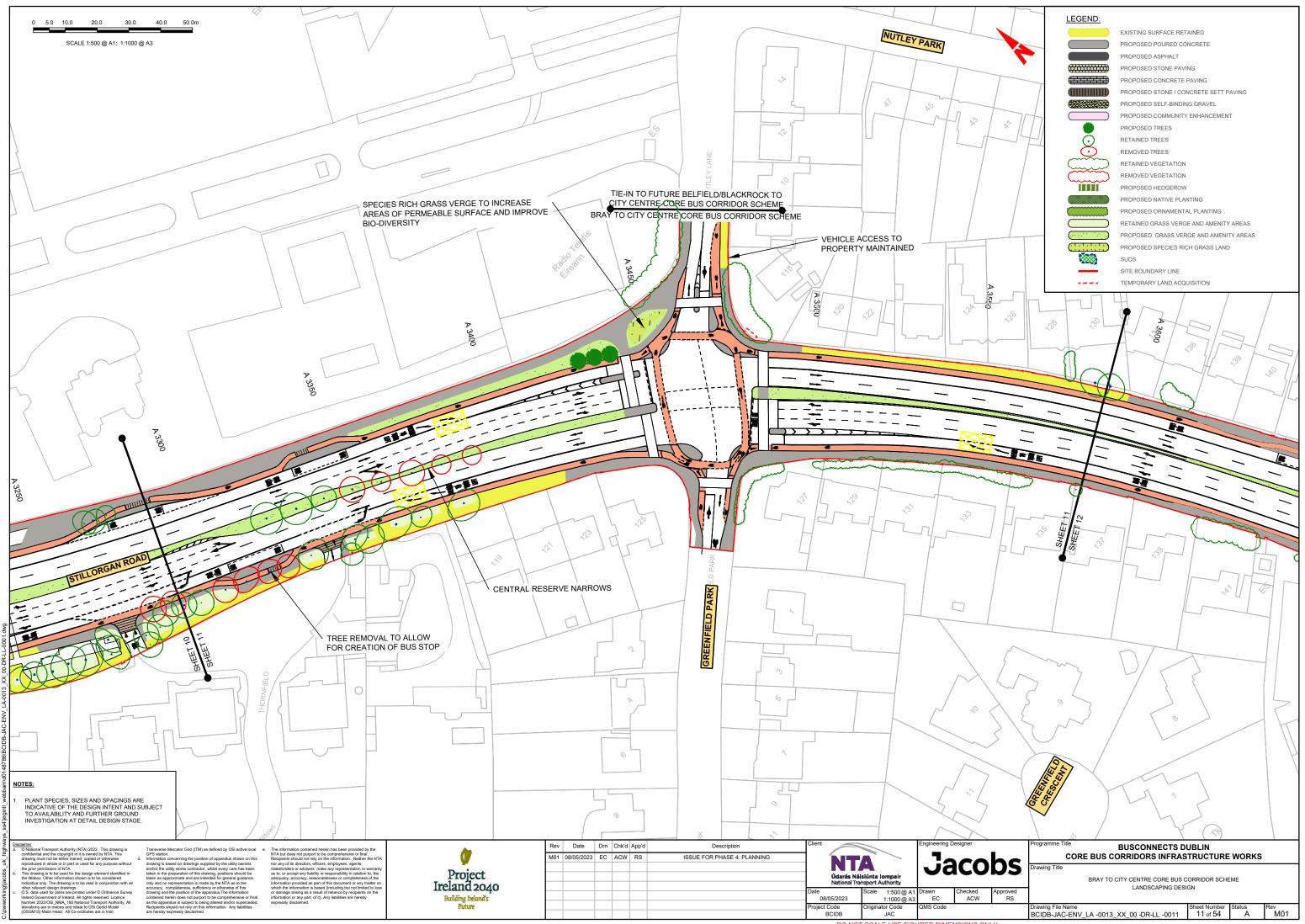


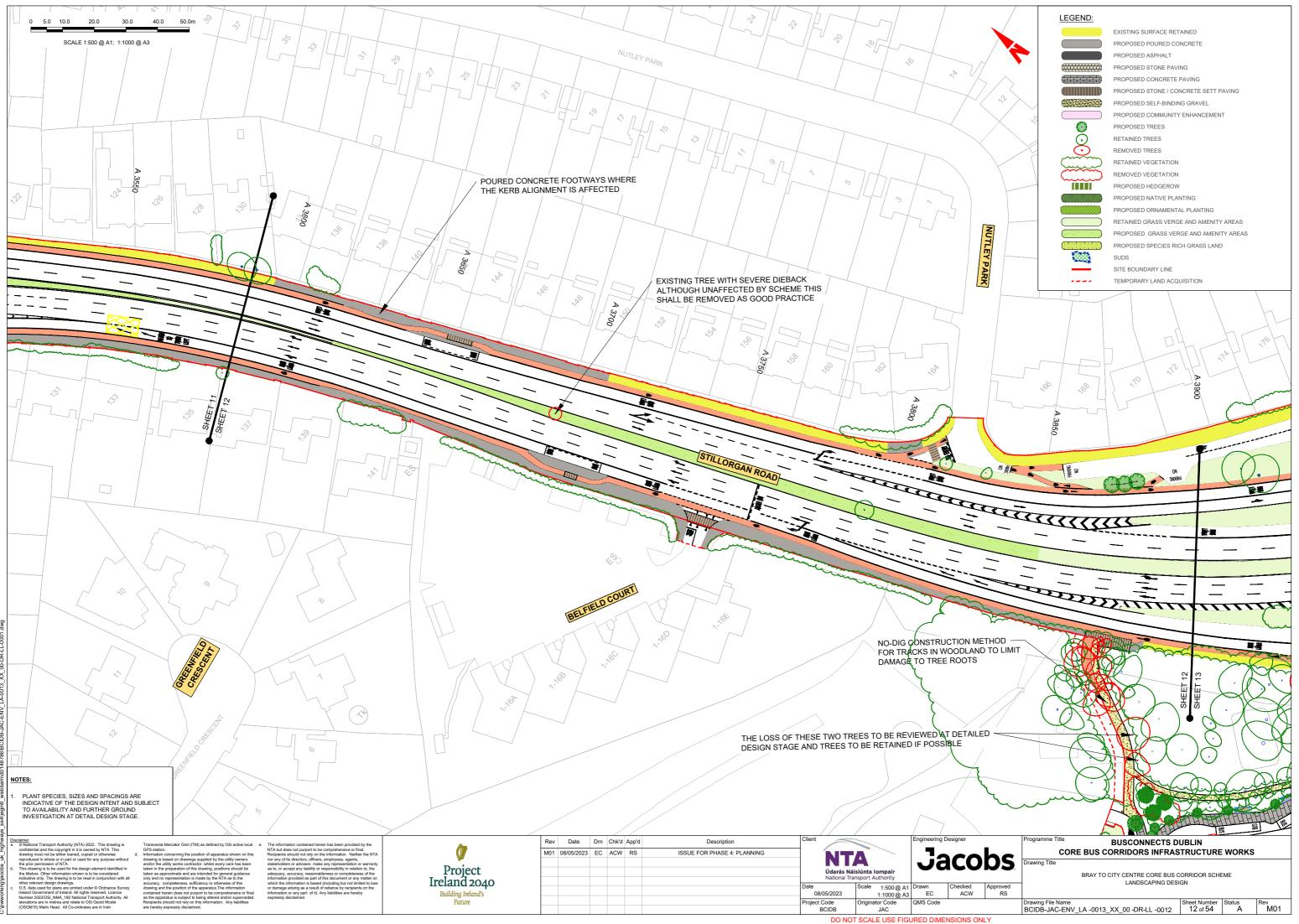


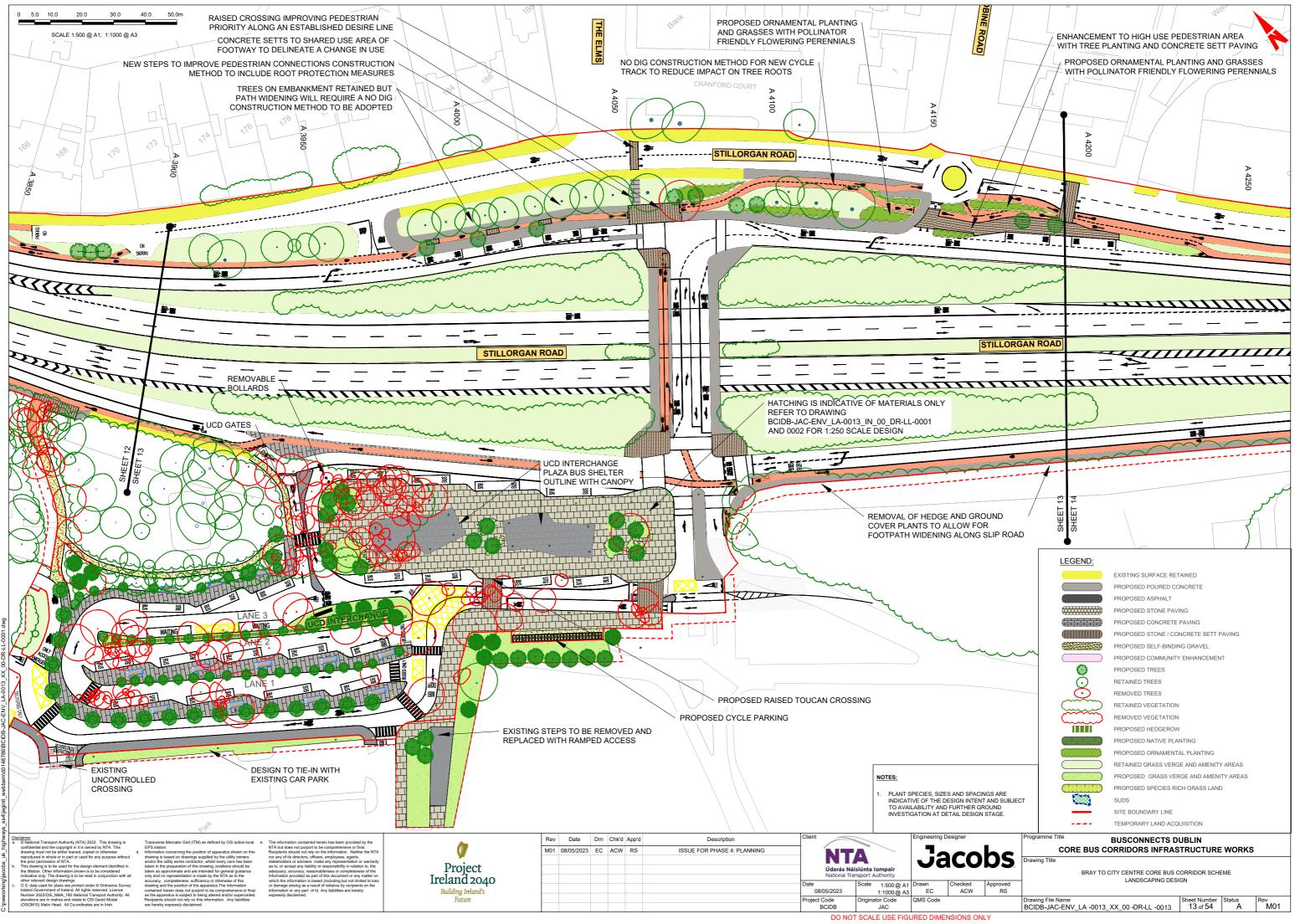


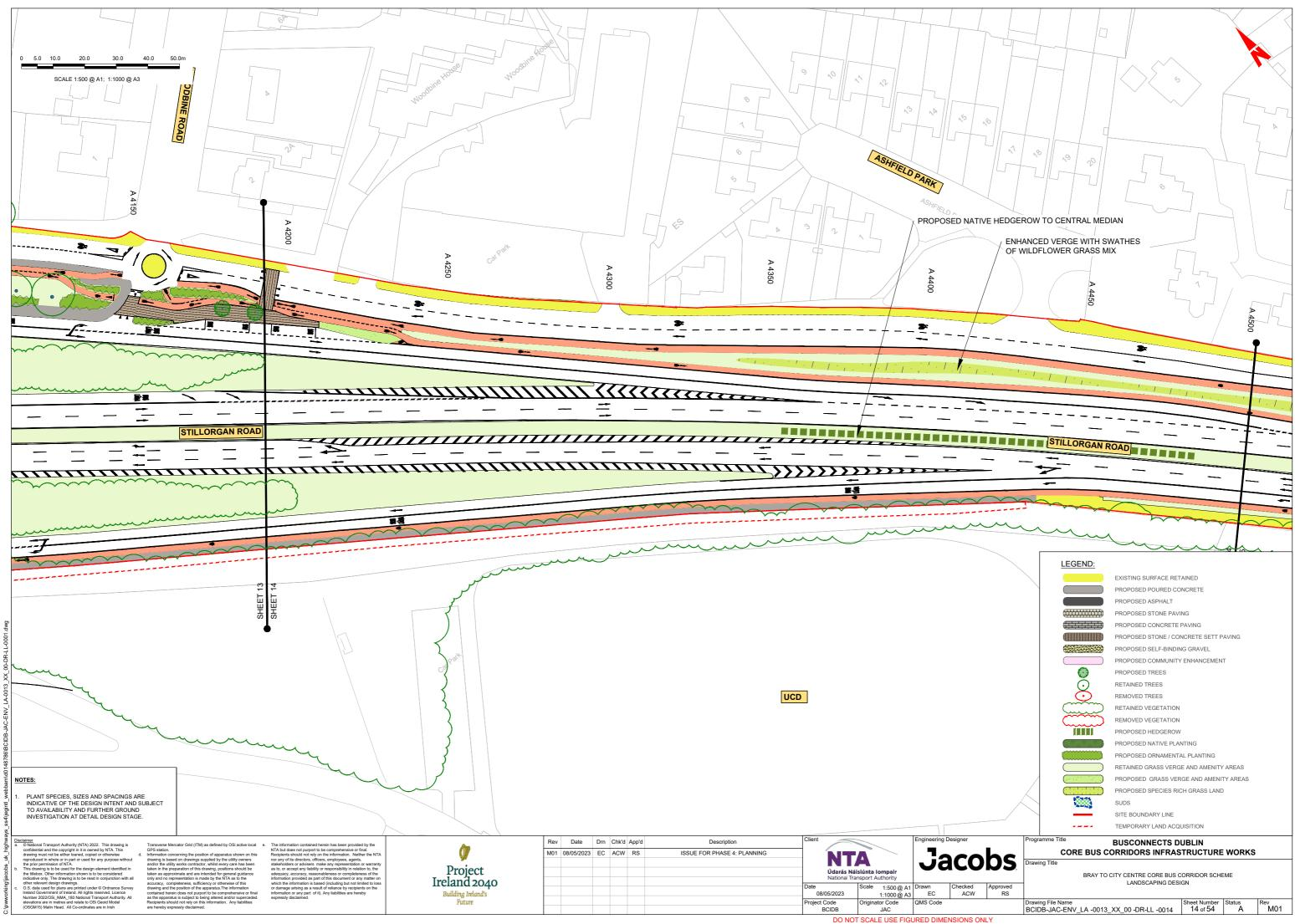


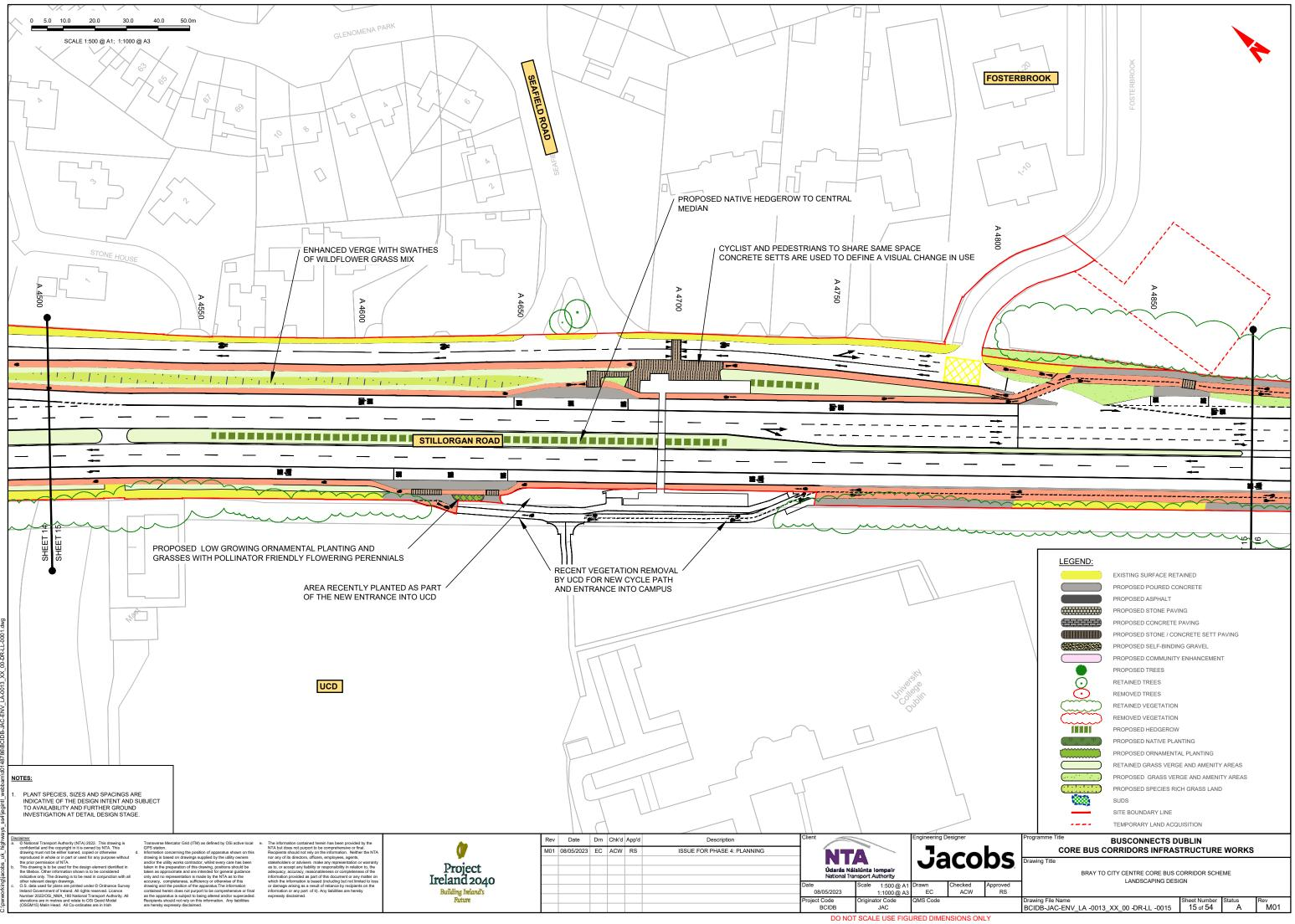


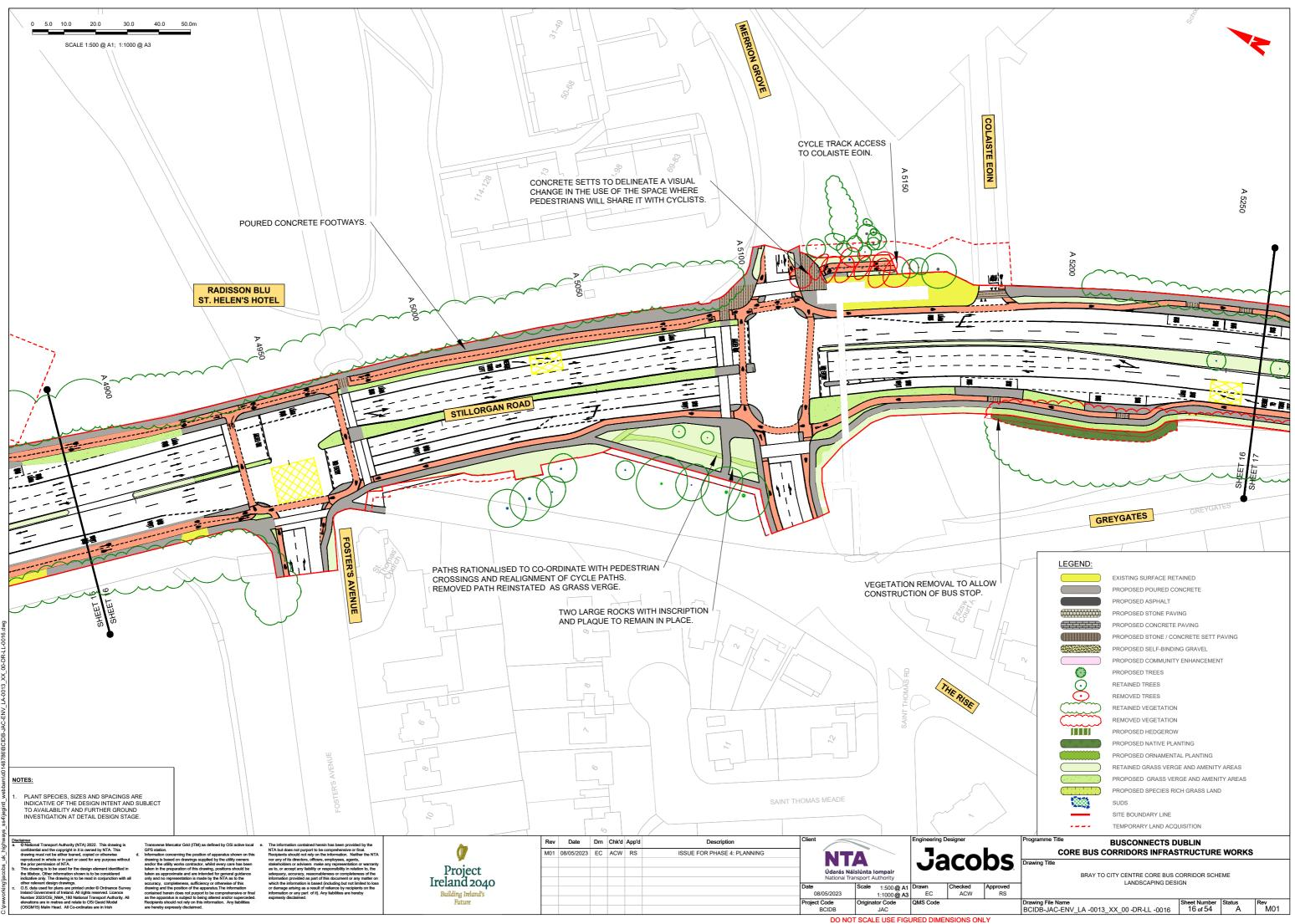


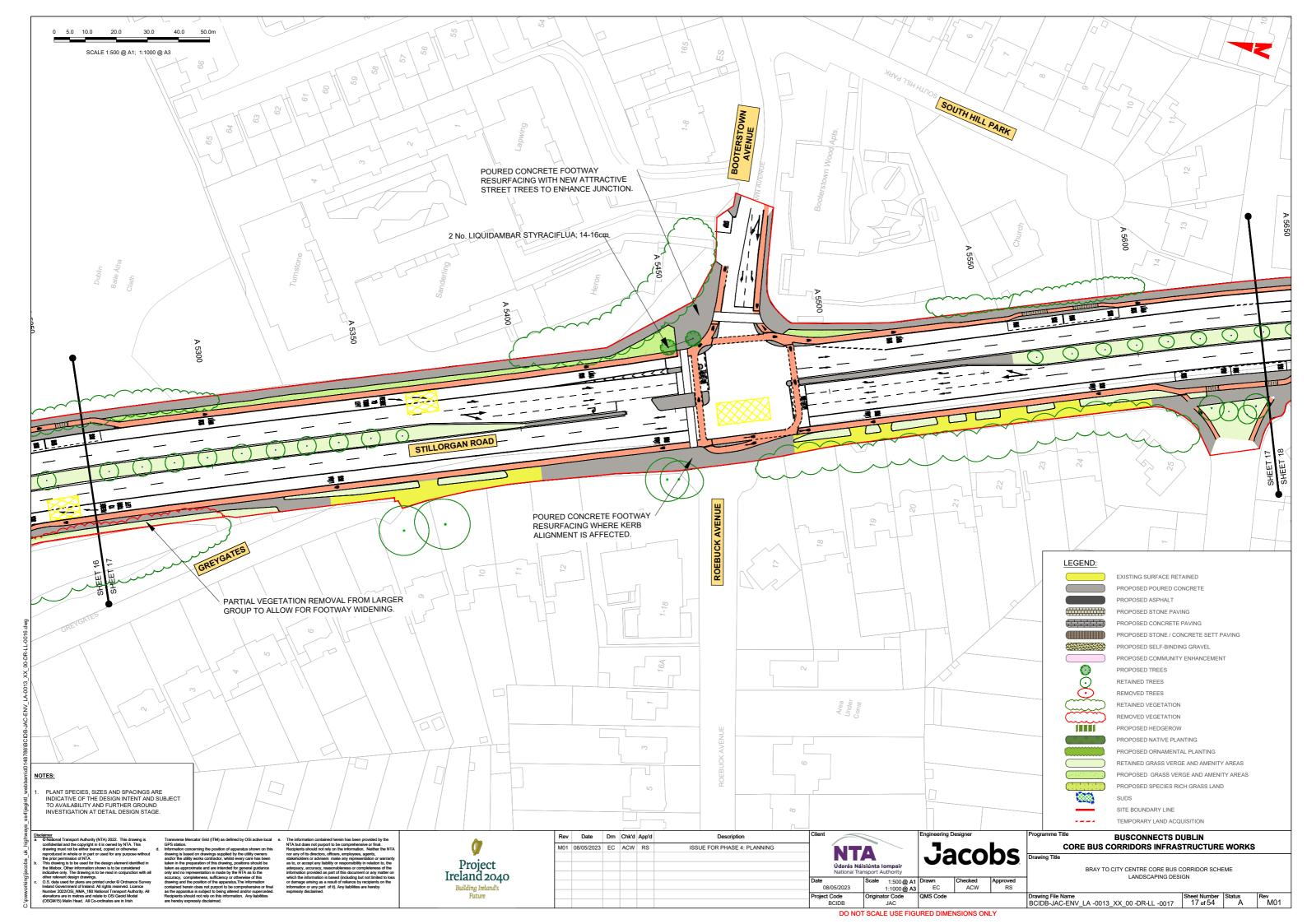


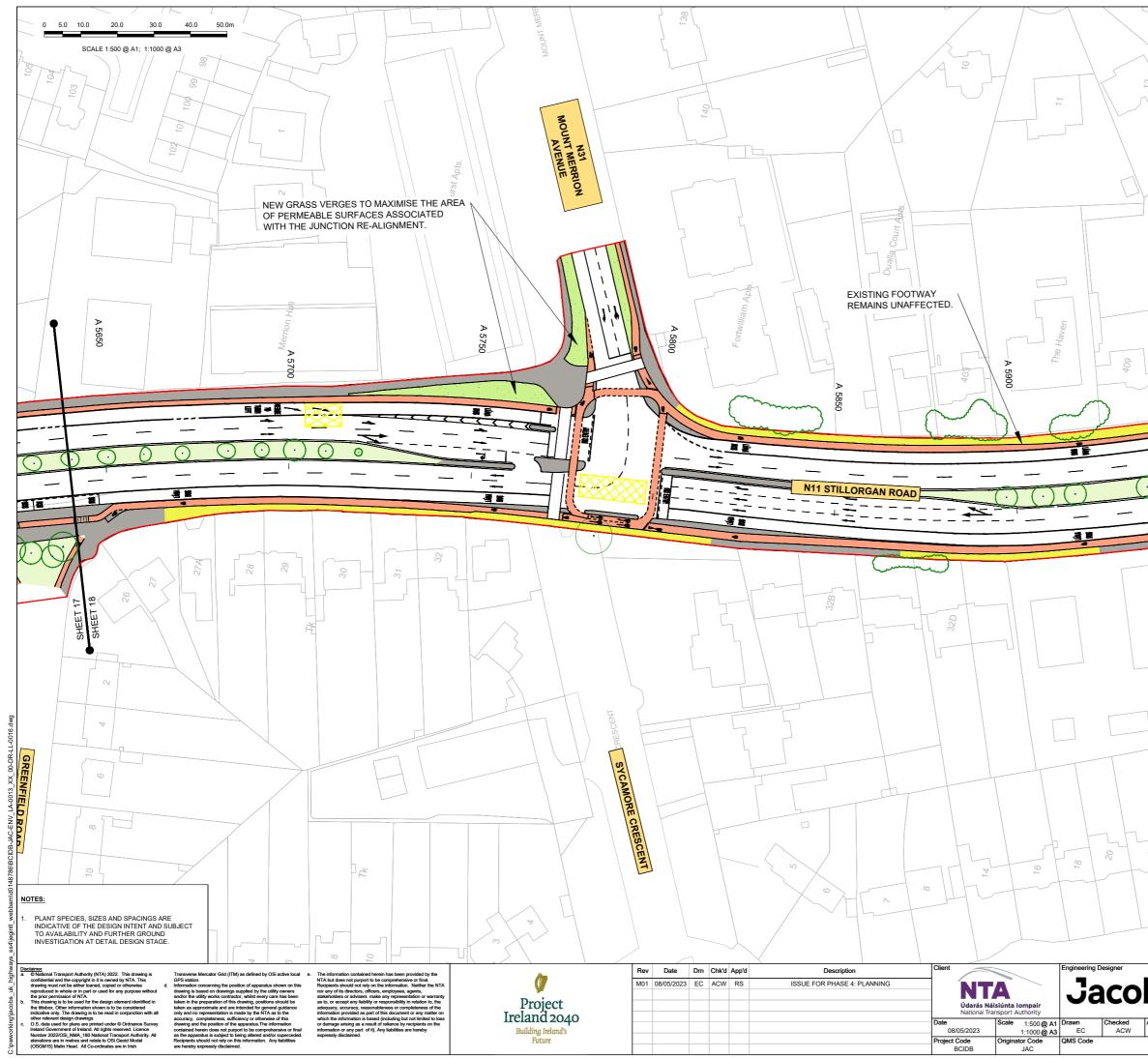




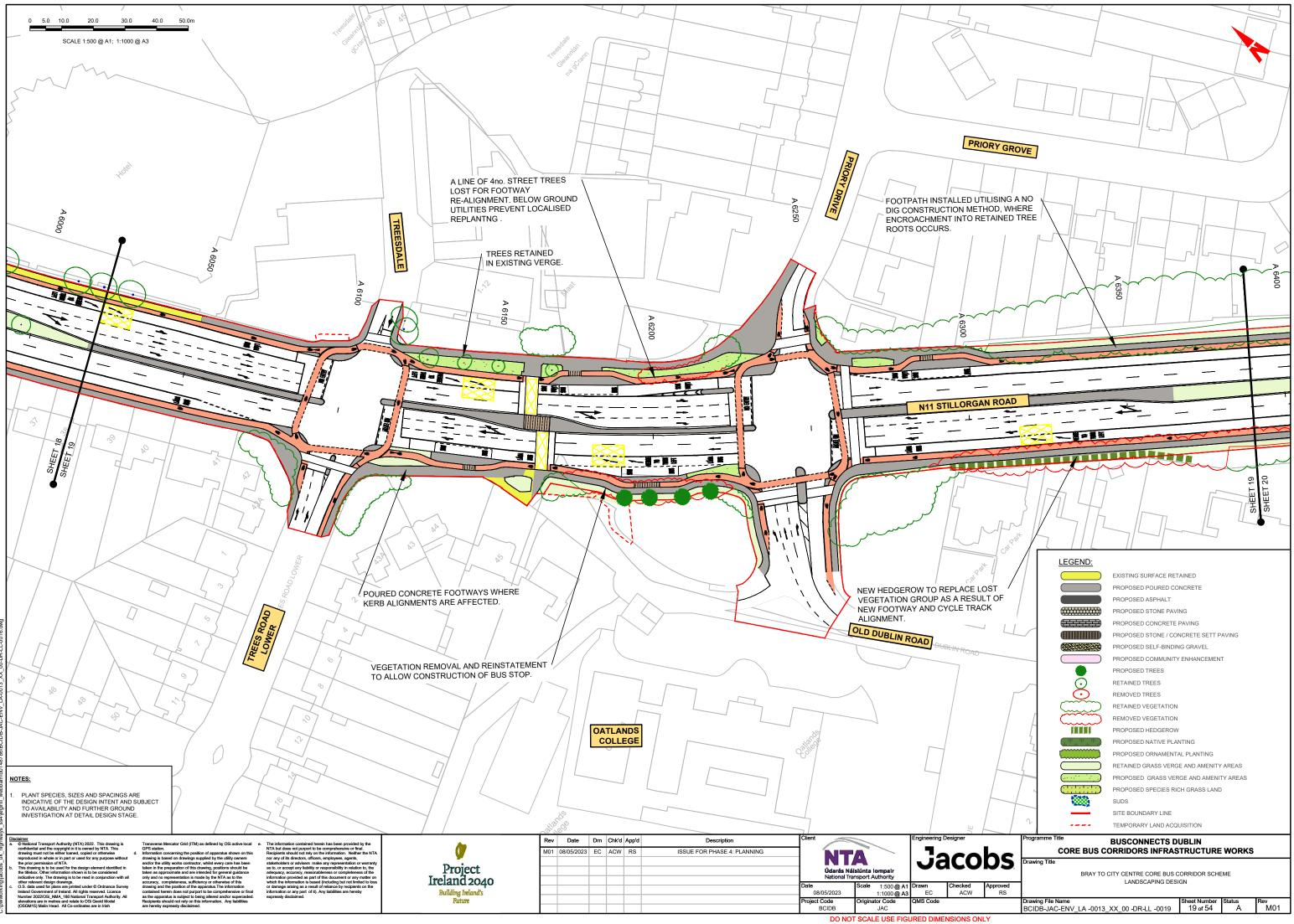


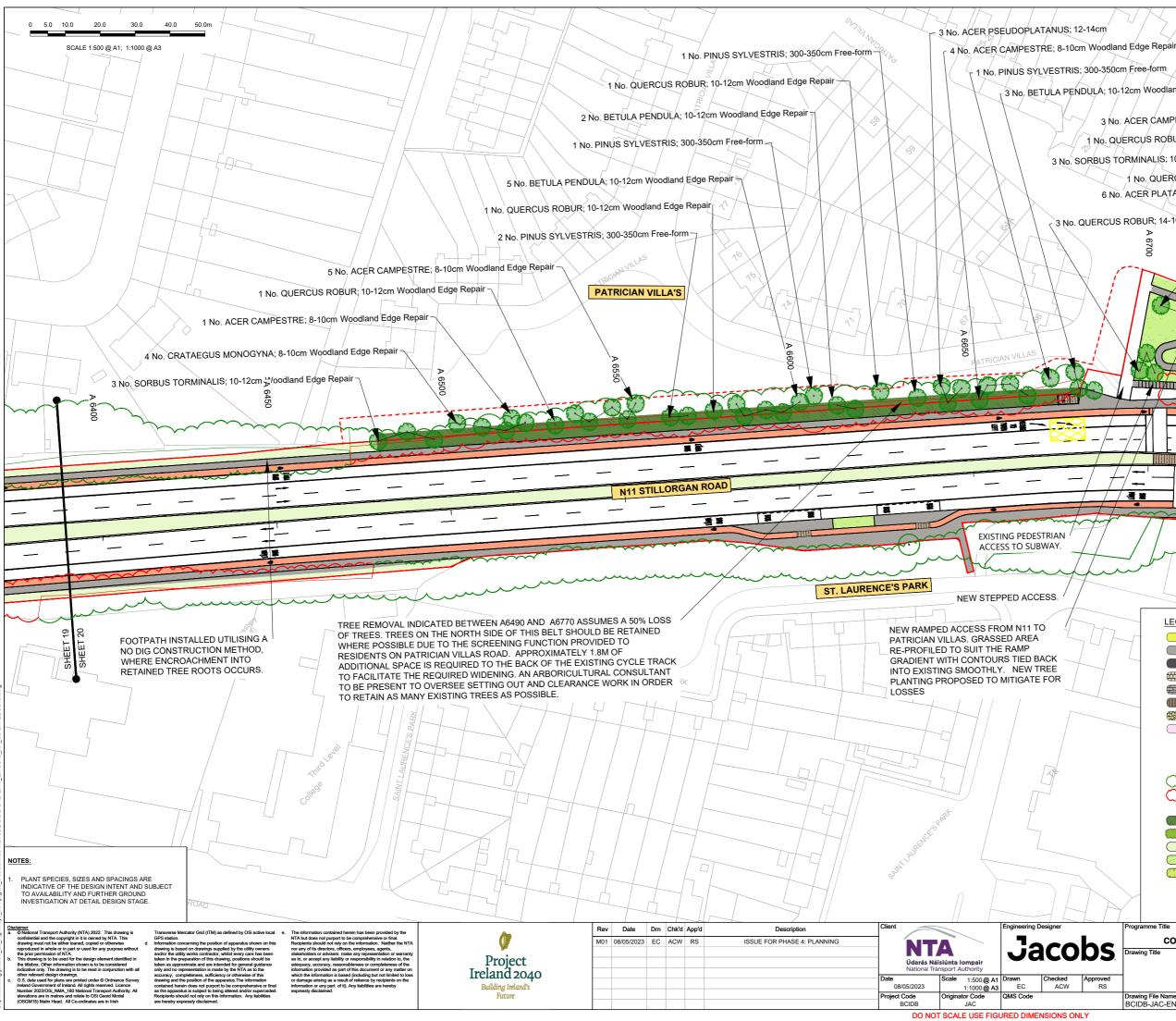




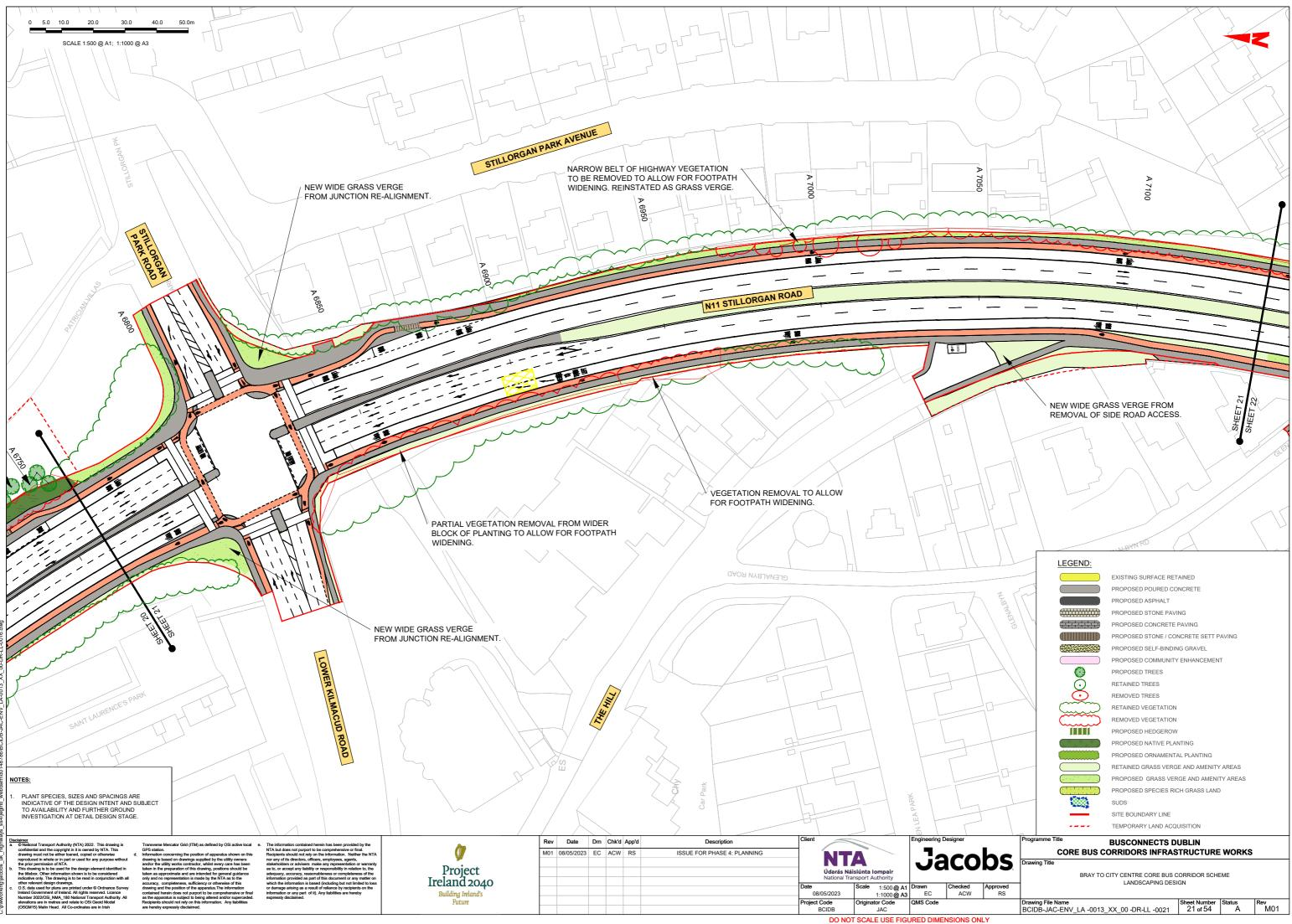


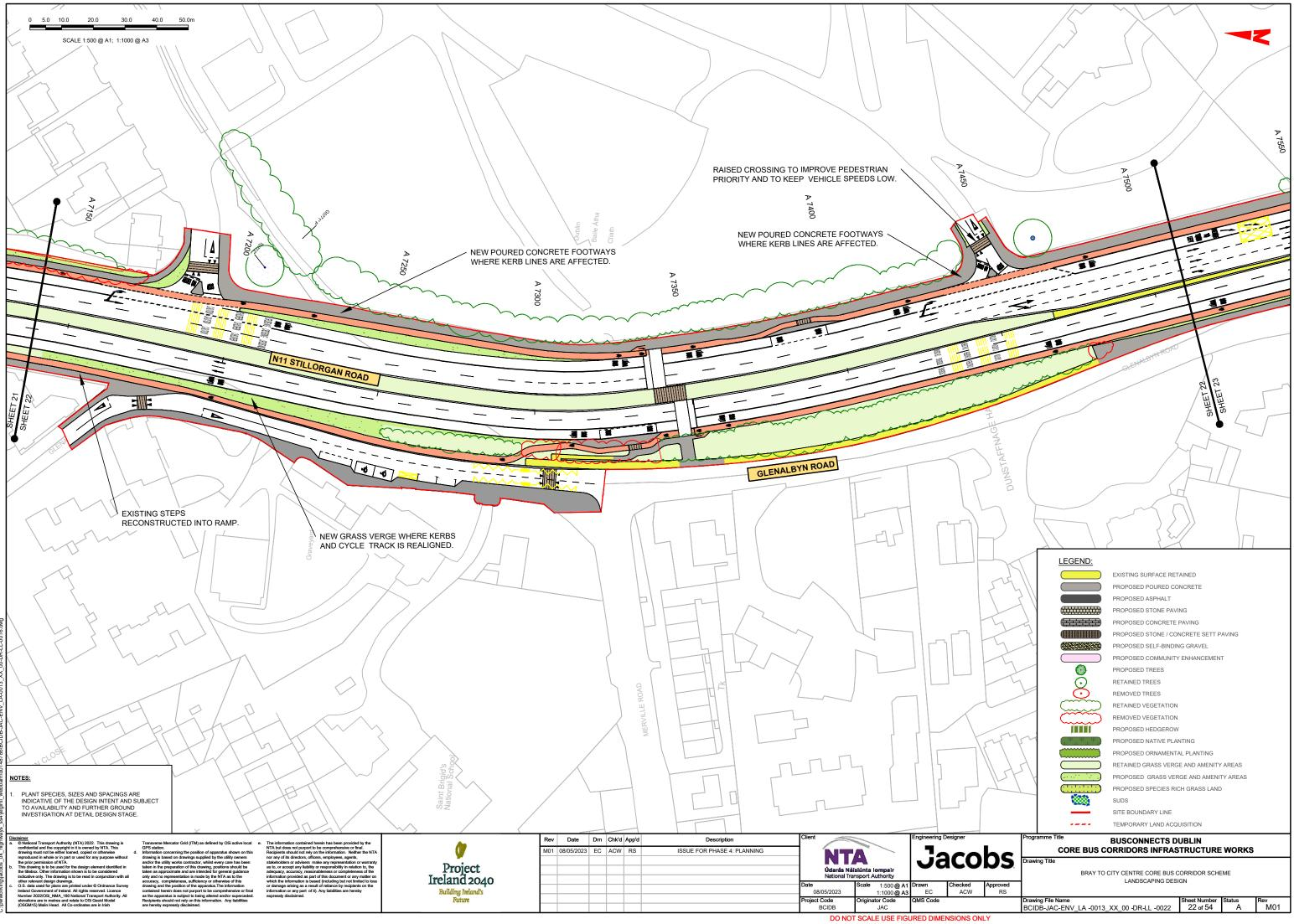
2	
2	
55	
2	
/	
	\langle
	Hotel
	5
	A 6000
	6000
T	°
A 5950	
50	
∇	
$\bigcirc \bigcirc \bigcirc \bigcirc$	
	Turner Star
	SHEET 19 33 35 12 13 13 13 13 13 13 13 13 13 13 13 13 13
	SHEET 19 SHEET 19 SHEET 19
	SHEET 19 SHEET 19 SHEET 19
	33 33 33 33 33 33 33 33 33 33 33 33 33
	LEGEND:
	LEGEND:
	LEGEND:
	LEGEND: EXISTING SURFACE RETAINED PROPOSED POURED CONCRETE
	LEGEND: EXISTING SURFACE RETAINED PROPOSED POURED CONCRETE PROPOSED ASPHALT PROPOSED STONE PAVING PROPOSED CONCRETE PAVING
	LEGEND: EXISTING SURFACE RETAINED PROPOSED POURED CONCRETE PROPOSED ASPHALT PROPOSED STONE PAVING PROPOSED CONCRETE PAVING PROPOSED STONE / CONCRETE SETT PAVING
	LEGEND: EXISTING SURFACE RETAINED PROPOSED POURED CONCRETE PROPOSED ASPHALT PROPOSED STONE PAVING PROPOSED CONCRETE PAVING PROPOSED STONE / CONCRETE SETT PAVING PROPOSED STONE / CONCRETE SETT PAVING PROPOSED SELF-BINDING GRAVEL
	LEGEND: EXISTING SURFACE RETAINED PROPOSED POURED CONCRETE PROPOSED ASPHALT PROPOSED STONE PAVING PROPOSED STONE PAVING PROPOSED STONE / CONCRETE SETT PAVING PROPOSED STONE / CONCRETE SETT PAVING PROPOSED SELF-BINDING GRAVEL PROPOSED COMMUNITY ENHANCEMENT
	LEGEND: EXISTING SURFACE RETAINED PROPOSED POURED CONCRETE PROPOSED ASPHALT PROPOSED STONE PAVING PROPOSED CONCRETE PAVING PROPOSED STONE / CONCRETE SETT PAVING PROPOSED STONE / CONCRETE SETT PAVING PROPOSED SELF-BINDING GRAVEL
	LEGEND: EXISTING SURFACE RETAINED PROPOSED POURED CONCRETE PROPOSED ASPHALT PROPOSED STONE PAVING PROPOSED STONE / CONCRETE SETT PAVING PROPOSED STONE / CONCRETE SETT PAVING PROPOSED SELF-BINDING GRAVEL PROPOSED COMMUNITY ENHANCEMENT PROPOSED TREES
	LEGEND: EXISTING SURFACE RETAINED PROPOSED POURED CONCRETE PROPOSED ASPHALT PROPOSED STONE PAVING PROPOSED STONE / CONCRETE SETT PAVING PROPOSED STONE / CONCRETE SETT PAVING PROPOSED SELF-BINDING GRAVEL PROPOSED COMMUNITY ENHANCEMENT PROPOSED TREES Q RETAINED TREES
	LEGEND: EXISTING SURFACE RETAINED PROPOSED POURED CONCRETE PROPOSED ASPHALT PROPOSED STONE PAVING PROPOSED STONE PAVING PROPOSED STONE / CONCRETE SETT PAVING PROPOSED STONE / CONCRETE SETT PAVING PROPOSED COMMUNITY ENHANCEMENT PROPOSED TREES RETAINED TREES REMOVED TREES
24	LEGEND: EXISTING SURFACE RETAINED PROPOSED POURED CONCRETE PROPOSED ASPHALT PROPOSED STONE PAVING PROPOSED CONCRETE PAVING PROPOSED STONE / CONCRETE SETT PAVING PROPOSED TREES PROPOSED TREES RETAINED TREES RETAINED TREES RETAINED VEGETATION REMOVED VEGETATION PROPOSED HEDGEROW
22	LEGEND: EXISTING SURFACE RETAINED PROPOSED POURED CONCRETE PROPOSED ASPHALT PROPOSED STONE PAVING PROPOSED STONE PAVING PROPOSED STONE / CONCRETE SETT PAVING PROPOSED TREES PROPOSED TREES RETAINED TREES RETAINED TREES REMOVED TREES RETAINED VEGETATION REMOVED VEGETATION PROPOSED HEDGEROW PROPOSED NATIVE PLANTING
22	LEGEND: EXISTING SURFACE RETAINED PROPOSED POURED CONCRETE PROPOSED ASPHALT PROPOSED STONE PAVING PROPOSED CONCRETE PAVING PROPOSED STONE / CONCRETE SETT PAVING PROPOSED STONE / CONCRETE SETT PAVING PROPOSED STONE / CONCRETE SETT PAVING PROPOSED COMMUNITY ENHANCEMENT PROPOSED TREES RETAINED TREES RETAINED TREES REMOVED TREES RETAINED VEGETATION REMOVED VEGETATION PROPOSED NATIVE PLANTING PROPOSED NATIVE PLANTING
22	LEGEND: EXISTING SURFACE RETAINED PROPOSED POURED CONCRETE PROPOSED ASPHALT PROPOSED STONE PAVING PROPOSED STONE PAVING PROPOSED STONE / CONCRETE SETT PAVING PROPOSED TREES PROPOSED TREES RETAINED TREES RETAINED TREES REMOVED TREES RETAINED VEGETATION REMOVED VEGETATION PROPOSED HEDGEROW PROPOSED NATIVE PLANTING
22	LEGEND: EXISTING SURFACE RETAINED PROPOSED POURED CONCRETE PROPOSED ASPHALT PROPOSED STONE PAVING PROPOSED CONCRETE PAVING PROPOSED STONE / CONCRETE SETT PAVING PROPOSED STONE / CONCRETE SETT PAVING PROPOSED STONE / CONCRETE SETT PAVING PROPOSED COMMUNITY ENHANCEMENT PROPOSED TREES RETAINED TREES REMOVED TREES REMOVED TREES RETAINED VEGETATION REMOVED HEDGEROW PROPOSED ORNAMENTAL PLANTING PROPOSED ORNAMENTAL PLANTING
22	LEGEND: EXISTING SURFACE RETAINED PROPOSED POURED CONCRETE PROPOSED ASPHALT PROPOSED STONE PAVING PROPOSED STONE PAVING PROPOSED STONE / CONCRETE SETT PAVING PROPOSED SELF-BINDING GRAVEL PROPOSED TREES RETAINED TREES RETAINED TREES REMOVED TREES REMOVED TREES REMOVED TREES REMOVED TREES REMOVED TREES REMOVED TREES RETAINED VEGETATION REMOVED VEGETATION REMOVED ORGENOW PROPOSED ORNAMENTAL PLANTING RETAINED GRASS VERGE AND AMENITY AREAS PROPOSED ORNASS VERGE AND AMENITY AREAS
22	LEGEND: EXISTING SURFACE RETAINED PROPOSED POURED CONCRETE PROPOSED ASPHALT PROPOSED STONE PAVING PROPOSED STONE PAVING PROPOSED STONE PAVING PROPOSED STONE / CONCRETE SETT PAVING PROPOSED SELF-BINDING GRAVEL PROPOSED TREES RETAINED TREES RETAINED TREES RETAINED TREES RETAINED TREES RETAINED VEGETATION RETAINED VEGETATION PROPOSED ORNAMENTAL PLANTING PROPOSED ORNAMENTAL PLANTING PROPOSED GRASS VERGE AND AMENITY AREAS PROPOSED SPECIES RICH GRASS LAND
22	LEGEND: EXISTING SURFACE RETAINED PROPOSED POURED CONCRETE PROPOSED ASPHALT PROPOSED STONE PAVING PROPOSED CONCRETE PAVING PROPOSED STONE PAVING PROPOSED STONE / CONCRETE SETT PAVING PROPOSED SELF-BINDING GRAVEL PROPOSED TREES RETAINED TREES RETAINED TREES RETAINED TREES RETAINED TREES RETAINED TREES RETAINED TREES PROPOSED HEDGEROW PROPOSED ORNAMENTAL PLANTING RETAINED GRASS VERGE AND AMENITY AREAS PROPOSED GRASS VERGE AND AMENITY AREAS PROPOSED SPICIES RICH GRASS LAND SUDS
	LEGEND: EXISTING SURFACE RETAINED PROPOSED POURED CONCRETE PROPOSED ASPHALT PROPOSED STONE PAVING PROPOSED CONCRETE PAVING PROPOSED STONE PAVING PROPOSED STONE PAVING PROPOSED CONCRETE SETT PAVING PROPOSED STONE / CONCRETE SETT PAVING PROPOSED SELF-BINDING GRAVEL PROPOSED TREES RETAINED TREES RETAINED TREES RETAINED VEGETATION REMOVED TREES RETAINED VEGETATION PROPOSED NATIVE PLANTING PROPOSED ORNAMENTAL PLANTING PROPOSED GRASS VERGE AND AMENITY AREAS PROPOSED SPECIES RICH GRASS LAND PROPOSED SPECIES RICH GRASS LAND
Program	LEGEND: EXISTING SURFACE RETAINED PROPOSED POURED CONCRETE PROPOSED STONE PAVING PROPOSED STONE / CONCRETE SETT PAVING PROPOSED STONE / CONCRETE SETT PAVING PROPOSED SELF-BINDING GRAVEL PROPOSED TREES RETAINED TREES RETAINED TREES PROPOSED INTIVE PLANTING PROPOSED NATIVE PLANTING PROPOSED ORNAMENTAL PLANTING PROPOSED GRASS VERGE AND AMENITY AREAS PROPOSED SELFIS RICH GRASS LAND PROPOSED TREES PROPOSED TREES PROPOSED TREES PROPOSED RETRES PRO
- Program	LEGEND: EXISTING SURFACE RETAINED PROPOSED POURED CONCRETE PROPOSED STONE PAVING PROPOSED STONE PAVING PROPOSED STONE PAVING PROPOSED STONE / CONCRETE SETT PAVING PROPOSED SELF-BINDING GRAVEL PROPOSED TREES RETAINED TREES RETAINED VEGETATION PROPOSED NATIVE PLANTIG PROPOSED ORNAMENTAL PLANTING PROPOSED GRASS VERGE AND AMENITY AREAS PROPOSED SELIES RICH GRASS LAND SUDS SILE BOUNDARY LINE TEMPORARY LAND ACQUISITION
bbs. Program	LEGEND: EXISTING SURFACE RETAINED PROPOSED POURED CONCRETE PROPOSED STONE PAVING PROPOSED STONE / CONCRETE SETT PAVING PROPOSED STONE / CONCRETE SETT PAVING PROPOSED SELF-BINDING GRAVEL PROPOSED TREES RETAINED TREES RETAINED TREES PROPOSED INTIVE PLANTING PROPOSED NATIVE PLANTING PROPOSED ORNAMENTAL PLANTING PROPOSED GRASS VERGE AND AMENITY AREAS PROPOSED SELFIS RICH GRASS LAND PROPOSED TREES PROPOSED TREES PROPOSED TREES PROPOSED RETRES PRO
bbs Approved RS	LEGEND: EXISTING SURFACE RETAINED PROPOSED POURED CONCRETE PROPOSED STONE PAVING PROPOSED TREES PROPOSED INTERES PROPOSED NATIVE PLANTING PROPOSED NATIVE PLANTING PROPOSED GRASS VERGE AND AMENITY AREAS PROPOSED GRASS VERGE AND AMENITY AREAS PROPOSED STONE PLANTURE DATION PROPOSED STONE PLANTURE DATION PROPOSED GRASS VERGE AND AMENITY AREAS PROPOSED GRASS VERGE AND AMENITY AREAS PROPOSED GRASS VERGE AND AMENITY AREAS PROPOSED STONECT SUBLIN COMENTARY LINA
Approved RS Drawing	LEGEND: EXISTING SURFACE RETAINED PROPOSED POURED CONCRETE PROPOSED ASPHALT PROPOSED STONE PAVING PROPOSED STONE PAVING PROPOSED STONE / CONCRETE SETT PAVING PROPOSED TREES PROPOSED TREES PROPOSED TREES PROPOSED NATIVE PLANTING PROPOSED NATIVE PLANTING PROPOSED SURGE AND AMENITY AREAS PROPOSED GRASS VERGE AND AMENITY AREAS PROPOSED SPECIES RICH GRASS LAND PROPORED SPECIES RICH GRASS LAND PROPORED SPECIES RICH GRASS LAND PROPOSED SPECIES RICH GRASS LAND

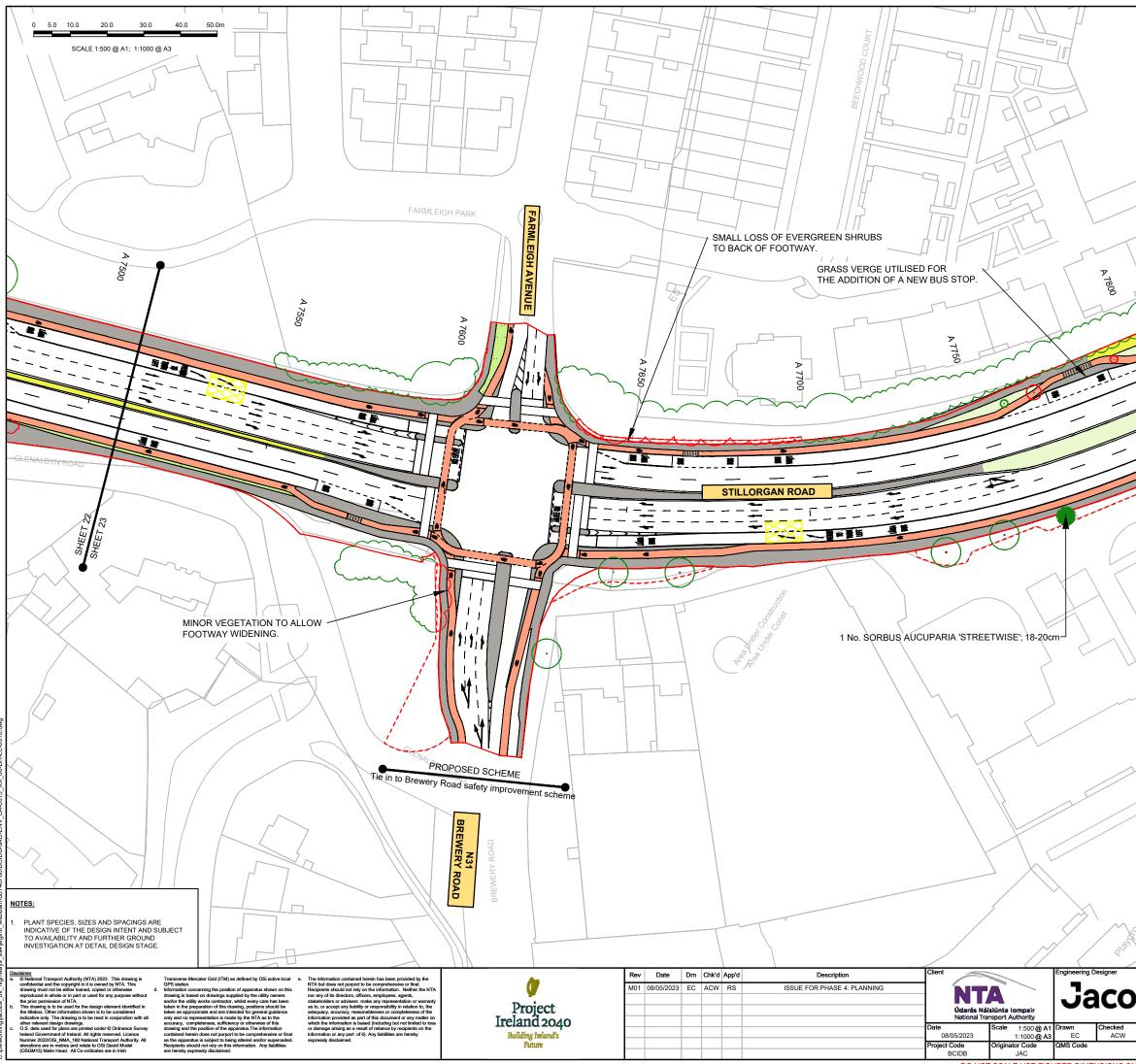




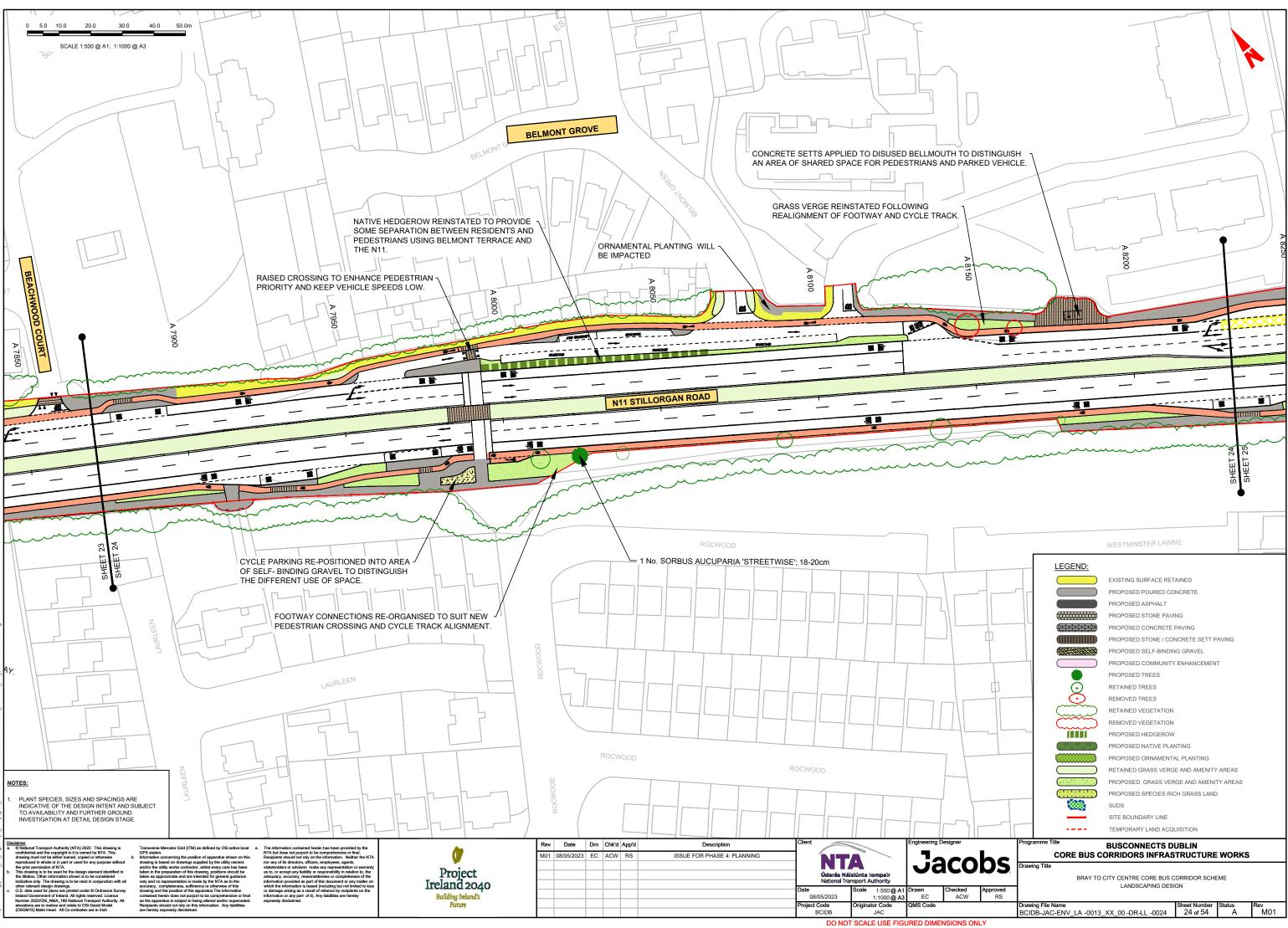
3 No. BETULA PENDULA; 10-12cm Woodland Edge Repair 3 No. ACER CAMPESTRE; 8-10cm Woodland Edge Repair 1 No. QUERCUS ROBUR; 10-12cm Woodland Edge Repair 3 No. SORBUS TORMINALIS; 10-12cm Woodland Edge Repair 1 No. QUERCUS ROBUR; 14-16cm 6 No. ACER PLATANOIDES; 14-16cm-3 No. QUERCUS ROBUR; 14-16cm 金属 6 LEGEND: EXISTING SURFACE RETAINED PROPOSED POURED CONCRET PROPOSED ASPHALT PROPOSED STONE PAVING PROPOSED CONCRETE PAVING PROPOSED STONE / CONCRETE SETT PAVING PROPOSED SELF-BINDING GRAVE PROPOSED COMMUNITY ENHANCEMENT 0 PROPOSED TREES \odot RETAINED TREES $\overline{\mathbf{\cdot}}$ REMOVED TREES RETAINED VEGETATION REMOVED VEGETATION PROPOSED HEDGEROW PROPOSED NATIVE PLANTING PROPOSED ORNAMENTAL PLANTING RETAINED GRASS VERGE AND AMENITY AREAS PROPOSED GRASS VERGE AND AMENITY AREAS PROPOSED SPECIES RICH GRASS LAND SUDS SITE BOUNDARY LINE TEMPORARY LAND ACQUISITION BUSCONNECTS DUBLIN CORE BUS CORRIDORS INFRASTRUCTURE WORKS BRAY TO CITY CENTRE CORE BUS CORRIDOR SCHEME LANDSCAPING DESIGN Approved RS Drawing File Name Sheet Number BCIDB-JAC-ENV_LA -0013_XX_00 -DR-LL -0020 20 of 54 M01 Α

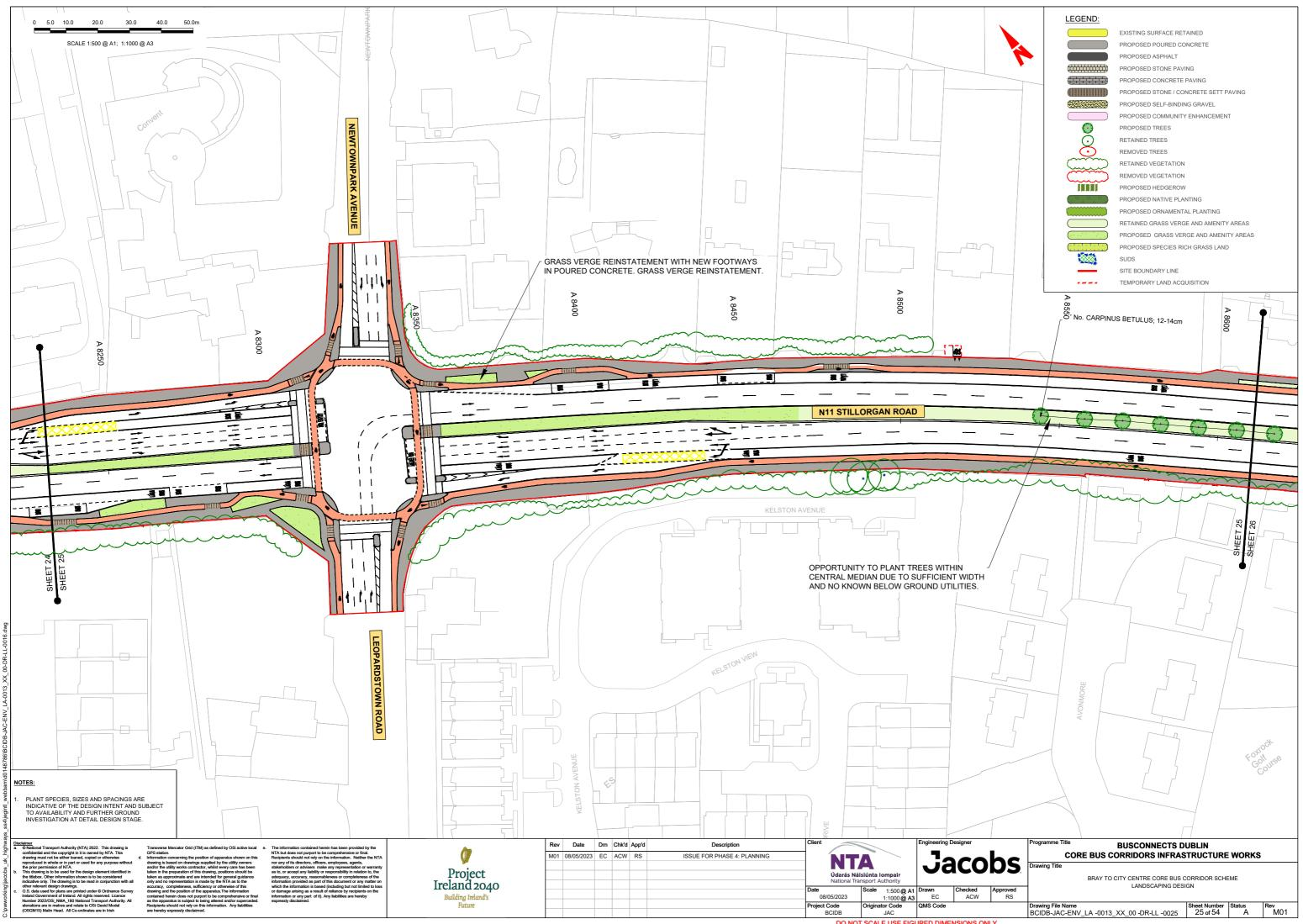


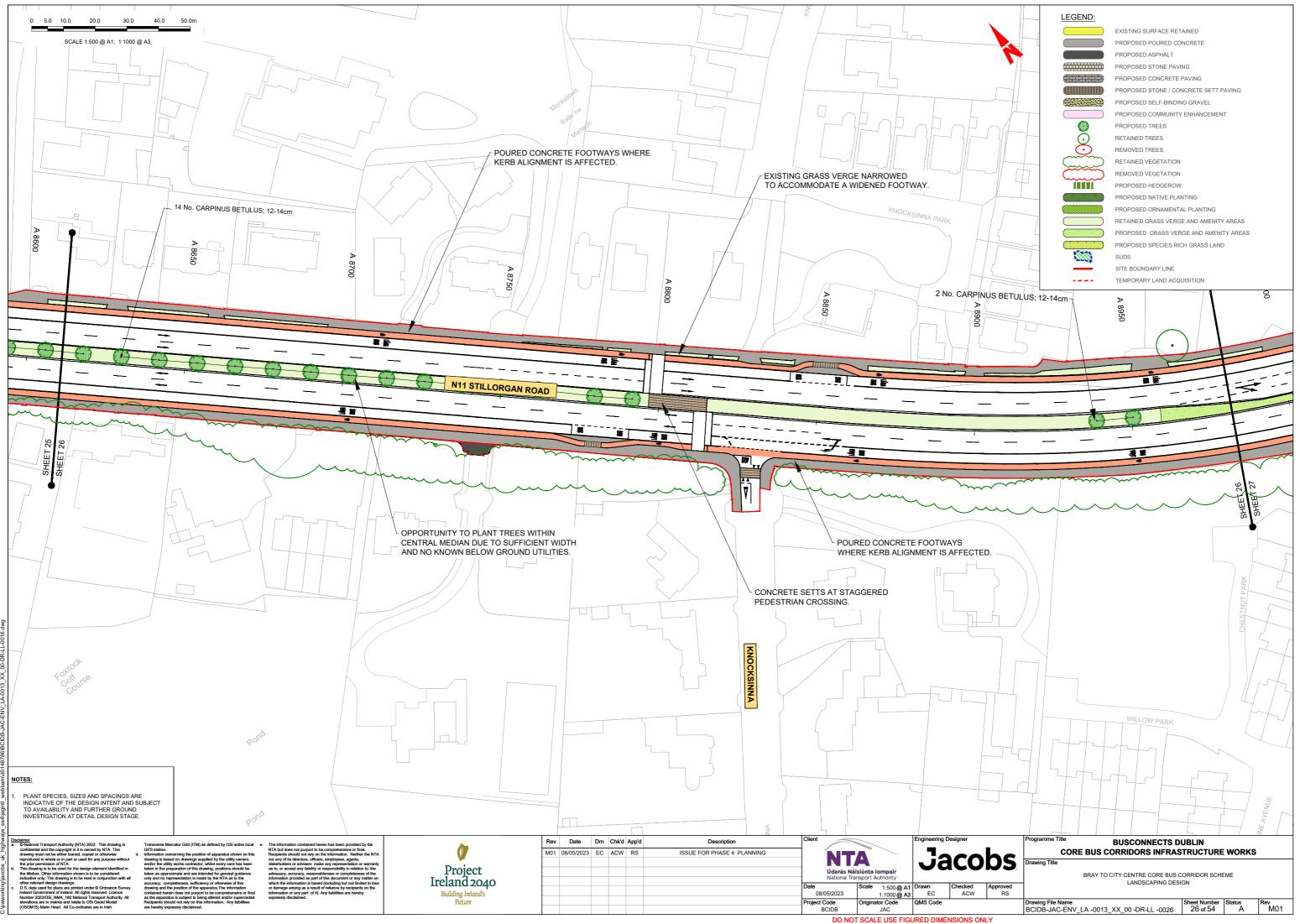


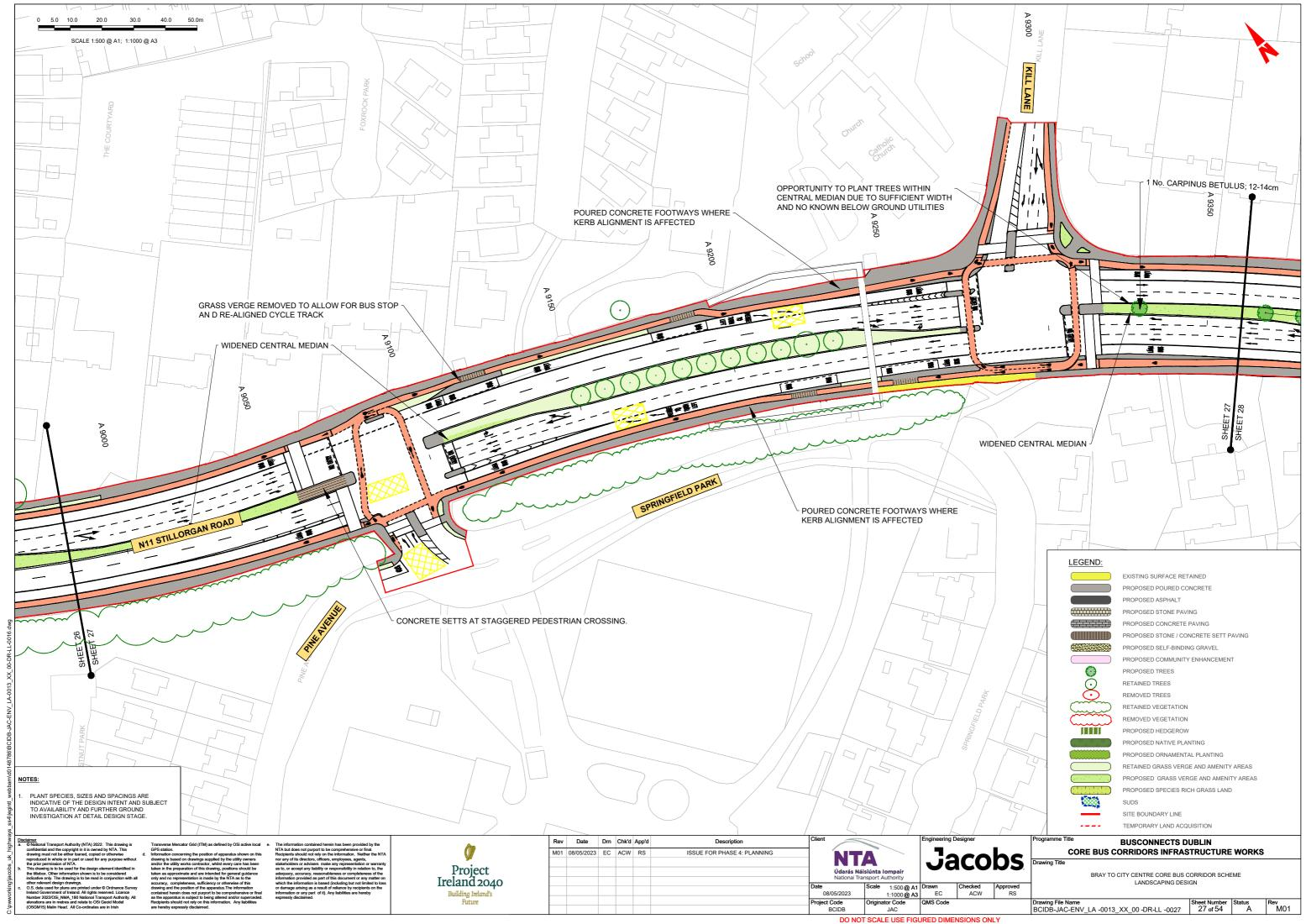


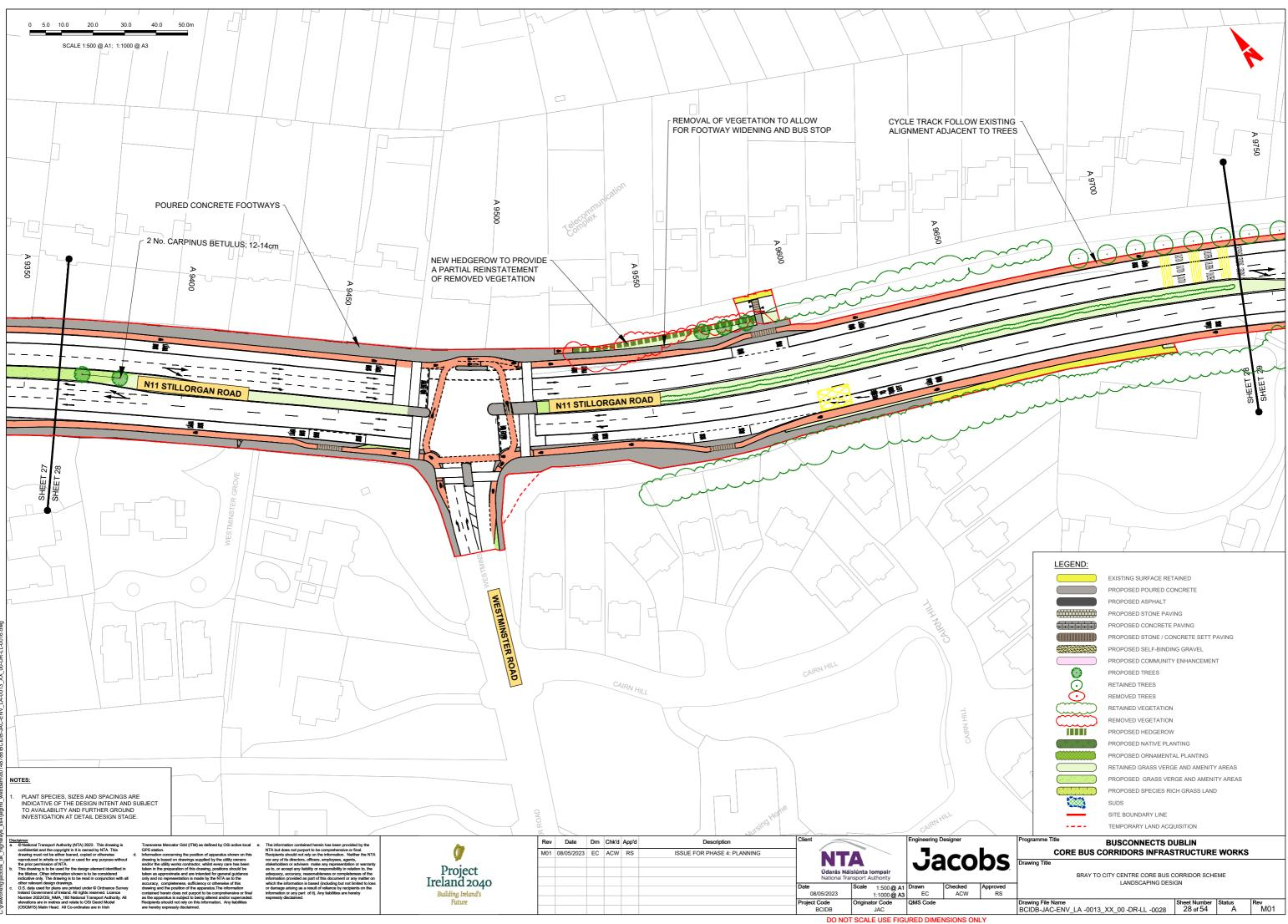
	\\
\\\\ {	
77	
$\sum \langle \rangle \langle \rangle$	
	P
	AF TOOD
BEECHWOOD COURT	THE STATE
BEECHWOUL	
5	A 1988
	A TREE
5-1	85 L
Sard	
	A A A A A A A A A A A A A A A A A A A
	VIII XIII
0///	
11/1/	/ //X ~~
/ / / /	· · · · · · · · · · · · · · · · · · ·
	15
	5
TREE RI	EMOVED TO WIDEN FOOTWAY.
The second secon	
	EXISTING SURFACE RETAINED
	PROPOSED POURED CONCRETE
	PROPOSED ASPHALT
	PROPOSED STONE PAVING
	PROPOSED STONE / CONCRETE SETT PAVING PROPOSED SELF-BINDING GRAVEL
	PROPOSED COMMUNITY ENHANCEMENT
	PROPOSED TREES
$\langle \rangle$	RETAINED TREES
	REMOVED TREES
~~ ~~	REMOVED VEGETATION
111	~~~~
a, ¹ 1 ¹ a,	PROPOSED NATIVE PLANTING
	PROPOSED ORNAMENTAL PLANTING RETAINED GRASS VERGE AND AMENITY AREAS
(PROPOSED GRASS VERGE AND AMENITY AREAS
	PROPOSED SPECIES RICH GRASS LAND
Š	SUDS
`\	SITE BOUNDARY LINE TEMPORARY LAND ACQUISITION
Programme Title	
_	BUSCONNECTS DUBLIN BUS CORRIDORS INFRASTRUCTURE WORKS
DDS. CORE	
	BRAY TO CITY CENTRE CORE BUS CORRIDOR SCHEME LANDSCAPING DESIGN
Approved RS Drawing File Name	Sheet Number Status Rev
	A -0013_XX_00 -DR-LL -0023 Sheet Number Status Rev 23 of 54 A M01
ONLY	

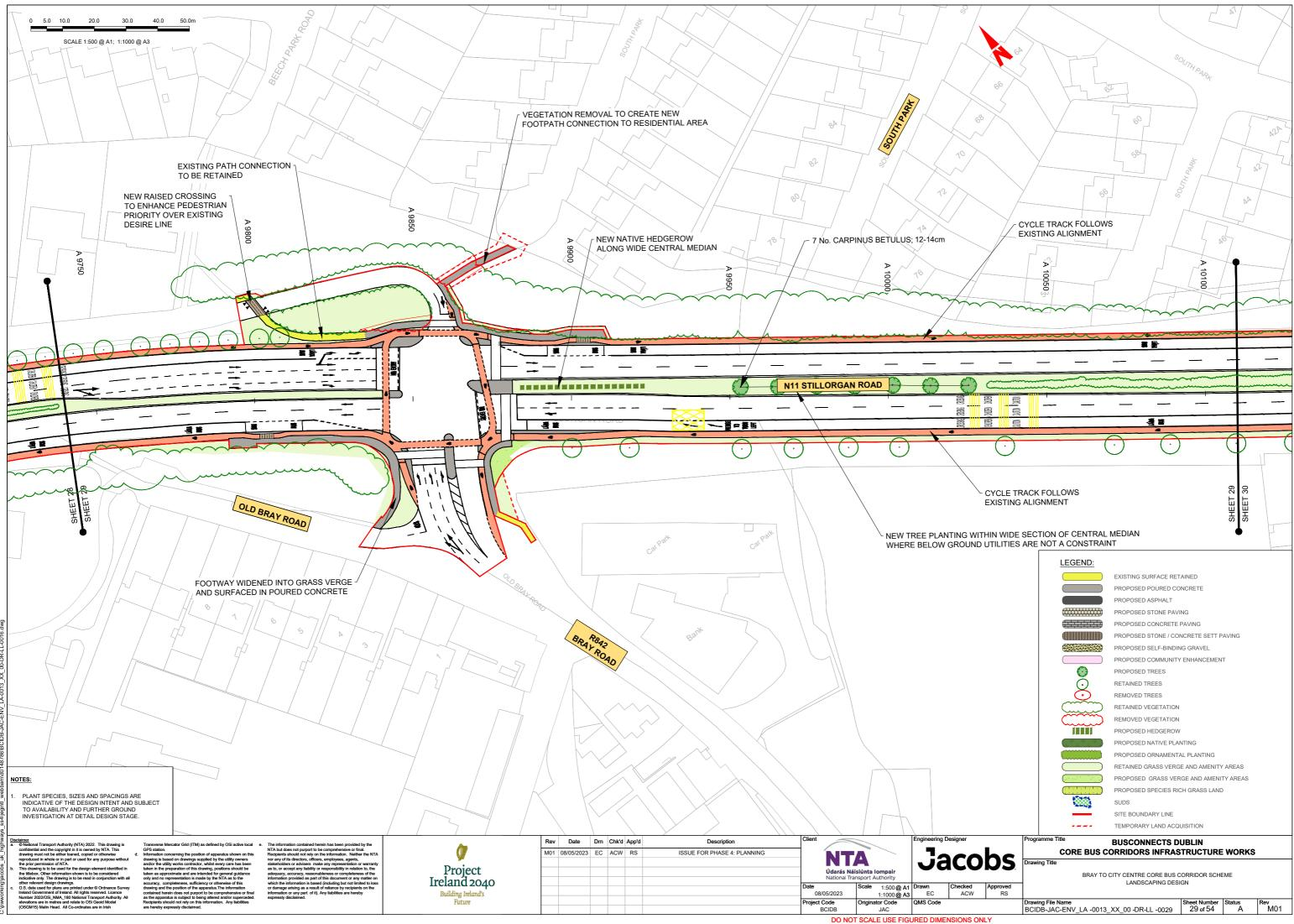


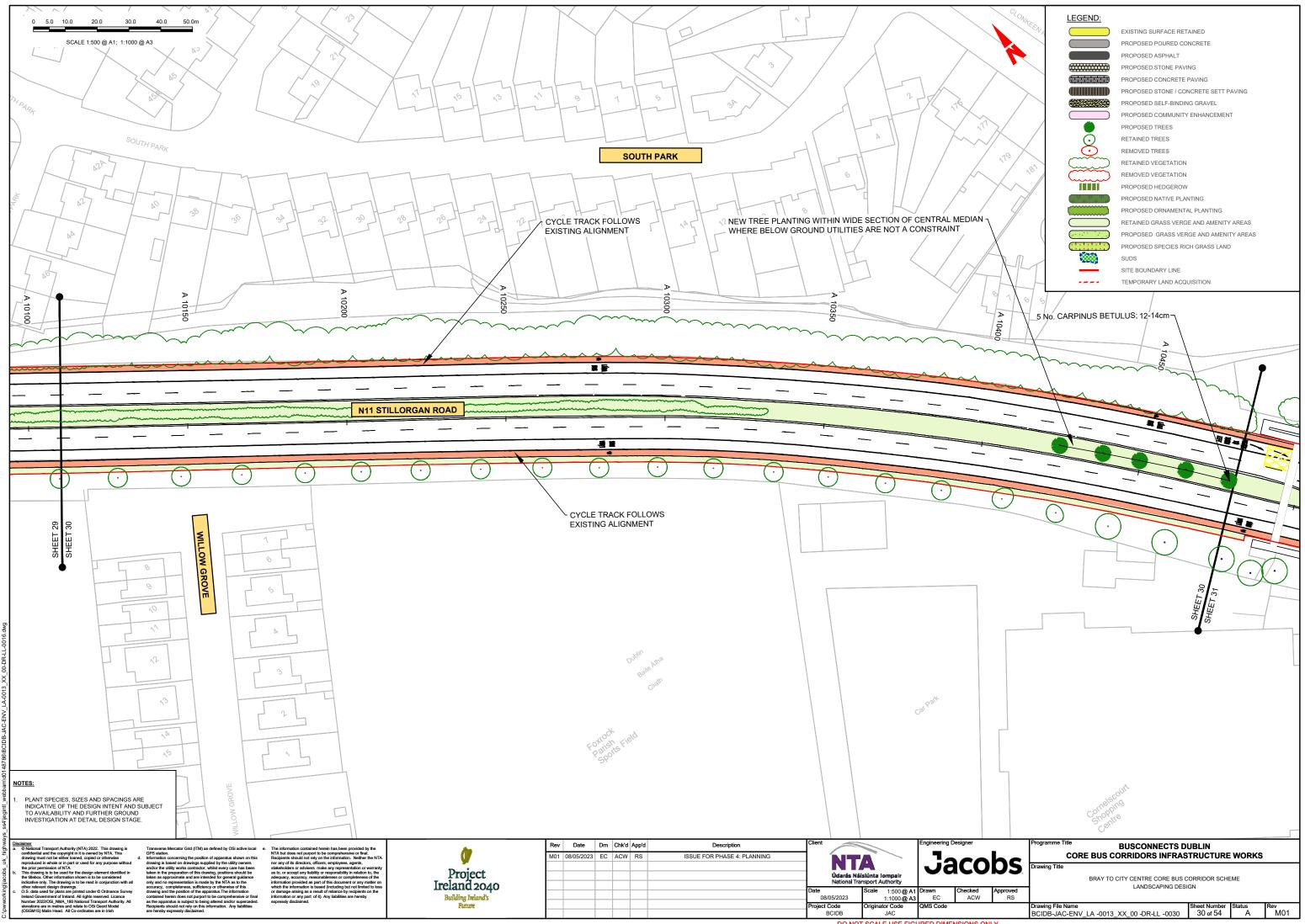


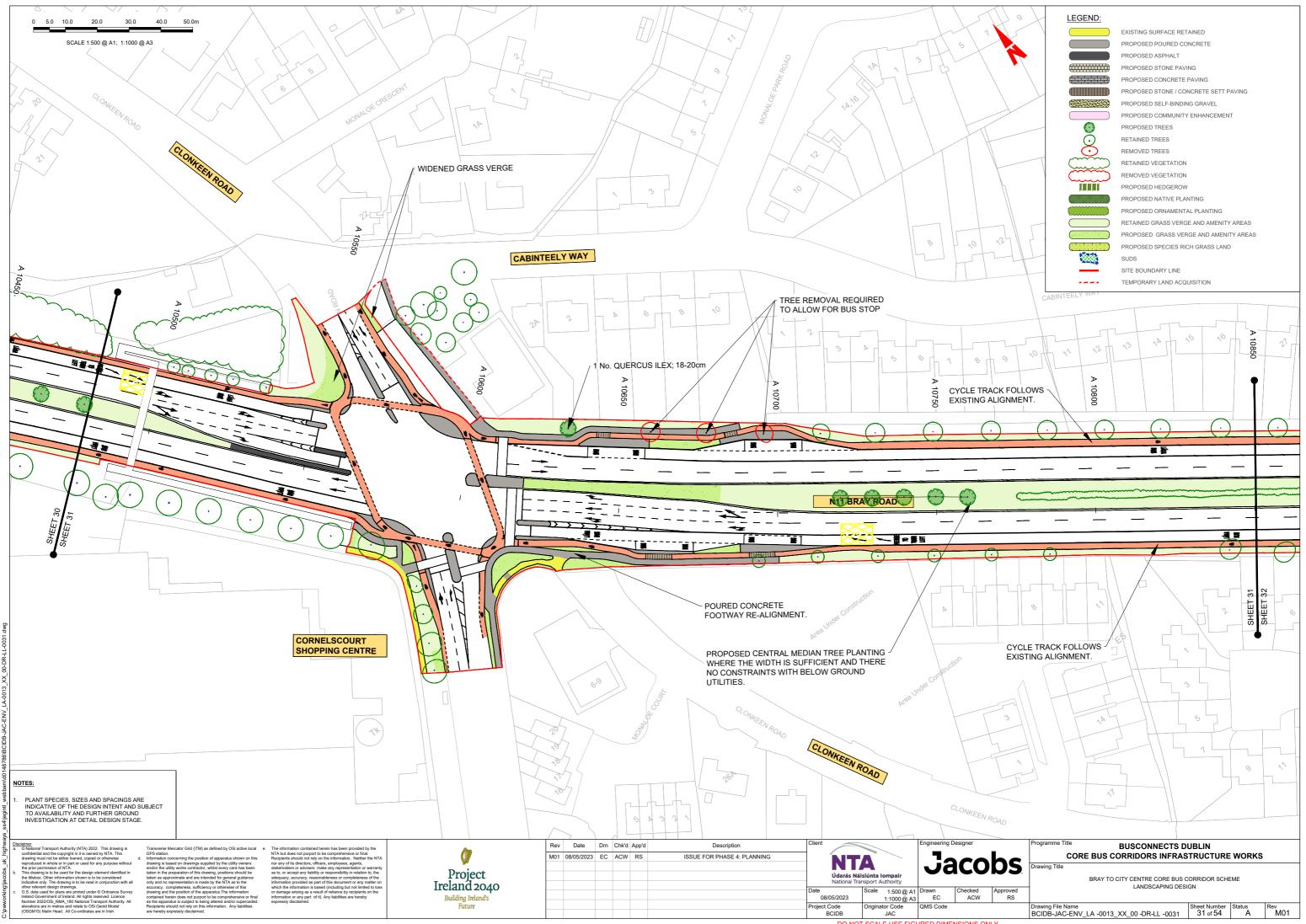




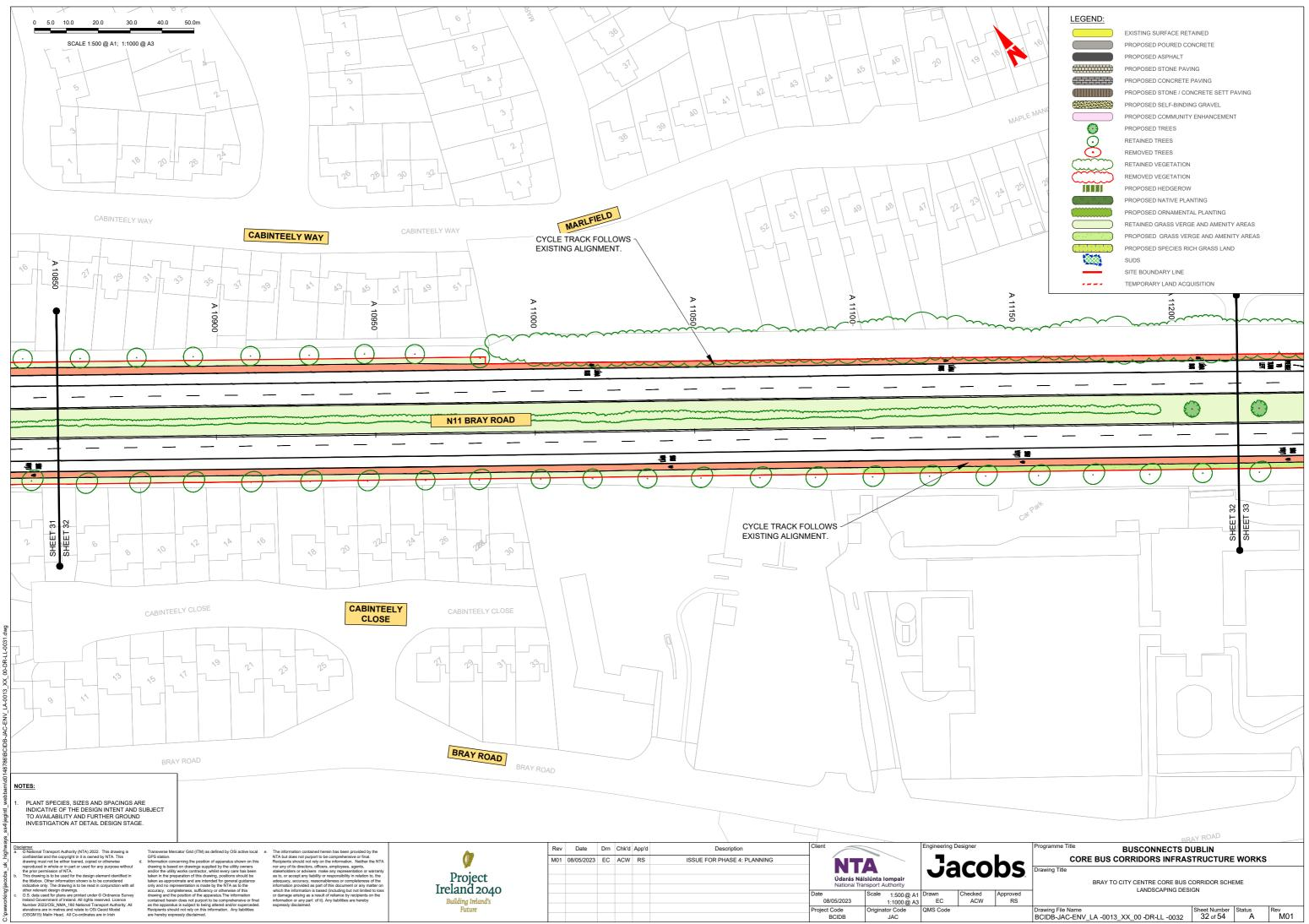


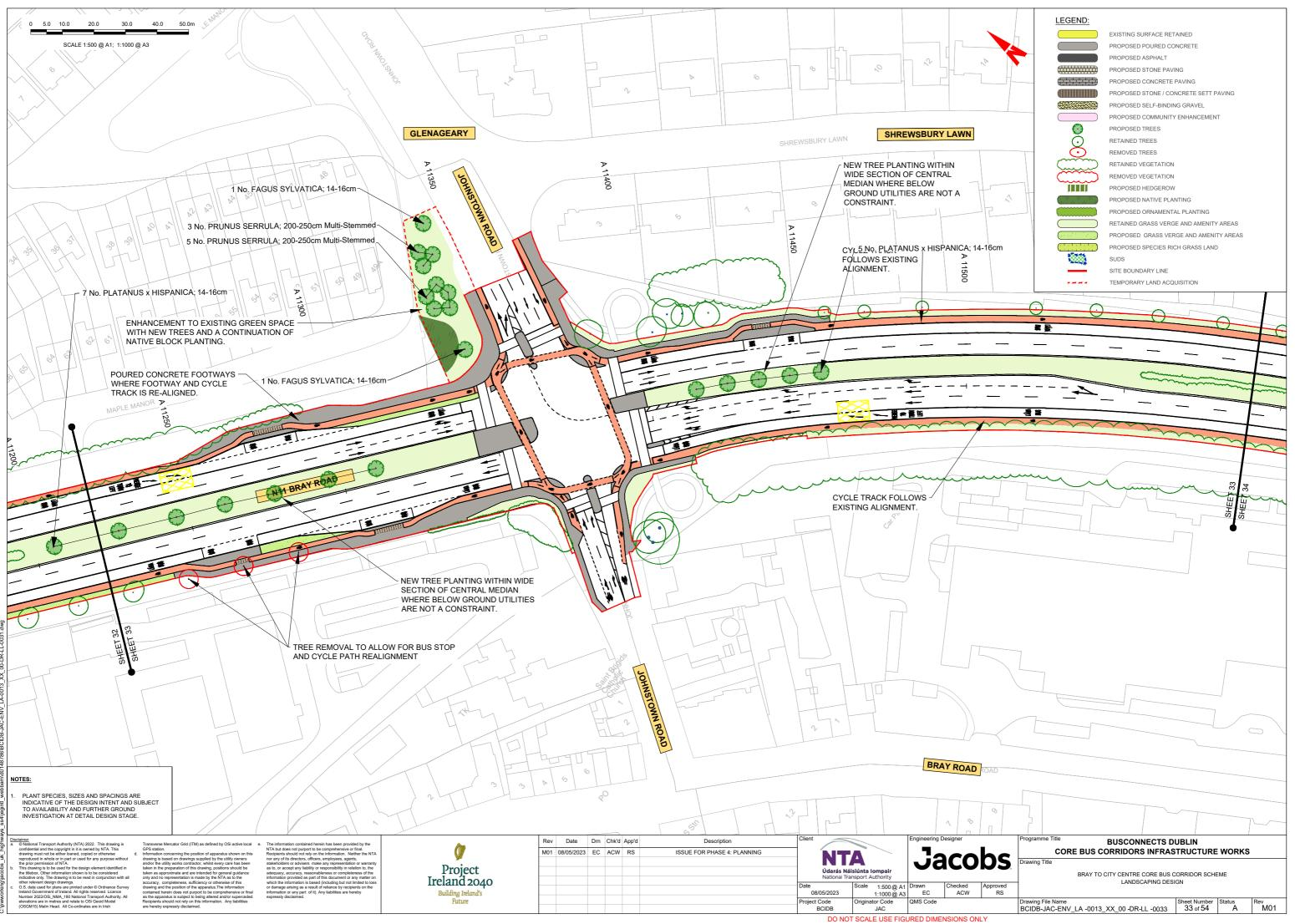


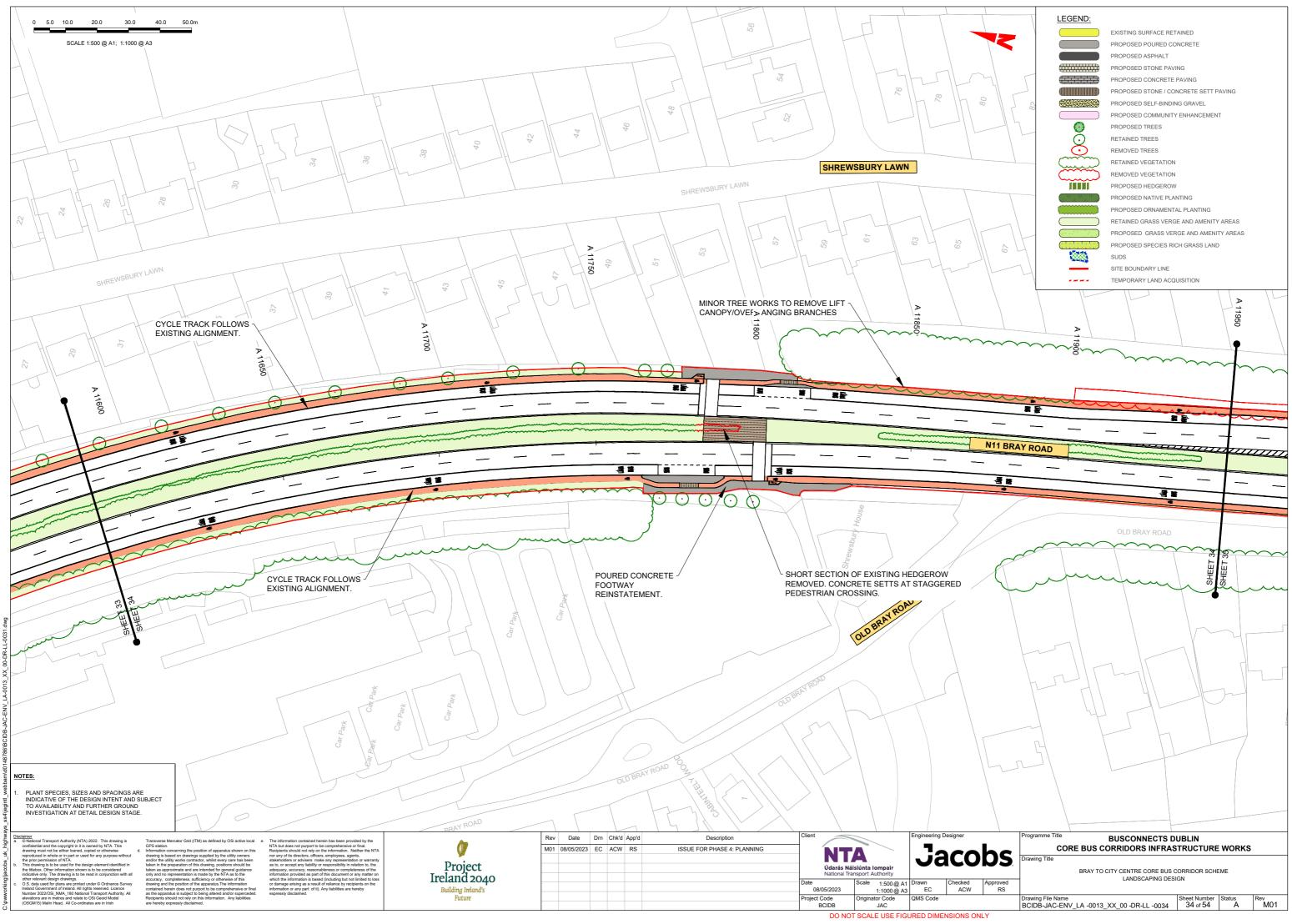


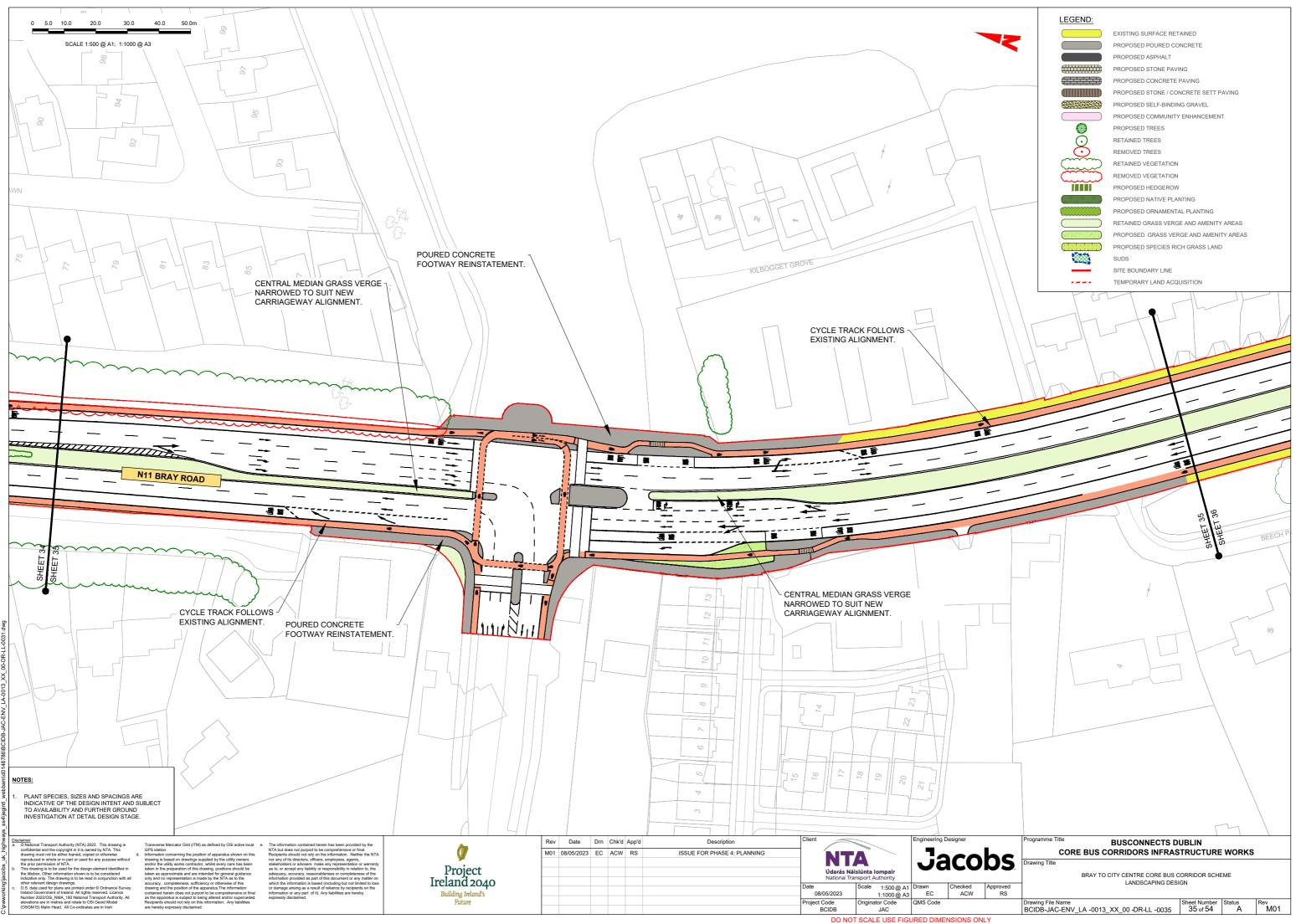


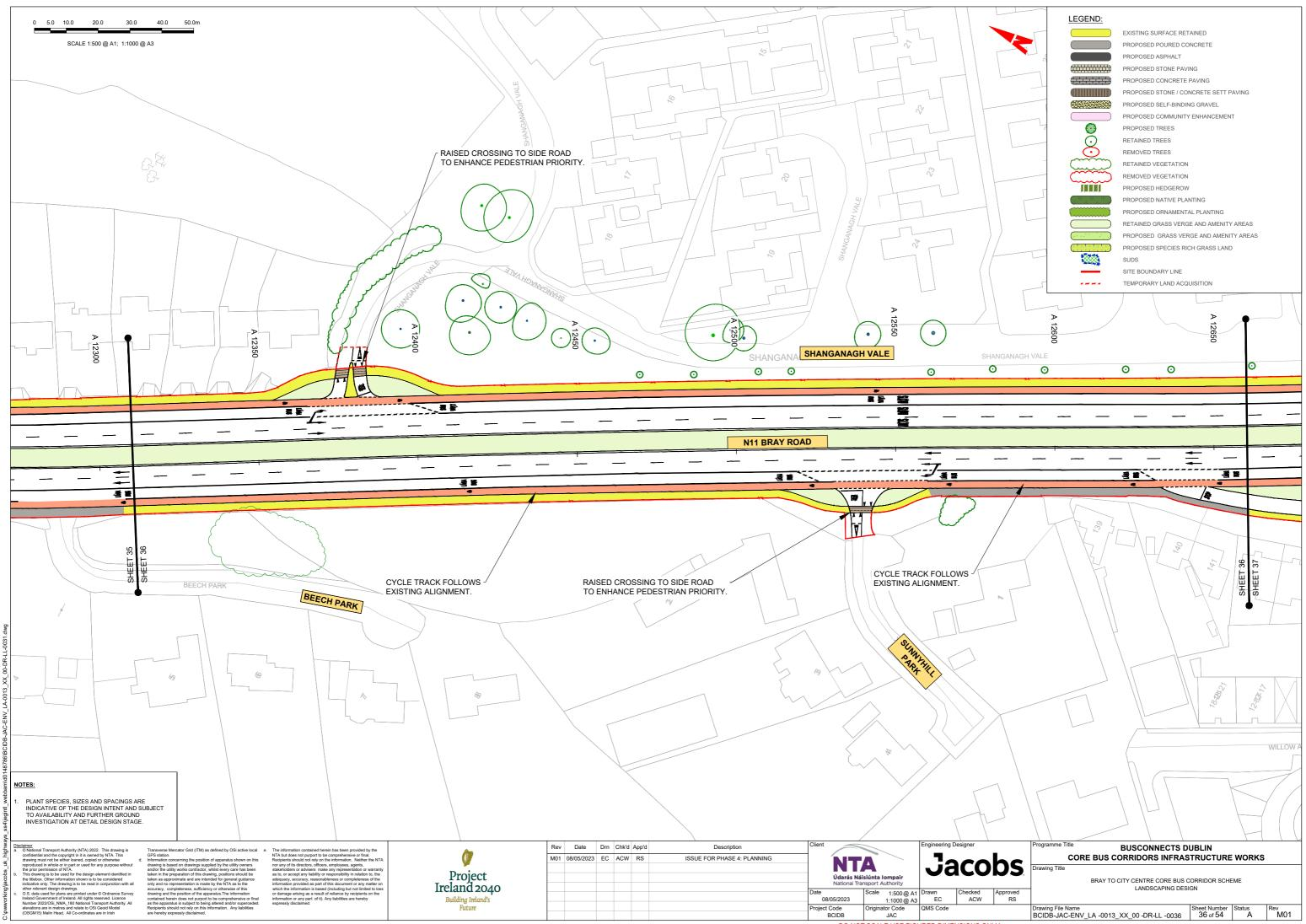
DO NOT SCALE USE FIGURED DIMENSIONS ONLY

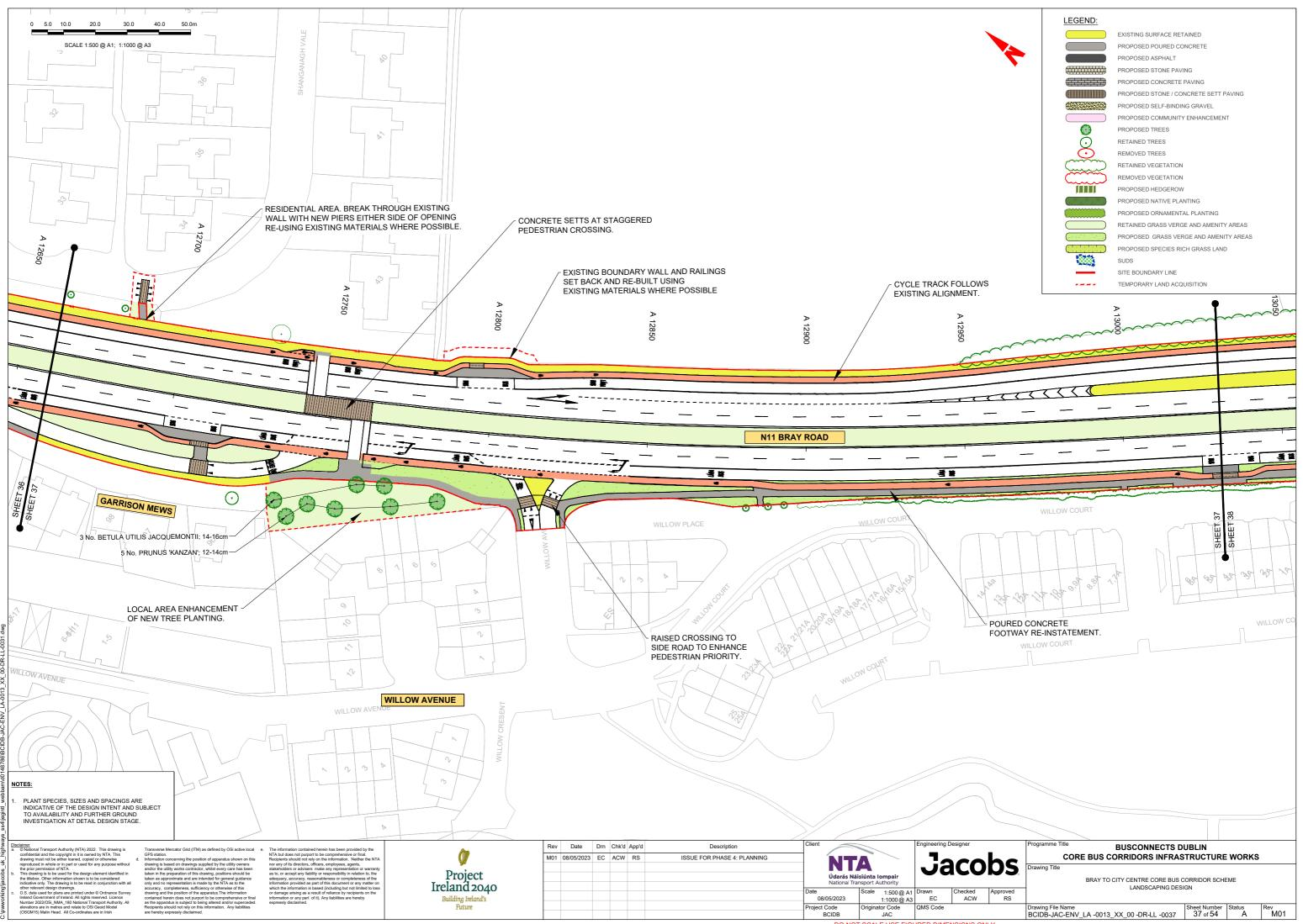


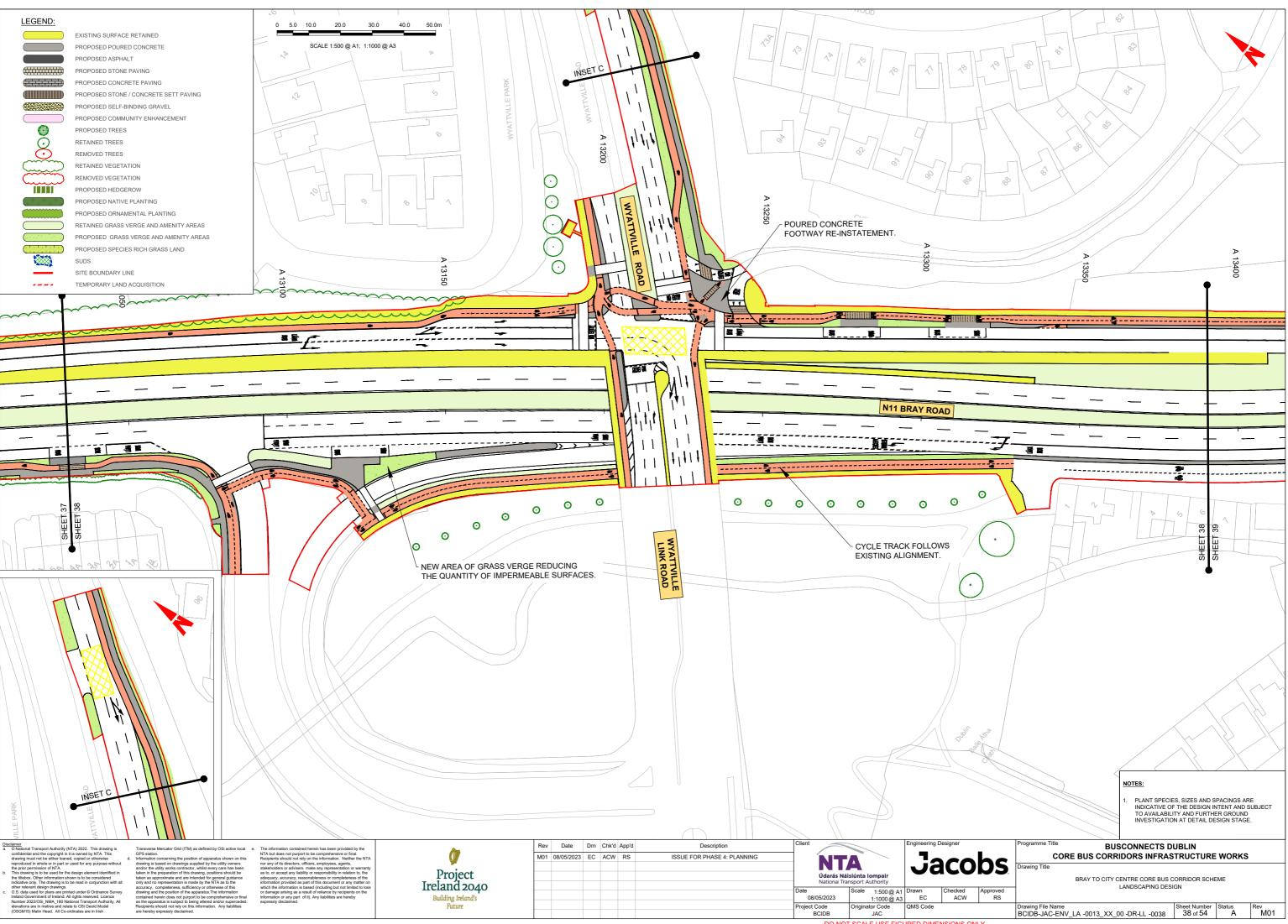


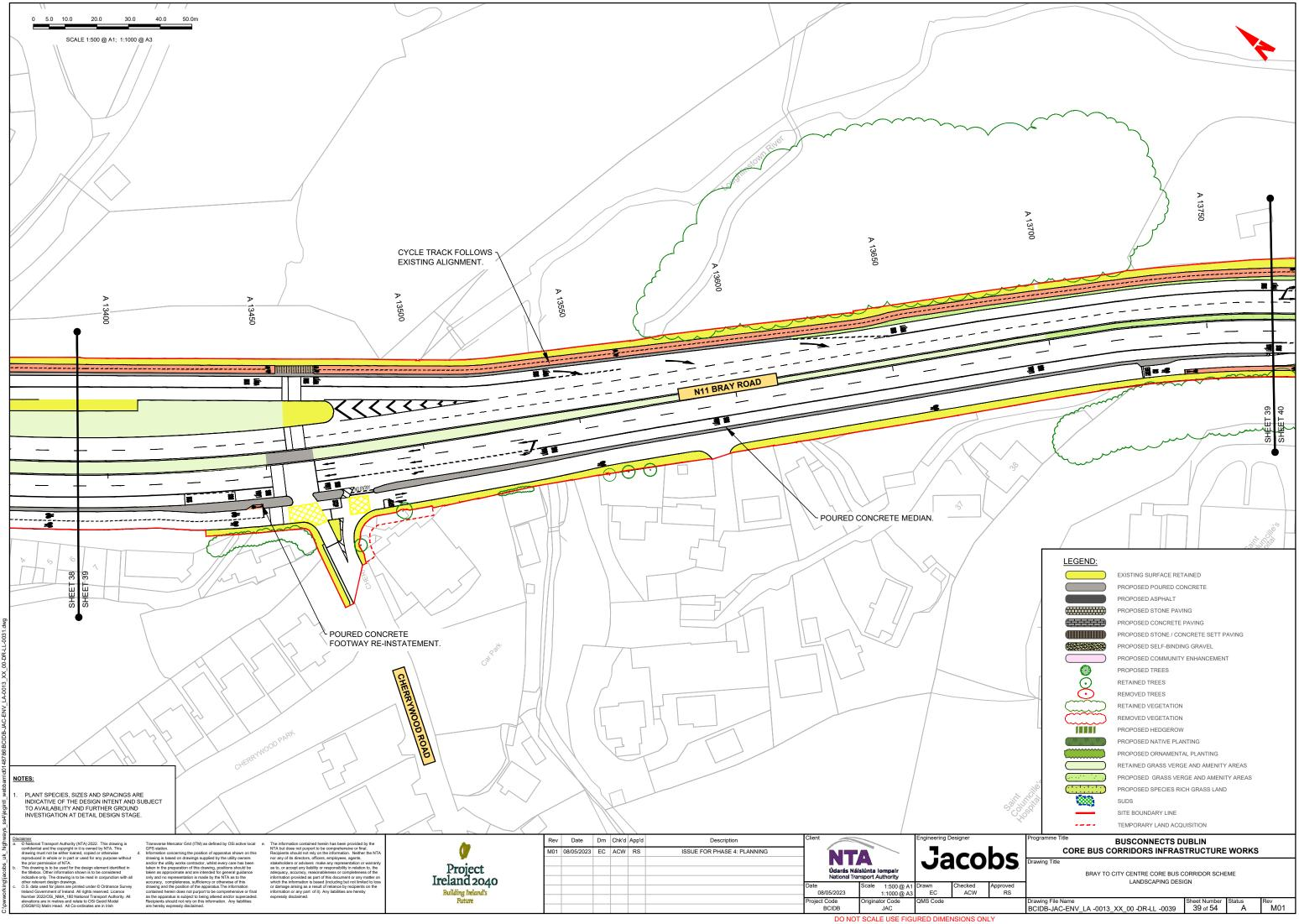


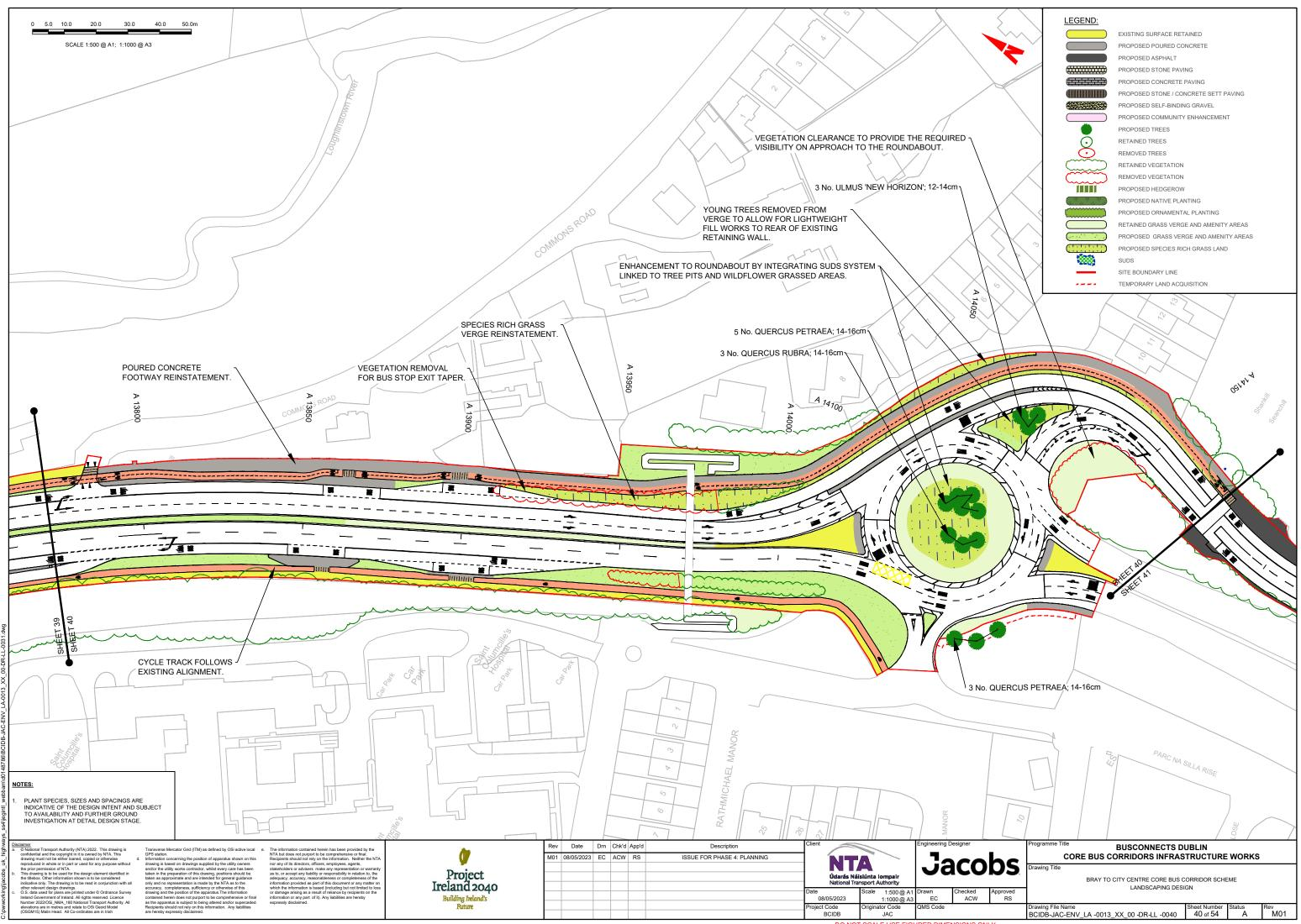




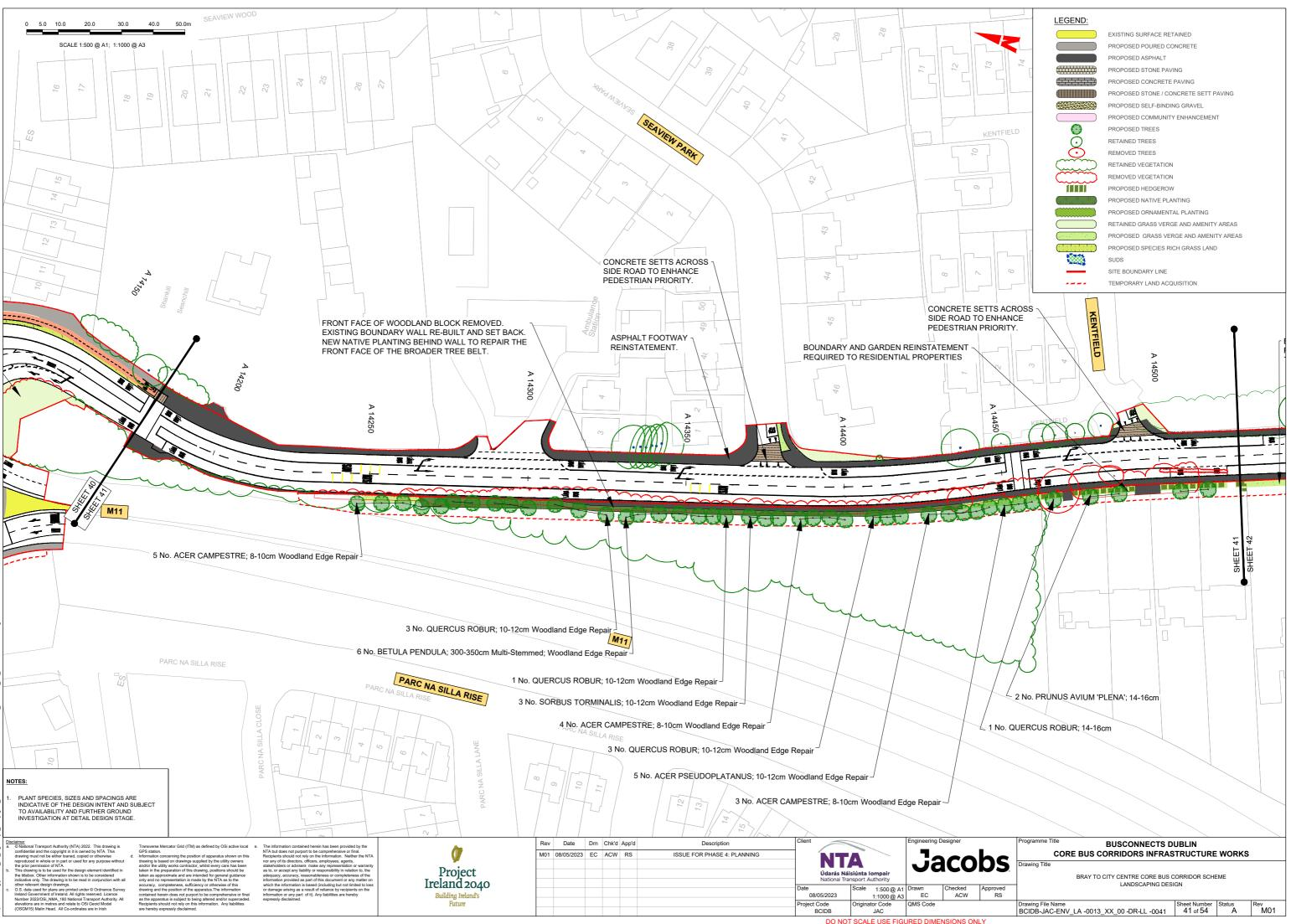


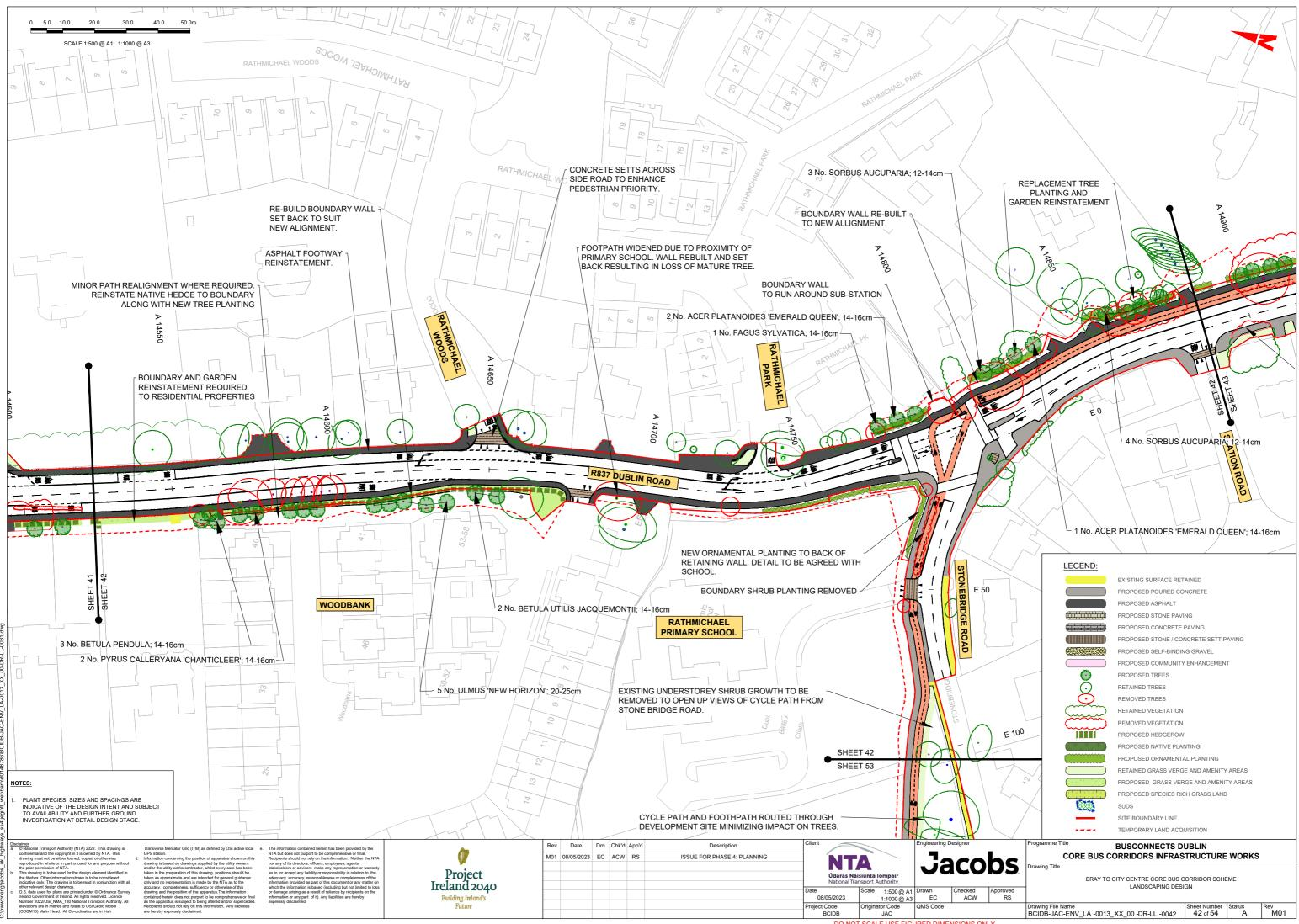




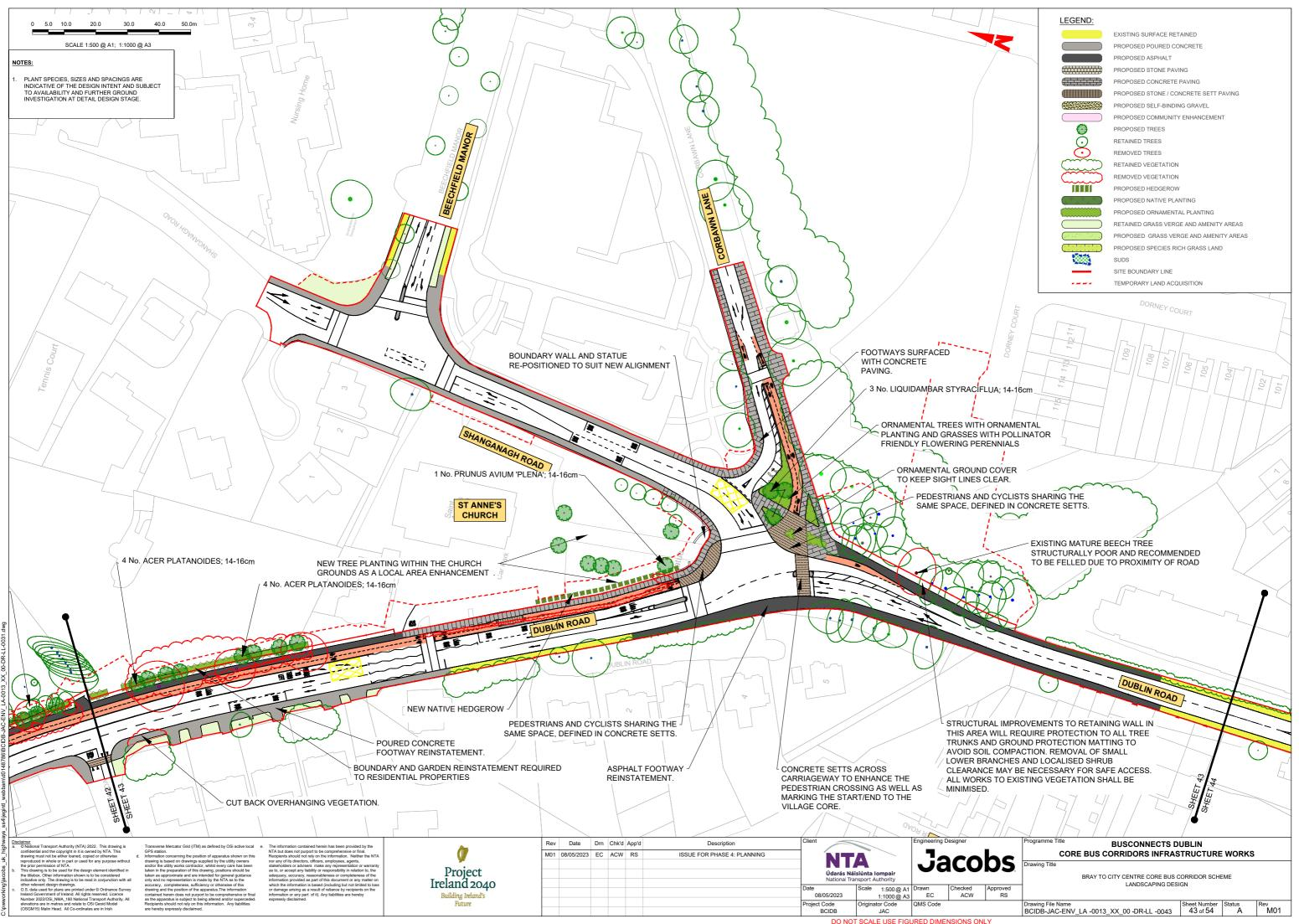


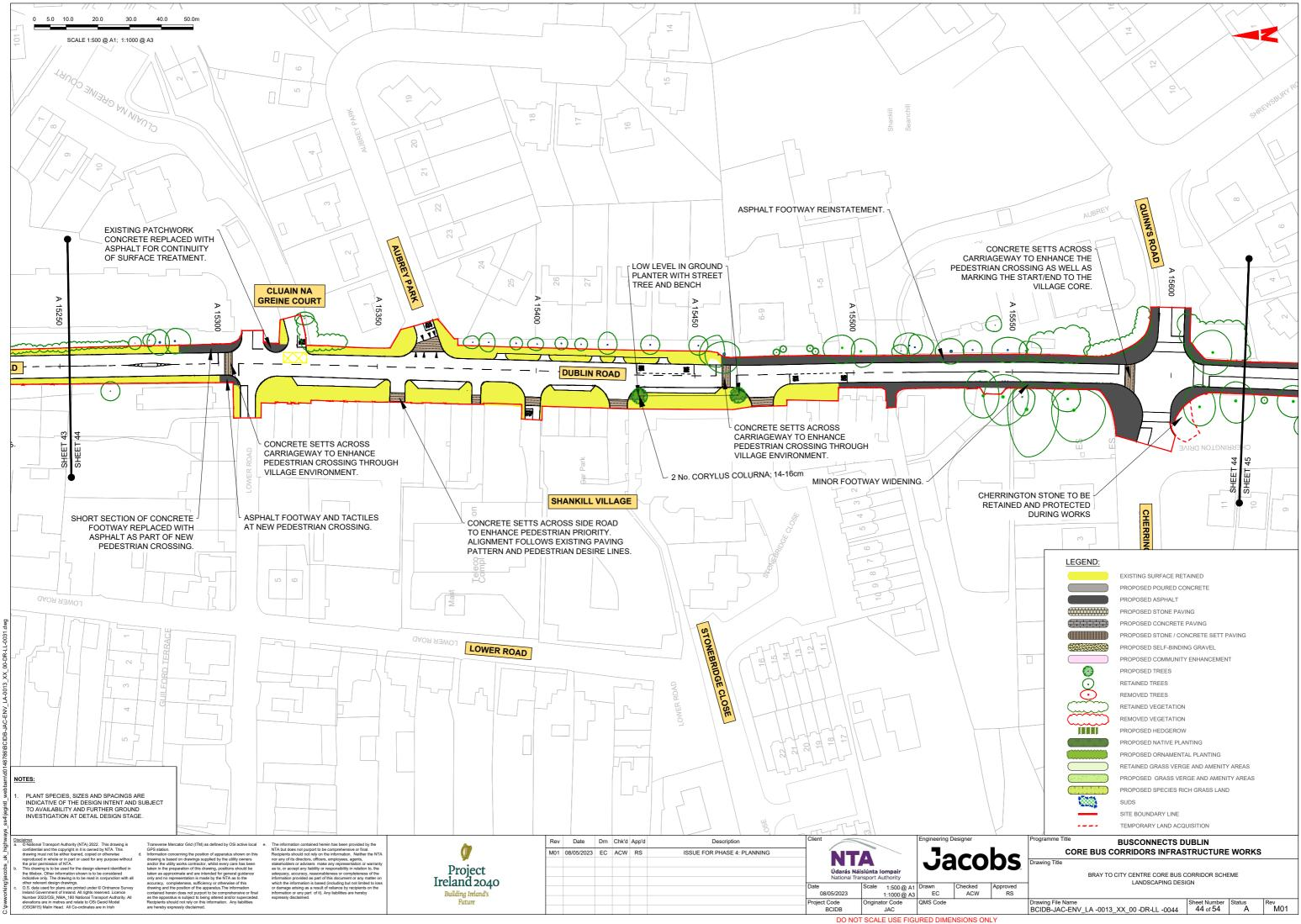
DO NOT SCALE USE FIGURED DIMENSIONS ONLY

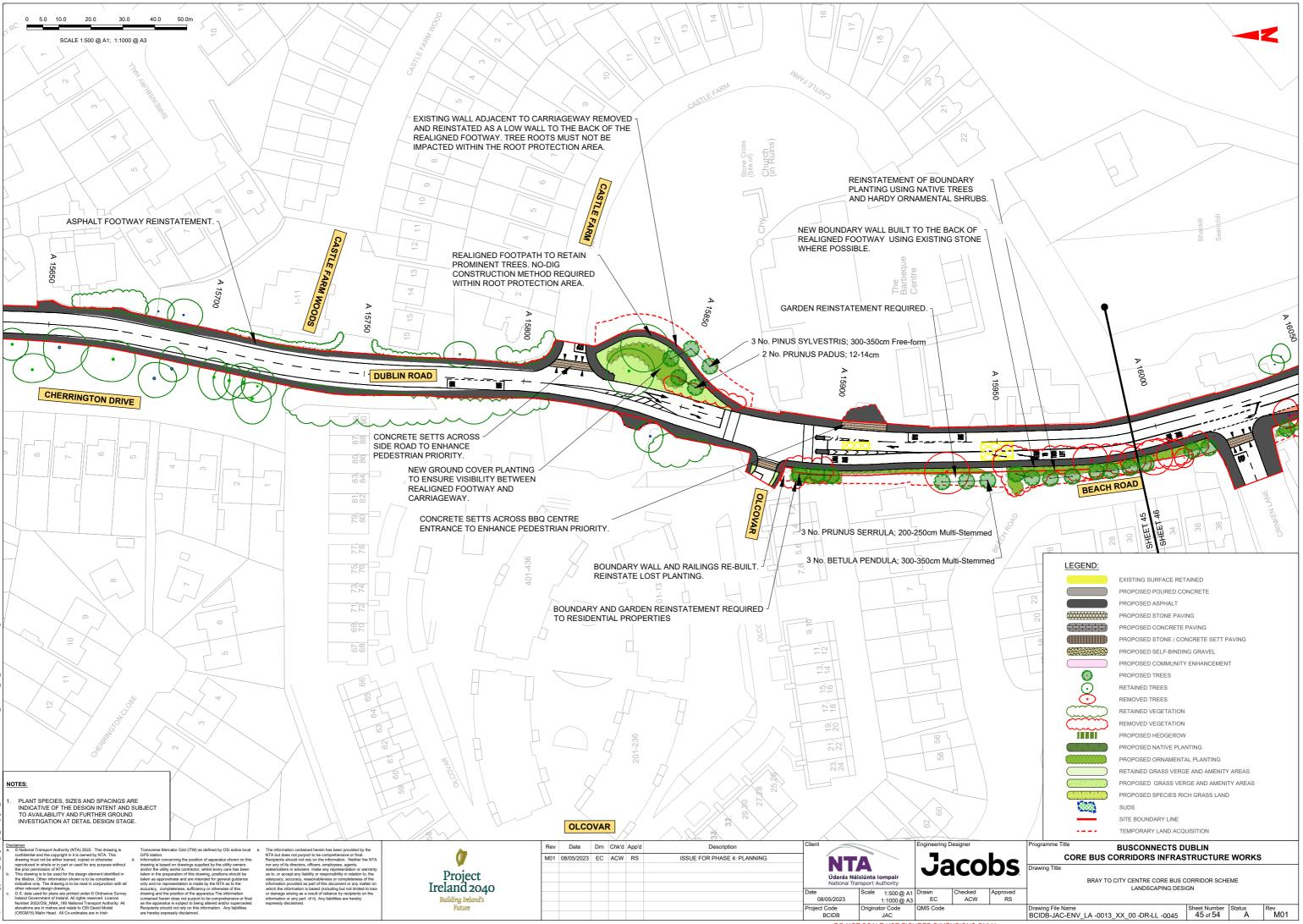




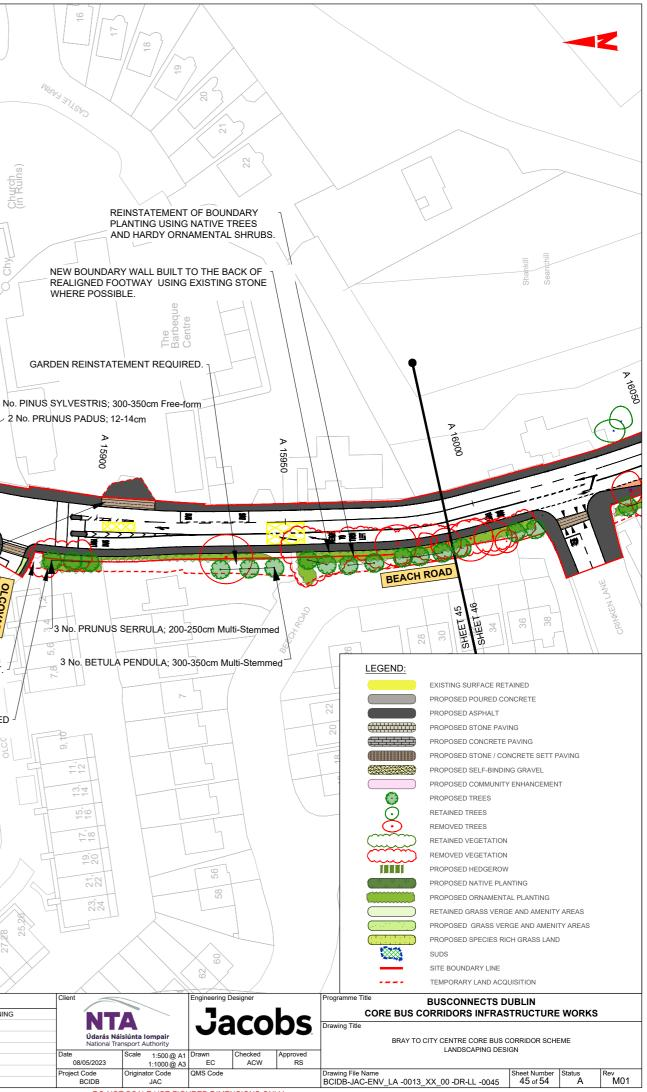
DO NOT SCALE USE FIGURED DIMENSIONS ONLY

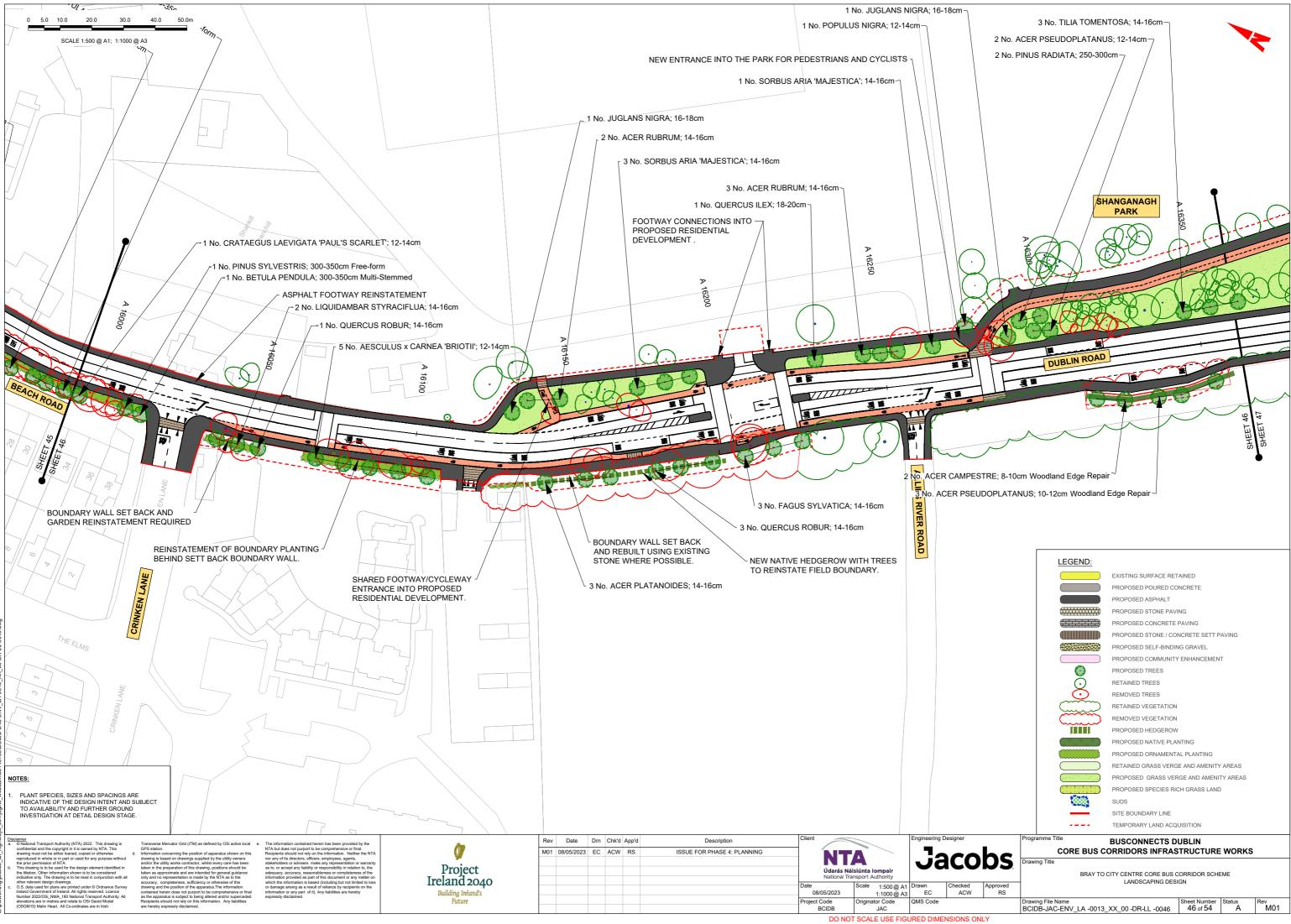


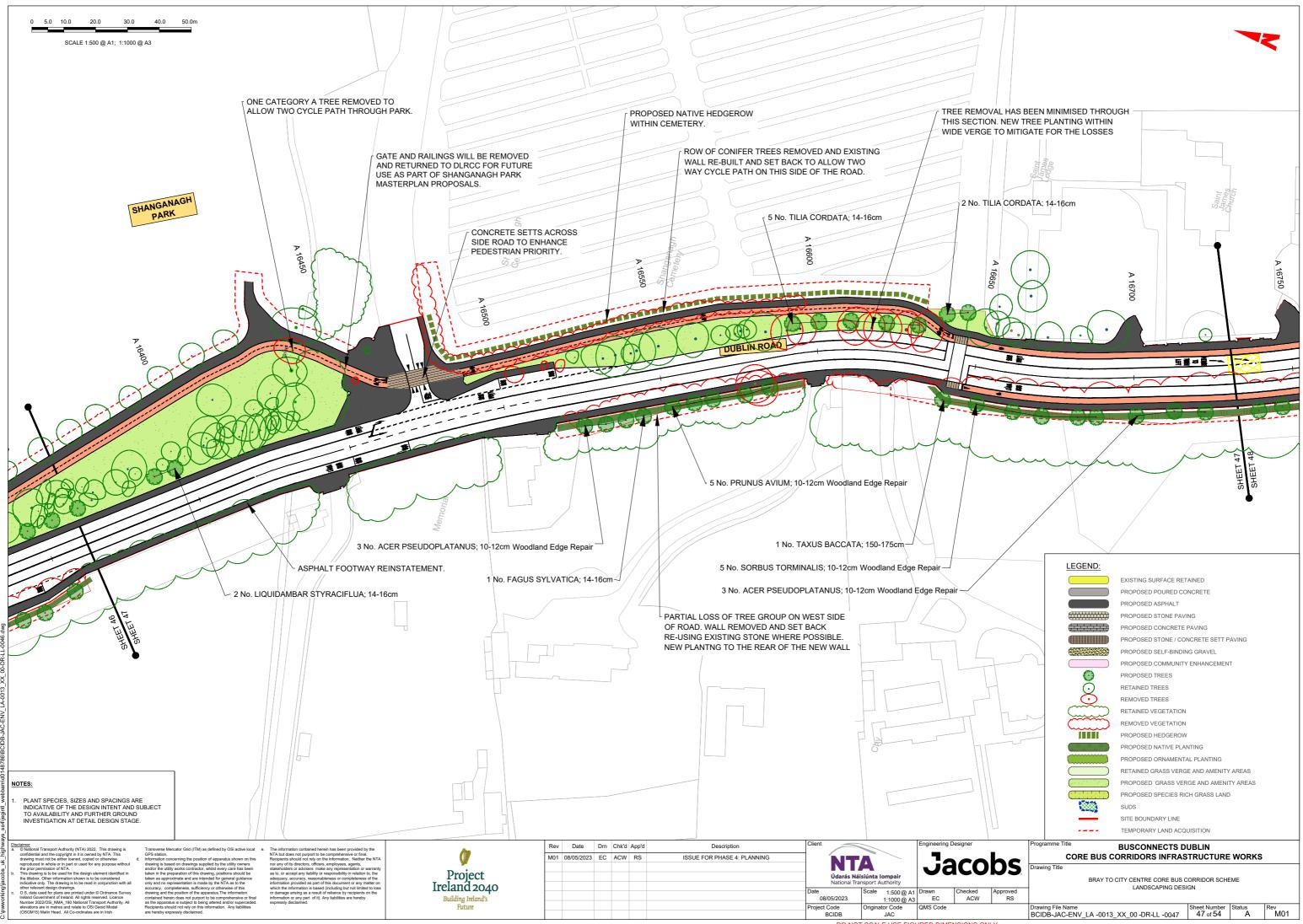


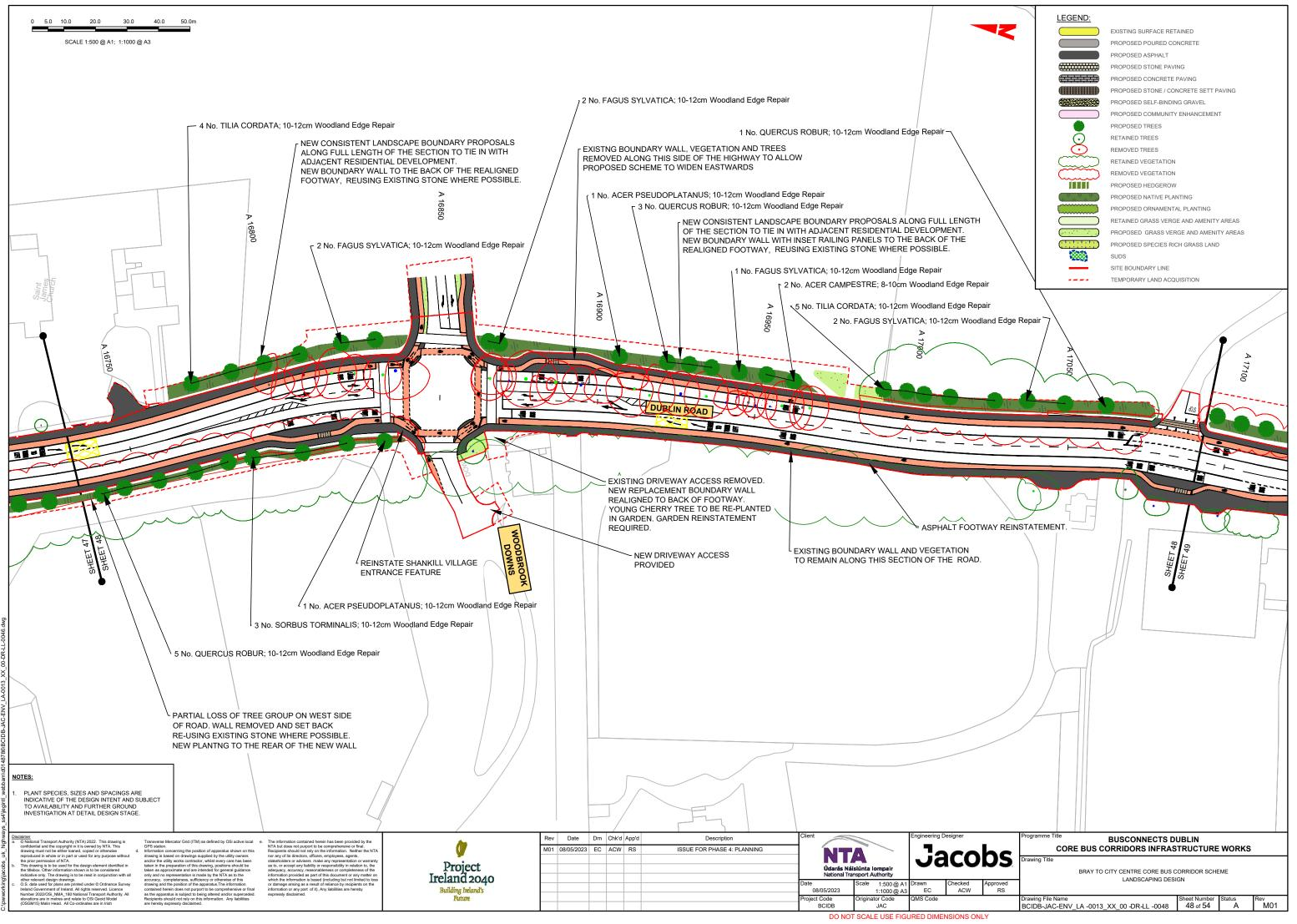


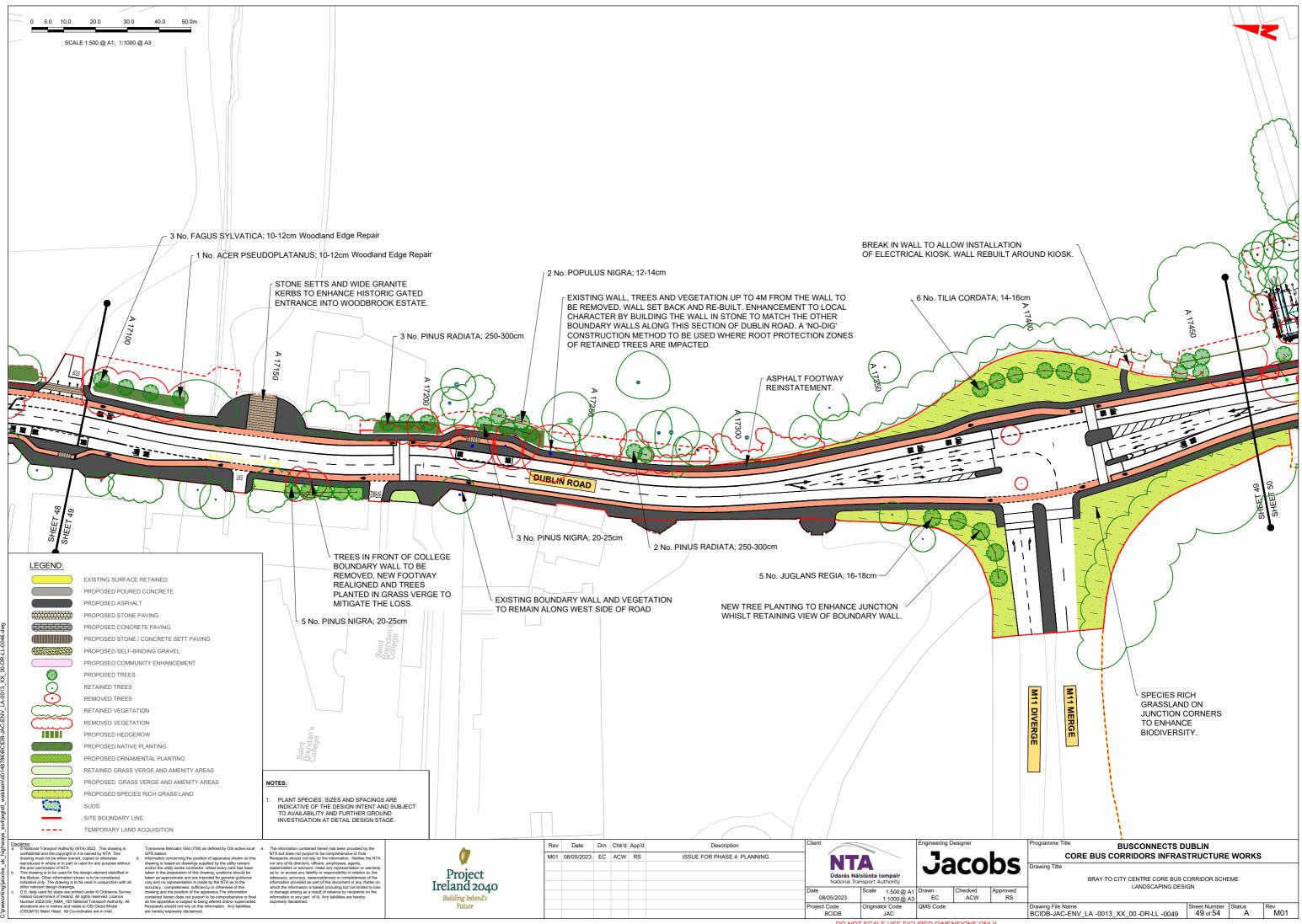
DO NOT	SCALE	USE FIGU	IRED DIMEN	ISIONS ONL

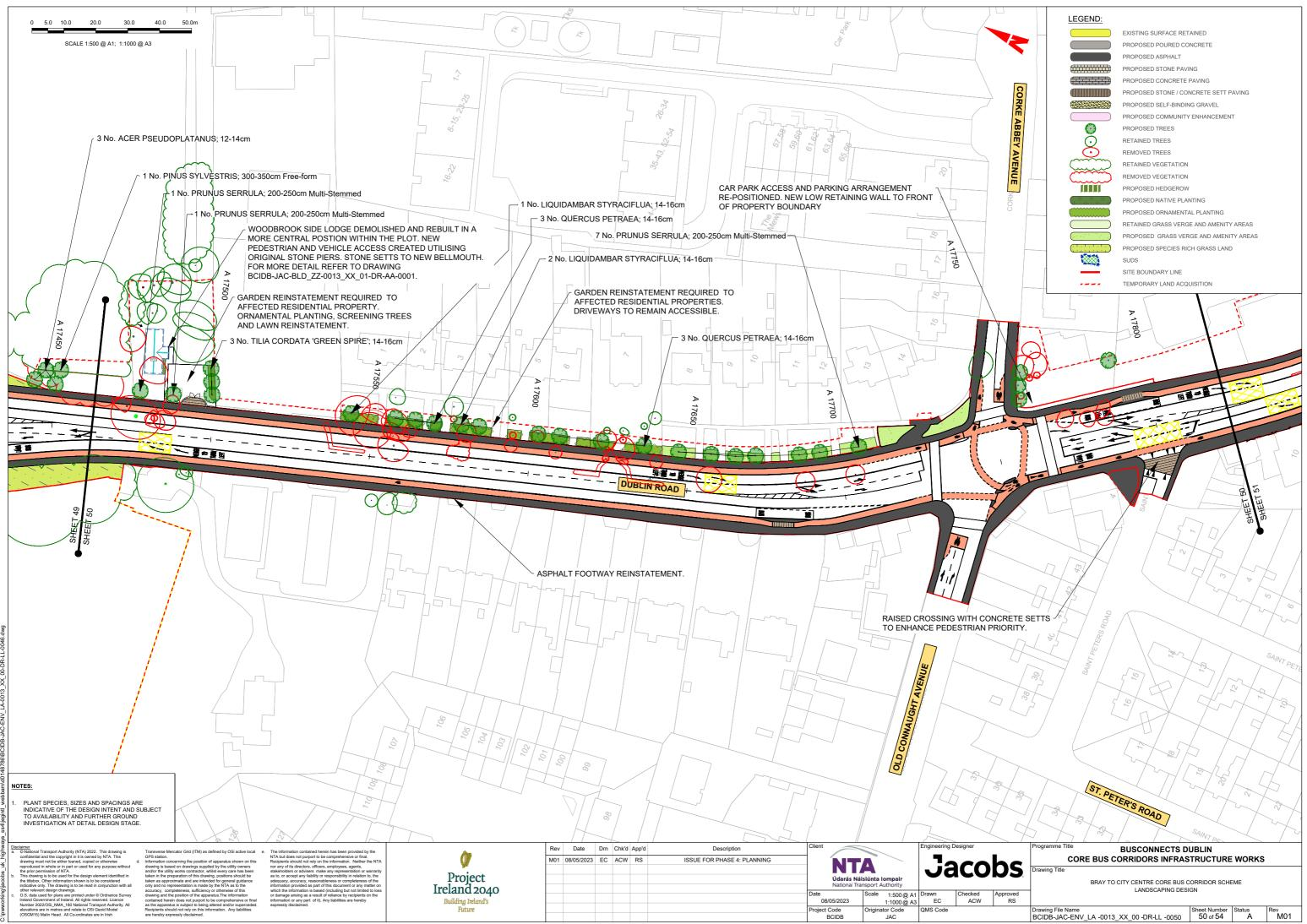


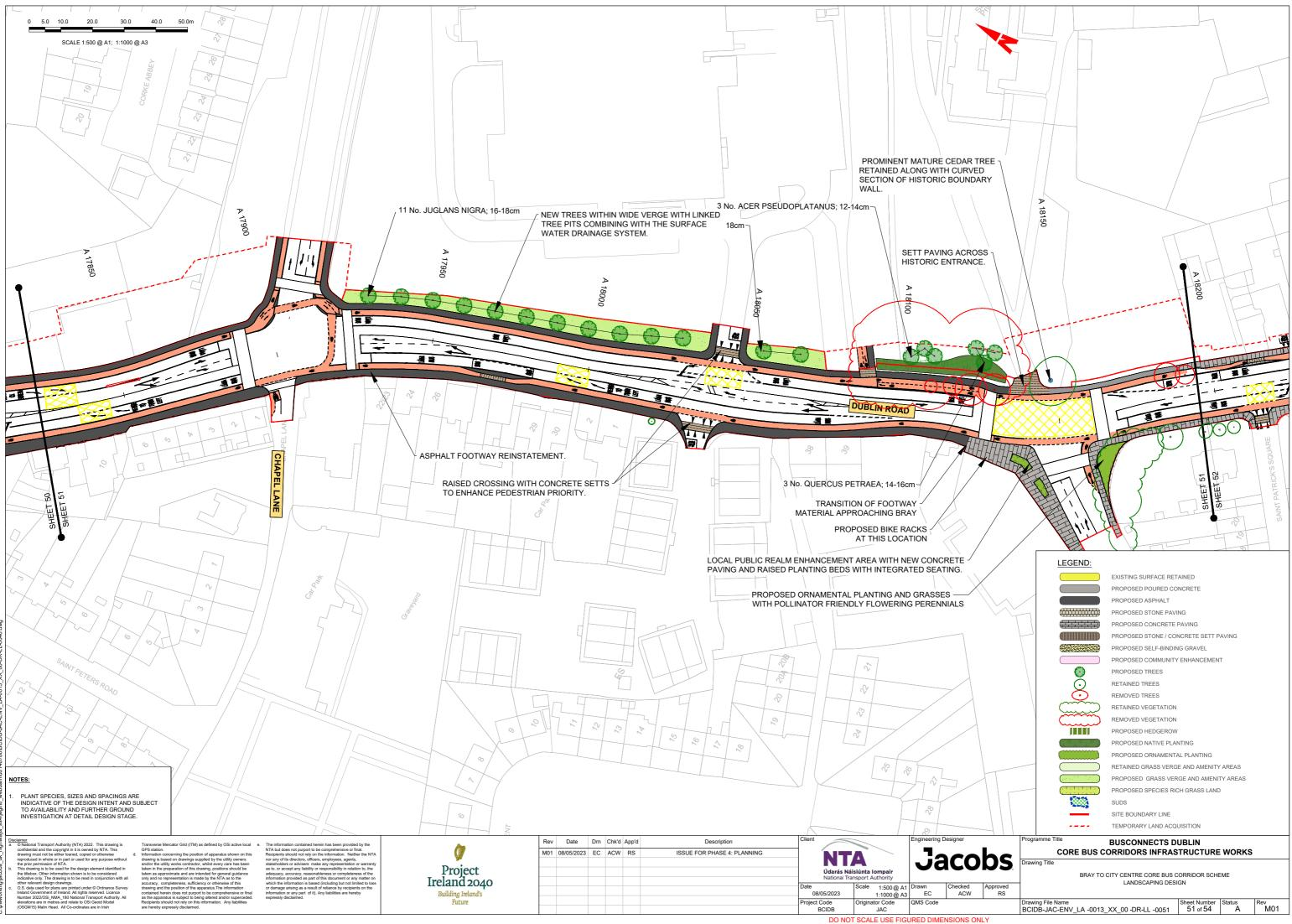


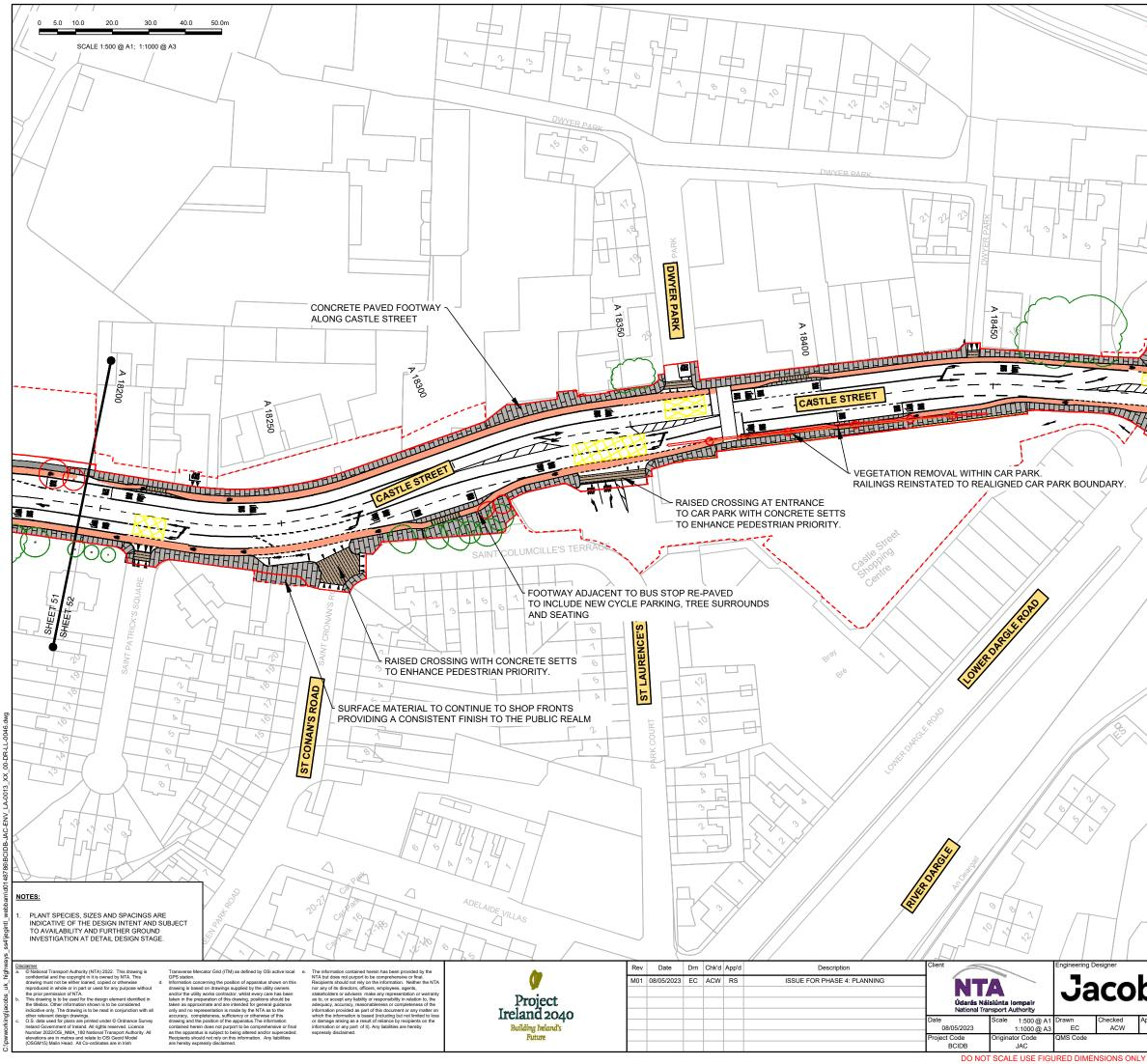












RAVENSWELL ROAD	HWM SEAPOINT ROAD
A 18500	PUBLIC REALM TO BE MADE GOOD FOLLOWING WIDENING
	IN STREE
	EXISTING SURFACE RETAINED PROPOSED POURED CONCRETE PROPOSED ASPHALT PROPOSED STONE PAVING PROPOSED STONE PAVING PROPOSED STONE / CONCRETE SETT PAVING PROPOSED TREES RETAINED TREES RETAINED TREES RETAINED VEGETATION REMOVED VEGETATION PROPOSED HEDCERDY
Programme Title CORE BUS C Drawing Title	PROPOSED HEDGEROW PROPOSED NATIVE PLANTING PROPOSED ORNAMENTAL PLANTING RETAINED GRASS VERGE AND AMENITY AREAS PROPOSED GRASS VERGE AND AMENITY AREAS PROPOSED SPECIES RICH GRASS LAND SUDS SITE BOUNDARY LINE TEMPORARY LAND ACQUISITION BUSCONNECTS DUBLIN CORRIDORS INFRASTRUCTURE WORKS
Approved RS Drawing File Name BCIDB-JAC-ENV_LA -0013	3_XX_00 -DR-LL -0052

ſ		5 No. ULMUS NEW HORIZO	N'; 20-25cm			
	0 5.0 10.0 20.0 30.0 40.0 50.0m		0	- 1- 1- 1-	i	
	SCALE 1:500 @ A1; 1:1000 @ A3		10	Dubli iile A		
¢	cm			Olia Bi		
					SHEET 42	1.74-1-
		4			SHEET 53	H.V.
		13	CYCLE PA	TH AND FOOTHPATH ROUTED THROU	GH	
		4	DEVELOPI	MENT SITE MINIMIZING IMPACT ON TRI	ES.	
		T typ				(\cdot, \cdot)
		TATIX			4	X
		type I I I F	AF			
		Tel Ister				KAN
		1 " Att				
		the last			X	
					A A	
				'NO DIG' CONSTRUCTION ME		
				USED WHERE CYCLE PATH/F ROUTED THROUGH EXISTING	OOTPATH IS	
		$\langle \rangle$				
						- ₽ (.
						L L
-						THE !
					IDGE LANE	
				STONEB	RIDGE LANE	a
					- Of	
					Ę	ĝ3
					10	
					< 35 SJ	
					- AAAAAAAAAAAAAAAAAAAAAAAAAAAAAAAAAAAA	
					(TEN TO	E 250 XISTINE
					.0E	XISTING
					And 2	, AC
				ر کر		
						1300
6mp.					15	
L-U040					\downarrow	
				$\langle \rangle \langle \rangle \langle \rangle \langle \rangle \rangle$		
2					E 292	
1-0013					\prec	
			OVOY STILY			
			s Mrs		\frown	
				\sim 1/ \downarrow		
49/90/						
	NOTES:					
webbs	1. PLANT SPECIES, SIZES AND SPACINGS ARE					
deginti_	INDICATIVE OF THE DESIGN INTENT AND SUBJECT TO AVAILABILITY AND FURTHER GROUND	5477				
S_554\	INVESTIGATION AT DETAIL DESIGN STAGE.				\sim	
Igrway	Disclammer a. © National Transport Authority (NTA) 2022. This drawing is Transverse Mercator Grid (ITM) as defined by OSI active local e. The information contained textus and the texture due to the option of the textus. The textus of the textus of		Rev Date Drn Chk'd App'd	Description		ingineering Designer
H N	confidential and the copyright in its owned by NTA. This GPS station. The comprehensive or final. Graving must not be either located, copied or chemised and information concerning the position of apparatus shown on this reproduced in whole or in part or used for any purpose without the noir commission of NTA. The other shows and the state of the state	- I	M01 08/05/2023 EC ACW RS ISSUE	FOR PHASE 4: PLANNING	TA	Jaco
Jacob	b. This drawing is to be used for the design element identified in taken in the preparation of this drawing, positions should be as to, or accept any liability or responsibility in relation to, the the titlebcor. Other information shown is to be considered taken as approximate and are intended for general guidance adequacy, accuracy, reasonableness or completeness of the indicative only. The drawing is to be read in compution with all only and no representation is made by the NTA as to the information provided as part of this document or any mattero	Project		Údará Nation	ás Náisiúnta Iompair nal Transport Authority	
vorking	other relevant design drawings. c. O.S. data used for plans are printed under © Orthances Druyer Ireland Cover for plans are printed under © Orthance Survey Ireland Cover for plans are printed under © Orthance Sur			Date 08/05/2023	3 Scale 1:500@A1 C 1:1000@A3	EC ACW
wwd.;	Number 2022/OSI_IMAR, 180 National Transport Authority, Al as the apparatus is subject to being altered and/or superceded. expressly disclaimed. elevations are in mertes and relate LO SI Gooli Model Recipients should not rely on this information. Any liabilities expressly disclaimed. (OSGM15) Malin Head. All Co-ordinates are in Irish are hereby expressly disclaimed. expressly disclaimed.	Future		Project Code BCIDB		MS Code

. E 100	
	2 0
STONEBRIDGE ROAD	
ACAD	P
E 200	
^Y Le Q	
	EXISTING SURFACE RETAINED PROPOSED POURED CONCRETE PROPOSED ASPHALT PROPOSED STONE PAVING
	PROPOSED CONCRETE PAVING PROPOSED STONE / CONCRETE SETT PAVING PROPOSED SELF-BINDING GRAVEL PROPOSED COMMUNITY ENHANCEMENT
	PROPOSED TREES RETAINED TREES REMOVED TREES RETAINED VEGETATION REMOVED VEGETATION
	PROPOSED HEDGEROW PROPOSED NATIVE PLANTING PROPOSED ORNAMENTAL PLANTING RETAINED GRASS VERGE AND AMENITY AREAS PROPOSED GRASS VERGE AND AMENITY AREAS
	PROPOSED SPECIES RICH GRASS LAND SUDS SITE BOUNDARY LINE TEMPORARY LAND ACQUISITION
Discount for the second	BUSCONNECTS DUBLIN JS CORRIDORS INFRASTRUCTURE WORKS
Approved RS	AY TO CITY CENTRE CORE BUS CORRIDOR SCHEME LANDSCAPING DESIGN
Drawing File Name BCIDB-JAC-ENV_LA - DNLY	Sheet Number Status Rev 0013_XX_00 -DR-LL -0053 53 of 54 A M01

