

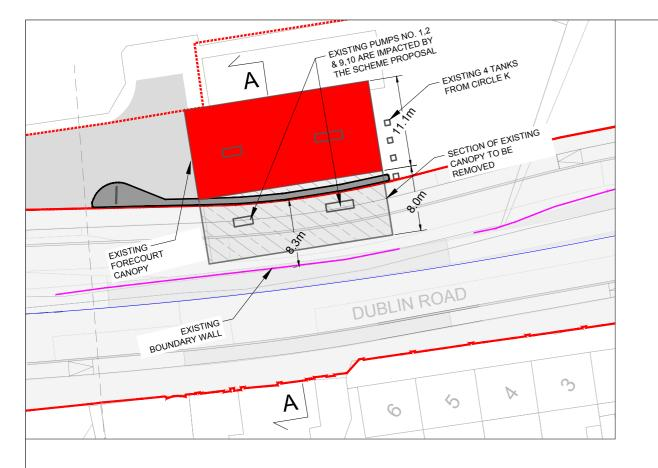
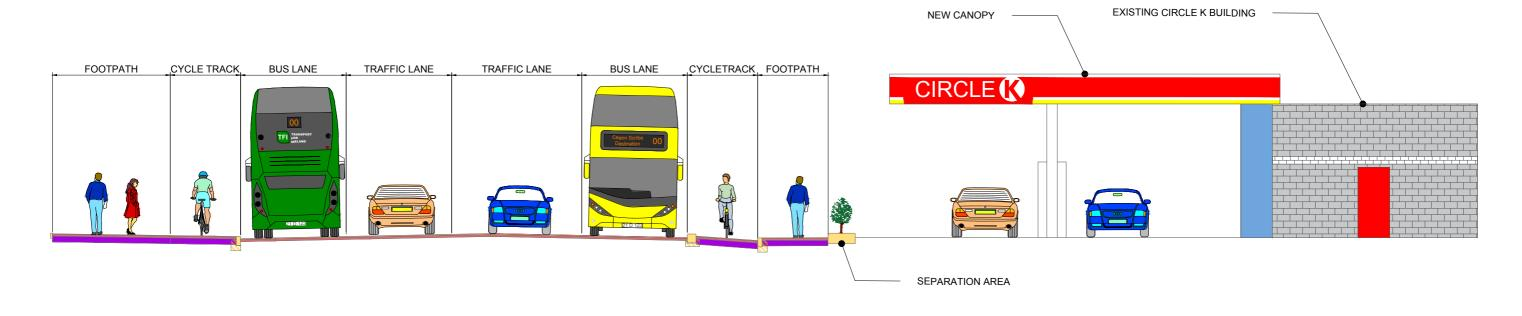
Circle K General Arrangement









SECTION A-A

Transverse Mercator Grid (ITM) as defined by OSI active local 6PS station.

GPS station.

Information concerning the position of apparatus shown on this cleeping should not rely on the information concerning the position of apparatus shown on this



CI	Description	App'd	Chk'd	Dm	Date	Rev
	ISSUE FOR PHASE 4: PLANNING	RS	LH	00	09/05/2023	M01
Da						
Pr						

Scalas Shown @ A1 Drawn
As Shown @ A3 OO
Originator Code
JAC

Drawn
OO
QMS Code

Jacobs

BUSCONNECTS DUBLIN CORE BUS CORRIDORS INFRASTRUCTURE WORKS

> BRAY TO CITY CENTRE SCHEME CIRCLE K GENERAL ARRANGEMENT

> > Sheet Number 01 of 01

Drawing File Name
BCIDB_JAC_SPW_AW-0013_XX_00_DR_001