Appendix A6.3 Junction Design Report



Jacobs

Contents

1.	Introduction	1
2.	Methodology	2
2.1	Transport Modelling	2
2.2	People Movement	5
3.	Junctions Assessed	7

1. Introduction

This report has been prepared to document the evolution of the design of key junctions along the Bray to City Centre Scheme (hereafter referred the Proposed Scheme). In addition, the report presents the junction assessment results for the final scheme design which demonstrate the expected operation of the junction.

Finally, a theoretical assessment has been carried out to demonstrate the capacity of the junctions for all modes. The methodology adopted is elaborated upon in the following sections.

2. Methodology

The proposed scheme has been designed over the course of a number of years, and during this period the design principles have evolved to improve the movement of people through the junctions for all modes. The final design principles which guided the junction design are documented in the BusConnects Preliminary Design Guidance Booklet. This document sets out the four typical junction arrangements adopted on the project as follows:

- Junction Type 1 Both bus lanes are dedicated lanes up to the junction stop line and general straight ahead and left-turning traffic is restricted to one lane;
- Junction Type 2 As per Junction Type 1 but with left turning traffic crossing the bus lane into a dedicated left turn lane in advance of the stop line;
- Junction Type 3 Bus lanes are terminated just short of the junction to allow left-turners to turn left from a short left-turn pocket in front of the bus lane. Buses can continue straight ahead from this pocket where a receiving bus lane is proposed; and
- Junction Type 4 Similar to the CYCLOPS junction in Manchester, U.K. the pedestrian crossings
 are located on the inside of the cycle lanes on all arms of the junction. This assists to minimise
 pedestrian crossing distances. Signalised pedestrian crossings are proposed across the cycle
 tracks to allow the pedestrian to cross from the footpath to the pedestrian crossing landing
 areas, thus avoiding any uncontrolled pedestrian-cyclist conflict. Bus lanes are terminated just
 short of the junction to allow left turners to turn left from a short left-turn pocket in front of
 the bus lane. Buses can continue straight ahead from this pocket where a receiving bus lane is
 proposed.

In addition to the evolution of the design principles, the design has been positively influenced through engagement with the public at various points in the design process. The evolution of the design is documented in this report with a clear rationale provide for the changes at key points in the project as follows:

- Concept Design;
- Emerging Preferred Routes (EPR);
- Second Public Consultation (PC2);
- Third Public Consultation (PC3); and
- Final Proposed Scheme.

2.1 Transport Modelling

Transport modelling has been a key input to the scheme design throughout the project. Given the complexity of the scheme proposals and changes to existing traffic regimes, the design went through an iterative process which was incorporated in the multi-tiered transport modelling approach consisting of strategic, local, and microsimulation modelling. The overall modelling methodology and information flow is summarised in Figure 2-1.

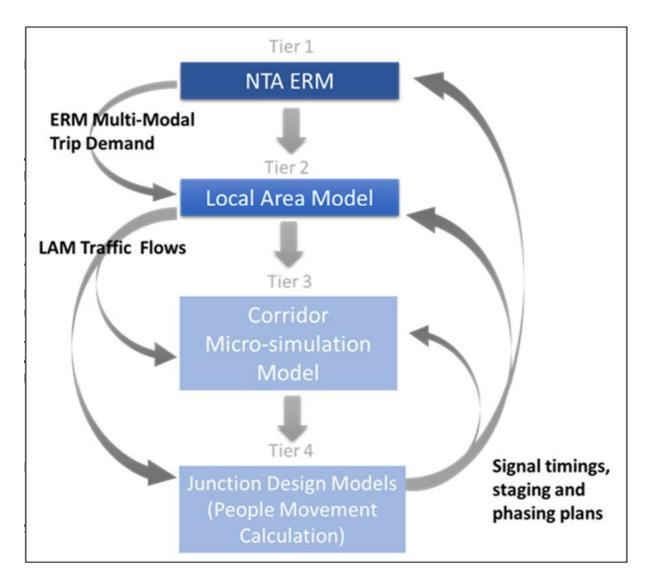


Figure 2-1 Transport Modelling Methodology and Information Flow

As shown above, there are four tiers in the transport modelling hierarchy that were used for the purposes of assessing the proposed scheme:

- East Regional Model (ERM): the primary tool that provides the strategic multi-modal demand outputs for the proposed forecast;
- Local Area Model (LAM): a more refined road network model used to provide consistent roadbased outputs to inform the TIA, EIAR, microsimulation model, junction design models and traffic management plan testing;

- Microsimulation Model: represents the end-to-end corridor model of the proposed scheme to
 assist in the operational validation of proposed designs with the visualisation of the potential
 proposed scheme impacts and benefits; and
- Local Junction Models: each junction along the proposed CBC were modelled individually to support local junction design development.

For the purposes of the Junction Design and Modelling Report (JDR), results from the local junction models were extracted, which used LinSig, an industry-standard software that provides comprehensive assessment and design of a junction or a network of junctions. The local junction models were used to inform junction design considerations and 'proof of concept' demonstration of the preferred design for the CBC. The signal staging, timing and phasing from LinSig were incorporated into the three tiers of transport modelling hierarchy and it should be noted that this was an iterative approach throughout the design process of BusConnects. Figure 2-2 presents an example of the local junction modelling results from LinSig presented in this report. A description of the images follows.

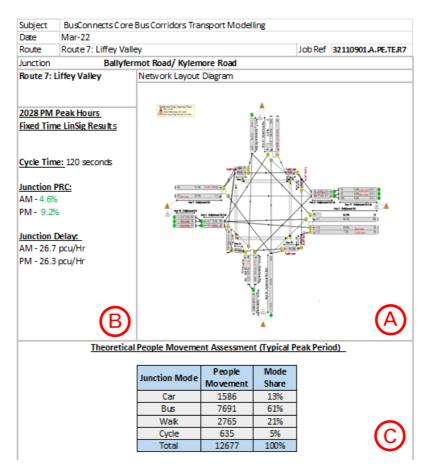


Figure 2-2 Example of a junction modelling results in the JDR

A shows the junction layout in LinSig and the results per lane, which are the following:

• Number of PCUs arriving at the Stop Line – this is the number located at the back of the lane in Figure 2-2 and reflects the traffic flows on its respective lane;

- Degree of Saturation (%) this is the number located in the middle of the lane in Figure 2-2 and is the ratio of Flow to Capacity per lane. The theoretical capacity of a junction is 90% and anything less than this assumes that the junction is within theoretical capacity; and
- Mean Max Queue (PCU) this is the number located at the front of the lane in Figure 2 and is Maximum queue (per lane) within a typical cycle.

B shows the following Network Summary Results:

- Cycle (seconds) Cycle time in seconds;
- PRC (%) Practical Reserve Capacity, which is the available spare capacity at a junction (i.e. negative PRC = over-capacity; positive PRC = spare capacity);
- Junction Delay (PCU/hr) the total aggregate delay on all lanes controlled by each Stage
- Stream;

C shows the tabulated information on the People Movement Assessment for the Do-Something 2028 scenario during the AM peak.

It should be noted that modelling bus priority signals is not possible in LinSig due to its dynamic nature. However, this was modelled in the microsimulation model and is reported in the Environmental Impact Assessment Report (EIAR).

2.2 People Movement

An assessment has been carried out to determine the people movement potential the proposed scheme will generate. This adopts a policy led approach to the design of junctions, which prioritises the movement of people as opposed to private modes and maximisation of sustainable modes i.e. walking, cycling and bus are considered in advance of management of general traffic movements at junctions. The outputs of the calculator provide an estimate of people movement per mode per junction and the respective percentage mode share. Figure 2-3 illustrates the People Movement Formulae.

People Movem	ent Formulae
Cyclists	$\sum \left(\frac{Green \ Time}{headway}\right) \left(\frac{3600}{Cycle \ Time}\right) \left(\frac{CT \ Width}{1.5}\right)$
Buses	\sum (No.of Buses)(Occupancy)(Direction)
General Traffic	\sum LinSig PCU Capacity Outputs
Pedestrians	$\sum (Green \ Time) (\frac{Walking \ Speed}{Ped.Walking \ Buffer}) (\frac{Crossing \ Width}{2}) (\frac{3600}{Cycle \ Time}) (No. \ Crossing \ Points)$

Figure 2-3 People Movement Formulae

The emerging proposed designs were inputted to the People Movement Calculation tool including the junction geometry, junction type and the signal staging, which produced initial people movement outputs and indicative green times per mode. The results provided an initial starting point to facilitate a review of the junction designs, where necessary pedestrian, cyclist and bus infrastructure was optimised accordingly to facilitate additional capacity. The revised designs were then added into the LAM to facilitate traffic modelling.

The LAM outputs provided traffic flows for the opening year (2028) and opening year +15 (2043). The traffic flows were fed into the LinSig models to facilitate a detailed analysis of the proposed junction

operation. The LinSig and DLAM analysis required traffic modelling iterations. The people movement results were also re-evaluated during the iteration process, the results were also used to inform the projected number of cyclists in the operational year in the Cycle Quantification assessment.

Below is a sample Table 2-1 of People Movement results, which captures the People Movement Assessment for Do-Something 2028 scenario for all modes during the morning peak hours at the Ballyfermot Road/ Kylemore Road junction.

Junction Mode	People Movement	Mode Share
Car	1586	13%
Bus	7691	61%
Walk	2765	21%
Cycle	635	5%
Total	12677	100%

Table 2-1 Theoretical People Movement Assessment (Typical Peak Period)

3. Junctions Assessed

A total number of 53 junctions in the Proposed Scheme are presented in this report which are as follows:

- 1. St. Stephen's Green / Earlsfort Terrace
- 2. Leeson Street Lower / Hatch Street
- 3. Leeson Street Lower / Fitzwilliam Place
- 4. Leeson Street Upper / Grand Parade
- 5. Leeson Street Upper / Dartmouth Road
- 6. Sussex Road / Sussex Terrace
- 7. Leeson Street Upper / Burlington Road
- 8. Leeson Street Upper / Appian Way
- 9. Leeson Street Upper / Waterloo
- 10. Leeson Street Upper / Wellington Place
- 11. Morehampton Road / Bloomfield Avenue
- 12. Morehampton Road / Herbert Park
- 13. Donnybrook Road / Belmont Avenue
- 14. Donnybrook Road / Eglinton Terrace
- 15. Donnybrook Road / Anglesea Road
- 16. Stillorgan Road / Airfield Park / RTE
- 17. Stillorgan Road / Nutley Avenue
- 18a. UCD Grade Separated Southbound
- 18b. UCD Grade Separated Northbound
- 19. Stillorgan Road / Foster Avenue
- 20. Stillorgan Road / Belfield Park
- 21. Stillorgan Road / Booterstown Avenue
- 22. N11 Stillorgan Road / Mount Merrion Avenue
- 23. N11 Stillorgan Road / Treesdale
- 24. N11 Stillorgan Road / Priory Drive
- 25. N11 Stillorgan Road / Lower Kilmacud Road

- 26. N11 Stillorgan Road / Farmleigh Avenue
- 27. N11 Stillorgan Road / Leopardstown Road
- 28. N11 Stillorgan Road / Springfield Park
- 29. N11 Stillorgan Road / Kill Lane
- 30. N11 Stillorgan Road / Westminster Road
- 31. N11 Stillorgan Road / Bray Road
- 32. N11 Bray Road / Clonkeen Road
- 33. N11 Bray Road / Johnstown Road
- 34. N11 Bray Road / Cherrywood
- 35. N11 Bray Road Southbound Slip / Wyattville Road
- 36. Loughlinstown Roundabout
- 37. Dublin Road / Stonebridge Road
- 38. Dublin Road / Shanganagh Road / Corbawn Lane
- 39. Shanganagh Road / Beechfield Manor
- 40. Dublin Road / Lower Road
- 41. Dublin Road / Quinns Road / Cherrington Road
- 42. Dublin Road / M11
- 43. Dublin Road / Corke Abbey Avenue
- 44. Dublin Road / Upper Dargle Road
- 45. Donnybrook Road / Eglington Road
- 46. N11 Bray Road / Wyattville Northbound
- 47. N11 Bray Road / Cherrywood Road
- 48. Dublin Road / Shanganagh Park
- 49. Dublin Road / Woodbrook
- 50. Dublin Road / Chapel Lane
- 51. Dublin Road / Olcovar
- 52. N11 Stillorgan Road / Belmont Terrace
- 53. Hatch Street Lower / Earlsfort Terrace

The junctions design, modelling commentary and results are presented in the same order as above in the next section.

Contents



Current Proposal

Existing;

•

•

•

•

•

•


•

- Proposed Design;
- Pedestrian Infrastructure;
- Cyclists Infrastructure; and
- Bus Priority.



Design Evolution

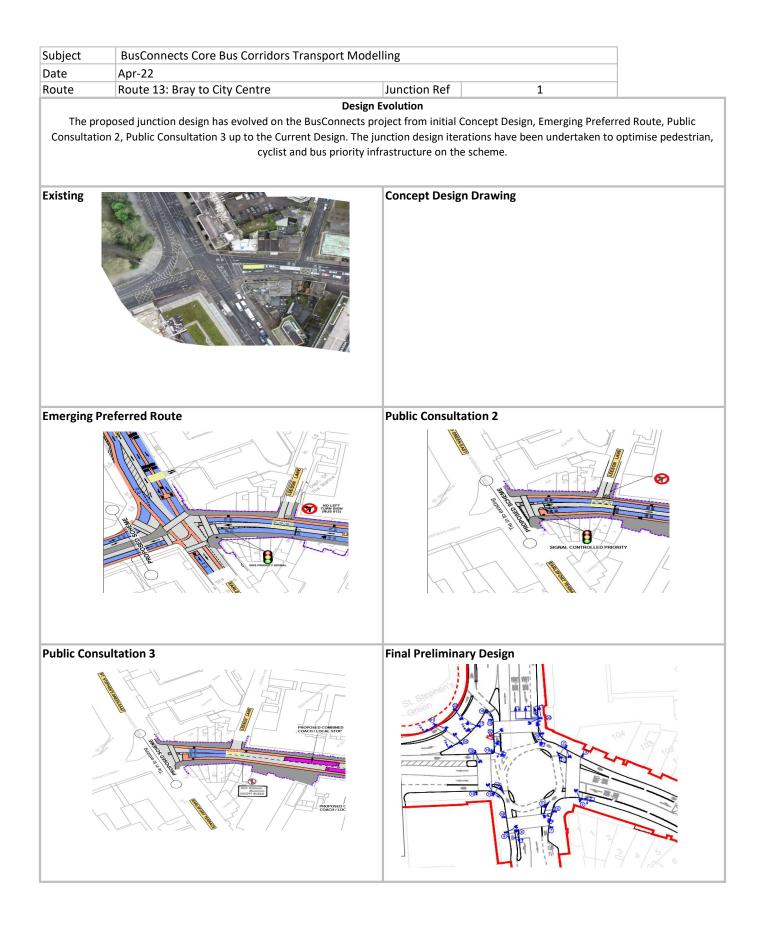
- Existing;
- Concept Design;
- Emerged Preferred Route;
- Public Consultation 2 (PC2);
- Public Consultation 3 (PC3); and
 - Current Proposal.

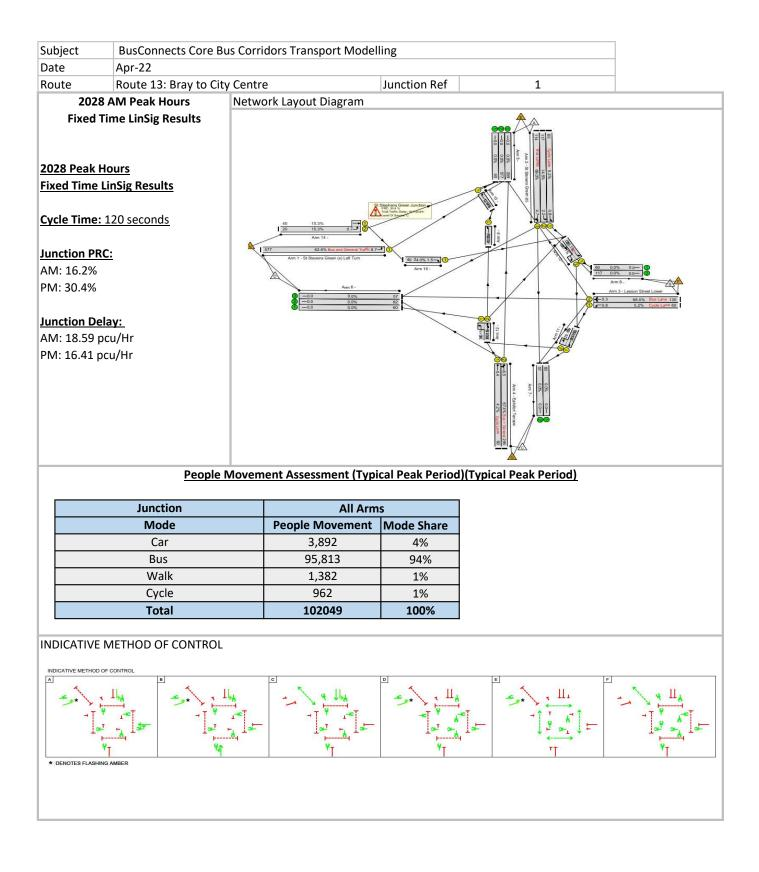


Transport Modelling

- LinSig Network outputs;
 - People Movement; and
 - Indicative Method of Control.

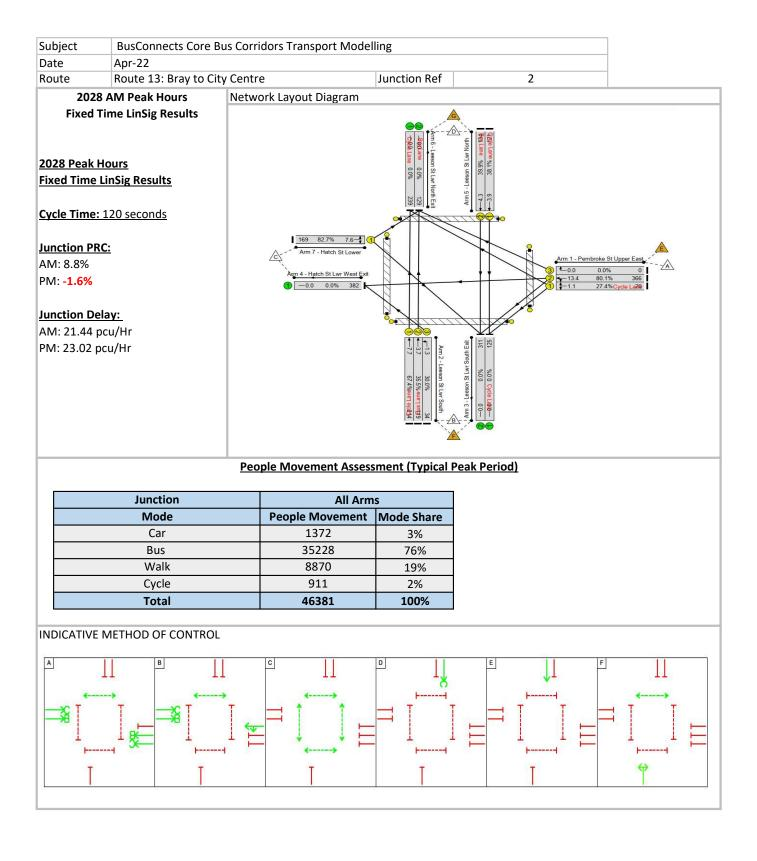
Subject	BusConnects Core Bus Corridors Tran	sport Modelling			
Date	Apr-22	_			
Route	Route 13: Bray to City Centre	Route 13: Bray to City Centre Junction Ref 1			
Junction	St. Stephen's Green / Earls	sfort Terrace Junction			
		Summary: Permitted and restricted moven design, with the main improvem each arm and a clearer layout for Bus only restrictions are retainer restrictions now in place on the on the CBC. Pedestrian Infrastructure Refuge island on St Stephen's Gr respond to desire lines and high Cycle Infrastructure Protected cycle tracks included i facilities on all other junction ap to and through the junction Bus Priority Infrastructure Side Roads: Buses mix with local bus lanes, 2 cycle tracks and 2 gr junction on Leeson Street Lower high pedestrian footfall in the ar to mix with a small amount of gr	ent being the addition of pro r turning cycle movement the d on the northern arm, with b eastern (Leeson Street Lower reen corner has been retained footfall n each direction on Leeson S proaches have been improve traffic through Leeson Street eneral traffic lanes to be acco without adversely affecting tea, decision taken to provide	tected cycle approached on rough the junction. bus and local access c) arm to improve bus priority d and wider crossings added to treet Lower. Position of cycle d to provide a safer approach t Lower. Insufficient width for 2 modated to the north of the footway widths. Given the cycle tracks and allow buses	
	EXERTING UNIT BAN EXERTING UNIT BAN EXERTING UNIT BAN EXERTING UNI	restrictions (local access only)			



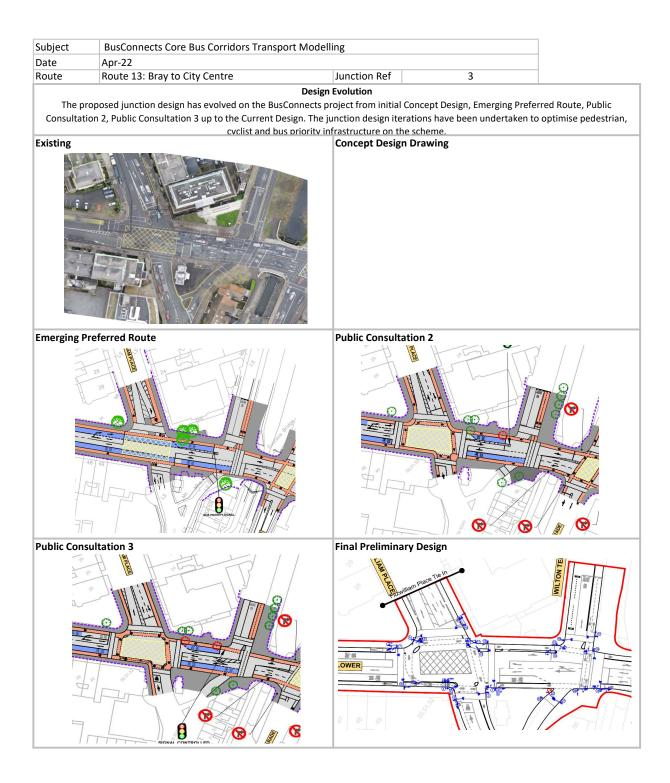


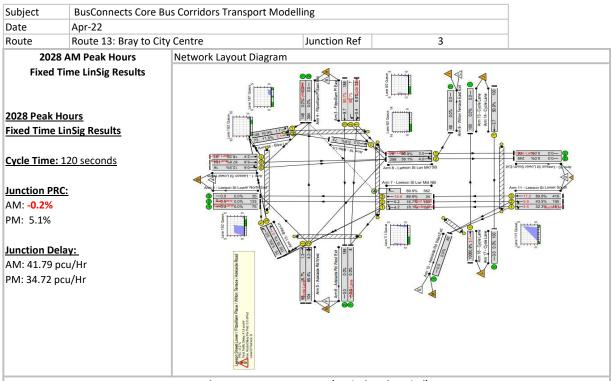
Subject	BusConnects Core Bus Corridors Trans	port Modelling		
Date	Apr-22			
Route	Route 13: Bray to City Centre	Junction Ref	2	
Junction	Leeson Street Lower / Hato	h Street Junction		
		to the north of the junction on I widths. Given the high pedestri and allow buses to mix with a si bus gate restrictions (local access Full bus priority is provided with pedestrian crossing opportunities side road movments. Pedestrian Infrastructure Full signal control of the junction add a pedestrian crossings on the within the bounds of 19m set of Cycle Infrastructure Cycle lanes have been improved ASL cycle lane provided on East	s, 2 cycle tracks and 2 general traffic Leeson Street Lower without adverse ian footfall in the area, decision take mall amount of general traffic, which ss only). In cycle lanes through the junction. The es and improved operational safety a n has been accommodated to separa he northern and western arms. Cross ut in the Busconnects Design Guide. If and taken through the junction with bound Hatch Road approach to junct des protected cycle approach with gu	Ity affecting footway In to provide cycle tracks will be limited through Here are improved It the junction by splitting Ite turning movement and sing lengths are long, but
LOCATED CAL BUS STOP	TIE-IN TO EXISTING CARRIAGEWAY A00 PROPOSED TURN BAN PROPOSED TURN	Side Roads: Side roads have bee	ether in north and southbound direct en split which reduces capacity for th ne junction.	

Subject	BusConnects Core Bus Corridors Transport	Modelling		
Date	Apr-22			
Route	Route 13: Bray to City Centre	Junction Ref	2	
	, i i i i i i i i i i i i i i i i i i i	Design Evolution		
	oposed junction design has evolved on the BusConn on 2, Public Consultation 3 up to the Current Design	. The junction design iteratior	ns have been underta	
	cyclist and bus pric	ority infrastructure on the sch	eme.	
Existing		Concept Design Dra	iwing	
Emerging I	Preferred Route	Public Consultation	2	
Public Con	sultation 3	Final Preliminary D	esign	



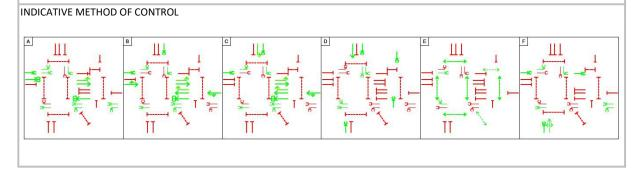
Subject	BusConnects Core Bus Corridors Tra	insport Modelling		
Date	Apr-22			
Route	Route 13: Bray to City Centre	Junction Ref	3	
lunction		tzwilliam Place Junction		
Junction	Leeson Street Lower / Fi	Summary: Separate design proposals in p incoporated into the BusConne 1 (taking bus lanes to the stop bus priority. Co-ordination of s Grand Parade junction (junctio improved pedestrian crossing f capacity is expected and some likely to result in this area, as re Pedestrian Infrastructure Full signal control of the junctio add a pedestrian crossing on th bounds of 19m set out in the B Cycle Infrastructure Cycle lanes have been improve Dublin Cycle Office proposals for within BusConnects design layo	ects design layout, with full bu line) can be physically accomo- ignals will be required to max n 4). Protected cycle crossing acilities. Reduction in northbu limited redistribution of gene eported in the EIAR. on has been accommodated the southern arm. Crossing ler usconnects Design Guide. d and taken through the junc or Fitzilliam Place approach h but, along with tie-in to existin	is priority provided. Junction type odated in both directions with ful imise bus priority through the s on all arms of the junction and ound and southbound traffic iral traffic onto other routes is o separate turning movement an ogths are long, but within the tion with protected approaches. ave also been accomdoated og canalside cycle infrastructure.
	POPOSED TODAM REB ARKANGEMENT REB ARKANGEMENT URBAN REALM	Road slip road). Side roads have been split to ir running to parallel routes, whic	to northbound left turn ban	(left turning traffic via Adelaide duce the attractiveness of rat



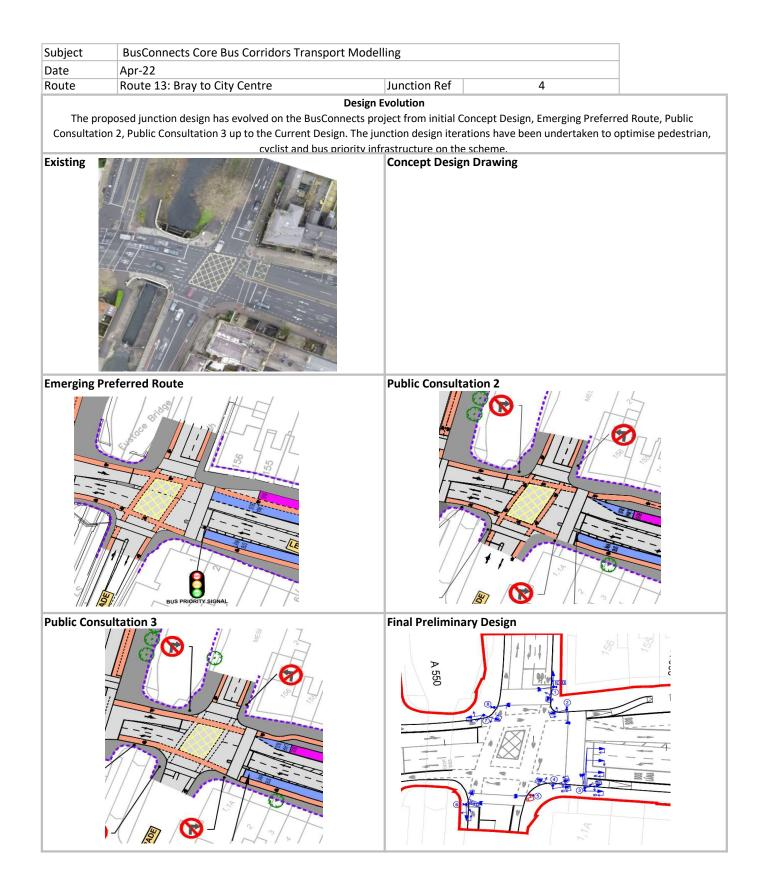


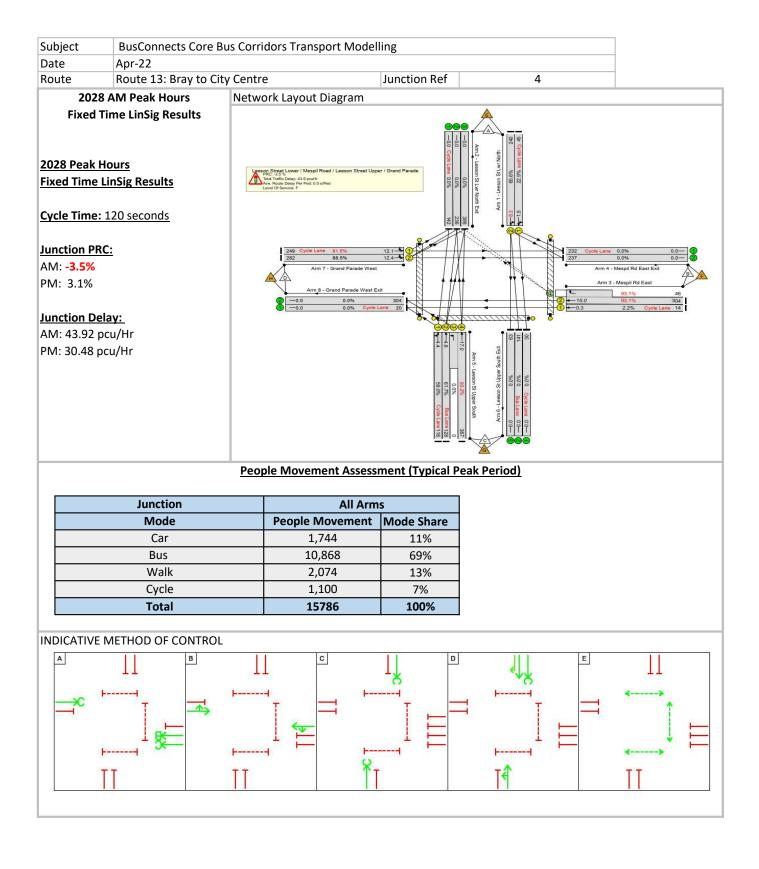
People Movement Assessment (Typical Peak Period)

Junction	All Arms		
Mode	People Movement Mode Sha		
Car	1,160	2%	
Bus	56,123	92%	
Walk	2,765	5%	
Cycle	663	1%	
Total	60711	100%	

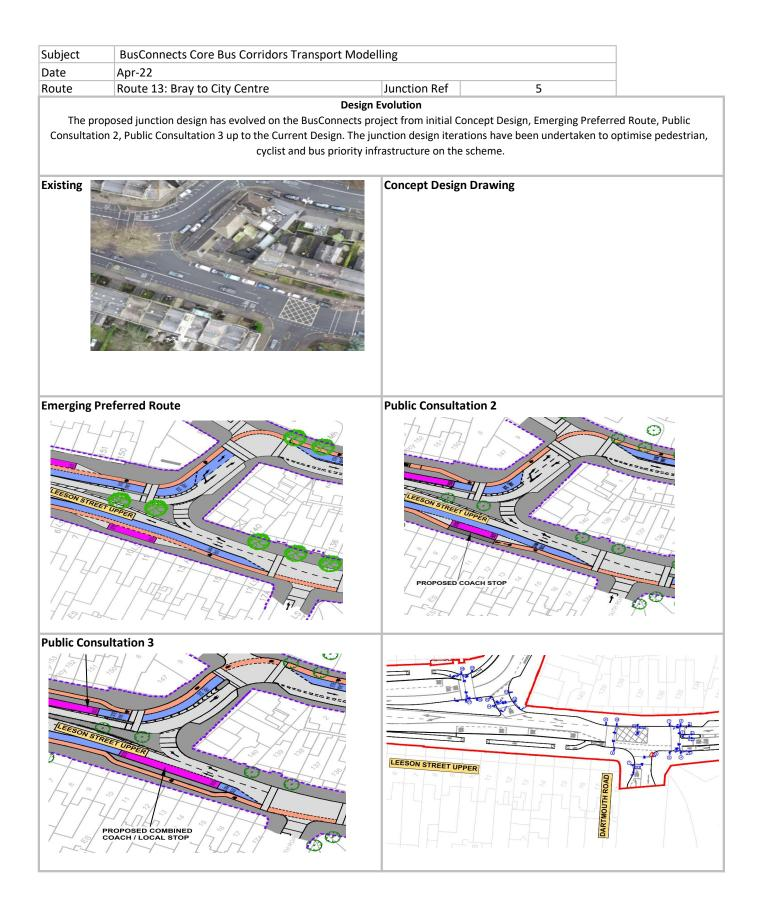


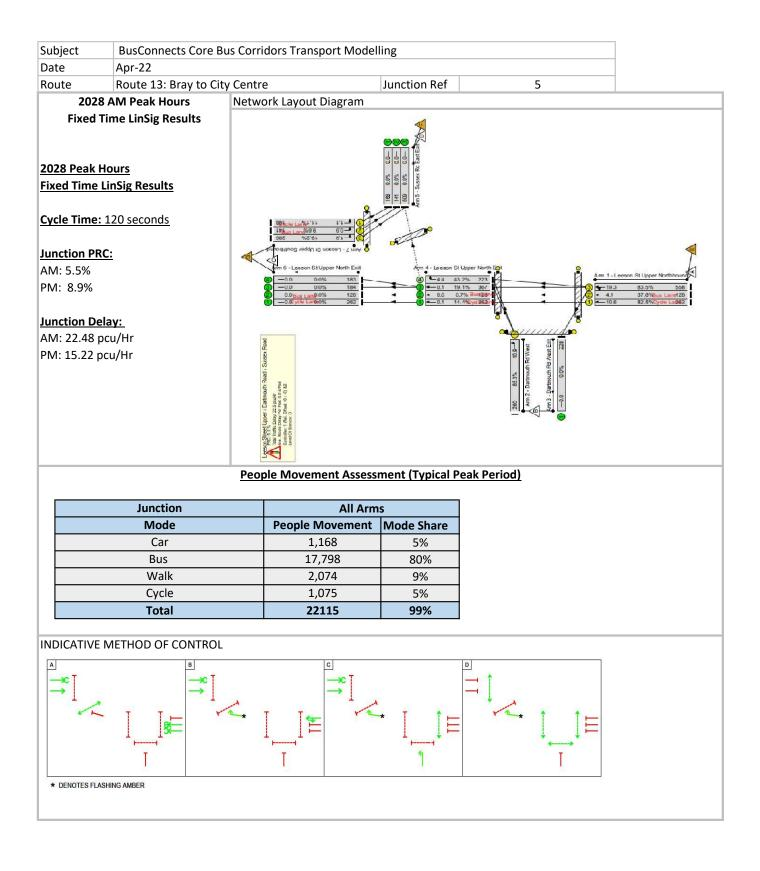
Subject	BusConnects Core Bus Corridors Trar	nsport Modelling		1
Date	Apr-22	0		
Route	Route 13: Bray to City Centre	Junction Ref	4	-
Junction	Leeson Street Upper / Gra	and Parade Junction		
	·····	Summary:		
		cycle progression as designed. northbound direction. SIgnals a from priority already granted at junction and improved pedestri island. Reduction in northbound and s accomodated and no significan arrangement. Pedestrian Infrastructure Full signal control of the junction Due to space constraints no per though nearby pedestrian facilit crossings have been improved to are long, but within the bounds Cycle Infrastructure Cycle lanes have been taken the Cycle lanes must run seperately	on 3 and will need to be fully co-ord Junction type 1 can be physically act re linked in southbound direction to the Fitzwilliam Place Junction. Cycle an crossing facilities through the rer outhbound traffic capacity but gene t redistribution is expected as a resu n has been accommodated to separ destrian crossing has been added on ty is available at Wilton Terrace. Exis through the removal of substandard of 19m set out in the Busconnects I rough the junction. r as protected crossing on side roads ovided on Westbound Mespil Road	comodated in e ensure bus progression e lanes on all arms of the moval of substandard ral traffic is well lit of this junction rate turning movements. the northbound side, sting pedestrian island. Crossing lengths Design Guide.
	EXISTING URN BAN BAN BAN BAN BAN BAN BAN BAN BAN BAN	southbound cycle movements.	ses and cycles can move together no	orthbound with



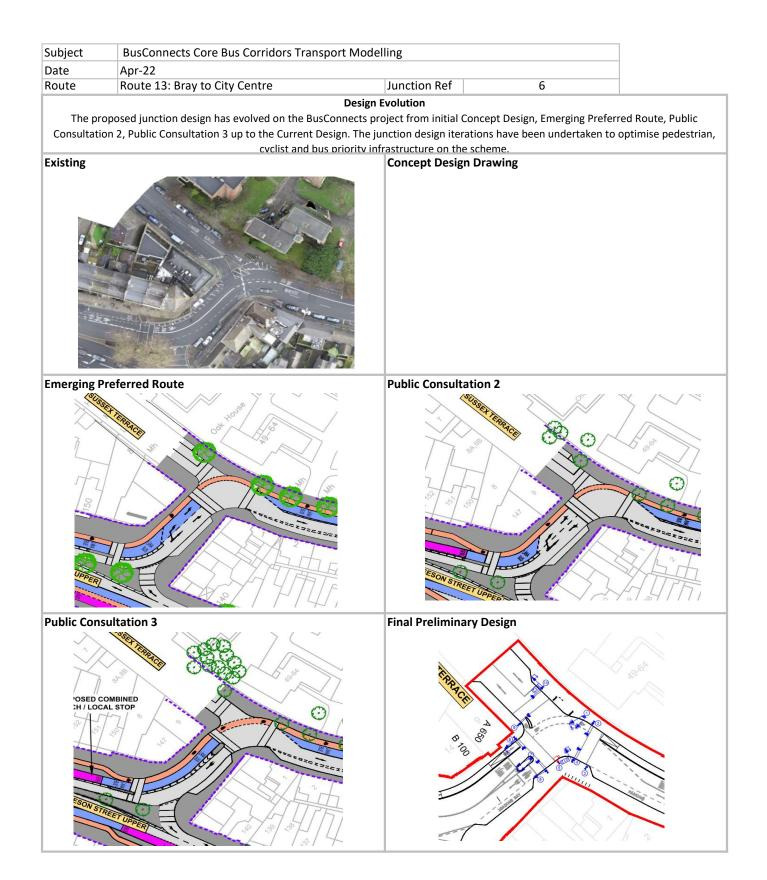



Subject	BusConnects Core Bus Corridors Tra	ansport Modelling		7
Date	Apr-22	Č		
Route	Route 13: Bray to City Centre	Junction Ref	5	
Junction	Leeson Street Upper / D	artmouth Road Junction		
	Construct opper / D	Summary: Dartmouth Road and the northbound I controller. Bus priority retained throug improved. Junction type 1 can be physicapacity. Pedestrian Infrastructure Full signal control of the junction has b on the southern arm to improve pedes Cycle Infrastructure Cycle lanes have been improved and priside road approach to junction to prov Bus Priority Infrastructure Full bus priority provided.	th the junction in both direc ically accommodated while een accommodated and a p trian crossing opportunities rovided through junction. A	tions, and cycle facilities retaining sufficient traffic pedestrian crossing addec
S B S B S B S B S B S B S B S B S B S B	RELOCATED DADING BAY			
STOP RTED STOP				






Subject	BusConnects Core Bus Corridors Tra	nsport Modelling		
Date	Apr-22			
Route	Route 13: Bray to City Centre	Junction Ref	6	
Junction	Sussex Road / Sussex Ter	race Junction		
		Summary: Bus priority retained through the ju Junction type 1 can be physically ac lanes have been improved and take Pedestrian Infrastructure Full signal control of the junction ha the southern arm to improve pedes Cycle Infrastructure Cycle lanes have been improved an improve safety across the junction. Bus Priority Infrastructure Full bus priority provided.	comodated without significant in through the junction with pr is been accommodated and ad trian crossing opportunities.	capacity impact. Cycle otected approaches. d pedestrian crossings on
UCAN H DROP EMENT BINED BUS AND RETAINED AND				





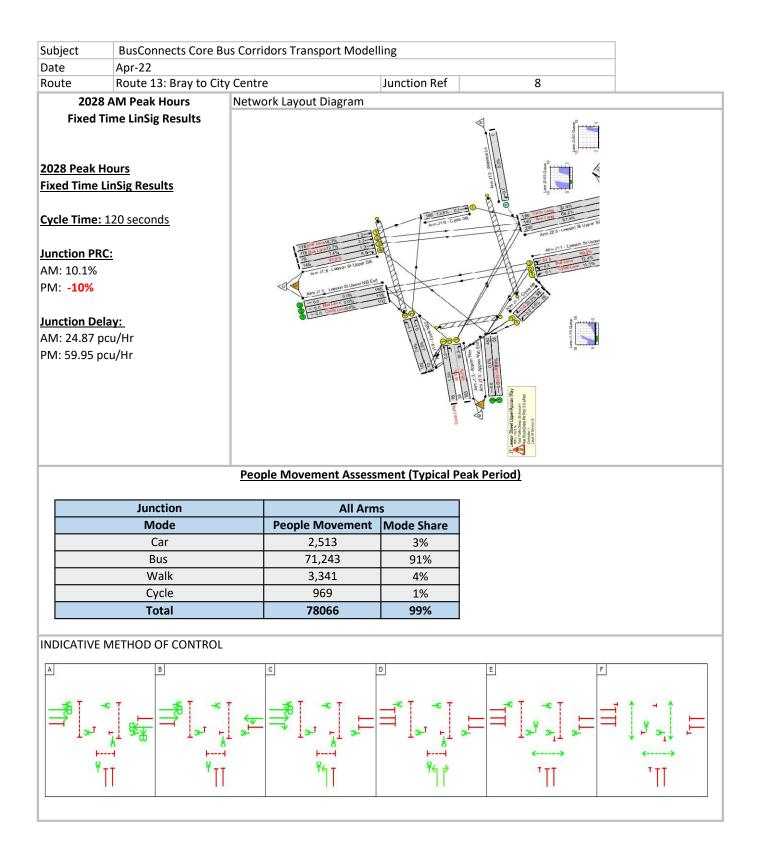
Subject	BusConnects Core Bus Corridors Tra	nsport Modelling		
Date	Apr-22			
Route	Route 13: Bray to City Centre	Junction Ref	7	
Junction	Leeson Street Upper / Bu	rlington Road Junction		
		Summary: Junction type 1 can be physically capacity impact. Bottlenecks in the junction layout at Burlington Road Pedestrian Infrastructure Pedestrian facilities improved with Street Upper. Cycle Infrastructure Cycle lanes provided through jun Toucan crossings to aid cycle mot and Burlington Road. Bus Priority Infrastructure Full bus priority provided. Bus an	his area occur at Fitzwilliam Pla ad do not significantly influence th larger crossing island betwee iction with protected turnings. I vements between the Leeson S	ce and Appian Way, but network operation. en Sussex Road and Leeson Lead in lanes provided to treet Upper northbound
	B OB OB OF TURNE CONTROL OF T			

Subject	BusConnects Core Bus Corridors Transport N	Iodelling		
Date	Apr-22			
Route	Route 13: Bray to City Centre	Junction Ref	7	
	oposed junction design has evolved on the BusConnec on 2, Public Consultation 3 up to the Current Design. T		ions have been undertaken to o	
Existing		Concept Design		
Emerging F	Preferred Route	Public Consulta		
	withting 3			
Public Con	sultation 3	Final Prelimina	ry Design	
				IN ROAD

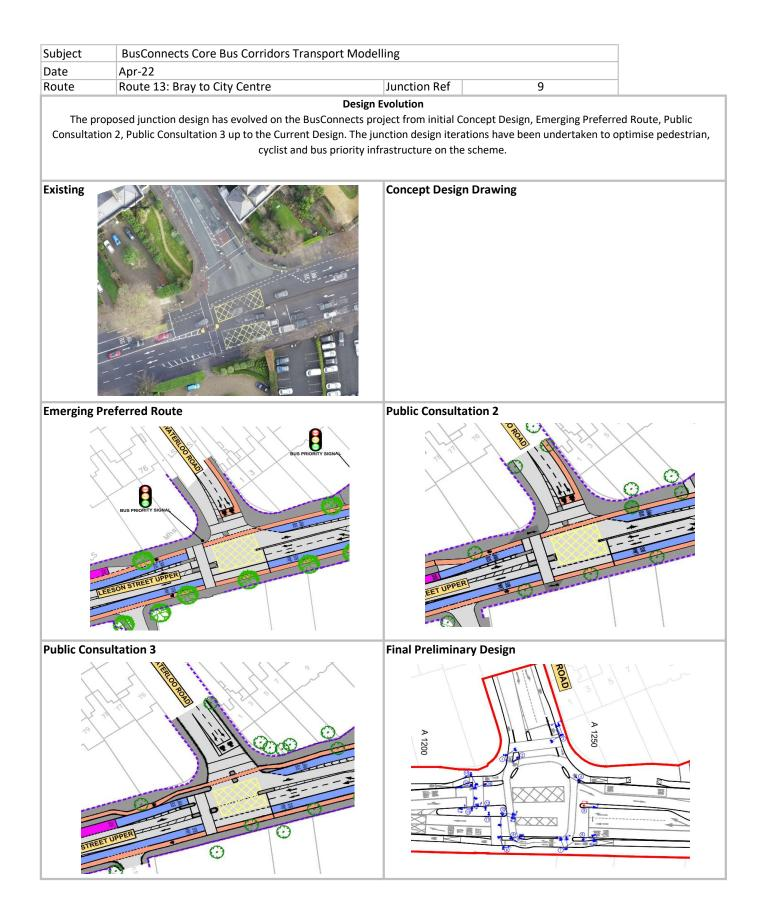


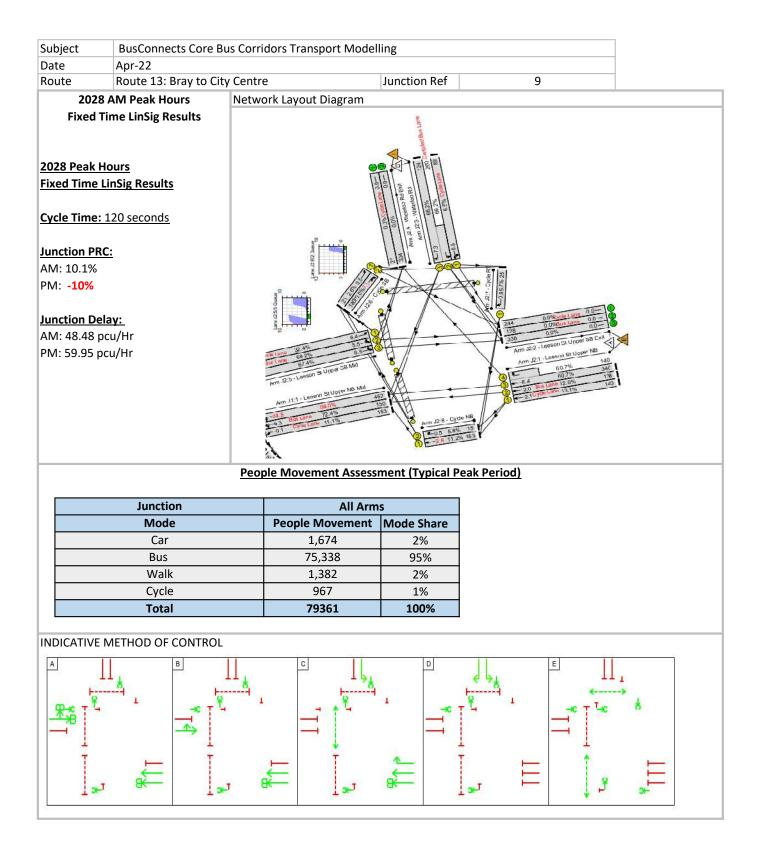
Subject	BusConnects Core Bus Corridors T	ransport Mode	lling			
Date	Apr-22					
Route	Route 13: Bray to City Centre		Junction Ref	8	3	
Junction	Leeson Street Upper / /	Appian Way Ju	nction			
Junction	Leeson Street Upper / /	Summary: Appian Way to be accorr Junction Typ be closely co to maximise Leeson Stre- and cycle m Pedestrian of through the Pedestrian I Signal contr desire lines. Cycle lanes lanes provid crossing to a Way.	 ian Way Junction Summary: Appian Way provides a key pinchpoint on the corridor, given the number of bus movement to be accomodated and the proximity of the junction to Waterloo and Wellington junction Junction Type 1 can be physically accommodated in both diections. The junction requires the closely co-ordinated with Waterloo and Wellington junctions (junction 9 and 10) in order to maximise progression for bus, cycle and general traffic. There are left turning buses from Leeson Street Upper northbound into Appian Way, which requires separate phasing of bus and cycle movements on this approach. Pedestrian crossings have been improved and cycle lanes have been improved and taken through the junction with protected approaches. Pedestrian Infrastructure Signal controlled pedestrian crossings provided with additional crossing provided along desire lines. Cycle Infrastructure Cycle lanes have been provided through the junction with protected approaches. Cycle lanes provided leading from side road at Appian Way. Lead in lanes provided to Toucan crossing to aid cycle movements between Southbound Leeson Street Upper and Appian 			
PROPOSED TOU	JCAN FURN AG INALIANANA INALIANA INALIANA INALIANA INALIANA INALIANA INALIANA INALIANA INALIANA INALIANA INALIANA INALIANA INALIANA INALIANA INALIANA INALIANA INTAL					

Subject	BusConnects Core Bus Corridors Tran	sport Modelling		
Date	Apr-22			
Route	Route 13: Bray to City Centre	Junction Ref	8	
	oposed junction design has evolved on the Bus on 2, Public Consultation 3 up to the Current E cvclist and b		ations have been undertaken to o	
Existing		Concept Desig	n Drawing	
Emerging P	referred Route	Public Consult	ation 2	
Public Cons	sultation 3	Final Prelimina	ary Design	
PREM			APPIAN	

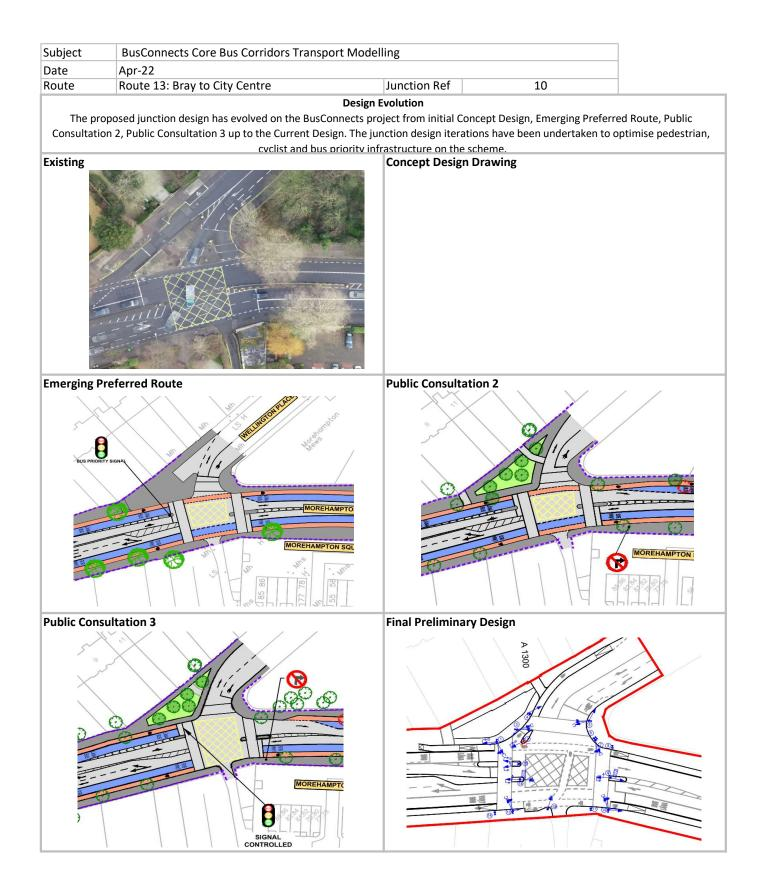


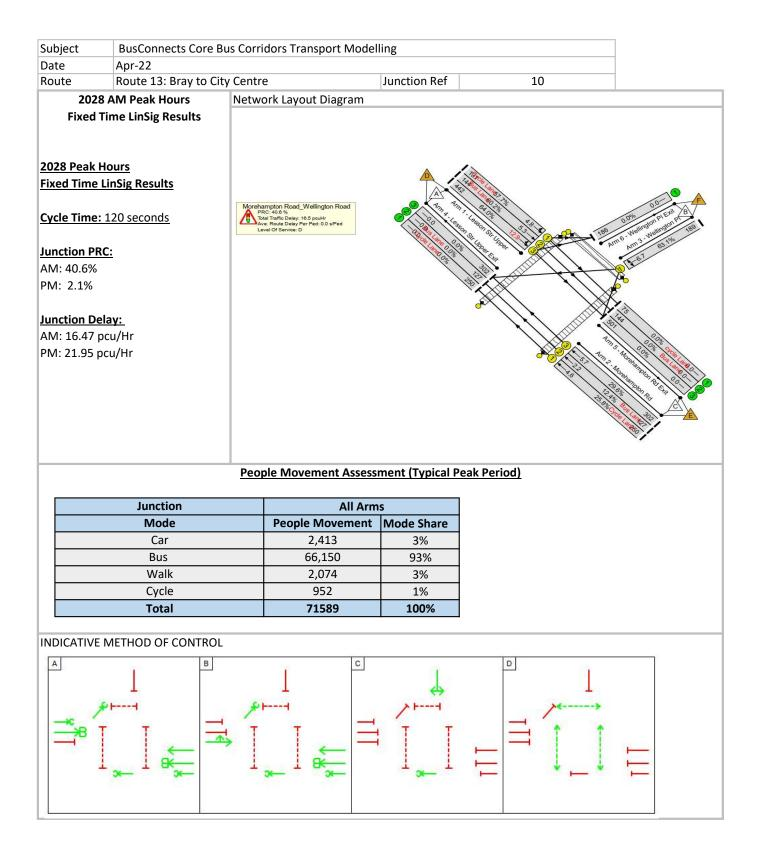
Subject	BusConnects Core Bus Corridors Trans	sport Modelling		_	
Date	Apr-22			_	
Route	Route 13: Bray to City Centre	Junction Ref	9		
Junction	Leeson Street Upper / Wat	terloo Junction			
	Summary: Junction Type 1 can be physically accommodated in both directions. Pedestrian crossings have been improved with additional crossings provided on desire Cycle lanes have been improved and taken through the junction with protected appro including separate crossing for cycle right turn into Waterloo Road. Pedestrian Infrastructure Pedestrian crossings have been improved, and pedestrian crossing lengths have been reduced with the introduction of split phase pedestrian crossings to a central refuge is Although no crossing is provided on the southern arm, the junction is in very close proximity to the next available crossing at the Wellington junction (junction 10) Cycle Infrastructure Cycle lanes have been introduced and taken around the junction with protected approaches. Bus Priority Infrastructure Full bus priority has been provided.				
TO EXISTING BUS LANE	PRIORITY RELOCATED BUS STOP				



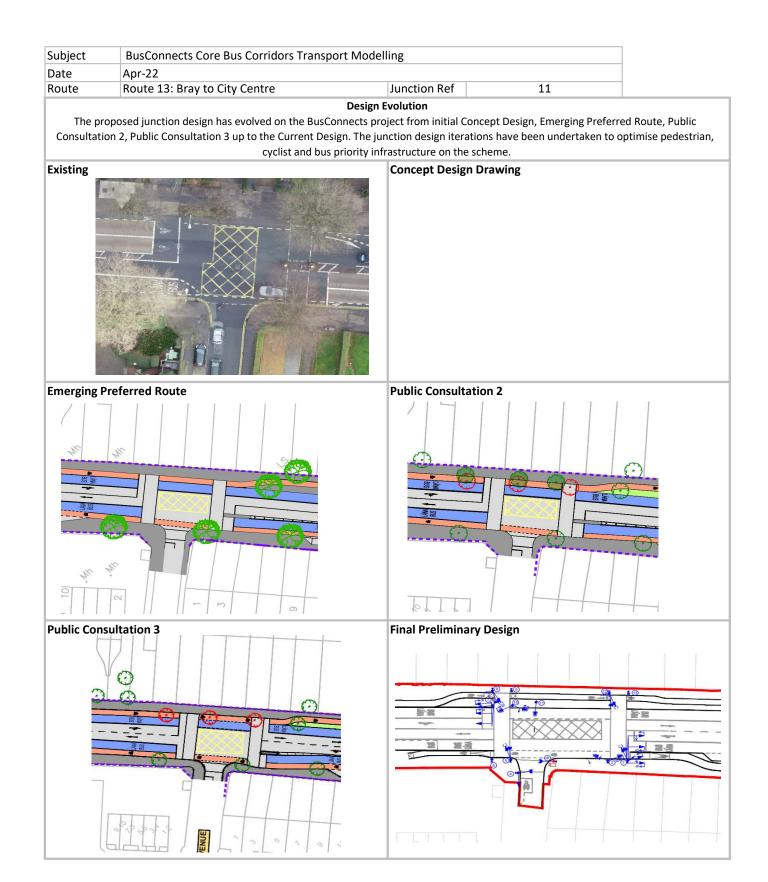


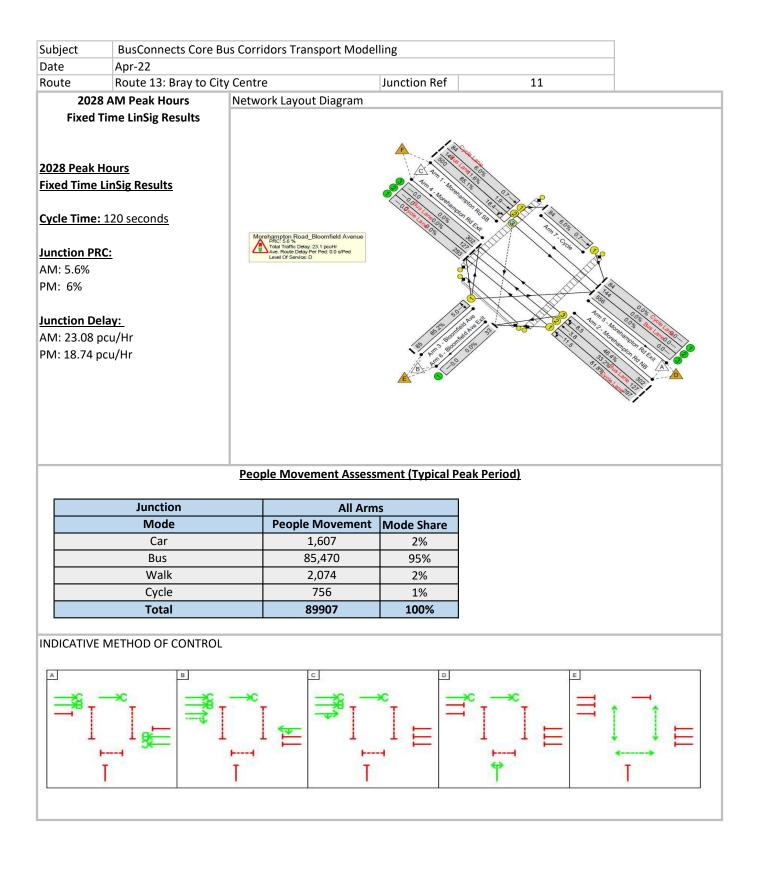
Subject	BusConnects Core Bus Corridors Trans	port Modelling		
Date	Apr-22	port modeling		
Route	Route 13: Bray to City Centre	Junction Ref	10	
Junction	Leeson Street Upper / Well		10	
Junction		Summary:		
		routing. This retains greater nor Wellington place less of a pinch can be physically accommodate Side road splitter islands have be around the side road with prote Pedestrian Infrastructure Additional pedestrian crossings long but within the bounds of 1 Cycle Infrastructure Cycle lanes are provided throug cycle lanes added on the south across junction from Wellingtor provided to Toucan crossing to northbound and Wellington Pla Wellington Place to provide tie-	een removed and pedestriand cross n improved and have been taken the ected approaches. have been provided along desire lin 9m set out in the BusConnects Desig h junction with protected approache bound approach and on Wellington I n Place northbound to Leeson Street aid cycle movements between the L ce. ASL cycle lane provided on appro	capacity and makes Road. Junction Type 1 ings have been rough the junction and es. Crossing lengths are en Guide. es. Left turn protection Place. Cycle lanes taken Upper. Lead in lanes eeson Street Upper
B SIGNAL DNTROLLED PRIORITY HUS OP	N TO EXISTING CARRIAGEWAY A A A A A A A A A A A A A A A A A A	southbound to accomodate Jun southbound buses. There is a re	raffic can operate together. Bus and oction Type 1 Layout with southboun eduction in northbound and southbo ent of general traffic to parallel rout	d cycles operating with ound traffic capacity,





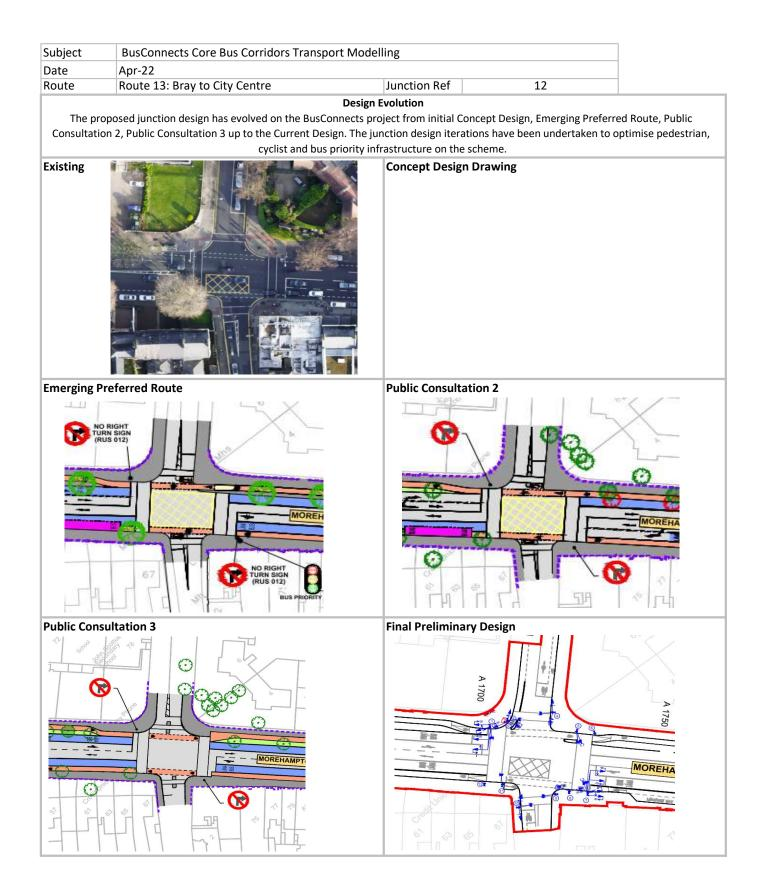
Subject	BusConnects Core Bus Corridors Trans	port Modell	ing			
Date	Apr-22					
Route	Route 13: Bray to City Centre		Junction Ref	1	1	
Junction	Morehampton Road / Bloo	mfield Aven	ue Junction			
		improved and been provided Pedestrian In Additional pe long but with crossing move Cycle Infrastr Cycle lanes ha from road to ASL cycle lane Bus Priority In	I have been taken t d along desire lines frastructure destrian crossing ha in the bounds of 19 ed further south to ucture ave been provided a allow for retention e provided on side r hfrastructure ty provided. Buses	hrough the junct as been provided Im set out in the I reduce impact or across junction. S of trees and to in road approach to	along desire line along desire line BusConnects Des n mature trees. outhbound cycle nprove visibility a junction to provi	
TING BUS ST						

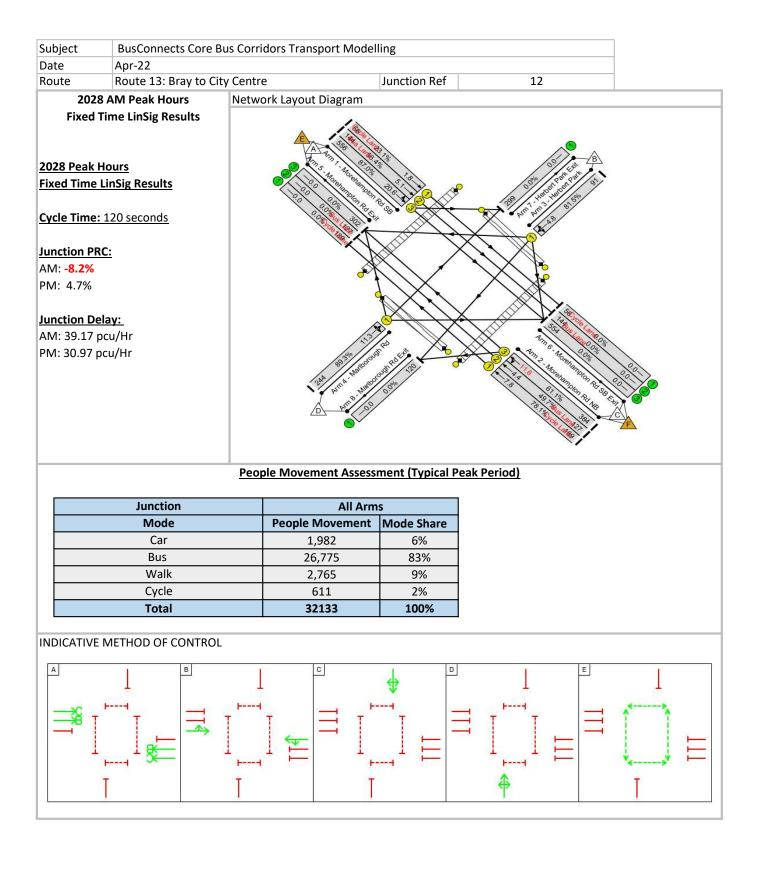




Subject	BusConnects Core Bus Corridors Trar	isport Modelling		
Date	Apr-22			
Route	Route 13: Bray to City Centre	Junction Ref	12	
Junction	Morehampton Road / Her	bert Park Junction		
		Summary:		
		Junction Type 1 can be physically acco improved and have been taken throug Pedestrian crossings have been improve Pedestrian crossings provided along all in full signal. Cycle Infrastructure Cycle lanes provided through junction Lead in lanes provided to Toucan cross Road northbound and Herbert Park. ASL cycle lane provided on side roads Bus Priority Infrastructure Full bus priority provided. Buses and c general traffic as a result.	sh the junction and protecte ved. Il desire lines. Wrap around . Protected cycle lanes provi sing to aid cycle movements approach to junction to pro	d around Herbert Road. pedestrian phase included ded onto Herbert Park. between Morehampton vide tie-in.

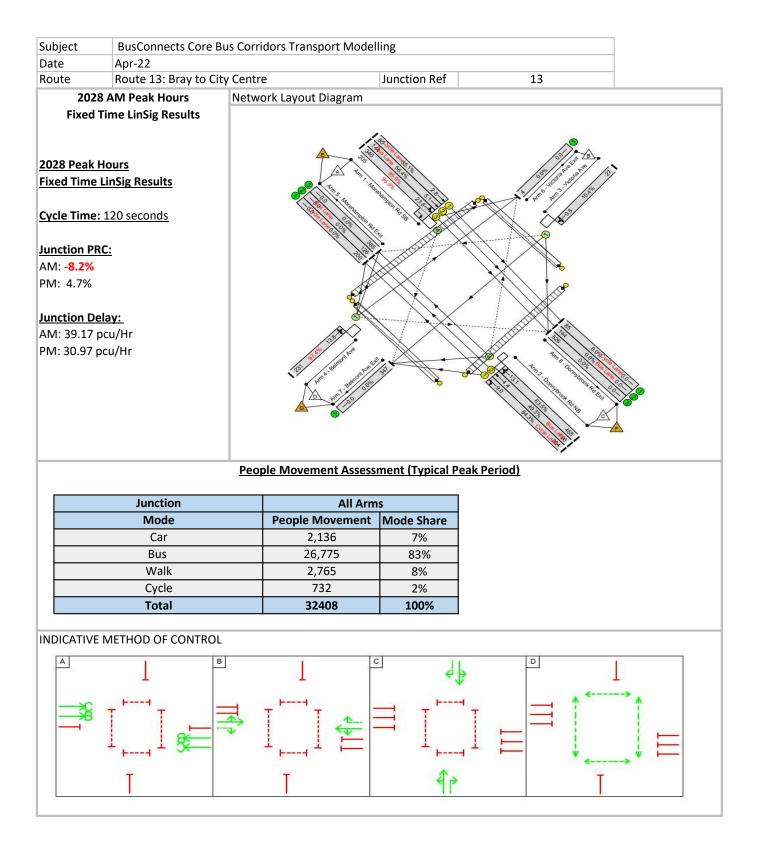
FINAL DESIGN





Subject	BusConnects Core Bus Corridors Tran	sport Modelling]
Date	Apr-22	. 5		1
Route	Route 13: Bray to City Centre	Junction Ref	13	1
lunction	Donnybrook Road / Belmo	ont Avenue Junction		
		 improved taken through the jur bay on northbound approach is within the junction to act as gui is not expected to block back, a movements fully protected. Pedestrian Infrastructure Signal controlled pedestrian cro desire lines. Wrap around pede but within the bounds of 19m s Cycle Infrastructure Cycle lanes are provided throug northbound and southbound cy Avenue and Victoria Avenue. ASL cycle lane provided on side Bus Priority Infrastructure 	ly accommodated in both directions inction. Pedestrian crossings have be retained. Indicative right turn stora de for turning traffic. Right turn tra llowing general traffic to proceed. E essings provided with additional cross strian phase included in full signal. C et out in the Busconnects Design Gu h junction. Lead in lanes provided to rcle movements from Donnybrook re road approachs to junction to provi	en improved. Loading ge pockets provided ffic is relatively light and Bus and cycle ssing provided along Crossing lengths are long lide. o Toucan crossings to ai oad onto Belmont de tie-in.
	EXISTING BUS STC RETAINE			

Subject	BusConnects Core Bus Corridors Transp	ort Modelling		7
Date	Apr-22	-		1
Route	Route 13: Bray to City Centre	Junction Ref	13	
	oposed junction design has evolved on the BusC on 2, Public Consultation 3 up to the Current Des cyclist and bus		have been undertaken to	
Existing		Concept Design Dra		
	referred Route	Public Consultation		
Public Cons	sultation 3	Final Preliminary De	esign	



Subject	BusConnects Core Bus Corridors Tran	sport Modelling		
Date	Apr-22			
Route	Route 13: Bray to City Centre	Junction Ref	14	
Junction	Donnybrook Road / Eglint	I		
		Signal control of side road originally progression of the mainline and to in Signalling on northbound mainline t with stop line pulled back to ensure Access to stadium parking at corner Cycle Infrastructure Cycle movements operate during bot Bus Priority Infrastructure Full bus priority provided southbour buses to proceed ahead of general to junction (junction 14).	mprove co-ordination of signalli o seperate bus and general traf suitable access to local parking of Eglinton Terrace retained. oth bus and general traffic phase nd, and bus delay minimised non	ng through Donnbrook fic movements retained and side road accesses es northbound. thbound by allowing
A 2300				

Subject	BusConnects Core Bus Corridors Transport Modelling				
Date	Apr-22				
Route	ute Route 13: Bray to City Centre Junction Ref 14				

Design Evolution

The proposed junction design has evolved on the BusConnects project from initial Concept Design, Emerging Preferred Route, Public Consultation 2, Public Consultation 3 up to the Current Design. The junction design iterations have been undertaken to optimise pedestrian, cyclist and bus priority infrastructure on the scheme.

Existing

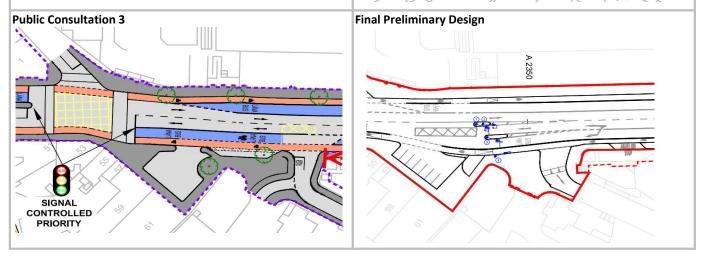


Concept Design Drawing

Emerging Preferred Route







Date	BusConnects Core	Bus Corrid	lors Transport Model	ling		
Route	Route 13: Bray to C			Junction Ref		14
	8 AM Peak Hours Time LinSig Results	Netwo	rk Layout Diagram No Linsig	analysis as sim (bus signal der		signal arrangem necessary)
		Peop	le Movement Assess	ment (Typical F	Peak Period	1)
	Junction		All Arm	IS	1	
	Mode		People Movement	Mode Share	1	
	Car		2,270	8%]	
	Bus		25,253	92%		
	Walk		0	0%]	
	Cycle		0	0%]	
	Total		27523	100%		
	METHOD OF CONTRO	DL B				

	Summary:					
Junction	Junction Donnybrook Road / Anglesea Road Junction					
Route	Route 13: Bray to City Centre Junction Ref 15					
Date	ate Apr-22					
Subject BusConnects Core Bus Corridors Transport Modelling						

Anglesea Birdge and Anglesea Road junction represents a key pinchpoint for the corridor, given the many movements to be catered for at the junction by all modes as the corridor begins to narrow as it approaches the city. Junction Type 1 can be phyically accomodated in both directions to maximise bus priority through this key pinchpoint. Cycle lanes have been improved and have been taken through the junction and protected. Pedestrian crossings have been improved with wider refuges within the junction. Left turn slips removed and existing right turn bans retained in design.

Pedestrian Infrastructure

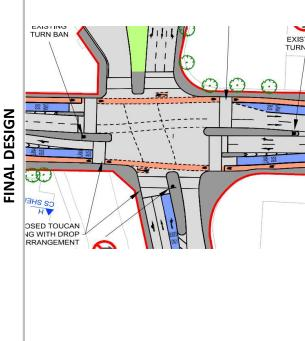
Pedestrian infrastructure has been improved with staggered crossings provided to central reserve islands. Options with single crossings were found to be in excess of 20m, creating and uncomfortable crossing experience for vulnerable pedestrians and also adding considerably to the integreen time needed at the junction (which is already operating at capacity). Footpath built out on northbound side of Donnybrook Road and seperate refuge island removed to reduce the number of pedestrian paths required to cross Beaver Row. Crossings have been adjusted to run perpendicular to junction to minimise crossing times.

Cycle Infrastructure

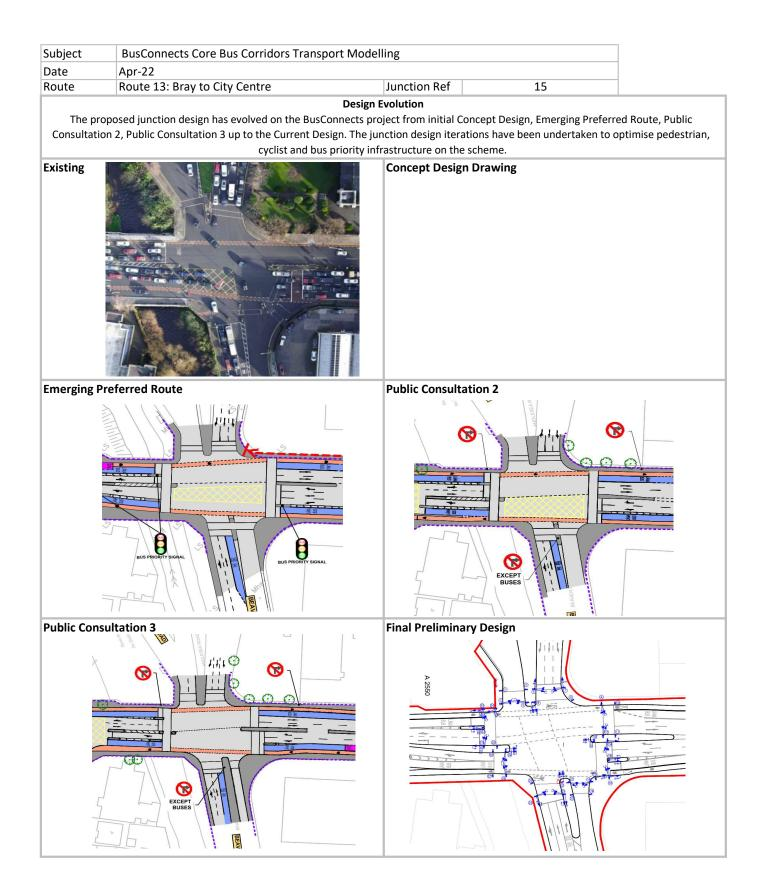
Cycle lanes are provided through junction. Right turn cycle waiting areas provided to aid northbound and southbound cycle movements from Donnybrook Road onto Anglesea Road and Beaver Row. A fully protected cycle crossing arrangement was considered but not feasible without compromising bus priority through this pinch point.

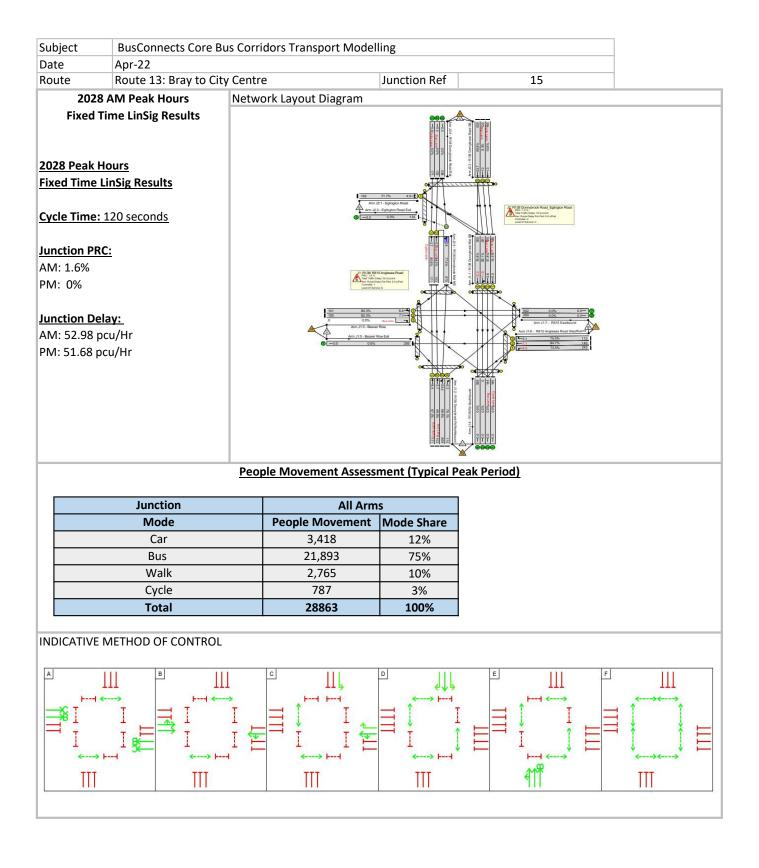
Bus Priority Infrastructure

Full bus priority provided. Bus and cycle movements can run together. There is reduced capacity for general traffic but bus and cycle movements are protected from general traffic delay.



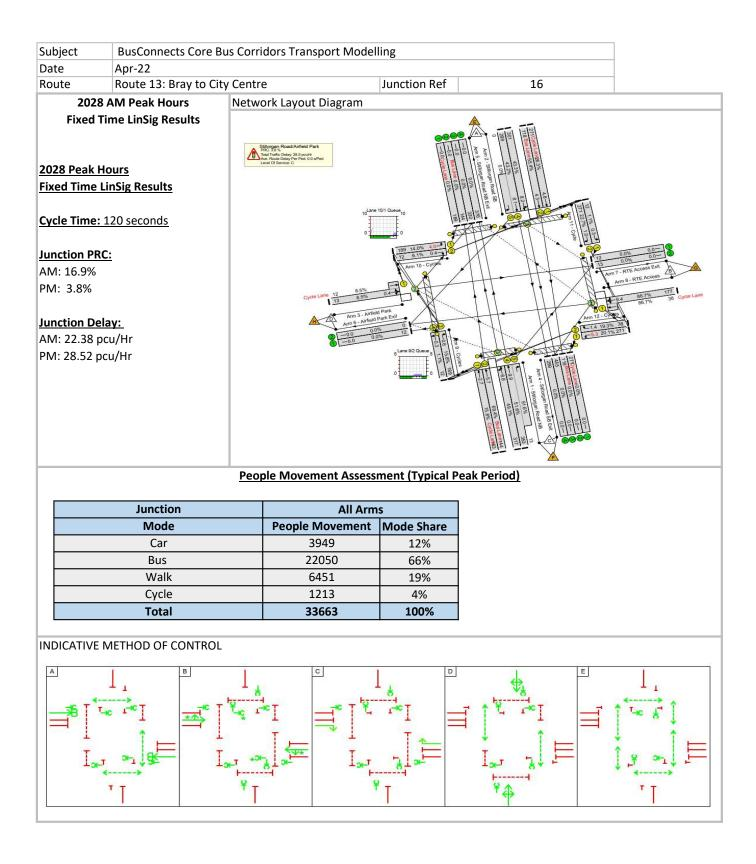
EXISTING





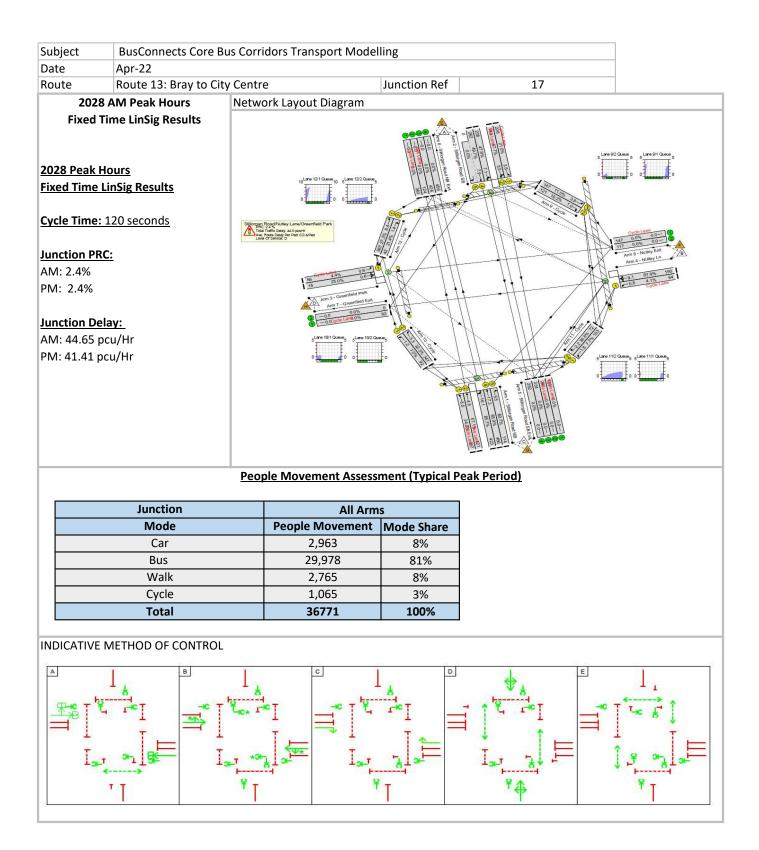
Subject	BusConnects Core Bus Corridors Trans	sport Modelling		
Date	Apr-22			
Route	Route 13: Bray to City Centre	Junction Ref	16	
Junction	Stillorgan Road /Airfield P	ark / RTE Junction		
		Summary: Bus priority improved by taking bus labeen improved and have been taken Pedestrian crossings have been improved Pedestrian crossing provision added t pedestrians. Pedestrian landing areas controlled crossing of road carriagewa Cycle lanes have been improved with arrangement provided to minimise cy southern arm. Cycle lanes redesigned approaches. Bus Priority Infrastructure Full bus priority provided. Bus and cyce reduced capacity for general traffic.	through the junction and pro oved and grade separated per o the northern arm to impro- at crossings removed, to pro ay and cycle track. protected approaches aroun cle lane clash with footbridge to tie in to more recent entr	tected around side roads. destrian bridge retained. we ease of movement for vide single signal d junction. Updated e crash barrier on ance to RTE and Airfield
A 3150	TE-IN TO EXISTING			

Subject	BusConnects Core Bus Corridors Transport Mo	delling		
Date	Apr-22			
Route	Route 13: Bray to City Centre	Junction Ref	16	
Consultati	oposed junction design has evolved on the BusConnects on 2, Public Consultation 3 up to the Current Design. The		have been undertaken to	
Existing		Concept Design Dra	wing	
merging P	Preferred Route	Public Consultation	2	
Public Com	viltation 3	Dised Coach stop	acign	
	BECOACH STOP	Final Preliminary De	esign	



Sub	iect	BusConnects Core Bus Corridors Trans	sport Modelling		
Dat	-	Apr-22			
Rou	ite	Route 13: Bray to City Centre	Junction Ref	17	
June	ction	Stillorgan Road / Nutley Av	venue Junction		1
			Cycle lanes have been improve around side roads. Slip road tu been updated to reflect CBC13 connections to CBC14/15. Pede pedestrians in the median. Pedestrian Infrastructure Pedestrian crossing provision a crossing oppoertunities. Slip ro space for pedestrians. Cycle Infrastructure Cycle lanes have been improve arrangement provided to impr road carriagway and cycle trac of road and cycle track clear to Bus Priority Infrastructure	ly accomodated in both directions to ed and have been taken through the j irn onto Nutley Lane removed and tie design only with future-proofing to a estrian crossings have been improved added to the southern and western a bad turn onto Nutley Lane removed to ed with protected approaches around rove Nutley Lane tie-in. Single signal of k provided. Cycle track offset to make pedestrians.	unction and protected -in to Nutley Road has allow for future I with wider refuge for rms to meet all desired o provide adidtional I junction. Updated ontrolled crossing of a the seperate crossings
		TIE-IN TO EXISTING CARRIAGEWAY			

Subject	BusConnects Core Bus Corridors Transpo	ort Modelling		
Date	Apr-22			
Route	Route 13: Bray to City Centre	Junction Ref	17	
	oposed junction design has evolved on the BusCo on 2, Public Consultation 3 up to the Current Des cyclist and bus		have been undertaken	
Existing		Concept Design Dra		
merging P	Preferred Route	Public Consultation	2	
Public Cons	sultation 3	Final Preliminary De	esign	

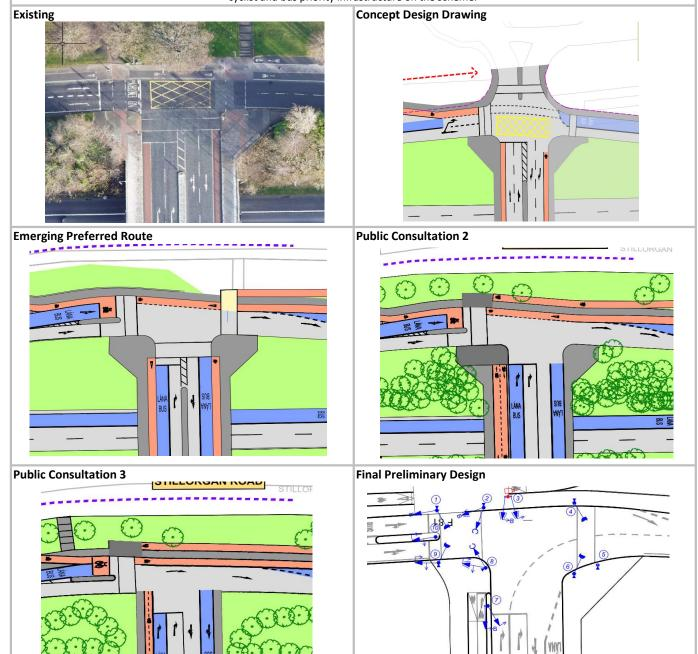


Subject	BusConnects Core Bus Corridors Trar	nsport Modelling		
Date	Apr-22	. 0		
Route	Route 13: Bray to City Centre	Junction Ref	18	
Junction	UCD Grade Seperated Sou			
	· · · · ·	Summary:		
		Full bus priority provided by taking approach from N11 offslip onto be crossing provided and shared ped between all routes. Pedestrian Infrastructure Pedestrian crossings implimented Cycle Infrastructure Toucan crossings provided over sl lanes are provided through offset Bus Priority Infrastructure Full bus priority provided. Southbus pedestrians operate at the same t	ridge, to minimise delay app estrian / cycle pavement pro on both sides of slip road. ip road to provide conectivit to main road. pund buses from bridge and	roaching UCD. Toucan ovided to allow connectivity y for all cycle routes. Cycle
CC SHEET 07				

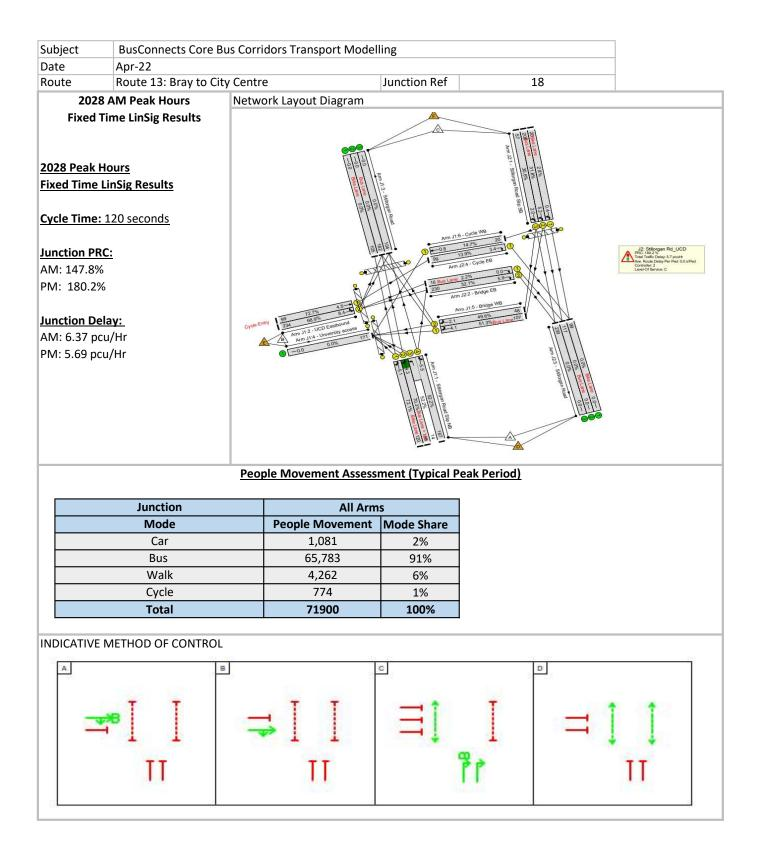
Subject	BusConnects Core Bus Corridors Transport Modelling			
Date	Apr-22			
Route	Route 13: Bray to City Centre	Junction Ref	18	

Design Evolution

The proposed junction design has evolved on the BusConnects project from initial Concept Design, Emerging Preferred Route, Public Consultation 2, Public Consultation 3 up to the Current Design. The junction design iterations have been undertaken to optimise pedestrian, cyclist and bus priority infrastructure on the scheme.



SNS

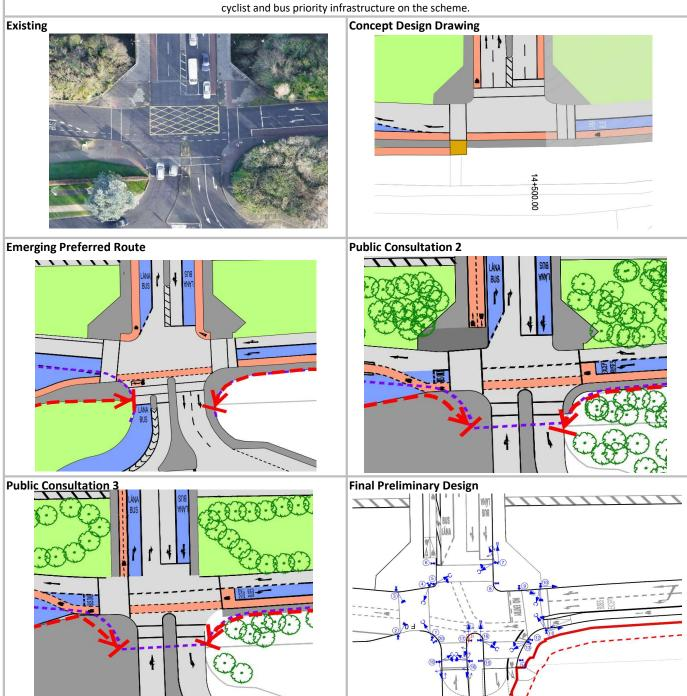


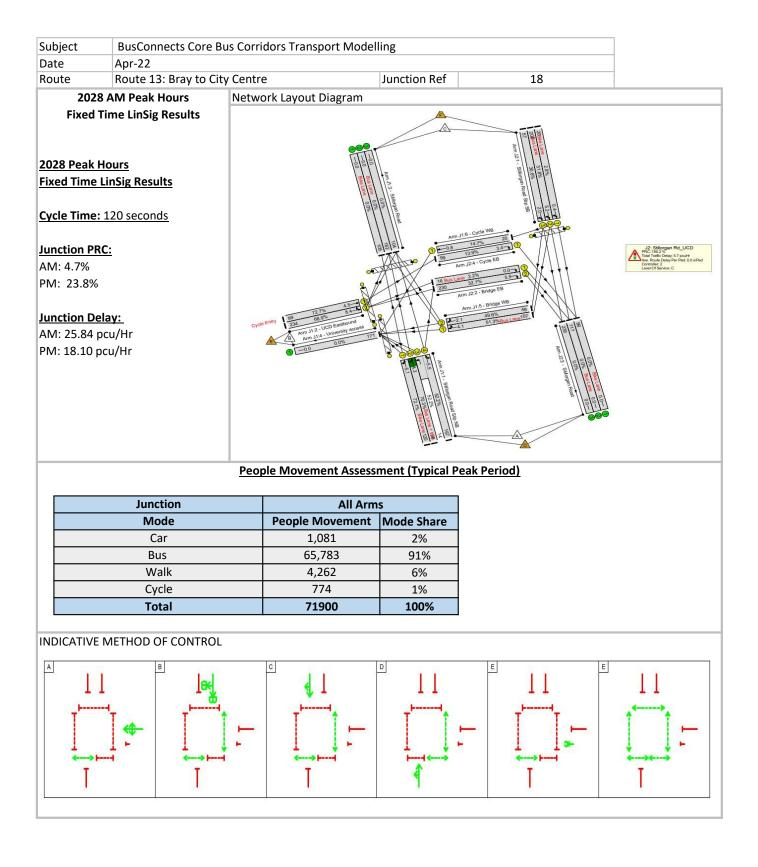
Subject	BusConnects Core Bus Corridors Trai	nsport Modelling		
Date	Apr-22			
Route	Route 13: Bray to City Centre	Junction Ref	18	
Junction	UCD Grade Seperated No	rthbound Junction		
Junction	UCD Grade Seperated No	rthbound Junction Summary: Complex movements to be accompedestrian crossings within UCD Ifrom interchange. Junction Type is stages and simplify junction operators. Cycle lanes provided throug Pedestrian Infrastructure Long pedestrian crossing at UCD if Crossing length is 16m, within the Cycle Infrastructure Cycle lanes taken through junction to two way cycle track over bridg Protected approach to UCD side r Bus Priority Infrastructure Full bus priority has been remove interchange is not delayed to the	bus interchange to maximise 3 provided on Northbound sli ation, in order to avoid any ri- gh junction with protected ap is considered preferable to th bounds of 19m set out in the on with updated lanes to refle e provided from Northbound coad tie-in from Northbound	bus progression on egress p to minimise number of sk of traffic blocking on slip proach into UCD. e introduction of stagger. e Busconnects Design Guide. ct desired movements. Tie-in slip road. slip road.

Subject	ect BusConnects Core Bus Corridors Transport Modelling			
Date	Apr-22			
Route	Route 13: Bray to City Centre	Junction Ref	18	

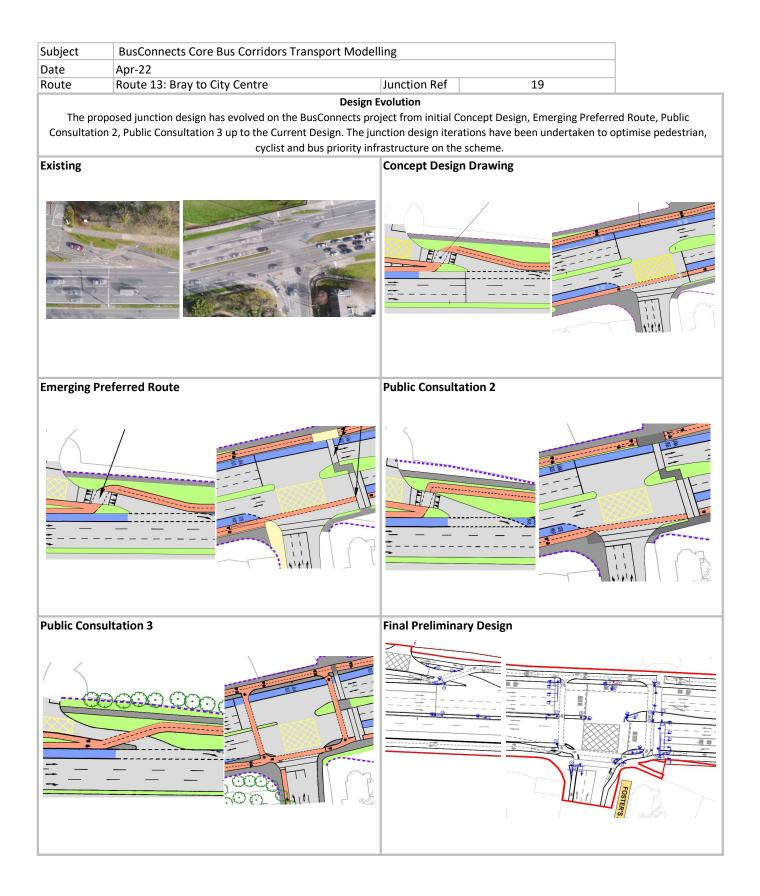
Design Evolution


The proposed junction design has evolved on the BusConnects project from initial Concept Design, Emerging Preferred Route, Public Consultation 2, Public Consultation 3 up to the Current Design. The junction design iterations have been undertaken to optimise pedestrian, cyclist and bus priority infrastructure on the scheme.



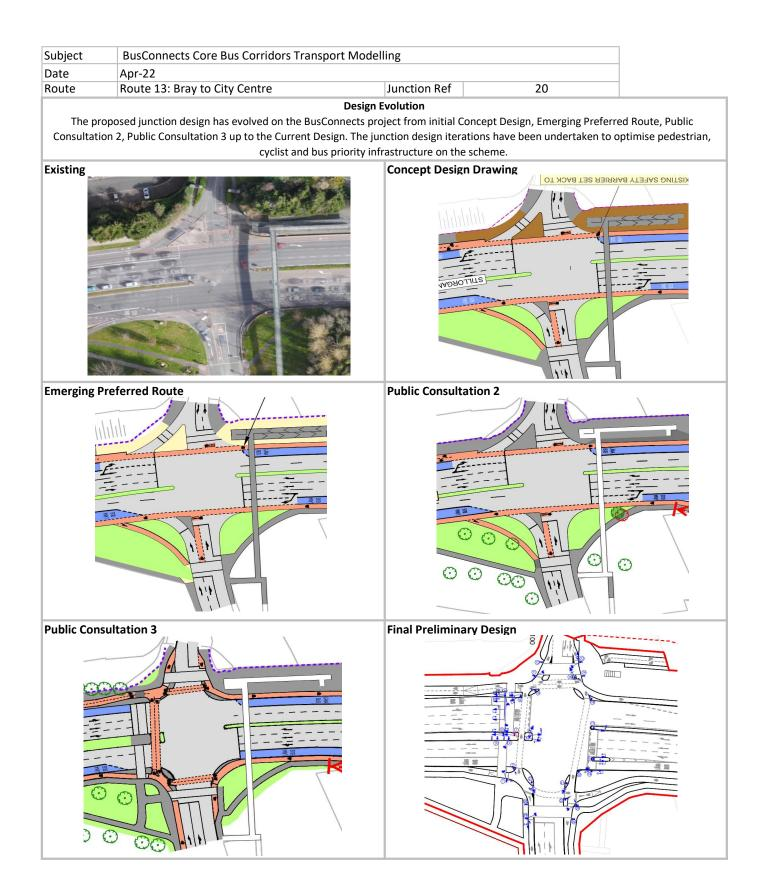


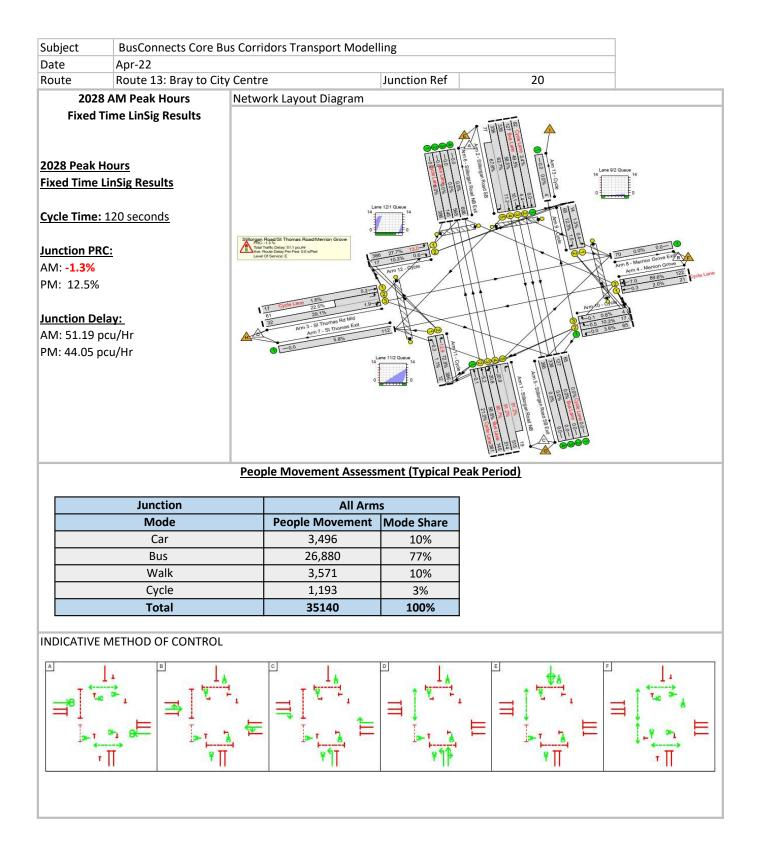
Subject	BusConnects Core Bus Corridors T	ransport Modelling		
Date	Apr-22			
Route	Route 13: Bray to City Centre	Junction Ref	19	1
unction	Stillorgan Road / Foste	r Avenue Junction		
		Summary:		
		The R138 Stillorgan Road / Foster Aver Dublin Bus Connects scheme which wi for buses, cyclists and pedestrians. The junction is split into two nodes that main three-arm junction that manages Avenue will be modified to include imp two-arm section of the junction to the R138 carriageway from the slip road ar provision for cycles.	Il provide connectivity from E at are both operated under th s traffic between the R138 St proved pedestrian, cycle and northwest manages traffic e	Bray to Dublin City Centro ne same controller. The illorgan Road and Foster bus infrastructure. The ntering the outbound
		Pedestrian Infrastructure Pedestrian crossing provision improve Road southern arm. The removal of the left turn slip crossi and wait time for pedestrians.	<i></i>	Ū
		Due to two way cycle crossing facilities provided to manage user interaction.	s at this location, a mini zebra	a crossing arrangement is
	to the second se	A dedicated wrap around pedestrian s of green time and an intergreen of 16		junction with 6 seconds
		Cycle Infrastructure The Current arrangement has uni-dire no dedicated cycle provision on Foster		R138 Stillorgan Road and
		The CBC 13 proposal has improved cyc crossing point over the slip road near along the eastern side of the carriagev heading north from the junction, signi	Fosterbrook. Bi-directional cr vay and on the western side	ycle lanes are proposed of the carriageway
		Left turn slip lanes have been removed	to reduce cyclist conflict.	
		A fully protected junction layout is pro indications.	posed with cyclists receiving	dedicated signal
	Telle	Bus Priority Infrastructure		
-		Junction Type 1 can be physically acco 2 is proposed in northbound direction		
200		Bus lanes extend to the stop lines in b	oth directions.	





Subject	BusConnects Core Bus Corridors Tran	sport Modelling		
Date	Apr-22			_
Route	Route 13: Bray to City Centre	Junction Ref	20	
Junction	Stillorgan Road / Belfield			
		Summary: The R138 Stillorgan Road / Belfiel Dublin Bus Connects scheme while for buses, cyclists and pedestrian The four-arm traffic signal junction and bus infrastructure. Pedestrian Infrastructure Pedestrian crossing provision imp Road northern arm and over The The removal of the left turn slip of crossings and wait time for pedestrian ov associated space constraints, limit location, the desire line is still ser	ch will provide connectivity from s. on will be modified to include imp proved by providing a crossing ove Rise. crossing on Merrion Grove also re- strians. erbridge on the R138 Stillorgan Re- its the opportunity to provide an a	Bray to Dublin City Centre roved pedestrian, cycle er the R138 Stillorgan duces the number of pad southern arm and
		Due to two way cycle crossing fac arrangement is provided to mana pedestrians and cyclists tying in to A dedicated wrap around pedestri intergreen of 13 seconds.	age user interaction. Shared space o Colaiste Eoghain / Iosagain.	e provided for
	EXISTING FOO RELOCATED BUS	Cycle Infrastructure The Current arrangement has uni with no protection through the ju stop lines with short lead in lanes The CBC 13 proposal has improve protected layout providing access	unction. Merrion Grove and the R s but this is the extent of the prov ed cycle connectivity throughout t	ise both have advanced ision. he junction with a fully
		proceed without conflict. Bi-directional cycle lanes are prop a direct connection to Colaiste Eo Merrion Grove and shared space Left turn slip lanes have been ren	oosed along the eastern side of th oghain / losagain via dedicated lar on the south side.	e carriageway providing
		bus i noncy innustracture	a left turn slip lane provided on t al motorists to navigate across th	he nearside of the e bus and cycle lane in
		The CBC proposal allows for Junct with bus lanes extended to the st maximise bus priority.		



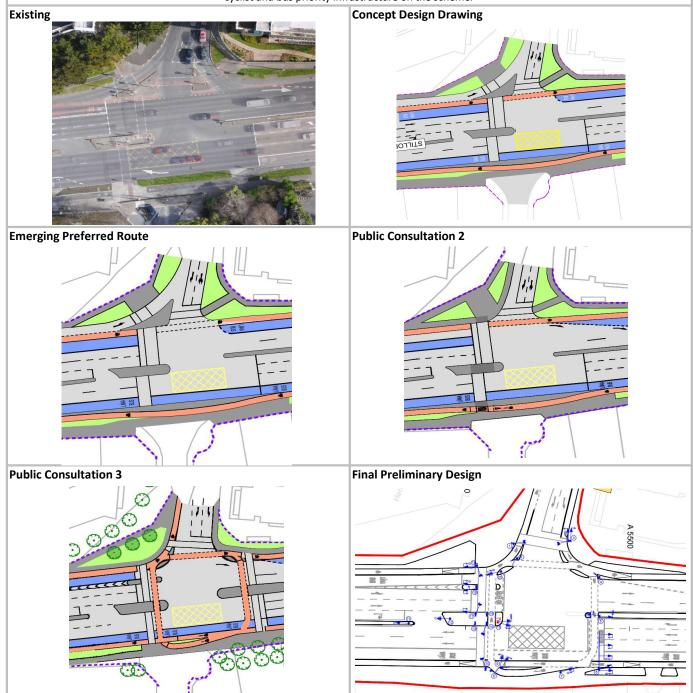


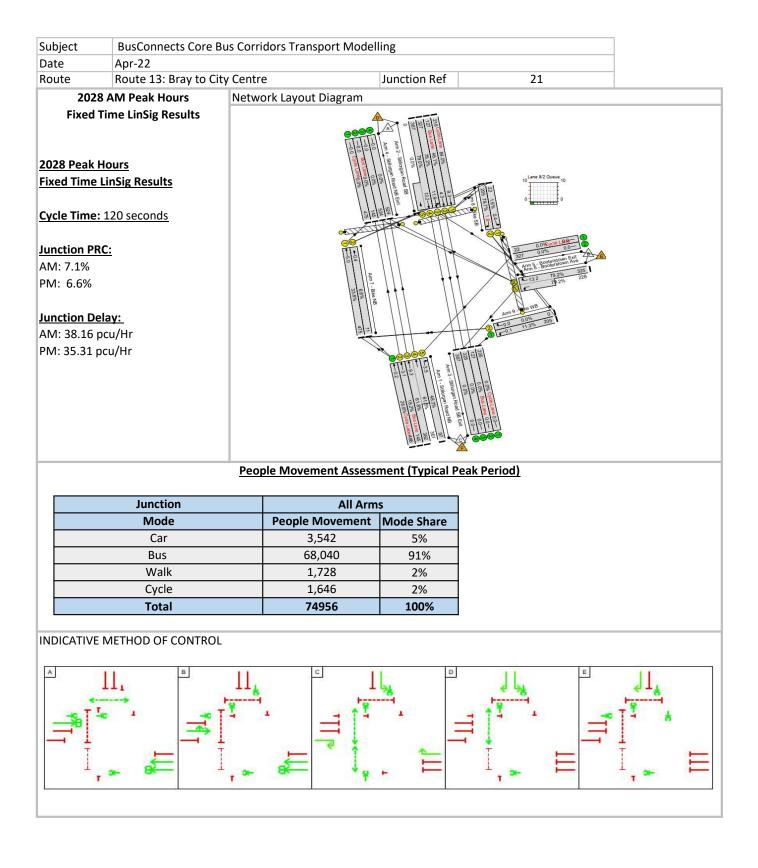
		sport Modelling		-
Date	Apr-22			_
Route	Route 13: Bray to City Centre	Junction Ref	21	
lunction	Stillorgan Road / Booterst	own Avenue Junction		
		NTA Dublin Bus Connects scherr Centre for buses, cyclists and per The three-arm traffic signal junc and bus infrastructure. Pedestrian Infrastructure Pedestrian crossing provision im crossing over the R138 Stillorgar and the removal of the left turn number of crossings and wait til Pedestrians crossings are able to opportunity for each crossing to	tion will be modified to include in proved by providing a straight th n Road northern arm to better me slip crossings on Booterstown Av me for pedestrians. o operate as "walk with traffic" wi run during a single cycle of the si operate across multiple stages.	from Bray to Dublin City nproved pedestrian, cycle rough split phased eet pedestrian desire lines, enue to reduce the th at least one gnal operation and
	ASSO ASSO ASSO ASSO ASSO ASSO ASSO ASSO	 with no protection through the cycles. The CBC 13 proposal has improvprotected layout providing acception proceed without conflict. Left turn slip lanes have been response by the cycle stacking and reduced risk of Bus Priority Infrastructure Bus Priority Infrastructure The current arrangement has but he and approaches but the south nearside of the carriageway. The cycle lane in order to turn left. The CBC proposal allows for Jun 	ni-directional cycle facilities on the junction. Booterstown Avenue have red cycle connectivity throughout ss/egress for all routes and dedicat moved to reduce cyclist conflict. In jug handle cycle track provided of queuing impacting northbound us lanes extending to the stop line bound approach has a left turn sli is requires general motorists to n ction Type 1 to be phyically acconstop line and dedicated traffic sign	as no specific provision for the junction with a fully ated movements that can to allow for significant movements. as on the R138 Stillorgan p lane provided on the avigate across the bus and

Subject	ct BusConnects Core Bus Corridors Transport Modelling		
Date	Apr-22		
Route	Route 13: Bray to City Centre	Junction Ref	21

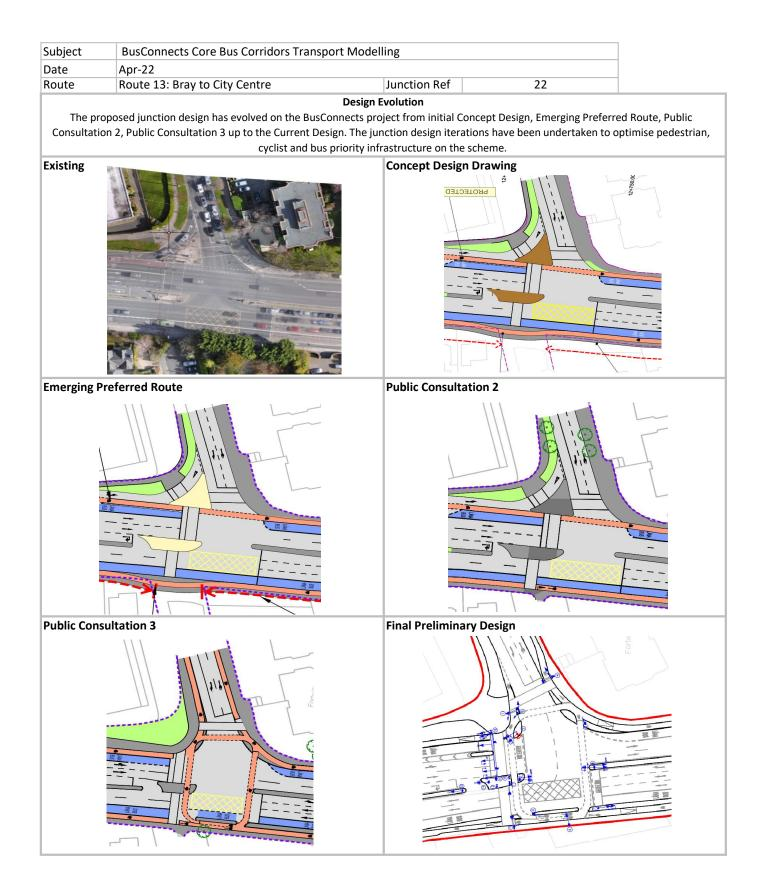
Design Evolution

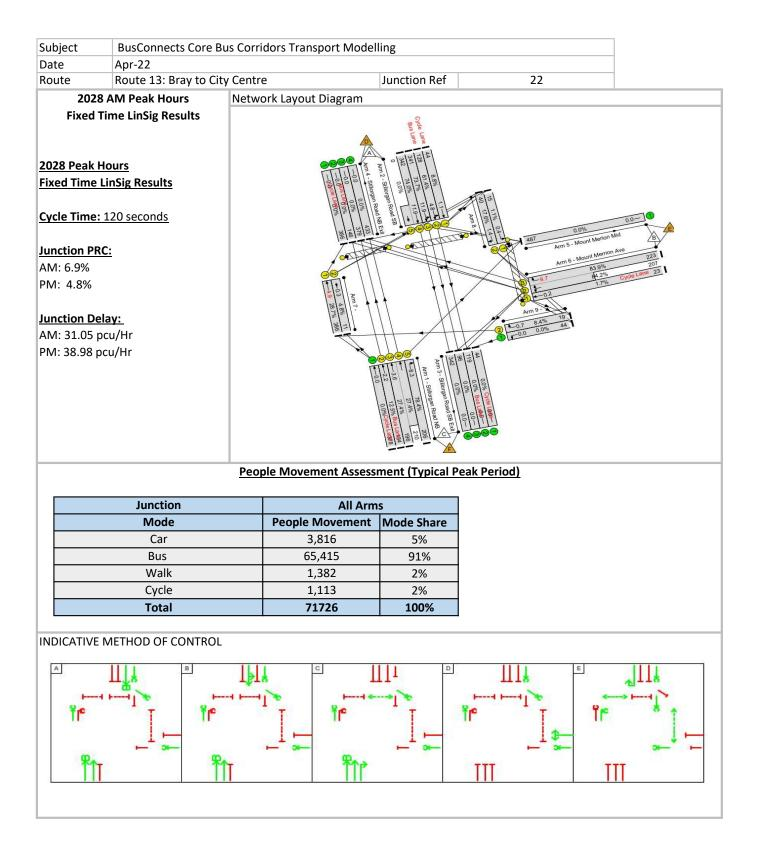
The proposed junction design has evolved on the BusConnects project from initial Concept Design, Emerging Preferred Route, Public Consultation 2, Public Consultation 3 up to the Current Design. The junction design iterations have been undertaken to optimise pedestrian, cyclist and bus priority infrastructure on the scheme.





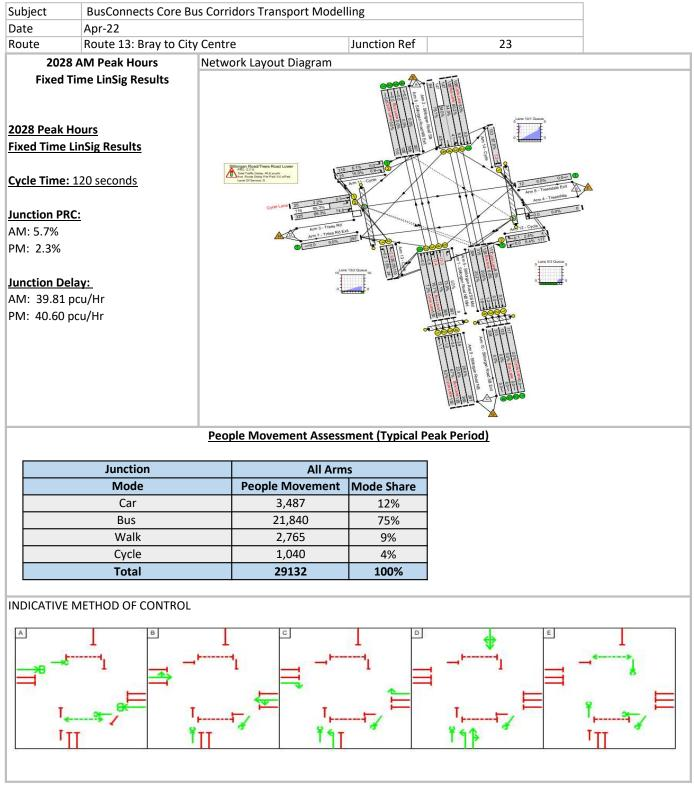
Subject	BusConnects Core Bus Corridors Trans	port Modelling
Date	Apr-22	· · · · · · · · · · · · · · · · · · ·
Route	Route 13: Bray to City Centre	Junction Ref 22
Junction	N11 Stillorgan Road / Mou	nt Merrion Avenue Junction
		Summary: The N11 Stillorgan Road / Mount Merrion Avenue junction is being upgraded as part of the NTA Dublin Bus Connects scheme which will provide connectivity from Bray to Dublin City Centre for buses, cyclists and pedestrians. The three-arm traffic signal junction will be modified to include improved pedestrian, cycle and bus infrastructure.
		 Pedestrian Infrastructure Pedestrian crossing provision improved by providing a straight through split phased crossing over the N11 Stillorgan Road northern arm to better meet pedestrian desire lines, and the removal of the left turn slip crossing on Mount Merrion Avenue to reduce the number of crossings and wait time for pedestrians. Pedestrians crossings are able to operate as "walk with traffic" with at least one opportunity for each crossing to run during a single cycle of the signal operation. This provides good opportunity for pedestrian progression.
		Cycle Infrastructure The Current arrangement has uni-directional cycle facilities on the N11 Stillorgan Road with no protection through the junction. Mount Merrion Avenue has a dedicated offline cycle track on the approach to the junction that connects to shared space at the junction.
		The CBC 13 proposal has improved cycle connectivity throughout the junction with a fully protected layout providing access/egress for all routes and dedicated movements that can proceed without conflict.
TIE-IN TO E CARRIA 97 98		Left turn slip lanes have been removed to reduce cyclist conflict. Bus Priority Infrastructure The current arrangement has bus lanes extending to the stop lines on the Stillorgan Road approaches but the southbound approach has a left turn slip lane provided on the nearside of the carriageway. This requires general motorists to navigate across the bus and cycle lane in order to turn left.
		The CBC proposal allows for Junction Type 1 to be phyically accomodated in both directions, with bus lanes extended to the stop line and dedicated traffic signal displays provided to maximise bus priority.



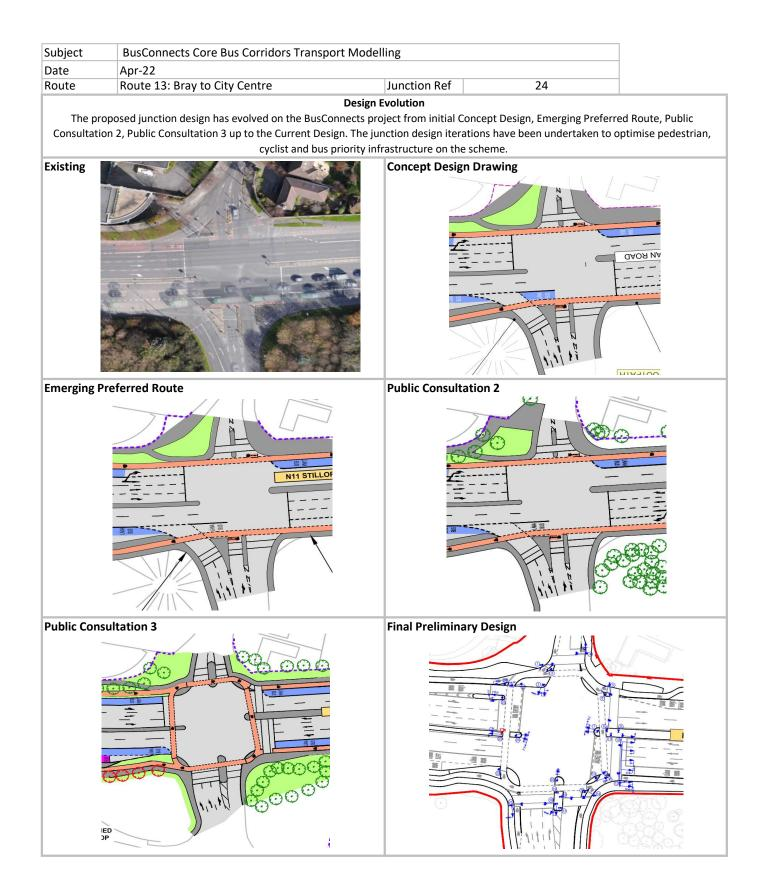


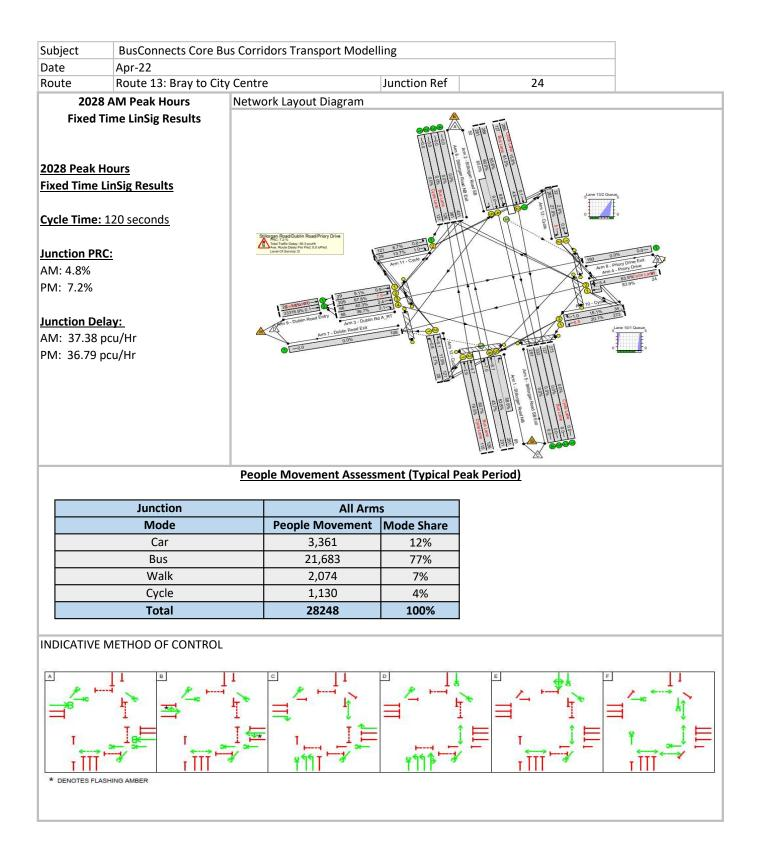
Subject	BusConnects Core Bus Corridors Tra			
Date	Apr-22		22	
Route	Route 13: Bray to City Centre	Junction Ref	23	
unction	N11 Stillorgan Road / Tre	1		
		Bus Connects scheme which will p buses, cyclists and pedestrians. The four-arm traffic signal junctio and bus infrastructure. Pedestrian Infrastructure	ale junction is being upgraded as p provide connectivity from Bray to I n will be modified to include impr proved on both Trees Road Lower a	Dublin City Centre for oved pedestrian, cycle
		existing offset crossing over the N retained. The left turn slip crossings on Tree through crossing. This reduces th cross the side road and thus redu Pedestrians crossings are able to	I11, a short distance to the south of es Road Lower have been removed the number of crossings pedestrians ces the overall wait time for pedes operate as "walk with traffic" with un during a single cycle of the sign	of the junction, has been d to create a straight s need to navigate to strians. at least one
2	A 6100	no protection through the junctic provision for cycles.	-directional cycle facilities on the I n. Both Trees Road Lower and Tre d cycle connectivity throughout th	eesdale have no specific
		Lower. No specific provision has Notwithstanding, dedicated cycle	N11 Stillorgan Road approaches a been added to Treesdale due to it movements have been provided m Treesdale, so that cycle movem	's quiet street feel. all around, including an
C		Left turn slip lanes have been ren	noved from Trees Road Lower to r	educe cyclist conflict.
TO EXISTING	CS SHEEL O	Road approaches but allow left tu lines. The northbound approach	lanes extending to the stop lines Irning traffic to enter at approxima also has a left turn slip lane provic I motorists to navigate across the	ately 60m from the stop led on the nearside of
			ion Type 1 to be phyically accome op line unhindered and dedicated 7.	

Subject	BusConnects Core Bus Corridors Transpo	ort Modelling		
Date	Apr-22	-		
Route	Route 13: Bray to City Centre	Junction Ref	23	
	oposed junction design has evolved on the BusCo on 2, Public Consultation 3 up to the Current Desi cyclist and bus p		have been undertaken to optim	
Existing		Concept Design Dra		
Emerging F	Preferred Route	Public Consultation		
Public Con	sultation 3	Final Preliminary De	esign	

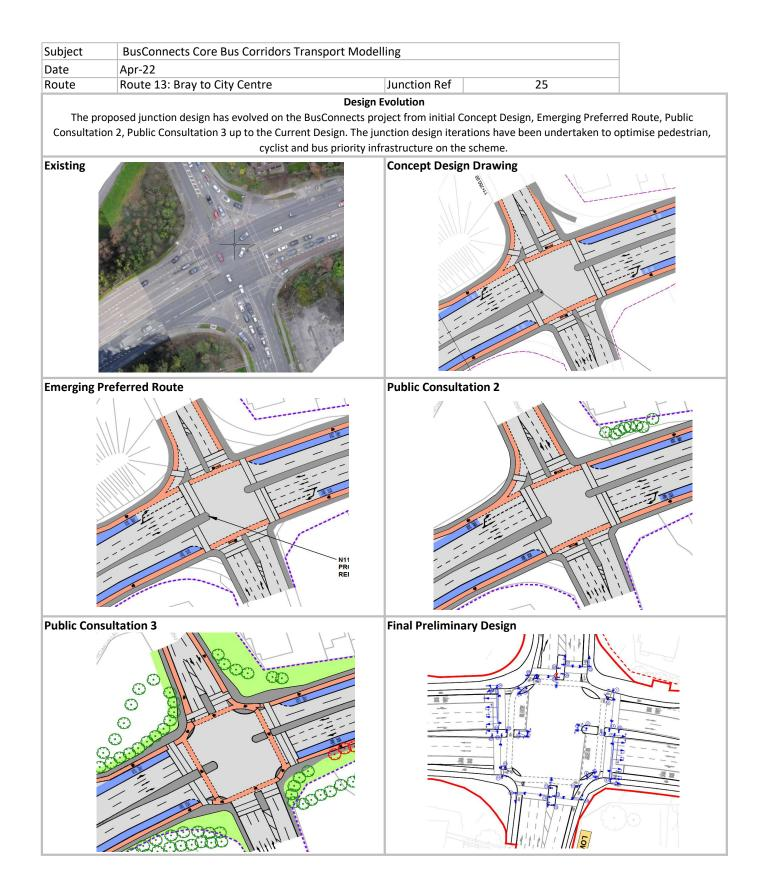


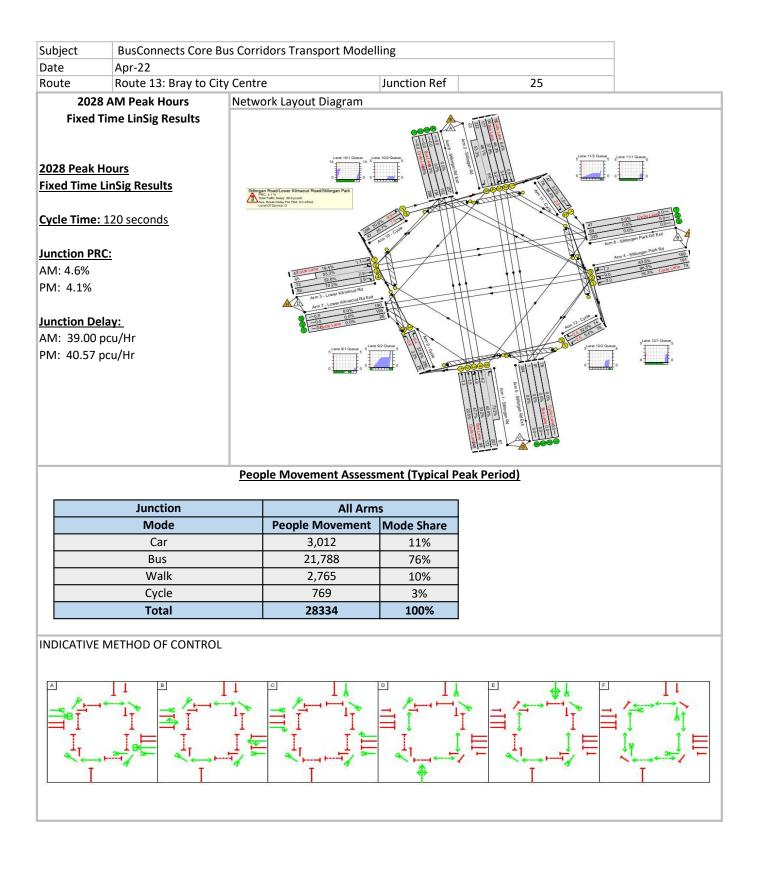
Subject	BusConnects Core Bus Corridors Tran	sport Modelling		
Date	Apr-22			
Route	Route 13: Bray to City Centre	Junction Ref	24	
lunction	N11 Stillorgan Road / Prio	ry Drive Junction		
		Summary: The N11 Stillorgan Road / Priory Drive Bus Connects scheme which will provi buses, cyclists and pedestrians. The four-arm traffic signal junction wi and bus infrastructure.	de connectivity from Bray to Dul	olin City Centre for
		Pedestrian Infrastructure Pedestrian crossing provision improve N11 southern arm and over Old Dublin have been removed to create a straig and wait time for pedestrians. A dedicated wrap around pedestrian s intergreen of 12 seconds. Some cross operation across multiple stages. This progress through the junction and rec	n Road. The left turn slip crossin nt through crossing reducing the stage is provided with 6 seconds ings can also function as "walk w increases the opportunities for	ngs on Priory Drive number of crossings of green time and an ith traffic" allowing
JS STOP		Cycle Infrastructure The Current arrangement has uni-dirent no protection through the junction. Bus cycle provision. The CBC 13 proposal has improved cycle protected layout providing access/egrip proceed without conflict. Left turn slip lanes have been removed Bus Priority Infrastructure The current arrangement has bus lance Stillorgan Road approaches with left t carriageway. This requires general moder order to turn left. The CBC proposal allows for Junction with bus lanes extended to the stop limit maximise bus priority.	oth Priory Drive and Old Dublin cle connectivity throughout the j ess for all routes and dedicated d from both side roads to reduce es extending to the stop lines on urn slip lanes provided on the ne otorists to navigate across the bu	Road have no specific unction with a fully movements that can e cyclist conflict. both of the N11 arside of the is and cycle lane in ted in both directions,



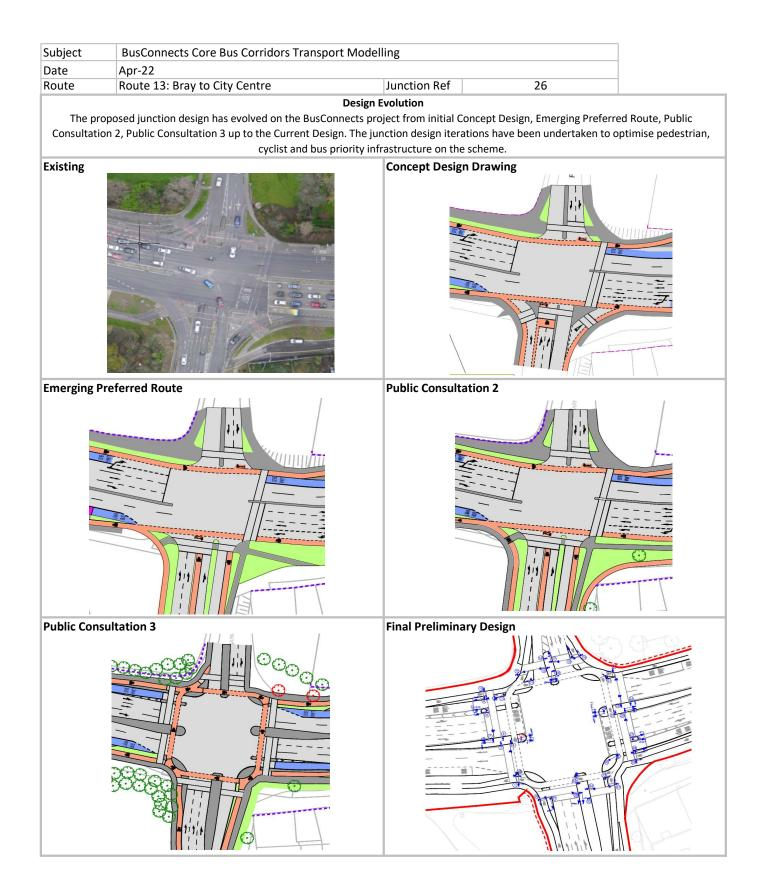


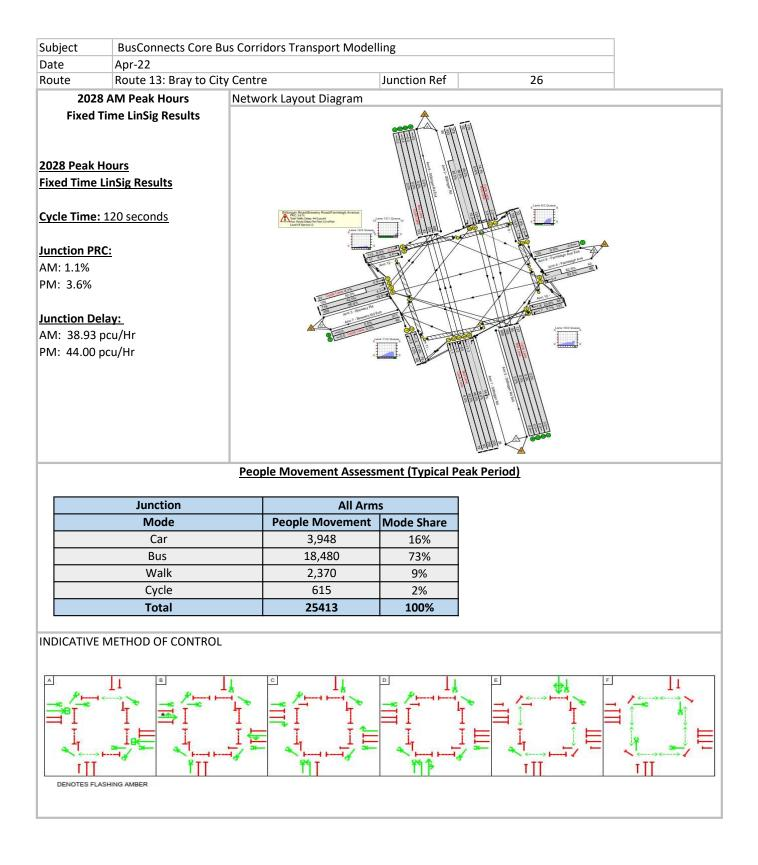
Subject	BusConnects Core Bus Corridors Tra	insport Modelling		
Date	Apr-22			
Route	Route 13: Bray to City Centre	Junction Ref	25	
lunction	N11 Stillorgan Road / Lo	wer Kilmacud Road Junction		
lunction	N11 Stillorgan Road / Lo	 Wer Kilmacud Road Junction Summary: The N11 Stillorgan Road / Lower Kill NTA Dublin Bus Connects scheme w Centre for buses, cyclists and pedes The four-arm traffic signal junction and bus infrastructure. Pedestrian Infrastructure Pedestrian crossing provision impro Kilmacud Road and Stillorgan Park F each arm of the junction from four pedestrians. A dedicated wrap around pedestria intergreen of 15 seconds. Some cro operation across multiple stages. T progress through the junction and for Cycle Infrastructure The current arrangement has a uni- southbound. The N11 northbound of does have some space allocated the heading northbound. Stillorgan Par connected to the junction via share provision. 	which will provide connectivity strians. will be modified to include im- byted by removing left turn slip Road, effectively reducing the to two. This reduces overall d on stage is provided with 6 sectors provided with 6 sectors in stage is provided with 6 sectors by a stage is provided with 6 sectors of the sectors of the sectors of the sectors of the sectors of the sectors of the sectors in the sectors of t	from Bray to Dublin City proved pedestrian, cycle crossings on Lower number of crossings over elay and wait time for onds of green time and an ralk with traffic" allowing s for pedestrian to ay. III Stillorgan Road lities on the approach but xit from the junction nd exit cycle lanes
		The CBC 13 proposal has improved protected layout providing access/e proceed without conflict. Left turn slip lanes have been remo Bus Priority Infrastructure The current arrangement has bus la Road approaches but allow left turr line southbound and 100m northbo lanes provided on the nearside of th across the bus and cycle lane in ord The CBC proposal allows for Junctio with bus lanes extended to the stop provided to maximise bus priority.	ved from both side roads to re nes extending to the stop line ning traffic to enter at approximud. Both approaches also ha he carriageway requiring gene er to turn left.	ated movements that can educe cyclist conflict. as on the N11 Stillorgan mately 60m from the stop ave short left turn slip ral motorists to navigate



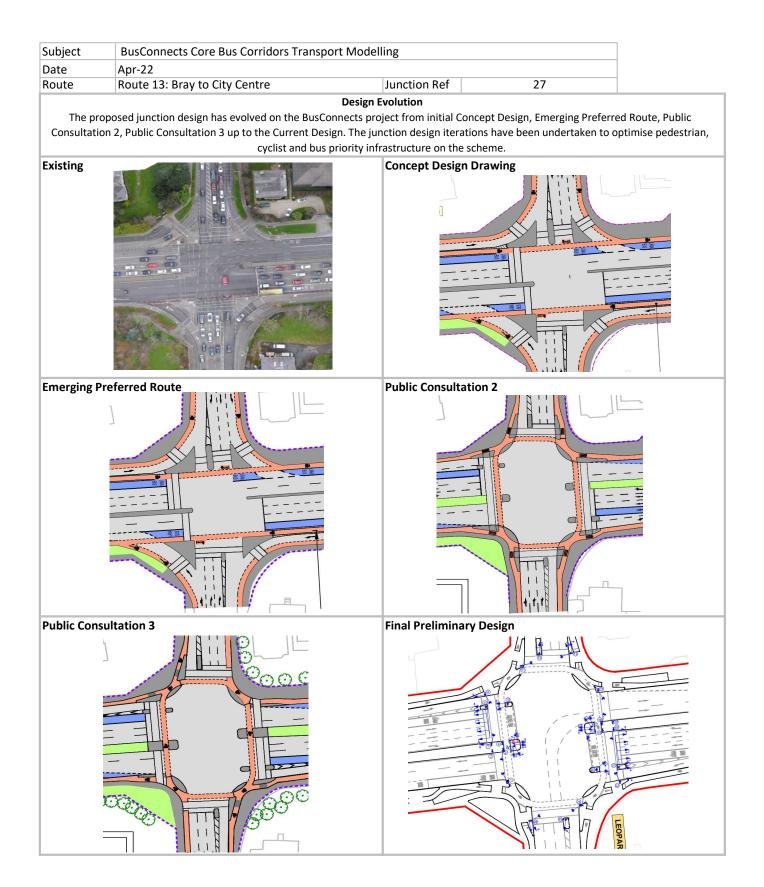


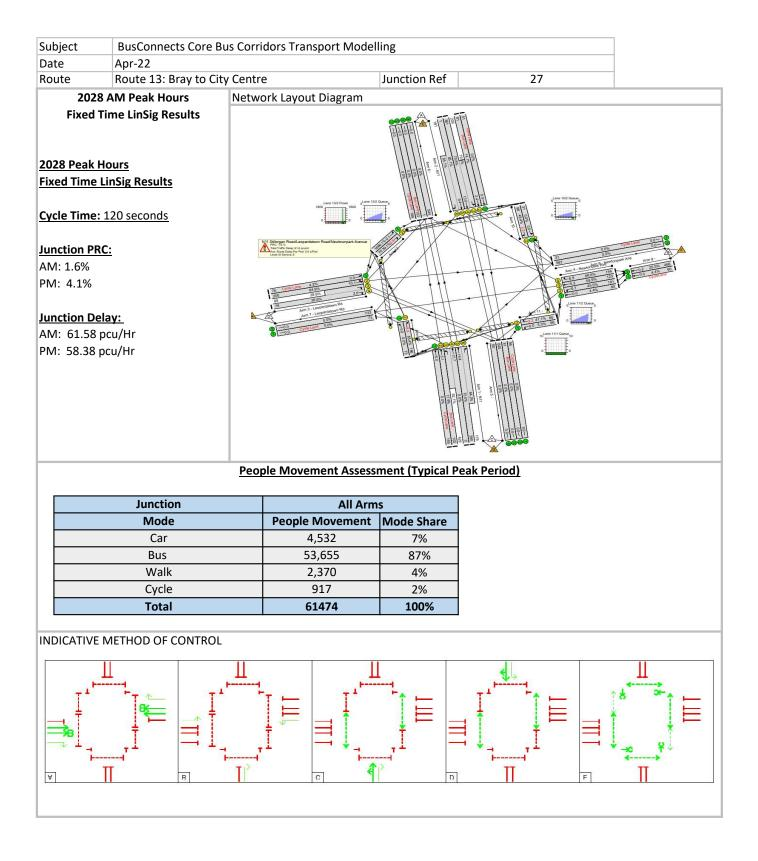
D .		ansport Modelling		_
Date Route	Apr-22 Route 13: Bray to City Centre	Junction Ref	26	_
lunction			20	
unction	NII Stillorgan Koau / Pa	rmleigh Avenue Junction Summary:		
		 The N11 Stillorgan Road / Farmleigh Dublin Bus Connects scheme which we for buses, cyclists and pedestrians. The four-arm traffic signal junction we and bus infrastructure. Pedestrian Infrastructure Pedestrian crossing provision is impres Stillorgan Road northern arm creating improving desire lines. Left turn slip been removed, effectively reducing of from four to two. This reduces over A dedicated wrap around pedestriar intergreen of 11 seconds. Some cross operation across multiple stages. The progress through the junction and further the second sec	will provide connectivity from vill be modified to include imp roved by providing a new cross ng controlled crossing opportu crossings on Farmleigh Avenu the number of crossings over all delay and wait time for peo a stage is provided with 6 seco ssings can also function as "wa his increases the opportunities	Bray to Dublin City Centre roved pedestrian, cycle sing over the N11 nities over all arms and te and Brewery Road have each arm of the junction lestrians. Inds of green time and an ik with traffic" allowing for pedestrian to
		 Cycle Infrastructure The current arrangement has a uni-observery Road has a dedicated left to accommodate ahead and right turn carriageway ASL and associated lead The CBC 13 proposal has improved of protected layout providing access/egiproceed without conflict. Left turn slip lanes have been removing a structure The current arrangement has bus lan Road approaches but allow left turn line southbound and 80m northbourg provided on the nearside of the carr the bus and cycle lane in order to turn the bus lanes extended to the stop provided to maximise bus priority. 	urn lane for cycles and an ASL movements. Similarly Farmlei I in strip for cycle ahead and tu cycle connectivity throughout f gress for all routes and dedica red from both side roads to rea hes extending to the stop lines ing traffic to enter at approxin nd. Both approaches also havi iageway requiring general mo rn left.	with lead in strip to gh also has the on- urning movements. The junction with a fully ted movements that can duce cyclist conflict. To on the N11 Stillorgan nately 60m from the stop e short left turn slip lanes torists to navigate across



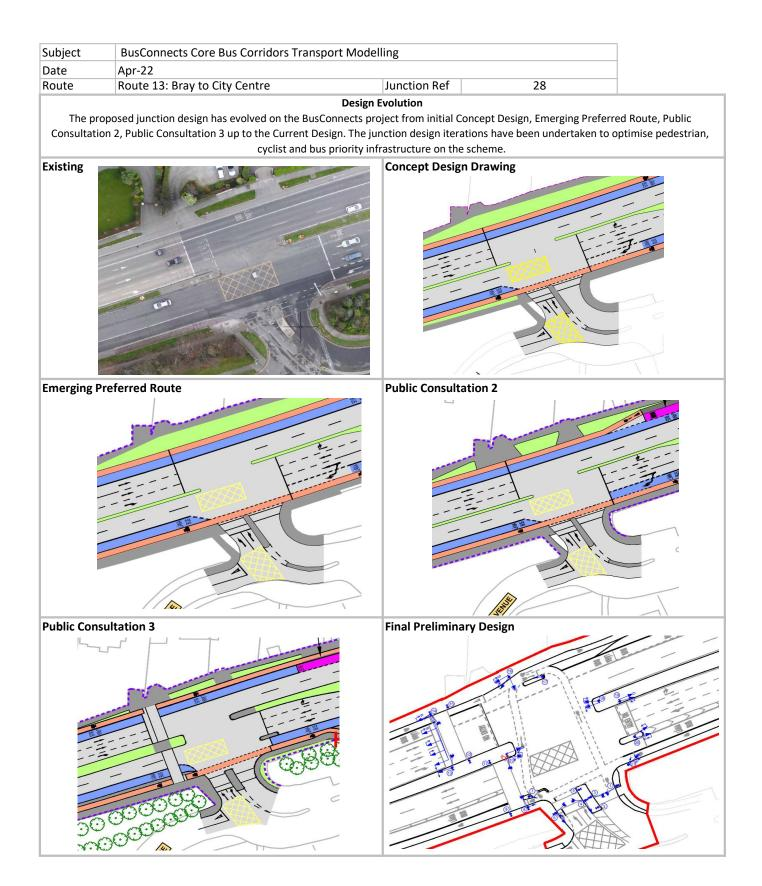


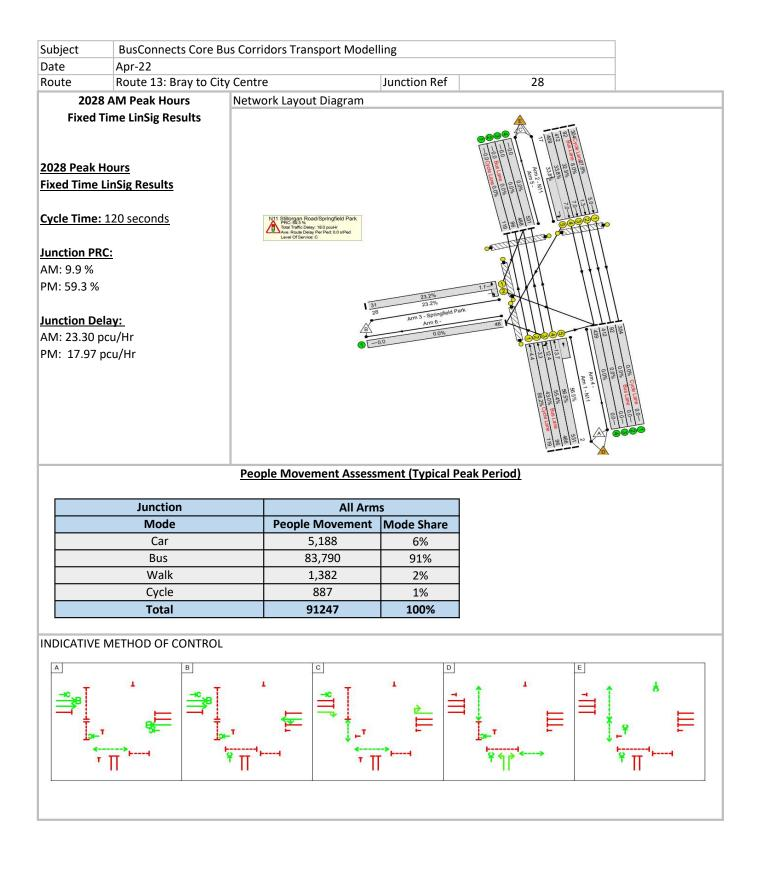
Subject	BusConnects Core Bus Corridors Trans	port Modelling		
Date	Apr-22	1		
Route	Route 13: Bray to City Centre	Junction Ref	27	
unction	N11 Stillorgan Road / Leop			
		Dublin Bus Connects scheme whi for buses, cyclists and pedestrian The four-arm traffic signal junction infrastructure. The large footprin the immediate approaches with p This keeps the pedestrian crossin Pedestrian Infrastructure Pedestrian crossing provision is in Stillorgan Road southern arm creating Road have been removed, reduci junction. This reduces overall del Pedestrian crossing lengths have are required to be within a live ca operation to a minimum. To achi creating a minimum 2m pedestria pedestrian crossing locations. Th proposed to be controlled by min	on will be modified to include full p nt of the junction has led to fully so bedestrian/cycle crossing managed gs over the carriageway as short a mproved by providing a new crossi ating controlled crossing opportun slip crossings on Newtownpark Ave ng the number of crossings require lay and wait time for pedestrians. been kept less than 19m to reduce arriageway and keep lost time with ieve this segregated cycle lanes ha an landing area between the carria e crossing interfaces between ped it zebra crossings.	edestrian, cycle and bus egregated cycle lanes on d by mini zebra facilities. s possible. ng over the N11 ities over all arms and enue and Leopardstown ed over each arm of the e the time pedestrians in the junction ve been provided ageway and cycle track at lestrians and cycles are
		intergreen of 19 seconds. Cycle Infrastructure The current arrangement has a un through a combination of dedicat creates some significant conflict p left turn slip lanes require motori The CBC 13 proposal has improve protected layout that provides de Left turn slip lanes have been rem Bus Priority Infrastructure The current arrangement has bus Road with left turn slip lanes prov general motorists to navigate acr The CBC proposal is to deliver a Ju the significant left turn movement lanes are extended to the stop lim	rian stage is provided with 6 secon ni-directional cycle lane infrastruct ted cycle tracks and on-street advis points between cycles and motoris sts to cross over the cycle lanes. ed cycle connectivity throughout the edicated movements that can proce noved from both side roads to redu- vided on the nearside of the carrian oss the bus and cycle lane in order unction Type 2 arrangement in both its whilst removing the cycle confli- ne and run alongside ahead and lef- ed to ensure buses will clear if any	ture on all approaches sory cycle lanes. This its, particularly where he junction with a fully reed without conflict. uce cyclist conflict. on the N11 Stillorgan geway. This requires to turn left. th directions to cater for ct from the layout. Bus t general motorists with



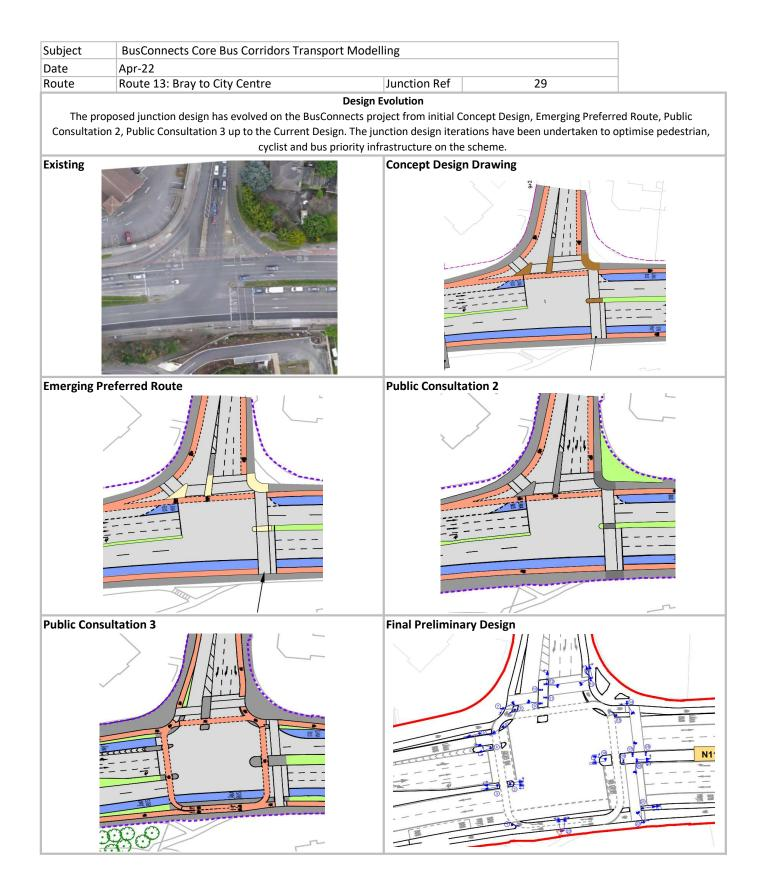


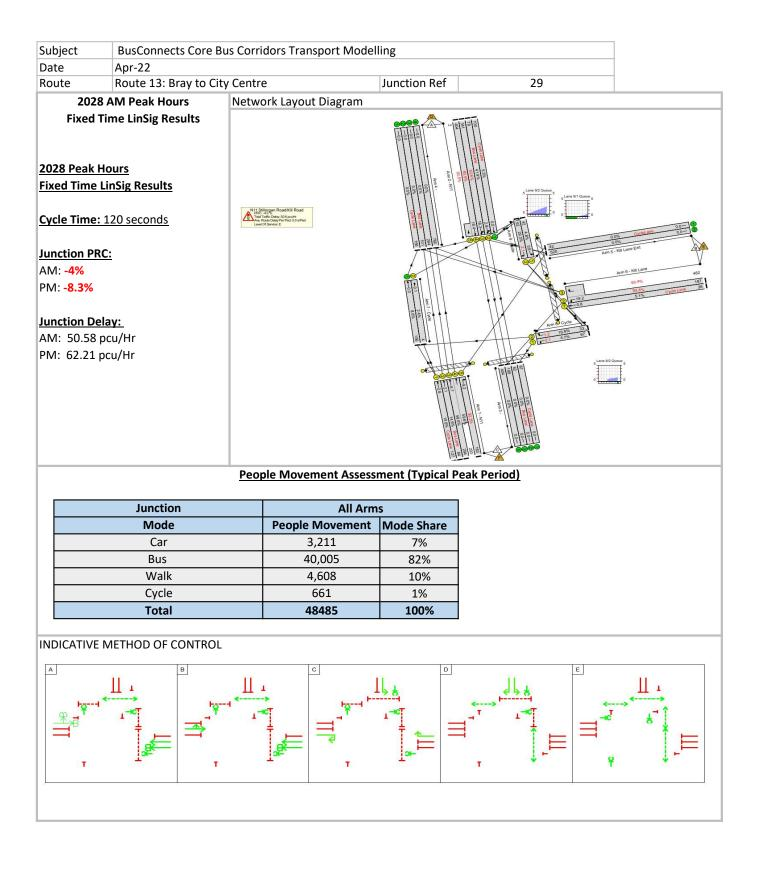
Subject	BusConnects Core Bus Corridors Trar	nsport Modelling		
Date	Apr-22			
Route	Route 13: Bray to City Centre	Junction Ref	28	
Junction	N11 Stillorgan Road / Spr	ingfield Park Junction		
		 Summary: The N11 Stillorgan Road / Springfield F Dublin Bus Connects scheme which wi for buses, cyclists and pedestrians. The three-arm traffic signal junction wand bus infrastructure. Pedestrian Infrastructure Pedestrian crossing provision improves Stillorgan Road northern arm where the crossing was considered to further impositions on the southbound side of the conflicts between motorists and pede Pedestrians crossings are able to oper opportunity for each crossing to run diprovides good opportunity for pedestrian to specific cycle lane provision on the The CBC 13 proposal has improved cycle protected layout is proposed providind provides dedicated movements for all 	Ill provide connectivity from vill be modified to include in d by providing a staggered of here is no current provision. prove pedestrian desire line he carriageway this was not strians. ate as "walk with traffic" with uring a single cycle of the sig- rian progression rectional cycle lanes on the I he Springfield Park approach cle connectivity throughout g safe right turn access/egree	Bray to Dublin City Centre proved pedestrian, cycle crossing over the N11 A straight through s but due to driveway possible without creating th at least one gnal operation. This N11 Stillorgan Road. There the junction. A fully ss for Springfiled Park and
0000		Bus Priority Infrastructure The current arrangement has bus lane Road southbound approach but the mapproximately 35m from the stop line The CBC proposal allows for Junction T with bus lanes extended to the stop line maximise bus priority.	orthbound approach has a c to allow for left turning traf Fype 1 to be phyically accom	urtailed bus lane fic. iodated in both directions,



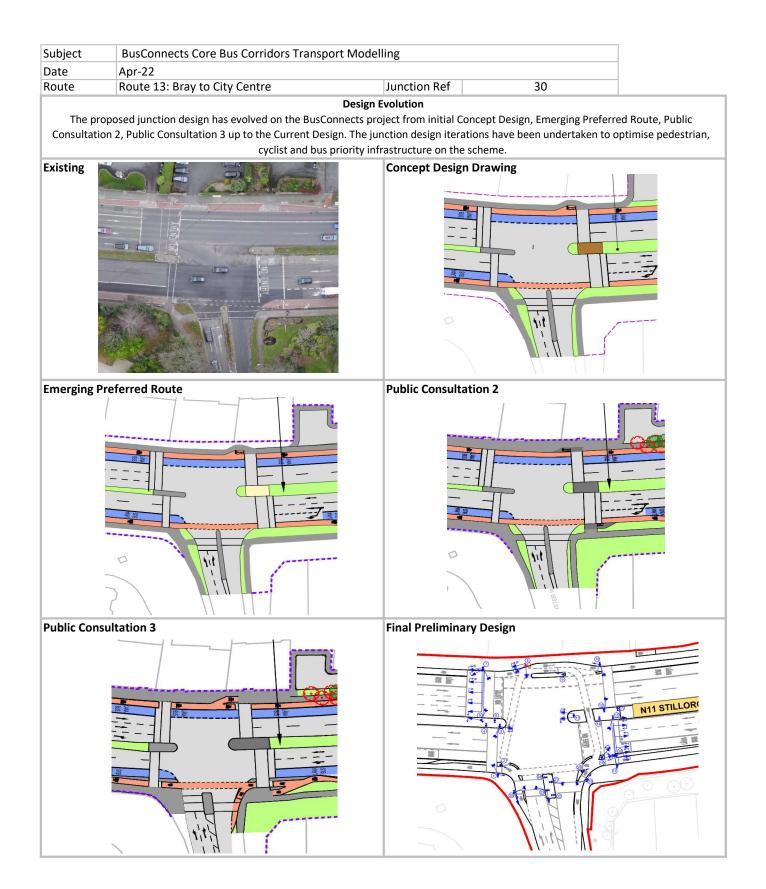


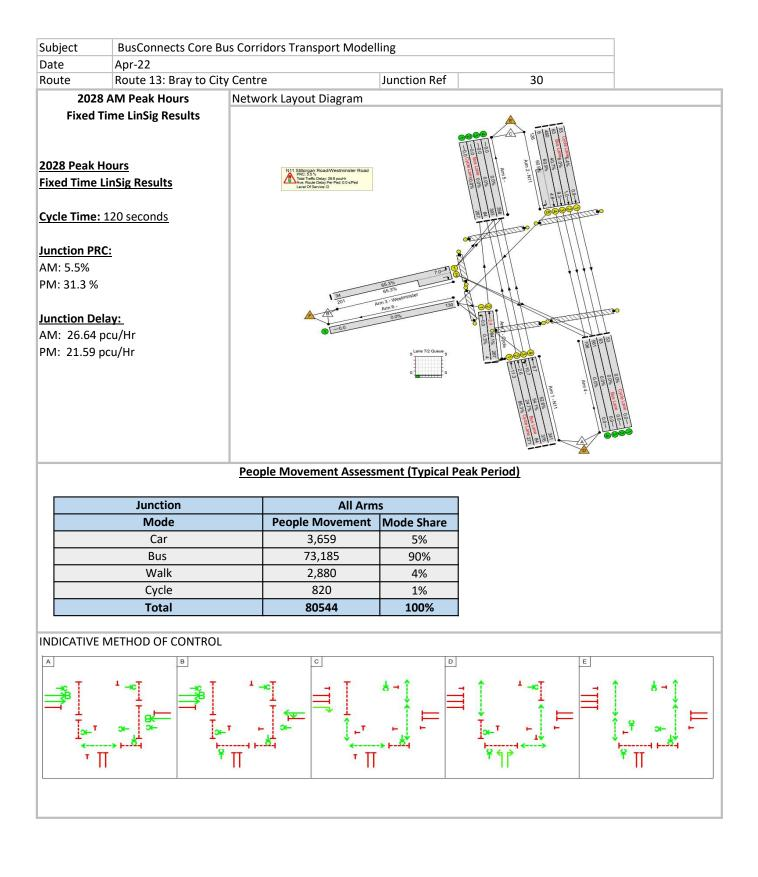
Subject	BusConnects Core Bus Corridors Tran	nsport Modelling		
Date	Apr-22			-
Route	Route 13: Bray to City Centre	Junction Ref	29	
Junction	N11 Stillorgan Road / Kill	Lane Junction		
		Summary: The N11 Stillorgan Road / Kill Lane jun Connects scheme which will provide of cyclists and pedestrians. The three-arm traffic signal junction w and bus infrastructure.	connectivity from Bray to Dub	lin City Centre for buses,
N.A.		Pedestrian Infrastructure Pedestrian crossing provision improve Lane reducing the number of crossing A dedicated wrap around pedestrian intergreen of 12 seconds. Some cross operation across multiple stages. Thi progress through the junction and red	s and wait time for pedestrian stage is provided with 6 secor sings can also function as "wa s increases the opportunities	ns. nds of green time and an lk with traffic" allowing
		Cycle Infrastructure The current arrangement has a uni-di through a combination of dedicated o creates some significant conflict poin left turn slip lanes require motorists t	cycle tracks and on-street advite the street advites between cycles and motoris	sory cycle lanes. This
>		The CBC 13 proposal has improved cy protected layout providing access/eg proceed without conflict.	ress for all routes and dedicat	
		Bus Priority Infrastructure The current arrangement has bus lan approaches but the southbound appr of the carriageway. This requires gen 90m from the stop line and cross ove The CBC proposal allows for Junction with bus lanes extended to the stop I maximise bus priority.	oach has a left turn slip lane p eral motorists to navigate into r the cycle lane at the slip ent Type 1 to be phyically accome	provided on the nearside o the bus approximately ry in order to turn left. odated in both directions,



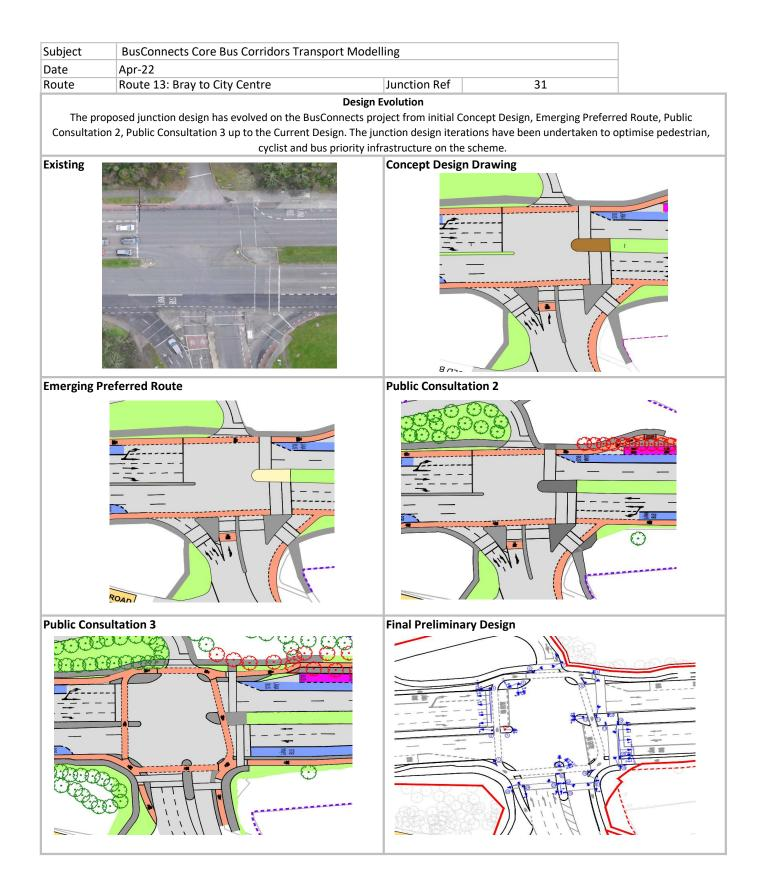


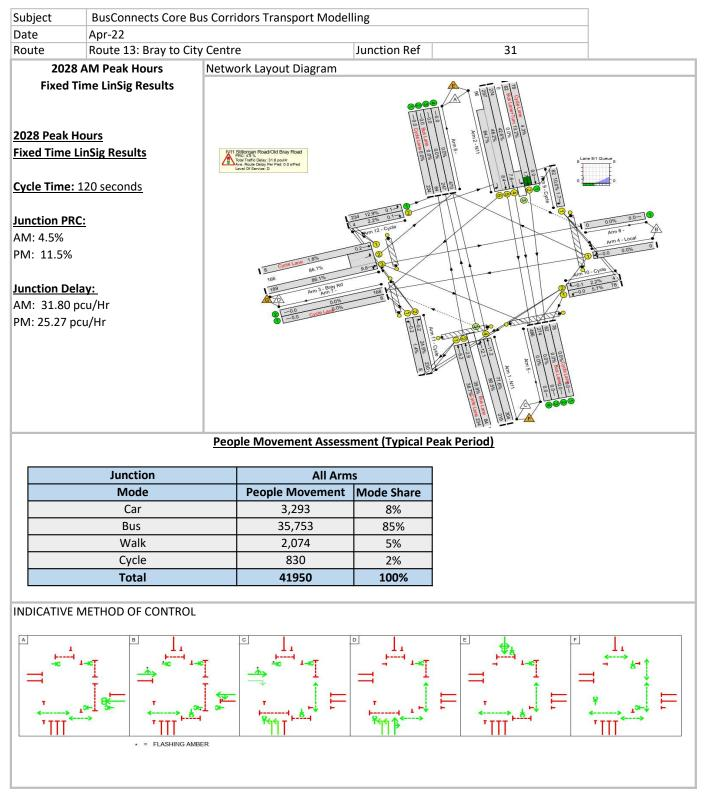
Subject	BusConnects Core Bus Corridors Tra	ansport Modelling		
Date	Apr-22			
Route	Route 13: Bray to City Centre	Junction Ref	30	
Junction	N11 Stillorgan Road / W	estminster Road Junction		
		Summary: The N11 Stillorgan Road / Westminst Dublin Bus Connects scheme which we for buses, cyclists and pedestrians. The three-arm traffic signal junction bus infrastructure. Pedestrian Infrastructure Pedestrian crossing provision improves Stillorgan Road southern arm where improves pedestrian desire lines three opportunity for each crossing to run addition, if there is a right turn demawill be increased opportunity for pedestrian desire for provides good opportunity for pedestrian for period providestrian for period providestrian for period	will provide connectivity from will be modified to include fu there is no current provision. bugh the junction. erate as "walk with traffic" wi during a single cycle of the si and for cyclists coming from V edestrians to cross over the N trian progression.	Bray to Dublin City Centre Ill pedestrian, cycle and crossing over the N11 . This significantly th at least one gnal operation. In Vestminster Road there V11 Stillorgan Road. This
TING BUS STOP	EXISTING RIAGEWAY	The CBC 13 proposal has improved corrected layout is proposed providi and provides dedicated movements Bus Priority Infrastructure The current arrangement has bus lar Road southbound approach but the approximately 40m from the stop lin The CBC proposal allows for Junction with bus lanes extended to the stop maximise bus priority.	ycle connectivity throughout ng safe right turn access/egre for all cycle approaches to pr nes extending to the stop line northbound approach has a c e to allow for left turning trat Type 1 to be phyically accom	the junction. A fully ess for Westminster Road oceed without conflict. • on the N11 Stillorgan curtailed bus lane ffic. • nodated in both directions,





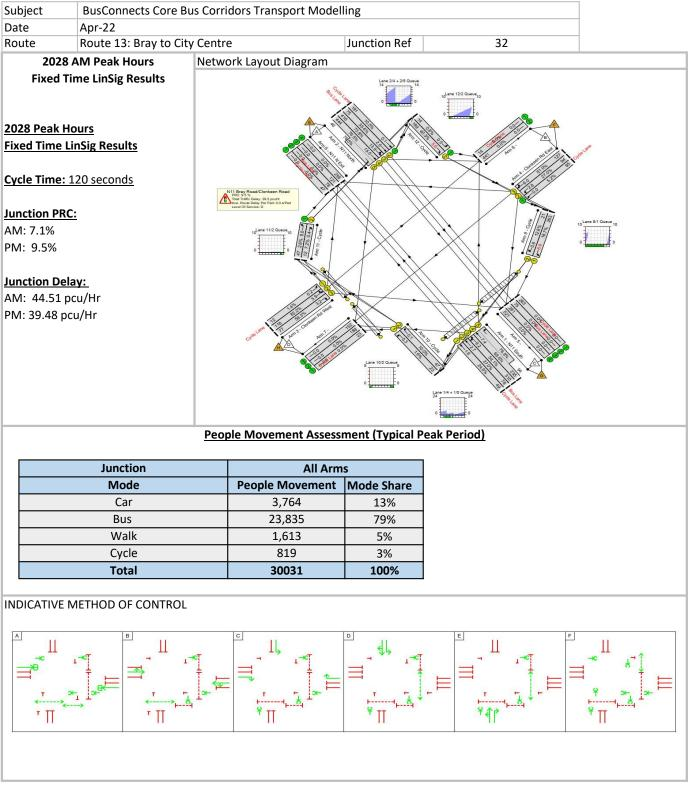
Subject	BusConnects Core Bus Corridors Tra	nsport modelling		
Date	Apr-22			
Route	Route 13: Bray to City Centre	Junction Ref 31		
unction	N11 Stillorgan Road / Bra	ay Road Junction Summary:		
		 The N11 Stillorgan Road / Bray Road junction is being upgraded as part of the NTA Dublin Bus Connects scheme which will provide connectivity from Bray to Dublin City Centre for buses, cyclists and pedestrians. The four-arm traffic signal junction will be modified to include improved pedestrian, cycle and bus infrastructure. Pedestrian Infrastructure Pedestrian crossing provision improved by the removal of the left turn slip crossings on Bray Road reducing the number of crossings over both Bray Road and the south side of the N11 Stillorgan Road. This will reduce delay and wait time for pedestrians. A controlled crossing is also proposed over the minor access road on the east side of the junction whereby currently uncontrolled crossings are required. A dedicated wrap around pedestrian stage is provided with 6 seconds of green time and an intergreen of 12 seconds. Some crossings can also function as "walk with traffic" allowing operation across multiple stages. This increases the opportunities for pedestrian to progress through the junction and reduces pedestrian delay. 		
		 Cycle Infrastructure The current arrangement has a uni-directional cycle lane infrastructure on all approaches except the minor side road on the east side of the junction. This cycle provision is through combination of dedicated cycle tracks and on-street advisory cycle lanes including ASLs on Bray Road. This creates some significant conflict points between cycles and motorists, particularly where left turn slip lanes require motorists to cross over the cycle lanes and right turn lanes require cyclists to crossover traffic lanes. The CBC 13 proposal has improved cycle connectivity throughout the junction with a fully protected layout that provides dedicated movements that can proceed without conflict. Left turn slip lanes have been removed from both side roads to reduce cyclist conflict. Bus Priority Infrastructure The current arrangement has bus lanes extending to the stop lines on the N11 Stillorgan Road approaches but allow left turning traffic to enter at approximately 65m from the stop line southbound and 45m northbound. The northbound approach also has a short left turn slip lanes provided on the nearside of the carriageway requiring general motorists to navigate across the bus and cycle lane in order to turn left. The CBC proposal allows for Junction Type 1 to be phyically accomodated in both direction with bus lanes extended to the stop line unhindered and dedicated traffic signal displays provided to maximise bus priority. Junction type 2 is provided in the southbound direction with bus lane is, however, significantly reduced on this approach to approximately 20m to ensure buses can proceed with minimal impact. 		





Subject	BusConnects Core Bus Corridors Tra	insport wodelling			
Date	Apr-22				
Route	Route 13: Bray to City Centre	Junction Ref	32	_	
unction	N11 Bray Road / Clonkee			1	
		 Summary: The N11 Bray Road / Clonkeen Road j Bus Connects scheme which will prov buses, cyclists and pedestrians. The four-arm traffic signal junction w and bus infrastructure. Pedestrian Infrastructure Pedestrian crossing provision improve southern arm. The removal of the left turn slip cross number of crossings and wait time fo The pedestrian overbridge on the N1: crossing location over Clonkeen Road pedestrians around the junction. Pedestrians crossings are able to oper opportunity for each crossing to run of provides good opportunity for pedest 	ide connectivity from Bray to Il be modified to include imp ed by providing a crossing ove ing on the southwestern side r pedestrians. L Bray Road northern arm and have been retained to provid rate as "walk with traffic" with luring a single cycle of the sig	Dublin City Centre for roved pedestrian, cycle er the N11 Bray Road arm also reduces the d associated tie in de a complete route for h at least one	
	EXISTING FOOTBRIDGE	Cycle Infrastructure The current arrangement has a uni-di This cycle provision is through a comb advisory cycle lanes including ASLs on points between cycles and motorists, motorists to cross over the cycle lane The CBC 13 proposal has improved cy protected layout that provides dedicat Left turn slip lanes have been remove Bus Priority Infrastructure The current arrangement has bus land approaches but allow left turning traf Both approaches also have short left carriageway requiring general motori to turn left. The CBC proposal allows for Junction with bus lanes extended to the stop lip provided to maximise bus priority.	Sination of dedicated cycle tra Clonkeen Road. This creates particularly where left turn s s. cle connectivity throughout t ted movements that can pro d from both side roads to rec es extending to the stop lines fic to enter at approximately turn slip lanes provided on th sts to navigate across the bus Type 1 to be phyically accome	acks and on-street some significant conflict lip lanes require he junction with a fully ceed without conflict. duce cyclist conflict. on the N11 Bray Road 70m from the stop lines. e nearside of the and cycle lane in order odated in both directions,	

Subject	BusConnects Core Bus Corridors Transport Mo	delling	
Date	Apr-22		
Route	Route 13: Bray to City Centre	Junction Ref	32
	oposed junction design has evolved on the BusConnects on 2, Public Consultation 3 up to the Current Design. The		have been undertaken to optimise pedestrian,
Existing		Concept Design Dra	
Emerging F	Preferred Route	Public Consultation	2
O PS	ASS TRIAN BRIDGE		
Public Con	sultation 3	Final Preliminary D	esign



Subject	BusConnects Core Bus Corridors Trar	nsport Modelling		
Date	Apr-22	0		
Route	Route 13: Bray to City Centre	Junction Ref	33	
Junction	N11 Bray Road / Johnstov			1
		Summary: The N11 Bray Road / Johnstown Ro Bus Connects scheme which will pr buses, cyclists and pedestrians. The four-arm traffic signal junction and bus infrastructure. Pedestrian Infrastructure Pedestrian crossing provision impro- southern arm, giving at grade cross Left turn slip crossings have been re- phased staggered crossings to keep crossings per arm has been reduced The pedestrian overbridge on the N Pedestrians crossings are able to op opportunity for each crossing to rui provides good opportunity for pede	ovide connectivity from Bray will be modified to include i by providing a crossing ing opportunities all around emoved from both side arms o crossing lengths low. The r d from three to two reducing 111 Bray Road southern arm perate as "walk with traffic" n during a single cycle of the	y to Dublin City Centre for mproved pedestrian, cycle over the N11 Bray Road the junction. s, and replaced with split maximum number of g wait time for pedestrians. has been retained. with at least one
		Cycle Infrastructure The current arrangement has a uni- This cycle provision is through a cor advisory cycle lanes including an AS some significant conflict points bet slip lanes require motorists to cross The CBC 13 proposal has improved protected layout that provides ded Left turn slip lanes have been remo Bus Priority Infrastructure The current arrangement has bus la approaches but allow left turning tu southbound and 80m northbound provided on the nearside of the car the bus and cycle lane in order to tu The CBC proposal allows for Junctice with bus lanes extended to the stop provided to maximise bus priority.	mbination of dedicated cycle SL on Johnstown Road north ween cycles and motorists, p s over the cycle lanes. cycle connectivity througho icated movements that can ved from both side roads to anes extending to the stop li raffic to enter at approximat Both approaches also have riageway requiring general i urn left.	e tracks and on-street eastern arm. This creates particularly where left turn ut the junction with a fully proceed without conflict. reduce cyclist conflict. nes on the N11 Bray Road sely 60m from the stop lines short left turn slip lanes motorists to navigate across

Subject	BusConnects Core Bus Corridors Transport Modelling			
Date	Apr-22	Apr-22		
Route	Route 13: Bray to City CentreJunction Ref33			

Design Evolution

The proposed junction design has evolved on the BusConnects project from initial Concept Design, Emerging Preferred Route, Public Consultation 2, Public Consultation 3 up to the Current Design. The junction design iterations have been undertaken to optimise pedestrian, cvclist and bus priority infrastructure on the scheme.



Concept Design Drawing

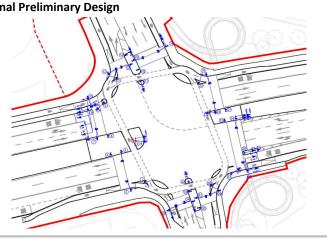


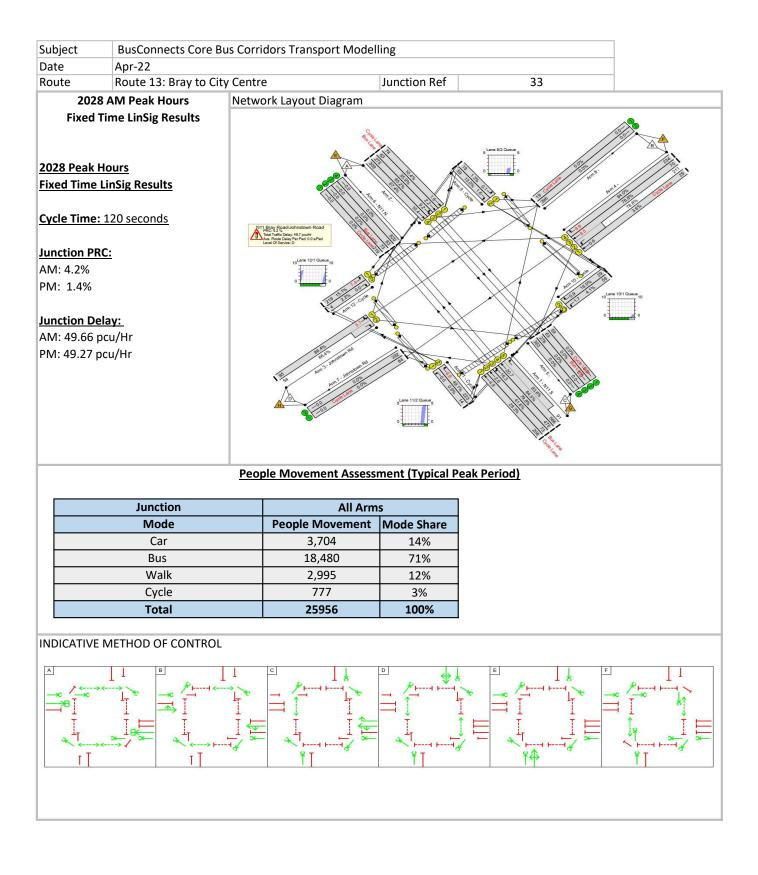


Public Consultation 3

Final Preliminary Design





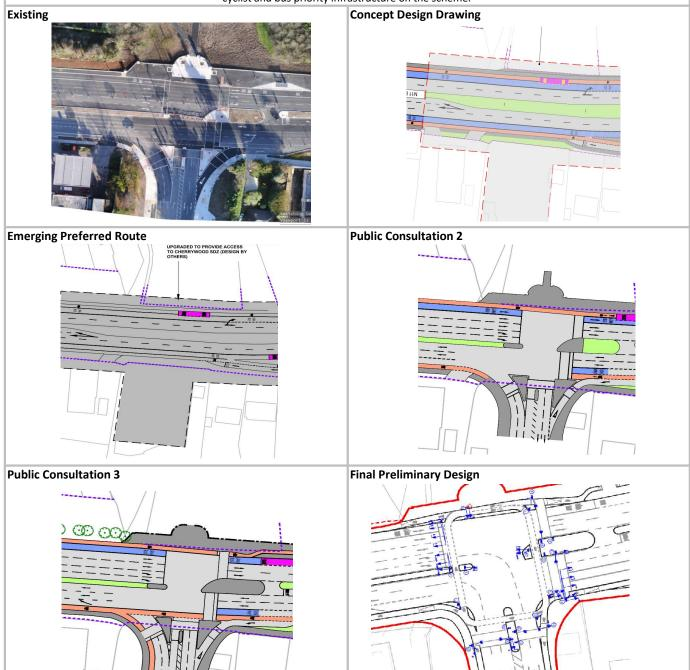


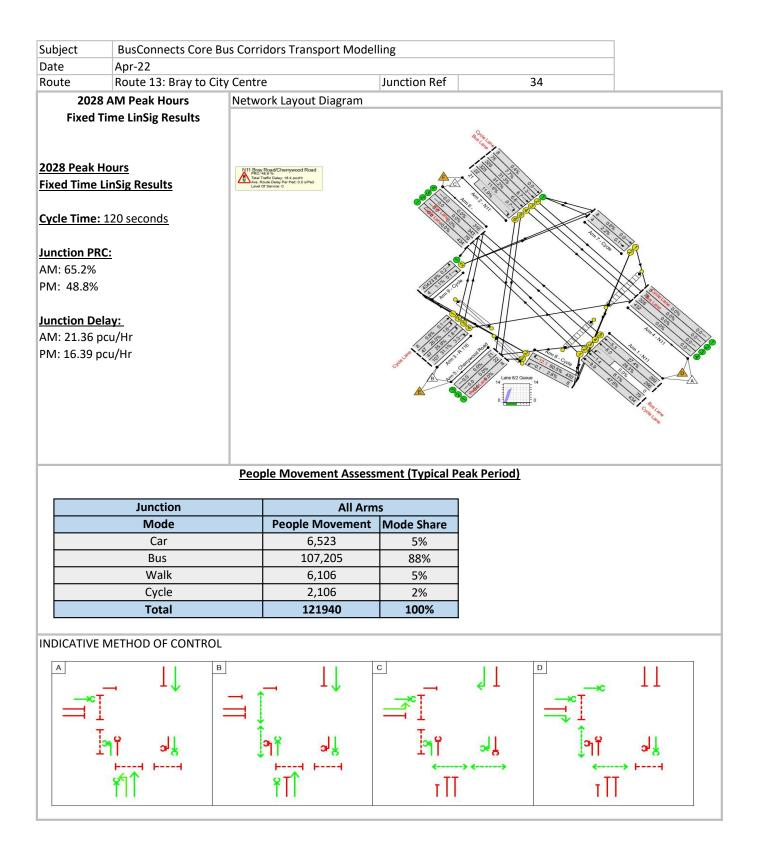
Subject	BusConnects Core Bus Corridors Tran	sport Modelling		
Date	Apr-22			
Route	Route 13: Bray to City Centre	Junction Ref	34	
Junction	N11 Bray Road / Cherrywo	od Junction		
		 be upgraded as part of the NTA I connectivity for buses, cyclists ar Centre. The three-arm traffic signal junct and bus infrastructure. Pedestrian Infrastructure Pedestrian crossing provision imporchard Square reducing the num Dedicated cycle provision has als cycles to be re-allocated solely to opportunity for each crossing to addition, the split phased crossing providing the opportunity to crossing 	d junction was originally designed b Dublin Bus Connects scheme to pro- ind pedestrians on the route from B ion will be modified to include imp proved by the removal of the left to nber of crossings and wait time for o allowed previous shared space b o pedestrians, including at controlle operate as "walk with traffic" with run during a single cycle of the sigr gs on each arm are able to appear iss the entire arm in one movement d pedestrian progression through	vide improved ray to Dublin City proved pedestrian, cycle urn slip crossings on r pedestrians. etween pedetsrians and ed crossing points. hat least one hal operation. In in the same stage t without the need to
		 approach or on Orchard Square. lane that transitions from a dedic junction. This creates a significat turn slip lane into Orchard Squar controlled crossing points are shated protected layout that provides de Cycles can navigate through the junction Left turn slip lanes have been rerent Bus Priority Infrastructure The current arrangement has a di the northbound N11 approach the traffic to crossover at approxima motorists to navigate across the slip lane. The CBC proposal retains similar 	dedicated cycle provision on the N The N11 northbound approach ha cated cycle track to an on-street cy nt conflict point between cycles ar e whereby motorists have to cross ared between pedestrians and cycl ed cycle connectivity throughout th edicated movements that can proor junction without the need to share moved Orchard Square to reduce c edicated bus lane on the N11 sout he bus lane extends to the stop line. tely 40m from the stop line. This la bus and cycle lane in order to turn provision for buses on both approa- bund approach by providing a dedic side of the carriageway.	is a uni-directional cycle cle lane through the id motorists at the left over the cycle lane. All lists. The junction with a fully seed without conflict. Is space with pedestrians. Cyclist conflict. The bound approach. On the but allows left turning ayout requires general left in a short dedicated aches, but with the cycle

Subject	BusConnects Core Bus Corridors Transport Modelling		
Date	Apr-22		
Route	Route 13: Bray to City Centre	Junction Ref	34

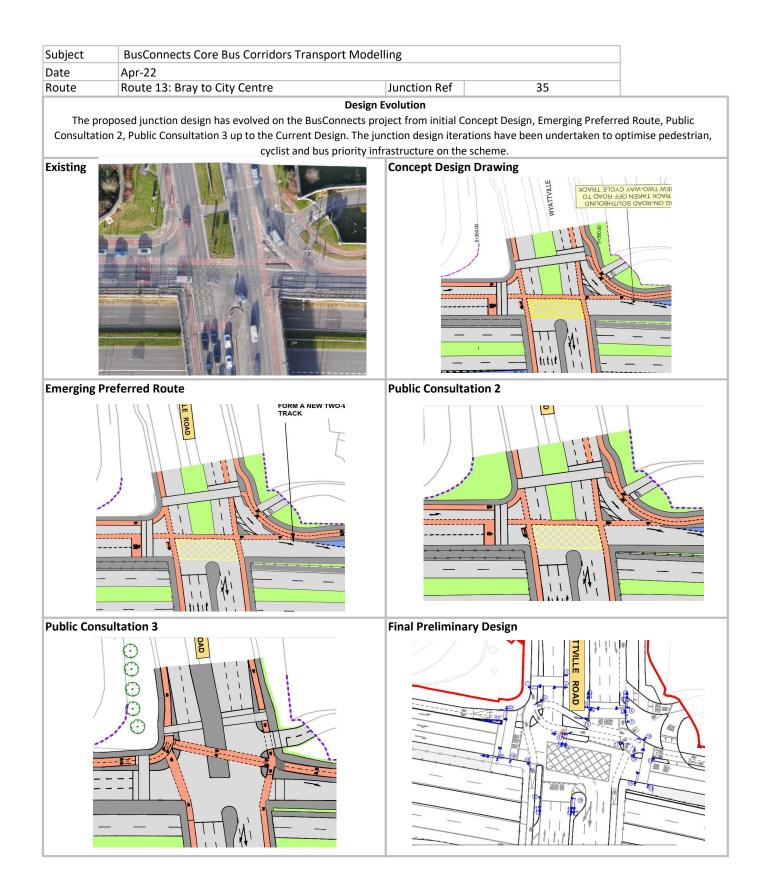
Design Evolution

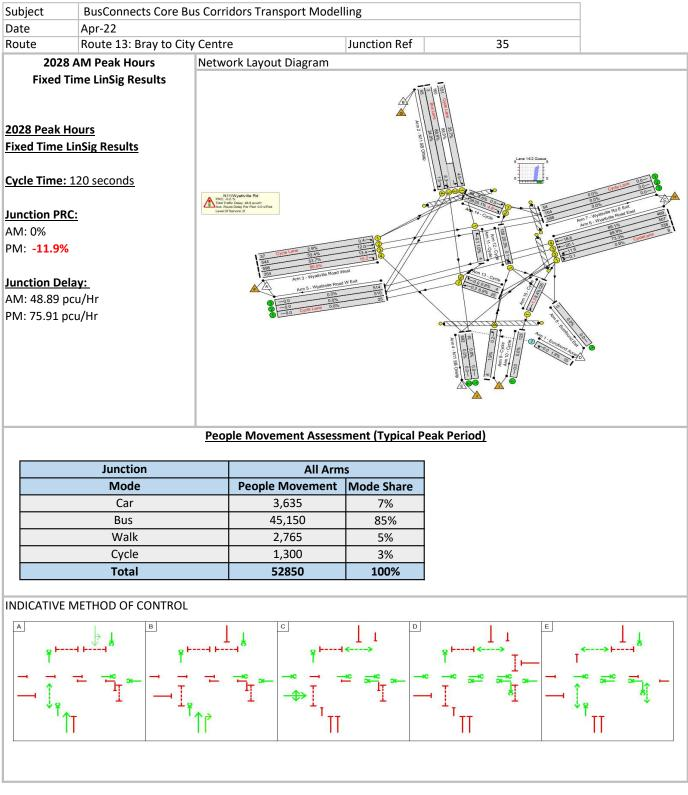
The proposed junction design has evolved on the BusConnects project from initial Concept Design, Emerging Preferred Route, Public Consultation 2, Public Consultation 3 up to the Current Design. The junction design iterations have been undertaken to optimise pedestrian, cyclist and bus priority infrastructure on the scheme.





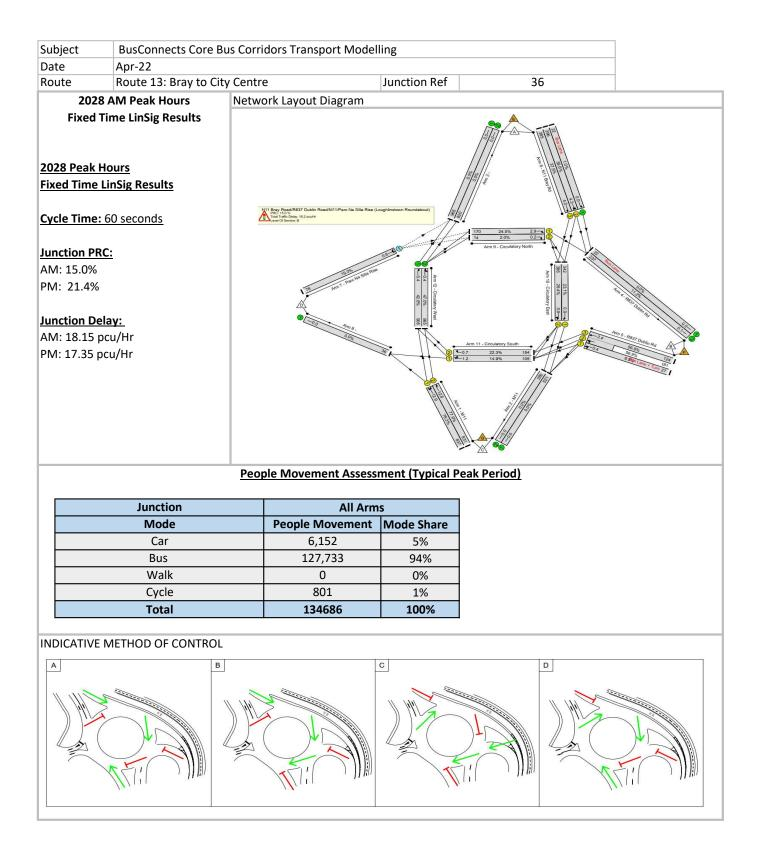
Subject	BusConnects Core Bus Corridors Trans	port Modelling
Date	Apr-22	
Route	Route 13: Bray to City Centre	Junction Ref 35
Junction	N11 Bray Road Southbound	I Slip / Wyattville Road Junction
		Summary: The N11 Bray Road southbound slip/ Wyattville Road junction is being upgraded as part of the NTA Dublin Bus Connects scheme which will provide connectivity from Bray to Dublin City Centre for buses, cyclists and pedestrians. The four-arm traffic signal junction will be modified to include improved pedestrian, cycle and bus infrastructure, noting the southern slip road is a one way exit merge slip back onto the N11. Pedestrian Infrastructure The current layout has shared space with controlled crossings utilised by both pedestrians and cycles. The application of dedicated cycle provision has allowed the previous shared space between pedestrians and cycles to be re-allocated solely to pedestrians, including at controlled crossing points. Pedestrians crossings are able to operate as "walk with traffic" with at least one opportunity for each crossings to operate across multiple stages. This provides good opportunity for pedestrian progression.
CYCLE IRACK	A 100 EXISTING BUS A STOP	Cycle Infrastructure The current arrangement has a uni-directional cycle lane infrastructure on all approaches. This cycle provision is through a combination of dedicated cycle tracks and on-street advisory cycle lanes including ASL provision. This creates some significant conflict points between cycles and motorists, particularly where left turn slip lanes require motorists to cross over the cycle lanes and right turn lanes require cyclists to crossover traffic lanes. The CBC 13 proposal has improved cycle connectivity throughout the junction with a fully protected layout that provides dedicated movements to all routes that can proceed without conflict with traffic or pedestrians. This also includes for two way segregated cycle provision along the slip roads. Left turn slip lane crossovers for cycles have been removed from the junction to reduce cyclist conflict. Bus Priority Infrastructure The current arrangement has the bus lane on the slip road curtailed on the approach to the junction at approximately 85m from the stop line. This is to allow both left and right turn provision for motorists from this lane (noting that a dedicated left turn slip lane also commences approximately 35m from the stop line). Motorists also have to navigate across the cycle lane to enter the left turn slip. The CBC proposal retains similar provision for buses, but with the cycle conflict removed through the provision of a dedicated segregated cycle track offset from the carriageway edge. Extentions to green times shall be utilised for the Slip Road approach to ensure buses can clear the stop line in one movement.



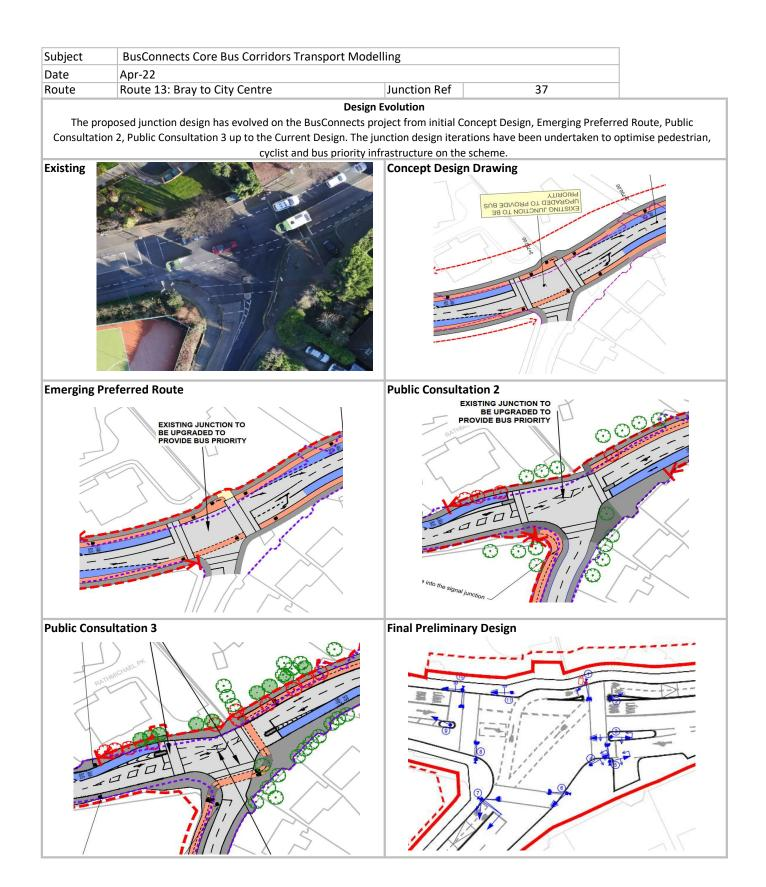


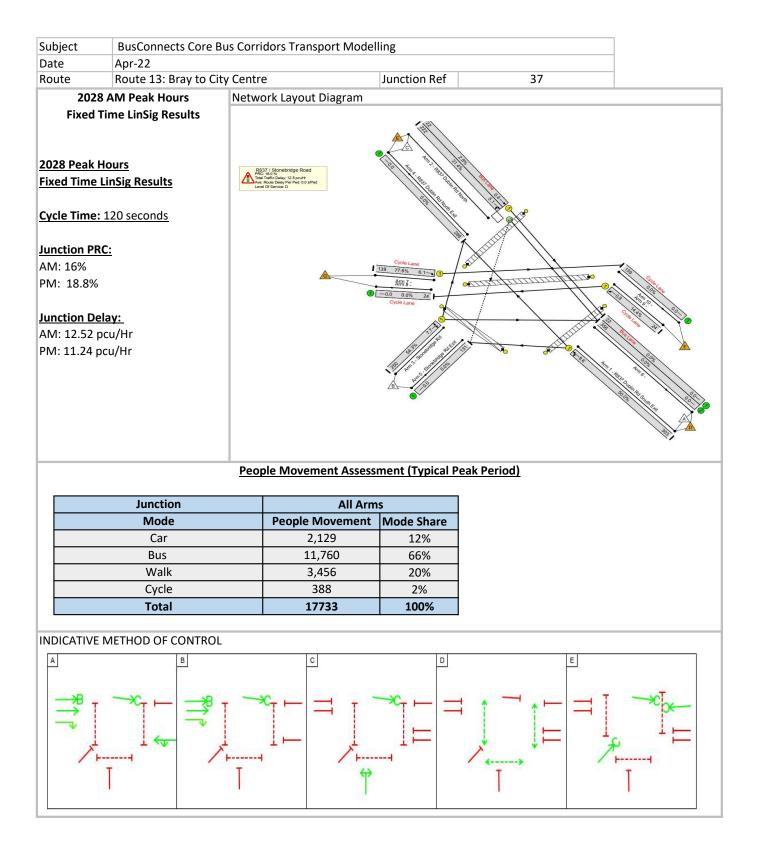
Subject	BusConnects Core Bus Corridors Trans	port Modelling		
Date	Apr-22			
Route	Route 13: Bray to City Centre	Junction Ref	36	
Junction	Loughlinstown Roundabout	t		
		Summary: The M11/N11 Loughlinstown round Connects scheme which will provide cyclists and pedestrians. The roundabout is to be signalised a Pedestrian Infrastructure The existing pedestrian infrastructu eastern side that is separated from track, and an NMU overpass to the Hospital. An at grade crossing was co was found to negatively impact nor There are no specific pedestrian cro layout or proposed. Cycle Infrastructure The current arrangement has a two roundabout between the carriagew	e connectivity from Bray to Dub and modified to include improv re is to be retained. This includ the carriageway by a verge and north of the roundabout for ac considered but discounted thro thbound bus progression and s pssing facilities located at the ro	olin City Centre for buses, ed bus infrastructure. les a footway on the l dedicated two-way cycle cess to St Columcille's ugh traffic modelling as it afety. oundabout in the existing the east side of
		movements. The existing cycle crossing over Dub roundabout is also to be retained as movements along Dublin Road with roundabout. Bus Priority Infrastructure No specific bus infrastructure is pro- arrangement, there is, however, a c The CBC proposal is to retain the Du- layout, but with the introduction of times can be utilised to ensure buse A dedicated bus lane/bypass is prop- direct route on the approach and th maximum possible bus priority prov-	s part of the CBC proposals to li the dedicated off-street cycle vided through the roundabout urtailed bus lane on the Dublin ublin Road northbound bus lane signal control at the roundabou es can clear the stop line in one posed for the N11 southbound in rough the roundabout to Dubli	nk northbound cycle track to the east of the under the existing Road approach. e similar to the existing ut, extentions to green movement. movement providing a



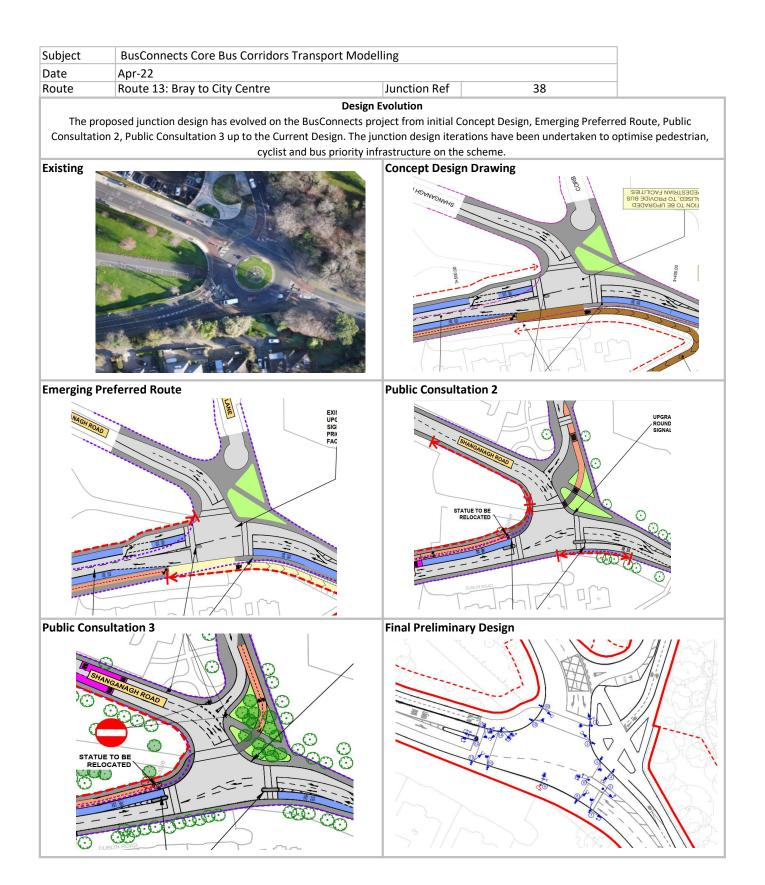


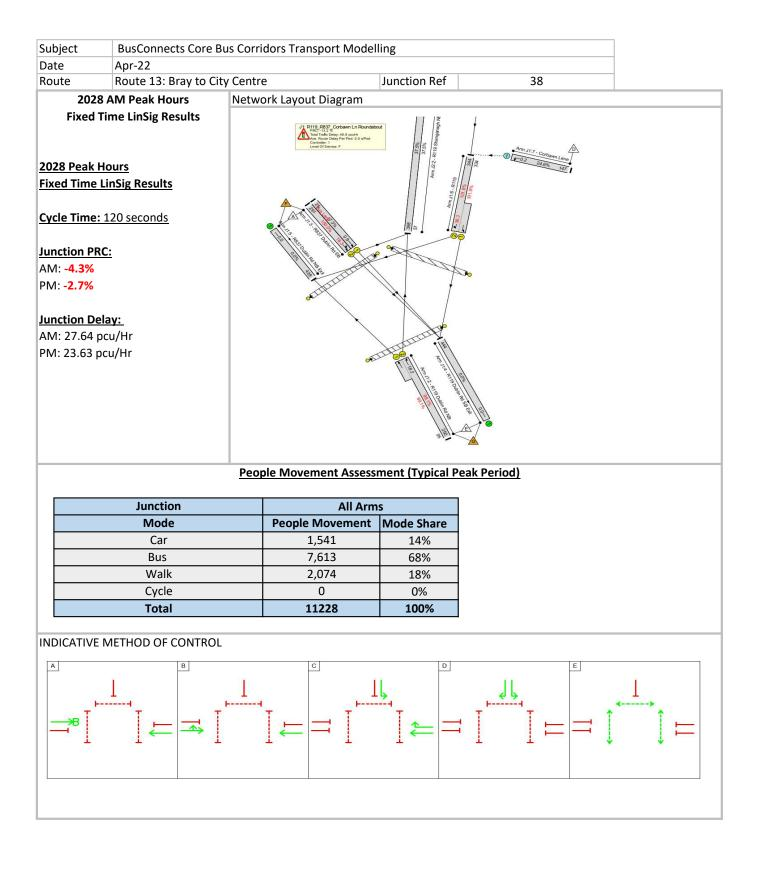
Subject	BusConnects Core Bus Corridors Trans	port Modelling		7
Date	Apr-22			
Route	Route 13: Bray to City Centre	Junction Ref	37	1
Junction	Dublin Road / Stonebridge	Road Junction		
		Summary: The Dublin Road / Stonebridge R Bus Connects scheme which will buses, cyclists and pedestrians. The three-arm traffic signal junct and bus infrastructure. Pedestrian Infrastructure Pedestrian crossings are propose arrangement. The crossings are also provided. A dedicated wrap around pedest intergreen of 16 seconds. Cycle Infrastructure The current arrangement has a u Dublin Road approaches with an The CBC 13 proposal has provide Corbawn Lane junction through two-way cycle track is linked through	toad junction is being upgraded as provide connectivity from Bray to tion will be modified to include imp ed over all three arms of the juncti for pedestrian use only with dedic trian stage is provided with 6 secon uni-directional advisory cycle lane i ASL on the southbound approach ed a two-way segregated cycle faci to Stonebridge Road and onwards ough this junction via a dedicated route where cyclists can proceed of	Dublin City Centre for proved pedestrian, cycle on as per the current cated facilities for cycles nds of green time and an infrastructure on the lity that extends from the in both directions. This cycle stage in the signal
		lane extending to the stop line.	iority provided in the southbound irection will be provided via bus de proach to the junction.	





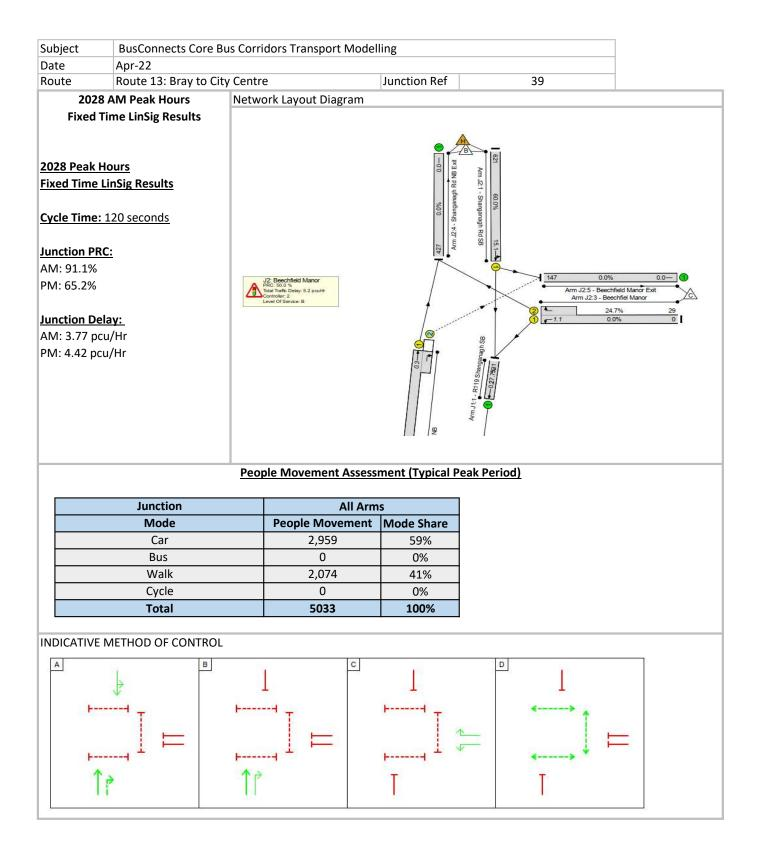
Subject	BusConnects Core Bus Corridors Tran	sport Modelling		
Date	Apr-22			_
Route	Route 13: Bray to City Centre	Junction Ref	38	
lunction	Dublin Road / Shanganagh	Road / Corbawn Lane Juncti	on	
		Summary: he Dublin Road / Stonebridge Roa Bus Connects scheme which will p buses, cyclists and pedestrians. The roundabout has been convert progression and safe crossing for accommodated in the southbound approach lane with general traffic cycleway at Corbawn Lane is linke facilities improved. Pedestrian Infrastructure Improved pedestrian crossing pro junction arms and desire lines. Cycle Infrastructure Segregated two way cycletrack de way cycle track through Toucan cr Dublin Road to provide guidance of match desire lines more closely.	eed to a signal controledl junction pedestrain and cyclists. Junction d direction only. with northbound d due to width constraints through d to Dublin Road with controlled vision developed with signal cont	Dublin City Centre for to improve bus Type 1 can be physically d traffic sharing the n the village. An offline pedestrian crossing crolled crossing across all
		Bus Priority Infrastructure The CBC proposal has full bus prior lane extending to the stop line. The junction staging allowing a downs village. This will grant buses prior Northbound bus lane not accomm performance, with bus priority pro- approach (a very short section of overall junction performance, resu- lane). A virtual bus lane through S This will be achieved by granting the signal junction allowing them to g Reduced speed limit to 30kph pro-	he bus lane is split from general t tream virtual bus lane to be creat ity by getting them ahead of gene hodated in the final design to imp bovided via bus detection demand bus lane was considered in this d ulting in buses being blocked from Shankill village will provide an ext buses priority at the upstream Du et ahead of general traffic.	raffic movements in the ted through Shankill eral traffic. rove overall junction s and extensions on the irection but reduced n accessing the short bus ra level of bus priority.



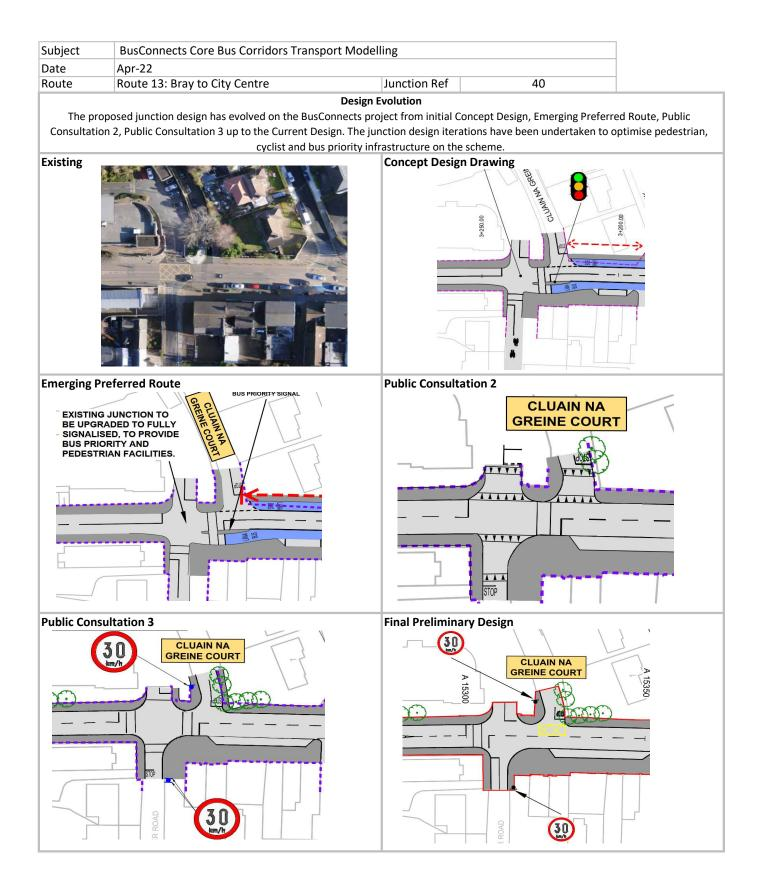


Subject	BusConnects Core Bus Corridors Tran	sport Modelling		
Date	Apr-22			
Route	Route 13: Bray to City Centre	Junction Ref	39	
unction	Shanganagh Road / Beech	field Manor Junction		
		Summary: The junction is not on the CBC ro Dublin Road/ Corbawn Lane junc The proposal is to implement a g Lane junction and the roundabo entry only one way street into SH The CBC 13 proposal is to modify into Beechfield Manor, reducing Corbawn Lane junction. A short overall junction efficiency. The three-arm traffic signal junct Pedestrian Infrastructure Pedestrian crossing provided on over all arms of the junction and A dedicated wrap around pedest intergreen of 18 seconds. Cycle Infrastructure There is no dedicated cycle infra cycle infrastructure is currently p encouraged to move along Clonk the dedicated two-way cycle trace Bus Priority Infrastructure in exiti No specific infrastructure in exiti	ction and therefore has potentia gyratory system incorporating the ut at Dorney Court so that Corbi- hanganagh Road. If the junction to include a dedica the risk of queuing back to the left tuen flare lane is also propo- tion will also include improved p the northern side of Shanganag I improving desire lines for pede trian stage is provided with 6 sec structure in the existing arrange proposed as part of the CBC work keen Road to link with Dublin Ro- ck provision on this route.	It to impact bus progression his junction, the Corbawn awn Lane can become an ated right turn flare lane upstream CBC Dublin Road/ used to further improve bedestrian infrastructure. The Road providing crossings strians. conds of green time and an ement and no dedicated ks. Cycles will be bad by implementation of

Subject	BusConnects Core Bus Corridors Transport	Modelling		
Date	Apr-22			
Route	Route 13: Bray to City Centre	Junction Ref	39	
	oposed junction design has evolved on the BusConr on 2, Public Consultation 3 up to the Current Design		have been undertaken to o	
Existing		Concept Design Dra		
<u> </u>	Preferred Route	Public Consultation	•	
Public Con	sultation 3	Final Preliminary De	esign	



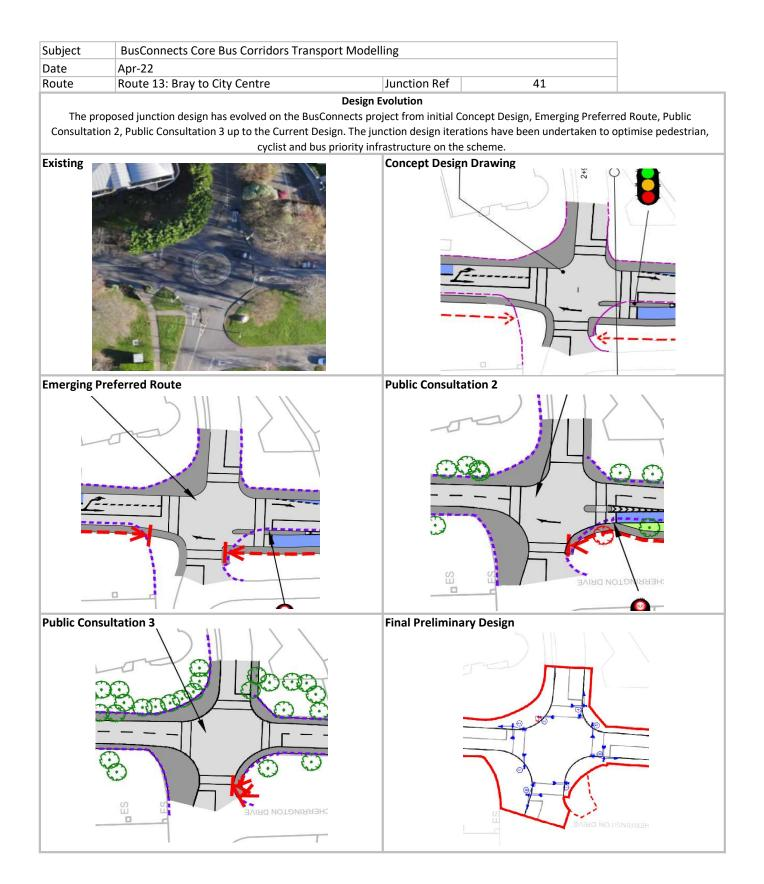
Subject	BusConnects Core Bus Corridors Trans	sport Modelling		
Date	Apr-22			
Route	Route 13: Bray to City Centre	Junction Ref	40	
Junction	Dublin Road / Lower Road	Junction		
		as part of the NTA Dublin Bus C and help manage bus progress The four-arm priority junction i movements with no strictly det considered full signalisation to following public / stakeholder o option to develop a fully signal for all users. The preferable so create a safer route for pedest Pedestrian Infrastructure The CBC 13 proposal will include to providea safe route for pedest Cycle Infrastructure No significant change from exist Bus Priority Infrastructure The new mid-block crossing is to	is a site that features significant p fined desire line at present. There allow controlled crossing facilities consultation and significant traffic ised junction was not considered lution was to take forward a mid- rians across the busier Dublin Roa le for a new pedestrian crossing to estrians and improved access to se	rove facilities for pedestrian edestrian crossing efore, the CBC 13 proposal s across all arms. However, modelling analysis, the the most desirable solution block crossing facility to ad carriageway. to the north of Lower Road ervices.
A 15300	CLUAIN NA GREINE COURT 1555 10 10 10 10 10 10 10 10 10 10 10 10 10			

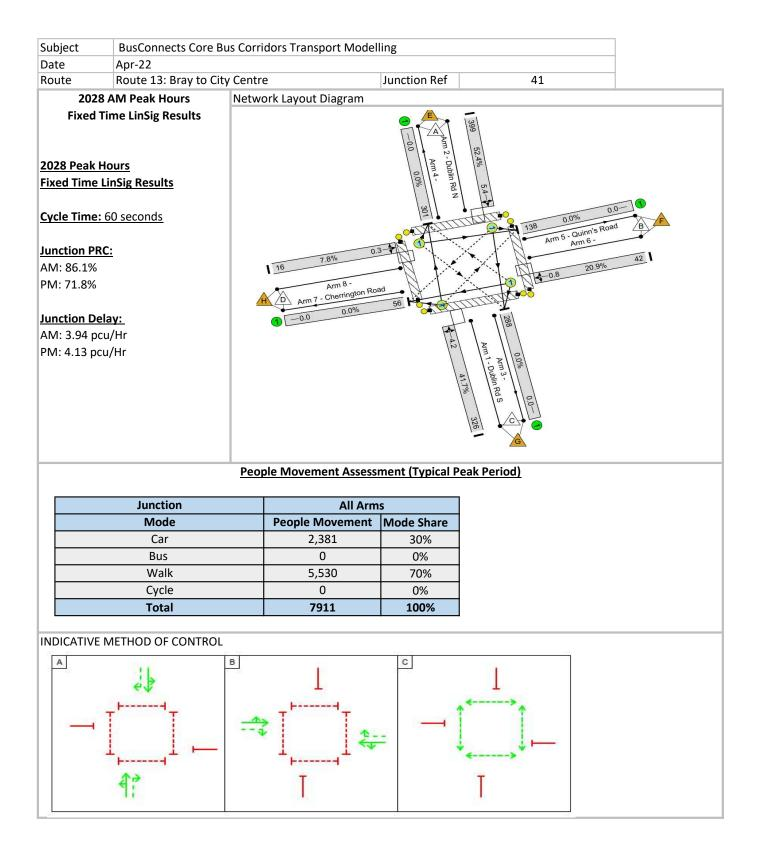


Subject	BusConnects Core Bu	ıs Corri	idors Transport Mod	delling		
Date	Apr-22					
Route	Route 13: Bray to City	Centr	e	Junction Ref	40	
2028 A	M Peak Hours	Netwo	ork Layout Diagram			
Fixed Time LinSig Results				Standard Mid-bl	ock Crossing Operation	
2028 Peak Ho						
Fixed Time Li	nSig Results					
Cycle Time: N	<u>A</u>					
Junction PRC:						
AM: NA						
PM: NA						
Junction Dela	v:					
AM: NA	<u>+-</u>					
PM: NA						
		Peop	ple Movement Asse	essment (Typical P	eak Period)	
					1	
	Junction		All A			
	Mode Car		People Movemer	at IN/India Chara		
	(ar			nt Mode Share		
	Bus		N/			
	Bus Walk					
	Bus Walk Cycle			Ά		
	Bus Walk					
	Bus Walk Cycle Total			Ά		
	Bus Walk Cycle		0	'А 0%	ation	
INDICATIVE M	Bus Walk Cycle Total		0	Ά	ation	
INDICATIVE M	Bus Walk Cycle Total		0	'А 0%	ation	
INDICATIVE M	Bus Walk Cycle Total		0	'А 0%	ation	
INDICATIVE M	Bus Walk Cycle Total		0	'А 0%	ation	
INDICATIVE M	Bus Walk Cycle Total		0	'А 0%	ation	
INDICATIVE M	Bus Walk Cycle Total		0	'А 0%	ation	
INDICATIVE M	Bus Walk Cycle Total		0	'А 0%	ation	
INDICATIVE M	Bus Walk Cycle Total		0	'А 0%	ation	

Subject	BusConnects Core Bus Corridors Tran	sport Modelling		1
Date	Apr-22			1
Route	Route 13: Bray to City Centre	Junction Ref	41	
Junction	Dublin Road / Quinns Road	d / Cherrington Road Junction		
		 Summary: The Dublin Road / Quinns Road / Cl NTA Dublin Bus Connects scheme v Centre for buses, cyclists and pedes The four-arm roundabout is being r improved pedestrian and bus infras General traffic flows were found to suggesting northbound and southb movements with minimal impact. Pedestrian Infrastructure There are no controlled crossing far The CBC 13 proposal allows for ped the junction significantly improving A dedicated wrap around pedestriat intergreen of 18 seconds. Cycle Infrastructure No new dedicated provision for cyco route is being promoted. However traffic signals may improve overall progressing through the junctiion. 	which will provide connectivity fr strians. modified to a four-arm traffic sig structure. be relatively low in the traffic m yound bus movements can share cilities under the current rounda destrian crossing to be implement g pedestrian safety and desire lin an stage is provided with 6 secon cles is proposed for the junction r, the removal of the roundabout	om Bray to Dublin City anal junction to include hodelling analysis with general traffic about arrangement. hted across all arms of les. hds of green time and an as an alternative quiet t and application of
E E	4 RRINGTON DRIVE	Bus Priority Infrastructure Bus priority in both directions will to on the immediate approaches to the lanes through Shankill village. The the south have bus pre-signal facility general traffic.	ne junction. Additional priority is junctions at Corbawn Lane to th	achieved via virtual bus e north and Olcovar to

FINAL DESIGN





Subject	BusConnects Core Bus Corridors Transport Modelling			
Date	Apr-22			
Route	Route 13: Bray to City Centre	Junction Ref	42	
Junction	Dublin Road / M11 Junction			

Summary:

Roundabout has been converted to signal controlled junction to improve bus progression and provide safe crossing facilities for pedestrians and cyclists. Signal control will also facilitate linkage to a potential future access to new residential developemnt to the south of the junction. Junction Type 1 can be physically accommodated in southbound and northbound directions. Cycle lanes have been improved and have been taken through the junction. Pedestrian crossings have been improved.

Pedestrian Infrastructure

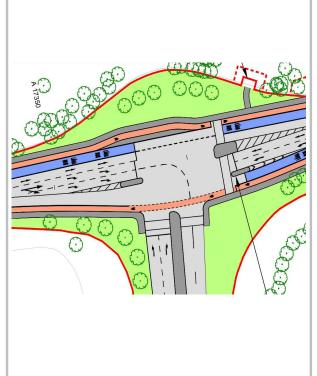
Signal controlled pedestrian crossings added along desire lines on side road and southern arm. Southbound pedestrian crossing runs alongside cycletrack and mainline refuge island added to allow straight through crossings and improve pedestrian desire lines. Split phasing for pedestrian movements retained to minimise the impact on traffic.

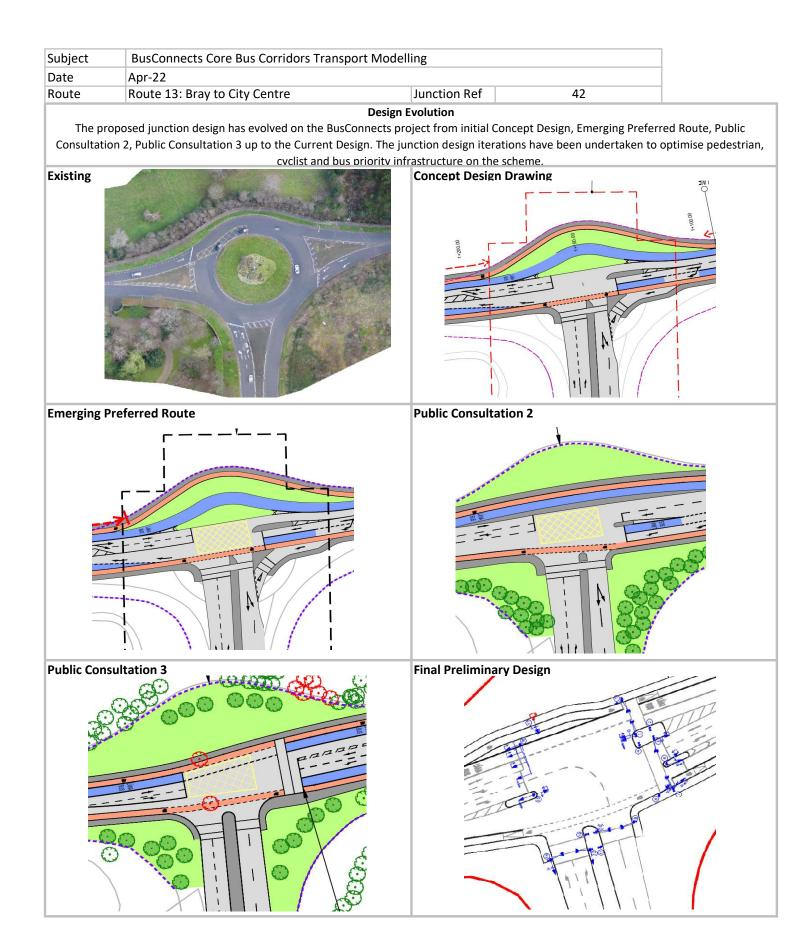
Cycle Infrastructure

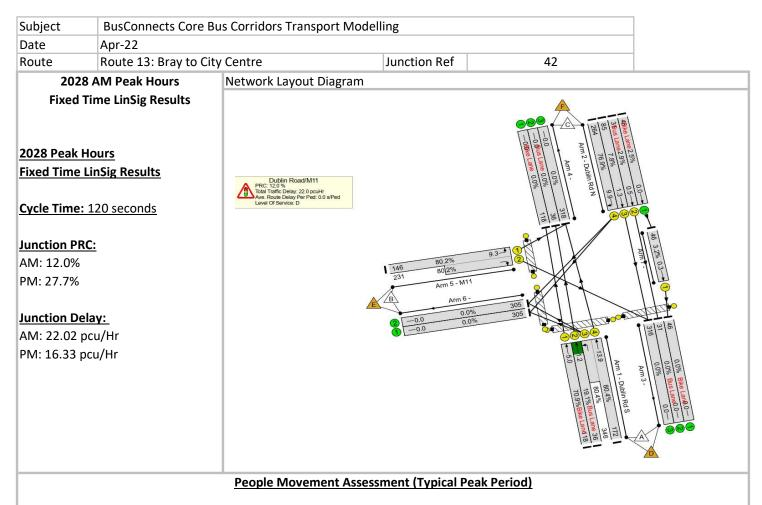
Cycle protection has been improved with protected approaches. Southbound cycle tracks run independantly of the traffic cycles and are only stopped at the conflicting pedestrian movement. Northbound cycles move with buses. No right or left turn cycle movements provided for M11 side road.

Bus Priority Infrastructure

Full bus priority provided. Northbound and Southbound buses and cycle movements run together.

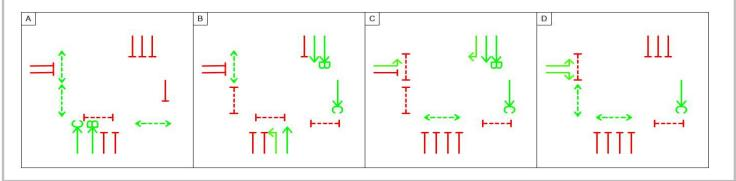




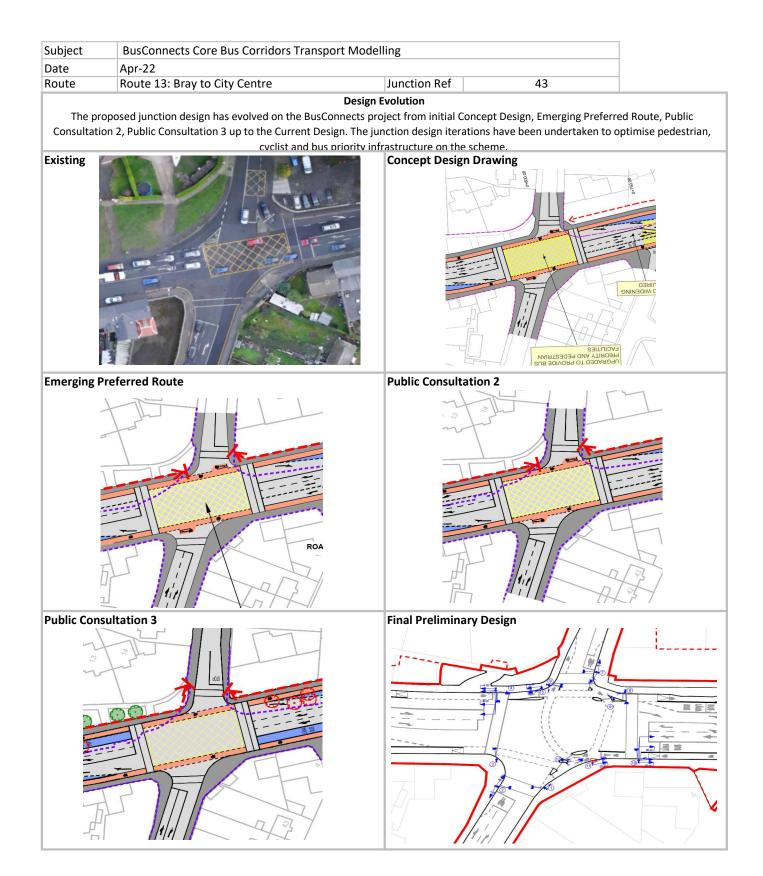


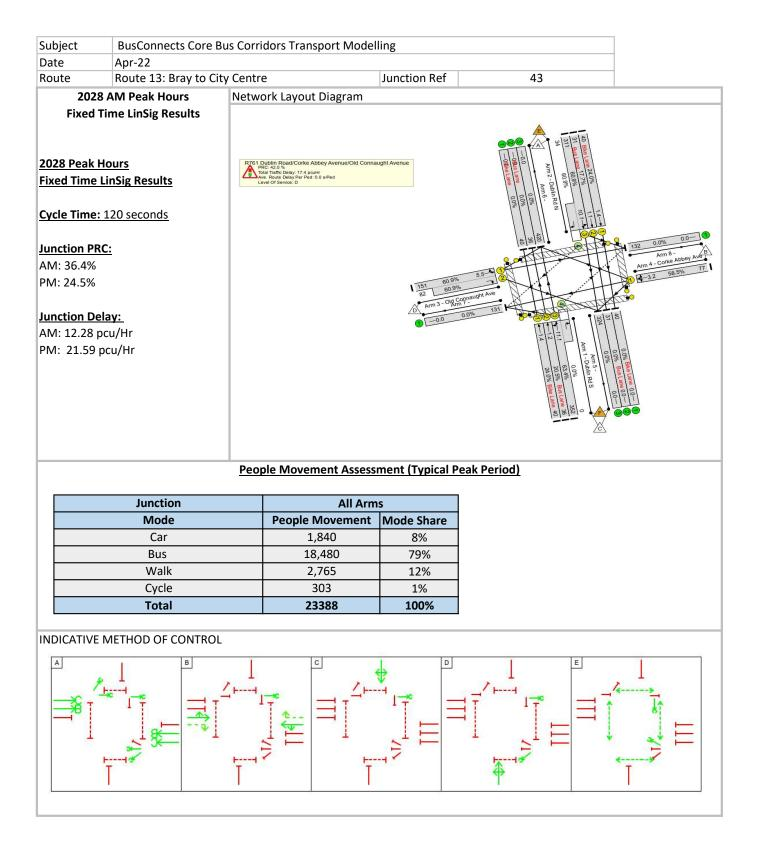
Junction	All Arms		
Mode	People Movement	Mode Share	
Car	3,052	4%	
Bus	67,568	91%	
Walk	2,650	4%	
Cycle	410	1%	
Total	73680	100%	

INDICATIVE METHOD OF CONTROL

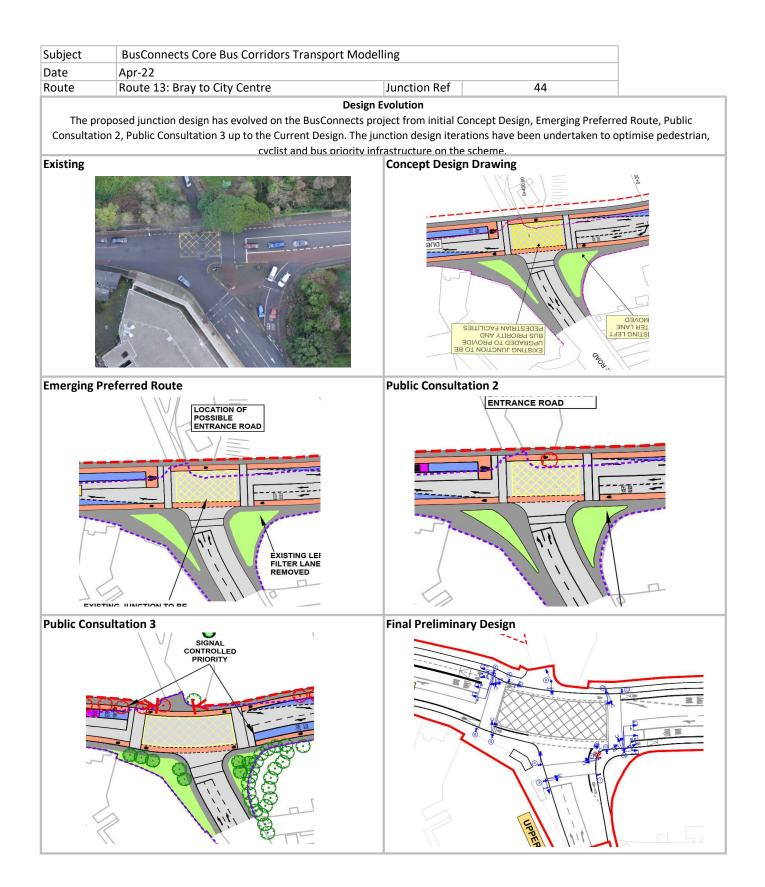


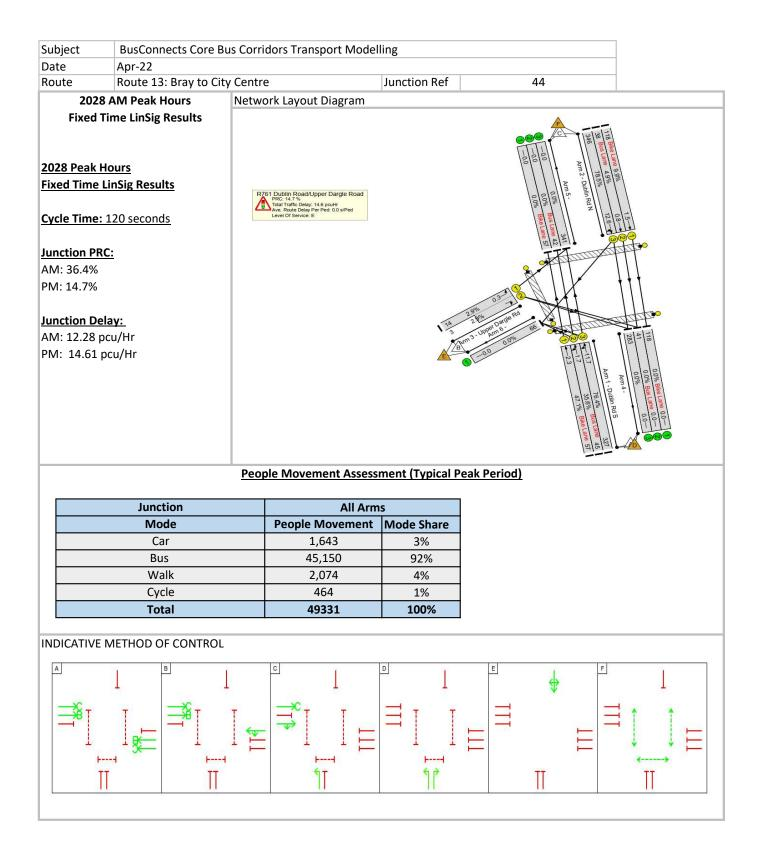
Subject	BusConnects Core Bus Corridors Tra	nsport Modelling		
Date	Apr-22			
Route	Route 13: Bray to City Centre	Junction Ref	43	
Junction	Dublin Road / Corke Abb	ey Avenue Junction		
		Summary: Junction Type 1 can be physically at onto Corke Abbey Avenue to impro- protected movement onto side road Pedestrian Infrastructure Pedestrian crossings improved with reduce the number of crossings and Corke Abbey Avenue side road. Cro bounds of 19m set out in the BusCo pedestrian crossing phase is demar Cycle Infrastructure Cycle lanes have been improved wi arrangement provided to improve of signal controlled crossing of road ca and Advance Stop Lines for cyclists Bus Priority Infrastructure Full bus priority provided. Northboo together.	ve pedestrian crossings. Cycl ds. In the removal of slip road ont d wait times. Pedestrian cros ssing lengths are long over th onnects Design Guide. A dedi aded as required. The protected approaches aro Corke Abbey Avenue tie-in by arriagway and cycle track pro provided on side roads to im	e lanes improved with to Corke Abbey Avenue to sing implimented across ne mainline but within the cated wrap around und junction. Updated (removing slip road. Single wided. cycle lane lead ins prove junction tie in.





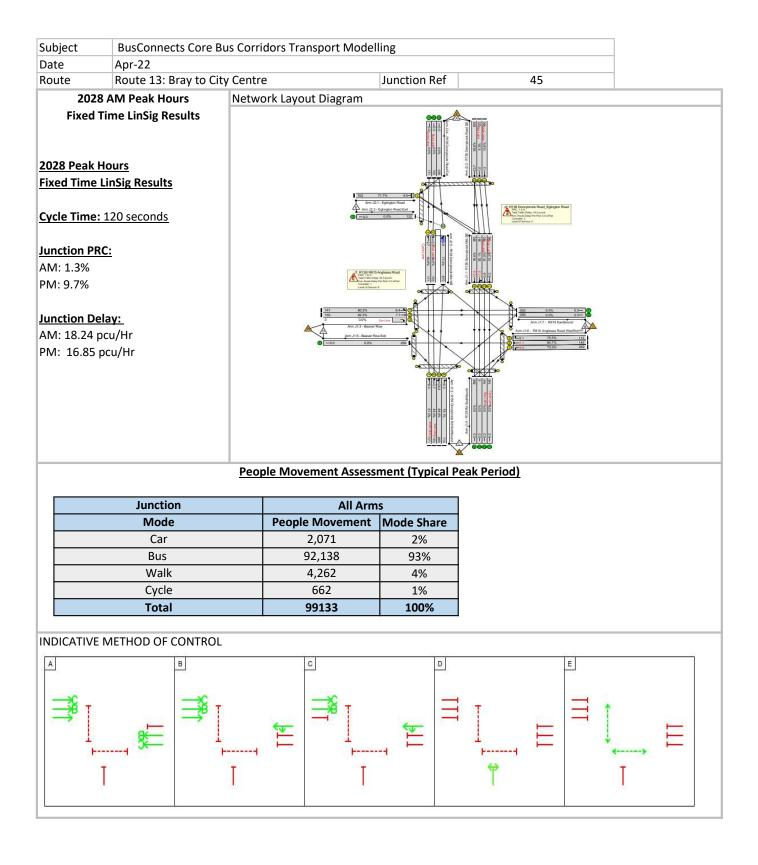
Subject	BusConnects Core Bus Corridors Tra	nsport Modelling		
Date	Apr-22			
Route	Route 13: Bray to City Centre	Junction Ref	44	
Junction	Dublin Road / Upper Dar	gle Road Junction		
		onto Upper Dargle Road to imp provision has been retained. Cy Dargle Road northbound. Pedestrian Infrastructure Pedestrian crossings improved reduce the number of crossings northern arm of Dublin Road. C bounds of 19m set out in the Bu pedestrian crossing phase is de Cycle Infrastructure Cycle lanes provided through ju Dargle Road. Offline cycle route with toucan crossing tie-in. Bus Priority Infrastructure	ly accommodated in both directic rove pedestrian crossings. Wrap a rcle lanes improved with protected with the removal of slip road onto and wait times. Toucan crossing rossing lengths are long over the usConnects Design Guide. A dedic manded as required.	round pedestrian crossing d movement onto Upper o Upper Dargle Road to implimented across mainline but within the ated wrap around thbound turn onto Upper northeast of the junction
OSED TOUCAM ROSSING WITH DROP KERE		PR		





Subject	BusConnects Core Bus Corridors Tra	ansport Modelling		
Date	Apr-22			
Route	Route 13: Bray to City Centre	Junction Ref	45	
Junction	Donnybrook Road / Egli	ngton Road Junction		
		Junction Type 1 can be physically through pinch point. Seperation i signaling. Left turn slip removed a Donnybrook Road retained. Pede Eglington Road. Cycle lanes impro- approaches onto Eglington Road. Pedestrian Infrastructure Pedestrian crossing provision acr desire lines connecting the Dodd Cycle Infrastructure Cycle tracks brought through jun Toucan crossing and Dodder Gree- mainline and down Eglington Roa provided on approach to mainlin Bus Priority Infrastructure Full bus priority provided with bu and northbound general traffic ref	islands designed to provide cle and existing right turn ban ont estrian crossing developed linki oved and taken through the jur oss the mainline improved wit er Greenway and Eglington Ro ction with guidance lead ins or enway. Protected cycle tracks j ad to tie in to existing cycle lan e from Eglington Road.	ar definition for bus o Eglington Road from ing Dodder Greenway to nction with protected h Toucan crossing along ad. n southbound mainline to provided northbound on e. Advanced Stop Line
	SHEET OS			

Subject	BusConnects Core Bus Corridors Transpo	rt Modelling]
Date	Apr-22	_		1
Route	Route 13: Bray to City Centre	Junction Ref	45	-
	oposed junction design has evolved on the BusCo on 2, Public Consultation 3 up to the Current Desig cyclist and bus n		tions have been undertaken to	
Existing		Concept Design		
merging P	referred Route	Public Consulta	tion 2	
Public Cons		Final Prelimina	ry Design	
				BIS Contraction of the second



Date Apr-22 Route 13: Bray to City Centre Junction Ref 46 Junction N11 Bray Road / Wyattville Northbound Junction The N11 Gray Road / N12 Bray Road northbound slips junction is being upgraded as part of the N1A Dublin Buc Connects scheme which will provide connectivity from Bray to Dublin City, Centre for buses, cyclistic and pedetrinas. Image: Sign Junction and the diverge Sign mid-block crossing. Both nodes will be modified to include improved pedetrian, cycle and bus infrastructure. The junction is split into two nodes that are both operated under the same controller; the include improved pedetrian group and the sign mid-block crossing. Both nodes will be modified to include improved pedetrian crossing locations are broadly retained, however, the addition of declicated trocssing points for cycles has removed the interaction between pedetrians and cycles in the crussing points for cycles has removed the interaction between pedetrians and cycles in the curve science will be central sciench. Pedestrian crossing locations are broadly retained, however, the addition of declicated to cossing points for cycles has removed the interaction between pedetrians and cycles in the curve science will be central sciench neurophysical science will be the science will be the central sciench neurophysical science will be addition of declicated to cossing points are currently shared between pedetrians and cycles and the diverge Sign of cycle cossing. Evelone (Call 13 proposal has fully gergented cycle provision has the science the sign of out the application of paralled cycle crossing. Bue Priority Infrastructure The CGC 13 propsal has fully gergented cycle provision heads to bus	Subject	BusConnects Core Bus Corridors Tra			
Unction N11 Bray Road / Wyattville Northbound Junction Summary: The N11 Bray Road / N11 Bray Road northbound silps junction is being upgraded as part of the NTA Dublin Bus Connects scheme which will provide connectivity from Bray to Dublin City Centre for Duses, cyclists and pedestrians. The junction is split into two nodes that are both operated under the same controller; the merge slip junction is split into two nodes that are both operated under the same controller; the merge slip junction and the diverge slip mid-block crossing. Both nodes will be modified to include improved pedestrian, cycle and bus infrastructure. Pedestrian Infrastructure The pedestrian infrastructure The pedestrian crossing locations are broadly retained, however, the addition of dedicated crossing points for cycles has removed the interaction between pedestrians and cycles in the central section. Pedestrian crossings are expected to be given a green period once in every 60 seconds signal cycle. Cycle Infrastructure The current arrangement has a bi-directional segregated cycle lane infrastructure on the diverge slip road and through the central section between crossing points. The merge slip has a with flow uni-directional cycle track. The crossing points are urgently shared between pedestrians and cycles but are only provided with pedestrian signals. The CBC 13 proposal has fully segred cycle provision that provides decited movements both northbound bus lane on the N11 Bray Road with an Island bus stop on the immediate apprach to the signal stop line. This provision leads to buses bring to wait while the bus infront loads/unloads passengers, or navigate into a high spea ajacent trift clane. <t< th=""><th></th><th></th><th></th><th></th><th></th></t<>					
Summary: The N11 Bray Road / N11 Bray Road northbound slips junction is being upgraded as part of the NIA Dublin Bus Connects scheme which will provide connectivity from Bray to Dublin City Centre for buses, cyclists and pedestrians. The Junction is split into two nodes that are both operated under the same controller; the merge slip junction and the diverge slip mid-block crossing. Both nodes will be modified to include improved pedestrian, cycle and bus infrastructure. Pedestrian infrastructure The pedestrian crossing locations are broadly retained, however, the addition of dedicated crossing points for cycles has removed the interaction between pedestrians and cycles in the central section. Pedestrian infrastructure The Guertran arrangement has a bi-directional segregated cycle lane infrastructure on the diverge slip road and through the central section between crossing points. The merge slip has a with flow uni-directional cycle track. The crossing points are currently shared between pedestrians and cycles but are only provided with pedestrian signals. The EQE 13 proposal has fully segregated cycle powers and excles deticated movements both northbound and an ewb directional cycle track on the merge slip road. The conflict between pedestrians and cycles at crossing points have been designed out with the application of paralled cycle crossing. Bus Priority Infrastructure The CBC 13 proposal has fully segregated cycle provision that provision leads the bases having to wait while the bus infront loads/unloads passengers, or navigate into a high spee adjacent traffic lane. The CBC proposal removes the island provides a layby in its place, allowing buses to stop and pass at the same time. The				46	
The NII Bray Road / NII Bray Road northbound slips junction is being upgraded as part of the NTA Dublin Brus Connects scheme which will provide connectivity from Bray to Dublin City Centre for bues, cyclists and pedestrians. The junction is split into two nodes that are both operated under the same controller; the merge slip junctionand the diverge slip mid-block crossing. Both nodes will be modified to include improved pedestrian, cycle and bus infrastructure. Pedestrian infrastructure The pedestrian crossing locations are broadly retained, however, the addition of dedicated crossing points for cycles has removed the interaction between pedestrians and cycles in the central section. Pedestrian crossing some expected to be given a green period once in every 60 seconds signal cycle. Cycle infrastructure The current arrangement has a bi-directional segregated cycle lane infrastructure on the diverge slip road and through the central section between pedestrian signals. The CBC 13 proposal has fully segregated cycle provision that provides dedicated movements both northbound and southbound and anew bi-directional cycle track on the merge slip road. The conflict between pedestrians and cycles to the signal as out with the application of paralled cycle crossing. Bus Priority Infrastructure The CBC 13 proposal has fully segregated cycle provision that provides dedicated movements both northbound and southbound and anew bi-directional cycle track on the merge slip road. The conflict between pedestrians and cycles at crossing points have been designed out with the application of paralled cycle crossing. Bus Priority Infrastructure The CBC 13 proposal has fully segregated cycle provision that provides dedicated movements both northbound and southbound and an ew bi-directional cycle track on the merge slip road. The conflict between pedestrians and cycles at crossing points have been designed out with the application of paralled cycle crossing. He CBC Proposal removes the island provides a layby in its place, al	unction	N11 Bray Road / Wyattvi	lle Northbound Junction		
Include improved pedestrian, cycle and bus infrastructure. Pedestrian transing locations are broadly retained, however, the addition of dedicated crossing points for cycles has removed the interaction between pedestrians and cycles in the central section. Pedestrian scrossings are expected to be given a green period once in every 60 seconds signal cycle. Cycle Infrastructure The current arrangement has a bi-directional segregated cycle lane infrastructure on the diverge slip road and through the central section between crossing points. The merge slip has a with flow uni-directional cycle track. The crossing points are currently shared between pedestrians and cycles but are only provided with pedestrian signals. The CBC 13 proposal has fully segregated cycle provision that provides dedicated movements both northbound and a new bi-directional cycle track on the merge slip road. The conflict between pedestrians and cycles at crossing points have been designed out with the application of paralled cycle crossing. Bus Priority Infrastructure The cBC 13 proposal has fully segregated cycle provision that provisen dedicated movements both northbound and a new bi-directional cycle track on the merge slip road. The conflict between pedestrians and cycles at crossing points have been designed out with the application of paralled cycle crossing. Bus Priority Infrastructure The cBC 13 proposal has a northbound bus lane on the N11 Bray Road with an island bus stop on the immediate approach to the signal stop line. This provision leads to buses hadjacent traffic lane. Bus Priority Infrastructure The cBC proposal removes the island provides a layby in its place, allowing buses to stop a	ti	5050	The N11 Bray Road / N11 Bray Road r the NTA Dublin Bus Connects scheme City Centre for buses, cyclists and per The junction is split into two nodes th	which will provide connectivity fr destrians. hat are both operated under the sa	om Bray to Dublin me controller; the
The current arrangement has a bi-directional segregated cycle lane infrastructure on the diverge slip road and through the central section bewteen crossing points. The merge slip has a with flow uni-directional cycle track. The crossing points are currently shared between pedestrians and cycles but are only provided with pedestrian signals. The CBC 13 proposal has fully segregated cycle provision that provides dedicated movements both northbound and southbound and a new bi-directional cycle track on the merge slip road. The conflict between pedestrians and cycles at crossing points have been designed out with the application of paralled cycle crossings.			include improved pedestrian, cycle an Pedestrian Infrastructure The pedestrian crossing locations are crossing points for cycles has remove the central section. Pedestrians crossings are expected to	nd bus infrastructure. broadly retained, however, the ac d the interaction between pedestr	ldition of dedicated ians and cycles in
Bus Priority Infrastructure The current arrangement has a northbound bus lane on the N11 Bray Road with an island bus stop on the immediate approach to the signal stop line. This provision leads to buses having to wait while the bus infront loads/unloads passengers, or navigate into a high spee adjacent traffic lane. The CBC proposal removes the island provision and provides a layby in its place, allowing buses to stop and pass at the same time. The bus lanes extends to the stop line to maximise bus progression.			The current arrangement has a bi-dir diverge slip road and through the cer has a with flow uni-directional cycle t between pedestrians and cycles but a The CBC 13 proposal has fully segrega movements both northbound and so merge slip road. The conflict betwee	tral section bewteen crossing point rack. The crossing points are curre are only provided with pedestrian ated cycle provision that provides of uthbound and a new bi-directiona n pedestrians and cycles at crossin	nts. The merge slip ently shared signals. dedicated l cycle track on the
		SS SS CONTRACTOR	Bus Priority Infrastructure The current arrangement has a north bus stop on the immediate approach having to wait while the bus infront lo adjacent traffic lane. The CBC proposal removes the island buses to stop and pass at the same ti maximise bus progression.	bound bus lane on the N11 Bray R to the signal stop line. This provis pads/unloads passengers, or navig provision and provides a layby in i	ion leads to buses ate into a high spee its place, allowing

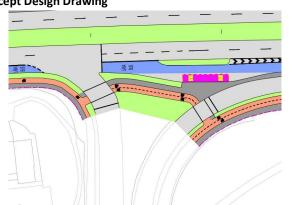
Subject	BusConnects Core Bus Corridors Transport Modelling			
Date	Apr-22			
Route	Route 13: Bray to City Centre	Junction Ref	46	

The proposed junction design has evolved on the BusConnects project from initial Concept Design, Emerging Preferred Route, Public Consultation 2, Public Consultation 3 up to the Current Design. The junction design iterations have been undertaken to optimise pedestrian, cvclist and bus priority infrastructure on the scheme.

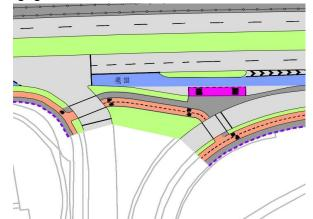


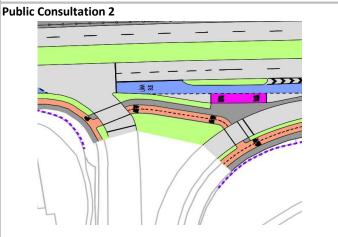
Concept Design Drawing

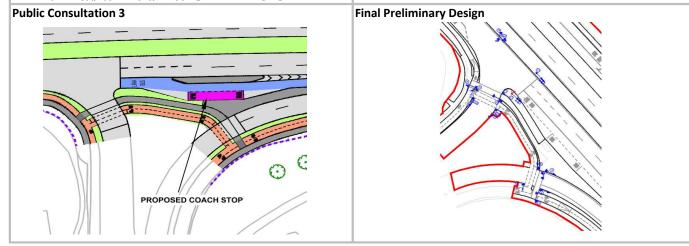


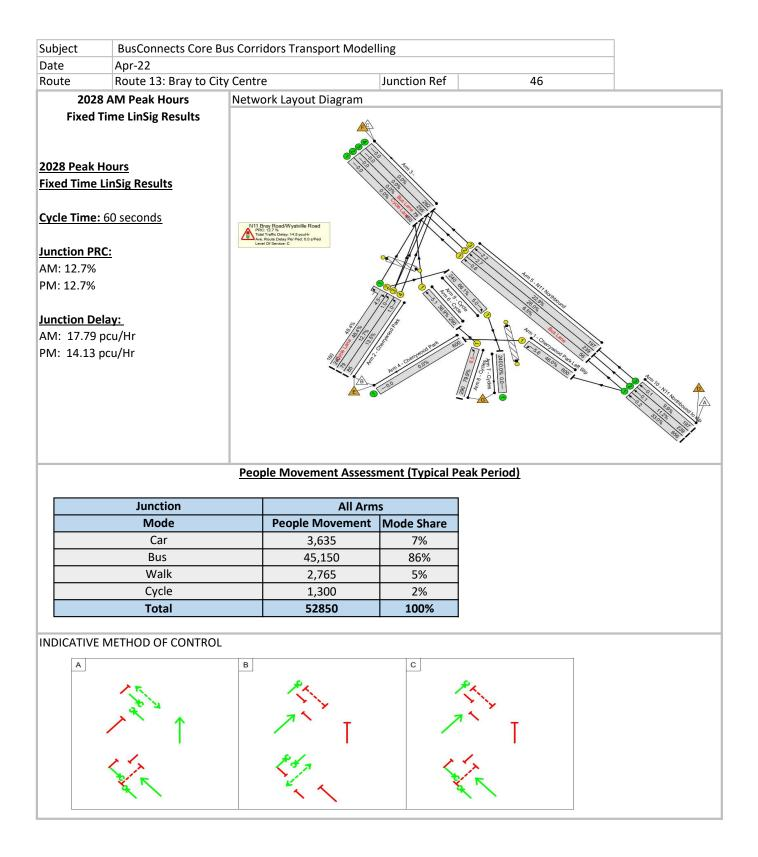


Emerging Preferred Route

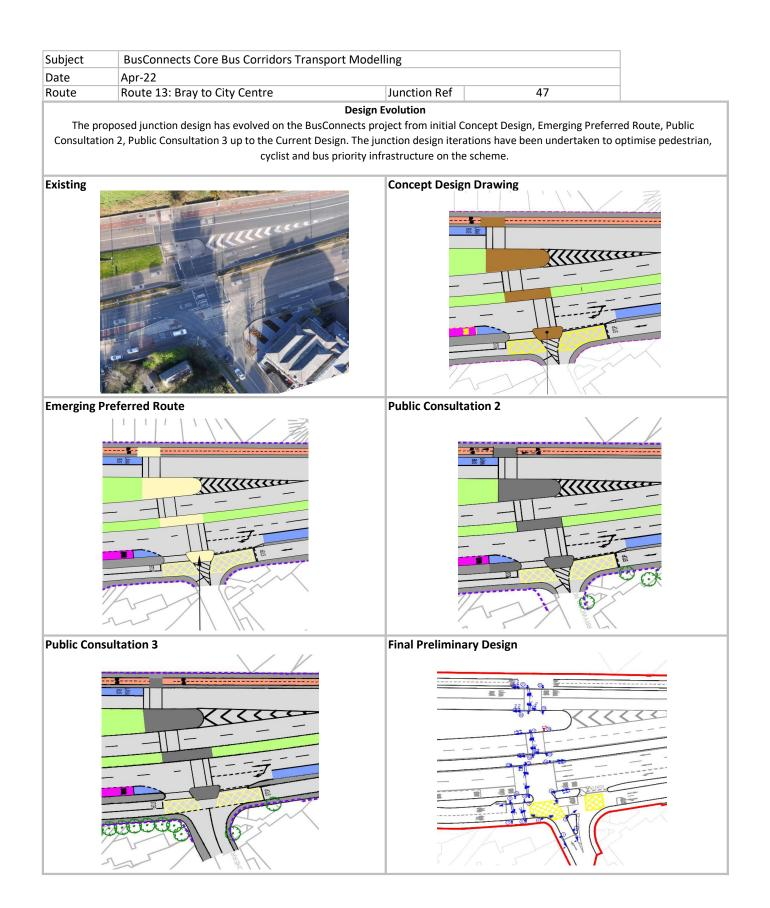


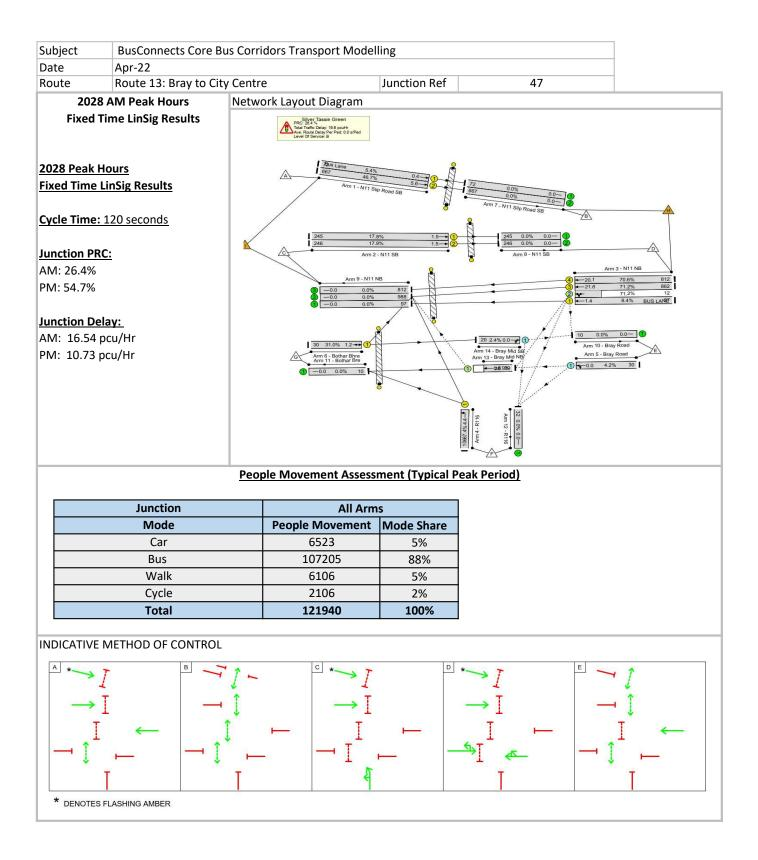






Date	BusConnects Core Bus Corridors Tra	
Route	Apr-22 Route 13: Bray to City Centre	Junction Ref 47
unction	N11 Bray Road / Cherryw	
		 Summary: The N11 Bray Road / Cherrywood Road (Silver Tassie) junction is being upgraded as part of the NTA Dublin Bus Connects scheme which will provide connectivity from Bray to Dublin City Centre for buses, cyclists and pedestrians. The junction is effectively made up of two mid-block crossings in the southbound direction and a complex T junction in the northbound direction that manages the interaction between the N11 northbound movement, Cherrywood Road and the two minor access roads that run parallel to the mainline and provide access to local services. The junction is being modified to include improved pedestrian, cycle and bus infrastructure. Pedestrian Infrastructure The current arrangement has controlled crossings for pedestrians and cycles connecting th footway and segregated cycle way on the the N11 southbound merge slip with the north side of the minor access Bray Road. No controlled crossing is offered over this minor access road.
		The CBC proposal is to retain the wide shared pedestrian and cycle crossing provision linking the footway and two-way segregated cycle track on the N11 southbound merge slip with the quiet minor access roads and associated footways on the western side of the carriageway, but provide a fully controlled route that avoids the exposed triangular island that separates the N11 northbound from the minor access roads. A dedicated pedestrian stage is provided with 6 seconds of green time and an intergreen of 10 seconds. Some crossings can also function as "walk with traffic" allowing operation across multiple stages. This increases the opportunities for pedestrian to progress through
		the junction and reduces pedestrian delay. Cycle Infrastructure The current arrangement has a two-way cycle track running along the east side of junction Shared use pedestrian and cycle crossings are used to connect the cycle track with the qui streets on the western side of the N11. The CBC proposal is to retain the two-way cycle track and wide shared pedestrian and cycle crossing provision linking cycle facilities to the east and west of the N11, but provide better cycle connectivity with the quiet minor access roads.
	Cocce H Grocos	Bus Priority Infrastructure For the N11 southbound merge slip, the CBC proposal is to retain the bus lane from the existing arrangement which extends to the stop line of the crossing point and continues on the exit of the crossing. For the N11 northbound approach, the CBC proposal is for a third lane to be added broadled broa
	ISTING BUS STOP TAINED	from Loughlinstown roundabout to this junction, specifically for buses. On the immediate approach to the junction a gap is provided for general traffic to merge across the bus lane to turn left and exit via the priority junction, before the bus lane commences again on the immediate approach to the signal stop line. This arrangement is expected to provide good progression for buses with minimal impact from general traffic. The proposed bus lane provision is a significant improvement over the existing layout.





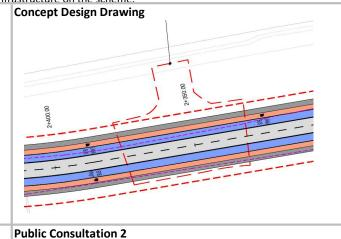
Subject	BusConnects Core Bus Corridors Tra	ansport Modelling		
Date	Apr-22			
Route	Route 13: Bray to City Centre	Junction Ref	48	
Junction	Dublin Road / Shangana	gh Park Junction		
		Summary: Junction Type 1 provided in the fijunction received at Stage A and Cycle lanes improved and taken and provided on both arms on e Pedestrian Infrastructure Pedestrian crossings modified to crossings designed on either side side road. Pedestrian phase in or Cycle Infrastructure Cycle lanes provided through jun Toucan arm. Bus Priority Infrastructure Full bus priority provided. North phase and northbound buses an traffic.	I modified for BusConnects desig through junction. Pedestrian cru ither side of new Shanganagh Po tie in with new Shanganagh Ro e of junction, with pedestrian cr ne cycle as demanded nction. Cycle guidance crossings	gn guide requirements. ossings improved to toucan ark side road entrance. ad entrance. Two toucan ossing provided across new tie-in provided on northern nd cycles move at the same
		0		

Subject	ject BusConnects Core Bus Corridors Transport Modelling		
Date	Apr-22		
Route	Route 13: Bray to City Centre	Junction Ref	48

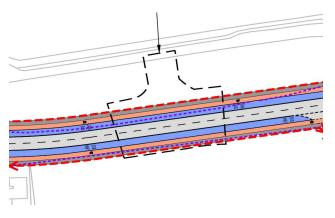
The proposed junction design has evolved on the BusConnects project from initial Concept Design, Emerging Preferred Route, Public Consultation 2, Public Consultation 3 up to the Current Design. The junction design iterations have been undertaken to optimise pedestrian, cvclist and bus priority infrastructure on the scheme.

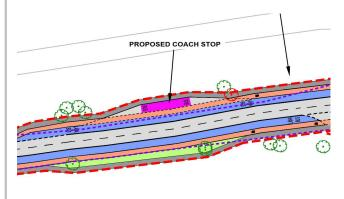




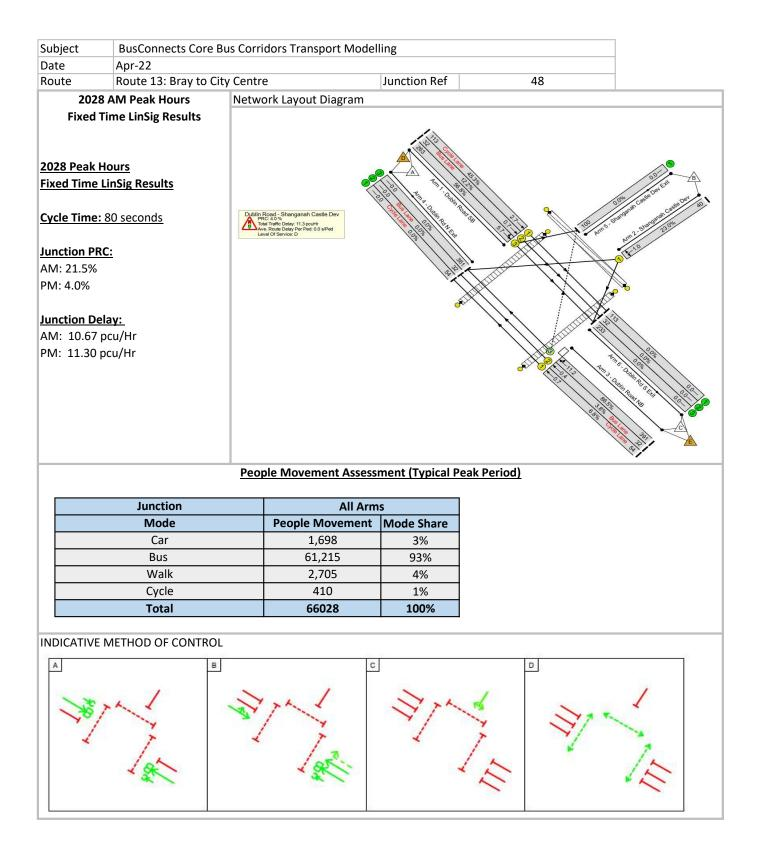


Emerging Preferred Route

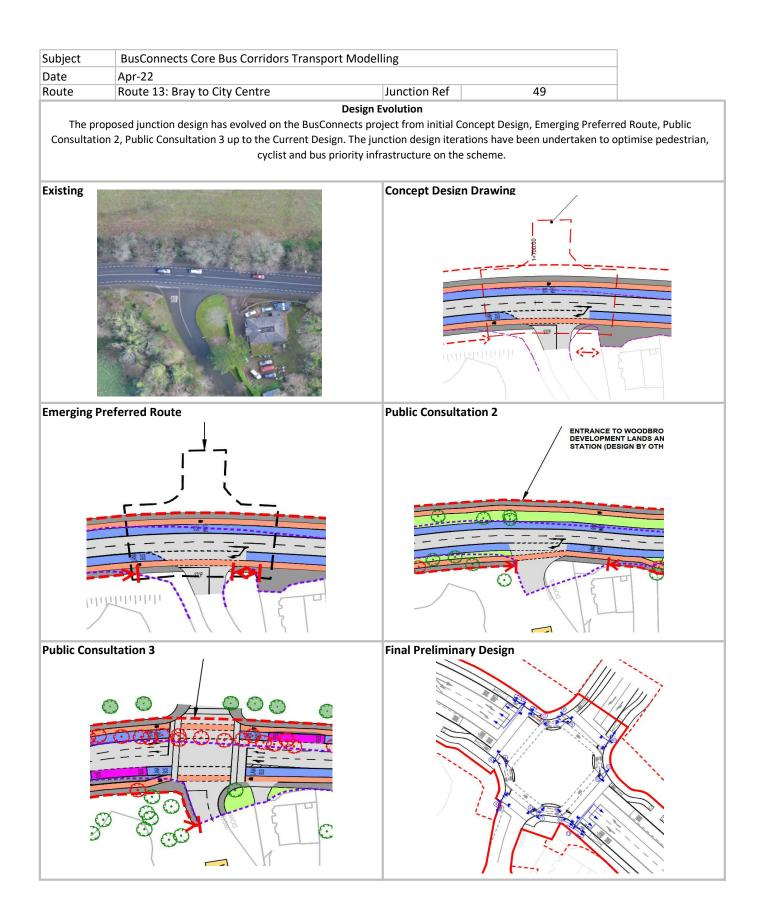


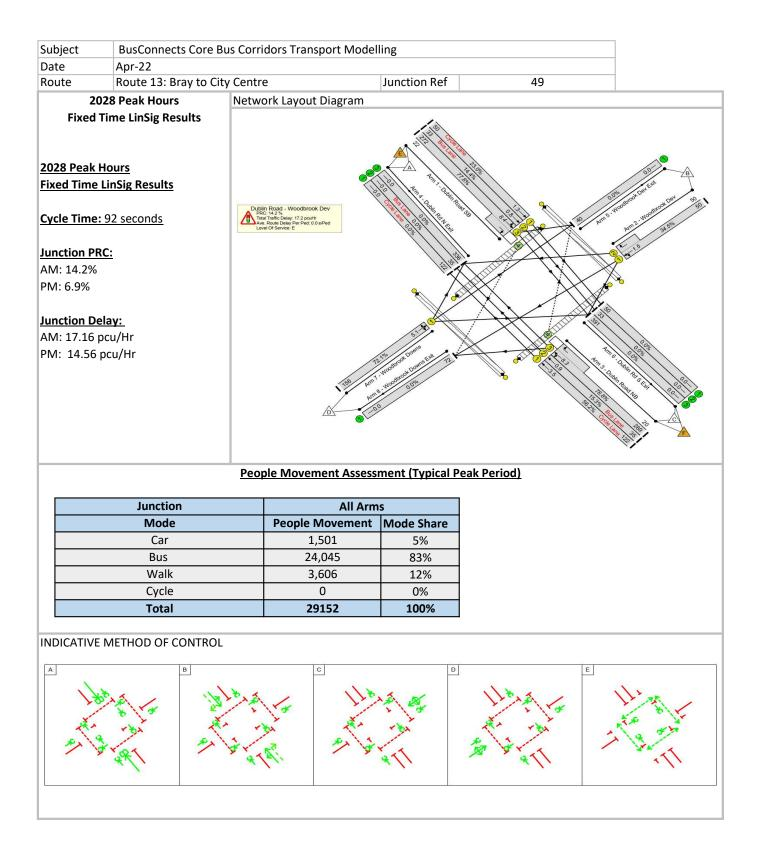


Public Consultation 3 Final Preliminary Design



Subject	BusConnects Core Bus Corridors Tra	insport Modelling		
Date	Apr-22			
Route	Route 13: Bray to City Centre	Junction Ref	49	
Junction	Dublin Road / Woodbro	ok Junction		
		 Summary: Junction Type 1 provided in the north junction received at Stage A and mod Cycle track taken through junction an improved via introduction of new cro been moved to facilitate upgraded per Pedestrian Infrastructure Pedestrian crossings modified to tie in pedestrian crossings designed around cycles move around junction in one cro Cycle Infrastructure Cycle lanes have been developed in D junction. Private dwelling entrance m Downs to facilitate full cycle moveme Cycle lane with protected approaches and lead in cycle lane developed from junction cycle tracks. Bus Priority Infrastructure Full bus priority provided. Northboun same phase. New bus stop provision 	lified for BusConnects design ad around side roads. Pedest assing arms along desire lines edestrian and cyclist infrastru n with new Woodbrook Estat d all sides of junction along de ycle as demanded. Dutch style with protected ap noved from mainline Dublin R ents through junction. s developed to tie-in to Wood n Woodbrook Downs side roa	guide requirements. rian crossing faciities . Property entrance has icture. e entrance. Four esire lines. Pedestrian and proaches around oad to Woodbrook dbrook Estate entrance, ad to direct cyclists into






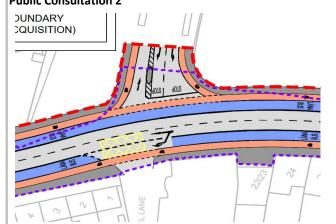
Subject	BusConnects Core Bus Corridors Tra	nsport Modelling		
Date	Apr-22			
Route	Route 13: Bray to City Centre	Junction Ref	50	
Junction	Dublin Road / Chapel Lan	e Junction		
		around all sides of junction along crossing to provide cyclist conne Ravenswell road. Pedestrian and Cycle Infrastructure Cycle lanes have been developed junction. Toucan crossing develop between Chapel Lane and Raven Cycle lane with protected approx	ncreased traffic movements at sid e requirements. Cycle track improssing faciities improved via intro- or new junction design. Four pede g desire lines. Northernmost arm faction between Chapel Lane and r l cycles move around junction in d in Dutch style with protected ap oped on northern arm to provide iswell Road due to space constra aches developed to tie-in toRave provided on Chapel Lane to direct	de road and widening of oved through junction and iduction of new crossings estrian crossings designed is designed as a Toucan newly developed one cycle. oproaches around cyclist connection ints at the location. nswell Road. Cycle lane t cyclists into new junction
	OPT A			

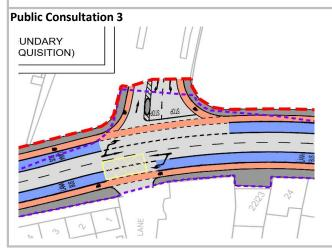
Subject	BusConnects Core Bus Corridors Transp	ort Modelling	
Date	Apr-22		
Route	Route 13: Bray to City Centre	Junction Ref	50

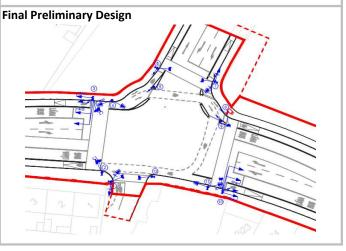
The proposed junction design has evolved on the BusConnects project from initial Concept Design, Emerging Preferred Route, Public Consultation 2, Public Consultation 3 up to the Current Design. The junction design iterations have been undertaken to optimise pedestrian, cvclist and bus priority infrastructure on the scheme.

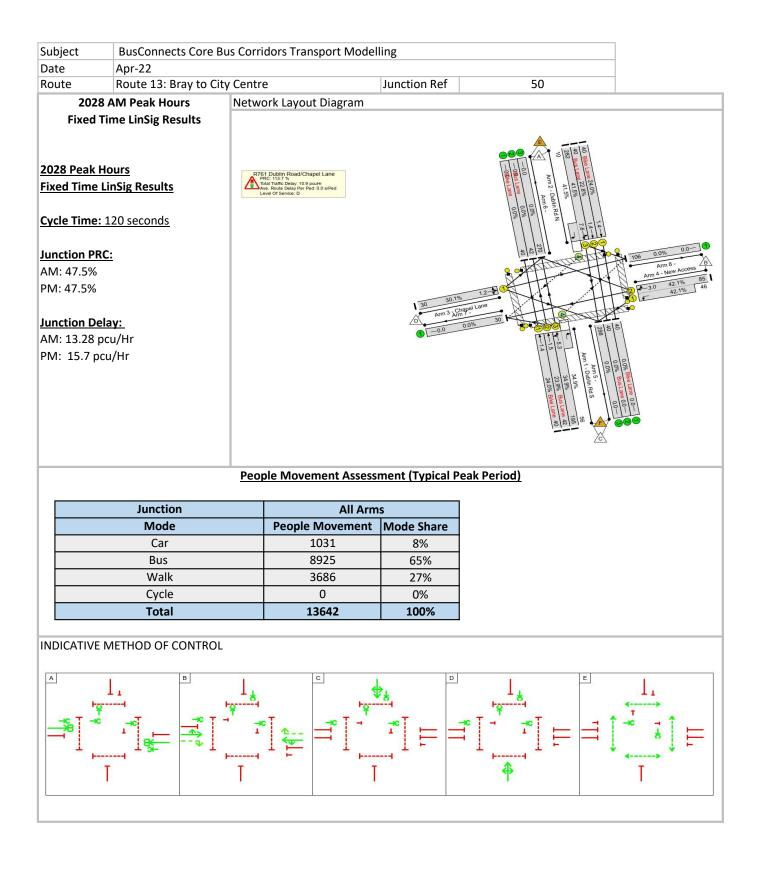




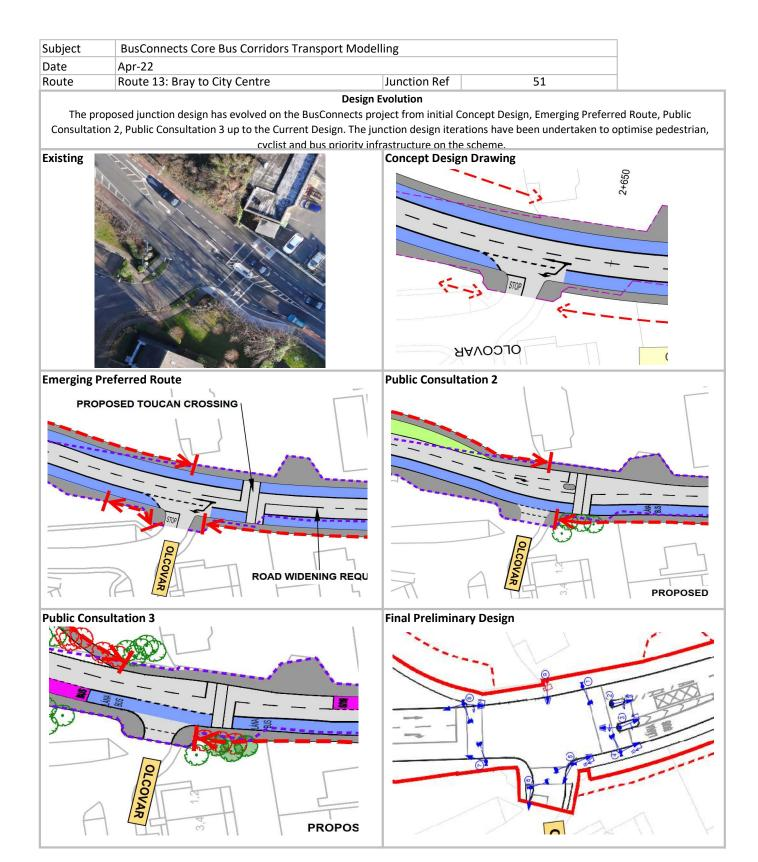


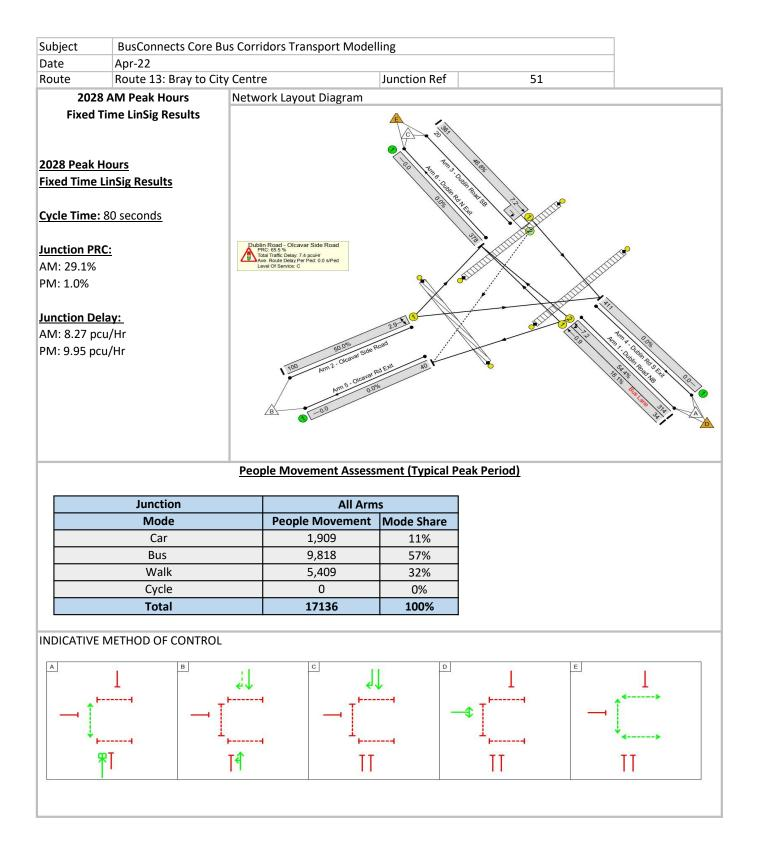






Subject	BusConnects Core Bus Corridors Tran	nsport Modelling		
Date	Apr-22			
Route	Route 13: Bray to City Centre	Junction Ref	51	
Junction	Dublin Road / Olcovar Ju	nction		
		Summary: Junction Type 1 provided in the using signal controls. Junction d / Quinn's Road and the need to crossing facilities improved via in line. Pedestrian Infrastructure Pedestrian crossings modified fu around all sides of junction alor in one cycle as demanded. Cycle Infrastructure Due to space constraints, cyclist route. Bus Priority Infrastructure Full bus priority provided via sig northbound direction to facilita	leveloped at Stage A to reflect of provide northbound bus priori ntroduction of new crossings at or new junction design. Three p ng desire lines. Pedestrian and of ts move as part of the general t	changes made to Dublin Road ty further south. Pedestrian each junction arm desire bedestrian crossings designed cycles move around junction raffic along this section of the introduced in the
	RELOCAT			





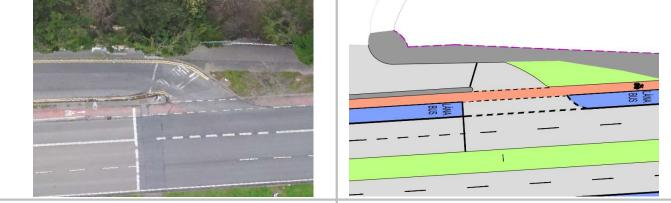
Subject	BusConnects Core Bus Corridors Tra	nsport Modelling		
Date	Apr-22	- F		
Route	Route 13: Bray to City Centre	Junction Ref	52	
Junction	N11 Stillorgan Road / Bel			1
		Summary: Signal control of slip road reta Pedestrian Infrastructure Pedestrian infrastructure reta Cycle Infrastructure	ined as per existing. ong eastern side of Belmont T cyclist comfort purposes. ng the southern arm of the N1	errace and removed from N11

Subject	BusConnects Core Bus Corridors Transport Modelling			
Date	Apr-22			
Route	Route 13: Bray to City Centre	Junction Ref	52	
		Design Evolution		

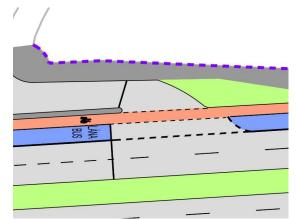
The proposed junction design has evolved on the BusConnects project from initial Concept Design, Emerging Preferred Route, Public Consultation 2, Public Consultation 3 up to the Current Design. The junction design iterations have been undertaken to optimise pedestrian, cvclist and bus priority infrastructure on the scheme.

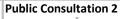


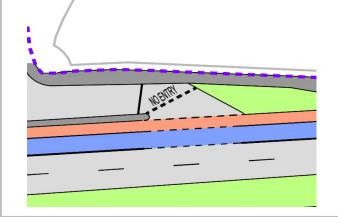
Concept Design Drawing




Emerging Preferred Route

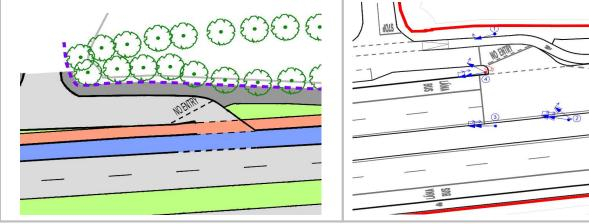








Final Preliminary Design



Subject	BusConnects Core	Bus Corridors Tr	ansport Modell	ng]
Date	Apr-22					
Route	Route 13: Bray to C			Junction Ref	52	
Fixed T <u>2028 Peak H</u>	<u>inSig Results</u> NA	Network Lay			eration with minor side road c nd dependent)	alled infrequently
PM: NA Junction Del AM: NA PM: NA	ay: Junction		vement Assessn All Arms	6	'eak Period)	
Mode Car Bus Walk Cycle		Peop	People Movement Mode Share N/A			
	Total		0	0%		
A _	METHOD OF CONTRO	B TT				

Subject	BusConnects Core Bus Corridors Tra	nsport Modelling		
Date	Apr-22	-		
Route	Route 13: Bray to City Centre	Junction Ref	53	
Junction	Hatch Street Lower / Ear	Isfort Terrace Junction		
		Earlsfort Terrace. No infrastructur route. Pedestrian Infrastructure Retained as per existing. Full ped demand. Cycle Infrastructure Retained as per existing. Advance along Hatch Street Upper. Bus Priority Infrastructure	e A. Scheme extents revised due t . Junction added to demonstrate i ral changes envisioned. Junction i estrian crossing phase for all arm ed Stop Line provided on eastbou on Street Lower via bus gate and o	re-routing of traffic via is not part of the core bus s of junction as per nd approach to junction
INSET A				

Subject	BusConnects Core Bus Corridors Transpo	rt Modelling		
Date Apr-22				
Route	Route 13: Bray to City Centre	Junction Ref	53	
	oposed junction design has evolved on the BusCor on 2, Public Consultation 3 up to the Current Desig	n. The junction design iterations	have been undertaken to opt	
Existing	cvclist and bus p	riority infrastructure on the sche Concept Design Dra		
Emerging P	Preferred Route	Public Consultation	2	
Public Cons	sultation 3	Final Preliminary Do	esign	

