





BUSCONNECTS DUBLIN CORE BUS CORRIDORS INFRASTRUCTURE WORKS

BRAY TO CITY CENTRE CORE BUS CORRIDOR SCHEME

TYPICAL CROSS SECTION

DRAWING SERIES NUMBER(S)

DRAWING SERIES DESCRIPTION

BCIDB-JAC-GEO_IX-0013_XX_00-DR-CR-0002

BCIDB-JAC-GEO_CS-0013_XX_00-DR-CR-0001 to 0022

BRAY TO CITY CENTRE CORE BUS CORRIDOR SCHEME. TYPICAL CROSS SECTIONS. COVER SHEET

BRAY TO CITY CENTRE CORE BUS CORRIDOR SCHEME, TYPICAL CROSS SECTIONS



ISSUE FOR PHASE 4: PLANNING

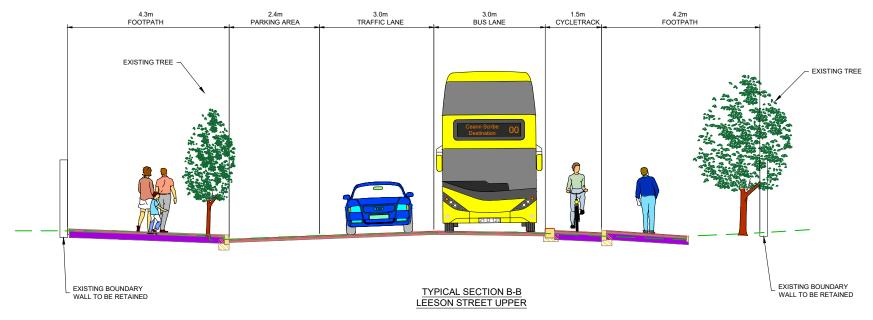
Jacobs

BUSCONNECTS DUBLIN CORE BUS CORRIDORS INFRASTRUCTURE WORKS BRAY TO CITY CENTRE CORE BUS CORRIDOR SCHEME COVER SHEET

QMS Code

TYPICAL SECTION A-A LEESON STREET LOWER

LOCATED AT GA SHEET 02 DRAWING REF: BCIDB-JAC-GEO GA-0013 XX 00-DR-CR-0002



LOCATED AT GA SHEET 03 DRAWING REF: BCIDB-JAC-GEO GA-0013 XX 00-DR-CR-0003

NOTES:

ADDITIONAL PROPOSED SCHEME INFORMATION IS AVAILABLE ON THE DRAWING SERIES PROVIDED WITHIN VOLUME III OF THE ENVIRONMENTAL IMPACT ASSESSMENT REPORT (EIAR). WHERE PROPERTY LINE ADJUSTMENTS ARE PROPOSED, NEW BOUNDARY WALLS ARE PROPOSED TO MATCH EXISTING UNLESS OTHERWISE DETERMINED IN CONSULTATION WITH THE LANDOWNER.



Cli	Description	App'd	Chk'd	Drn	Date	Rev
	ISSUE FOR PHASE 4: PLANNING	RS	EC	RB	08/05/2023	M01
Da						
DE						
Dr						

Jacobs NTA 1:50 @ A1 1:100 @ A3 rawn RB Checked EC

QMS Code

Title BUSCONNECTS DUBLIN
CORE BUS CORRIDORS INFRASTRUCTURE WORKS BRAY TO CITY CENTRE CORE BUS CORRIDOR SCHEME

| Drawing File Name | Sheet Number | 8CIDB-JAC-GEO_CS-0013_XX_00 -DR-CR-0001 | O1 of 22 |

Rev M01

Originator Code

JAC

08/05/2023

oject Code BCIDB

1.4m (VARIED) SHARED BUS STOP LANDING ZONE

2.7m BUS STOP

3.0m BUS LANE

3.0m TRAFFIC LANE

1.3m (VARIED) RIGHT TURN LANE

2.1m PARKING AREA

3.5m FOOTPATH

EXISTING TREE

2.0m CYCLETRACK

NOTES:

ADDITIONAL PROPOSED SCHEME INFORMATION IS AVAILABLE ON THE DRAWING SERIES PROVIDED WITHIN VOLUME III OF THE ENVIRONMENTAL IMPACT ASSESSMENT REPORT (EIAR). WHERE PROPERTY LINE ADJUSTMENTS ARE PROPOSED, NEW BOUNDARY WALLS ARE PROPOSED TO MATCH EXISTING UNLESS OTHERWISE DETERMINED IN CONSULTATION WITH THE LANDOWNER.

Project Ireland 2040 Building Ireland's Puture

M01 08/05/2023 RB EC RS ISSUE FOR PHASE 4: PLANNING Project Code BCIDB

Description

Rev Date Drn Chk'd App'd

NTA

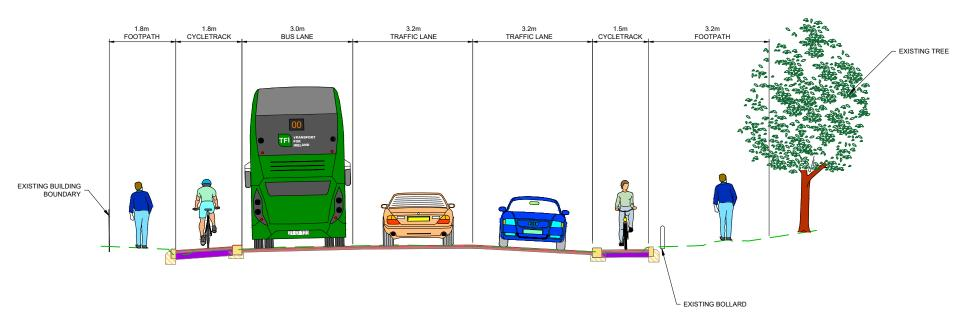
Jacobs Checked EC

BUSCONNECTS DUBLIN CORE BUS CORRIDORS INFRASTRUCTURE WORKS BRAY TO CITY CENTRE CORE BUS CORRIDOR SCHEME

Drawing File Name
BCIDB-JAC-GEO_CS-0013_XX_00 -DR-CR-0002
Sheet Number
02 of 22

TYPICAL SECTION D-D MOREHAMPTON ROAD

LOCATED AT GA SHEET 06 DRAWING REF: BCIDB-JAC-GEO GA-0013 XX 00-DR-CR-0006



TYPICAL SECTION E-E DONNYBROOK ROAD

LOCATED AT GA SHEET 07 DRAWING REF: BCIDB-JAC-GEO_GA-0013_XX_00-DR-CR-0007

NOTES:

ADDITIONAL PROPOSED SCHEME INFORMATION IS AVAILABLE ON THE DRAWING SERIES PROVIDED WITHIN VOLUME III OF THE ENVIRONMENTAL IMPACT ASSESSMENT REPORT (EIAR). WHERE PROPERTY LINE ADJUSTMENTS ARE PROPOSED, NEW BOUNDARY WALLS ARE PROPOSED TO MATCH EXISTING UNLESS OTHERWISE DETERMINED IN CONSULTATION WITH THE LANDOWNER.



Client	Description	d App'd	Chk'd	Drn	Date	Rev
N ₁	ISSUE FOR PHASE 4: PLANNING	RS	EC	RB	08/05/2023	M01
Údarás National						
Date 08/05/2023						
Project Code BCIDB						

			Engineering D	esigner	
darás Nái: ational Trar			Ja	CO	bs
	Scale	1:50 @ A1	Drawn	Checked	Approved
2023		1:100 @ A3	RB	EC	RS

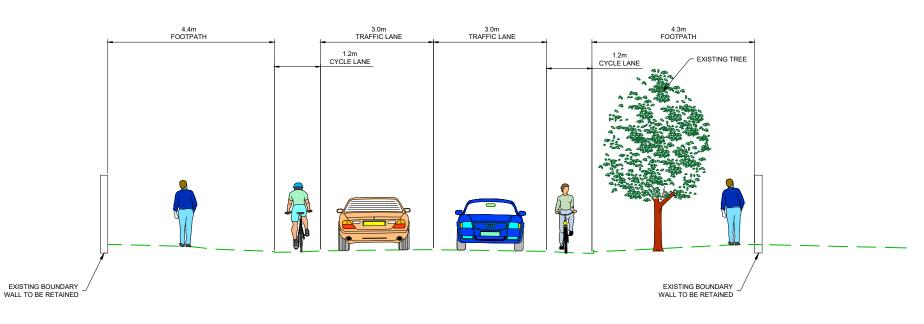
QMS Code

BUSCONNECTS DUBLIN CORE BUS CORRIDORS INFRASTRUCTURE WORKS BRAY TO CITY CENTRE CORE BUS CORRIDOR SCHEME TYPICAL CROSS SECTIONS Drawing File Name
BCIDB-JAC-GEO_CS-0013_XX_00 -DR-CR-0003
Sheet Number
03 of 22

Rev M01

Originator Code

JAC



TYPICAL SECTION H-H EGLINTON ROAD

LOCATED ON GA SHEET 08
DRAWING REF NO. BCIDB-JAC-GEO GA-0013 XX 00-DR-CR-0008

NOTES:

ADDITIONAL PROPOSED SCHEME INFORMATION IS AVAILABLE ON THE DRAWING SERIES PROVIDED WITHIN VOLUME III OF THE ENVIRONMENTAL IMPACT ASSESSMENT REPORT (EIAR). WHERE PROPERTY LINE ADJUSTMENTS ARE PROPOSED, NEW BOUNDARY WALLS ARE PROPOSED TO MATCH EXISTING UNLESS OTHERWISE DETERMINED IN CONSULTATION WITH THE LANDOWNER.

Project Ireland 2040 Building Ireland's Puture

Client	Description	App'd	Chk'd	Dm	Date	Rev
	ISSUE FOR PHASE 4: PLANNING	RS	EC	RB	08/05/2023	M01
Údará s Nationa			-			
Date						
08/05/2023						
Project Code						
BCIDB						

Jacobs 1:50 @ A1 1:100 @ A3 rawn RB Checked EC

QMS Code


Title BUSCONNECTS DUBLIN
CORE BUS CORRIDORS INFRASTRUCTURE WORKS BRAY TO CITY CENTRE CORE BUS CORRIDOR SCHEME

Rev M01

Drawing File Name
BCIDB-JAC-GEO_CS-0013_XX_00 -DR-CR-0004
Sheet Number 04 of 22

Originator Code

JAC



LOCATED ON GA SHEET 10
DRAWING REF NO. BCIDB-JAC-GEO_GA-0013_XX_00-DR-CR-0010

NOTES:

ADDITIONAL PROPOSED SCHEME INFORMATION IS AVAILABLE ON THE DRAWING SERIES PROVIDED WITHIN VOLUME III OF THE ENVIRONMENTAL IMPACT ASSESSMENT REPORT (EIAR). WHERE PROPERTY LINE ADJUSTMENTS ARE PROPOSED, NEW BOUNDARY WALLS ARE PROPOSED TO MATCH EXISTING UNLESS OTHERWISE DETERMINED IN CONSULTATION WITH THE LANDOWNER.

Project Ireland 2040 Building Ireland's Puture

С	Description	App'd	Chk'd	Drn	Date	Rev
i	ISSUE FOR PHASE 4: PLANNING	RS	EC	RB	08/05/2023	M01
Di						
ľ						
r.						

Jacobs

1:50 @ A1 1:100 @ A3 rawn RB Checked EC

Title BUSCONNECTS DUBLIN
CORE BUS CORRIDORS INFRASTRUCTURE WORKS

Drawing File Name
BCIDB-JAC-GEO_CS-0013_XX_00 -DR-CR-0005
Sheet Number
05 of 22

BRAY TO CITY CENTRE CORE BUS CORRIDOR SCHEME TYPICAL CROSS SECTIONS

QMS Code

08/05/2023

roject Code BCIDB

TYPICAL SECTION K-K MONTROSE FLYOVER

LOCATED ON GA SHEET 13
DRAWING REF NO. BCIDB-JAC-GEO_GA-0013_XX_00-DR-CR-0013

NOTES:

ADDITIONAL PROPOSED SCHEME INFORMATION IS AVAILABLE ON THE DRAWING SERIES PROVIDED WITHIN VOLUME III OF THE ENVIRONMENTAL IMPACT ASSESSMENT REPORT (EIAR). WHERE PROPERTY LINE ADJUSTMENTS ARE PROPOSED, NEW BOUNDARY WALLS ARE PROPOSED TO MATCH EXISTING UNLESS OTHERWISE DETERMINED IN CONSULTATION WITH THE LANDOWNER.

()
Project Ireland 2040
Ireland 2040
Building Ireland's
The sales come

Client	Description	App'd	Chk'd	Drn	Date	Rev
N'	ISSUE FOR PHASE 4: PLANNING	RS	EC	RB	08/05/2023	M01
Údarás Nationa						
Date 08/05/2023						
Project Code BCIDB						

		Engineering D	esigner	
siúnta le		Ja	CO	bs
Scale	1:50 @ A1	Drawn	Checked	Approved
	1:100 @ A3	RB	EC	RS
Originat	tor Code	QMS Code		
	JAC			

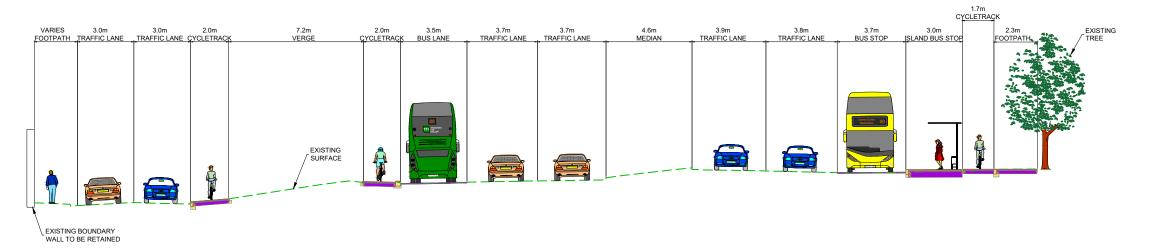
BUSCONNECTS DUBLIN CORE BUS CORRIDORS INFRASTRUCTURE WORKS BRAY TO CITY CENTRE CORE BUS CORRIDOR SCHEME TYPICAL CROSS SECTIONS

> Drawing File Name
> BCIDB-JAC-GEO_CS-0013_XX_00 -DR-CR-0007
> Sheet Number 06 of 22 Rev M01

TYPICAL SECTION I-I STILLORGAN ROAD

LOCATED ON GA SHEET 14 DRAWING REF NO. BCIDB-JAC-GEO GA-0013 XX 00-DR-CR-0014

Scale 1:100



TYPICAL SECTION J-J STILLORGAN ROAD

LOCATED ON GA SHEET 15 DRAWING REF NO. BCIDB-JAC-GEO_GA-0013_XX_00-DR-CR-0015

Scale 1:100

NOTES:

- ADDITIONAL PROPOSED SCHEME INFORMATION IS AVAILABLE ON THE DRAWING SERIES PROVIDED WITHIN VOLUME III OF THE ENVIRONMENTAL IMPACT ASSESSMENT REPORT (EIAR). WHERE PROPERTY LINE ADJUSTMENTS ARE PROPOSED, NEW BOUNDARY WALLS ARE PROPOSED TO MATCH EXISTING UNLESS OTHERWISE DETERMINED IN CONSULTATION WITH THE LANDOWNER.

- Project Ireland 20 Building Ireland Puture

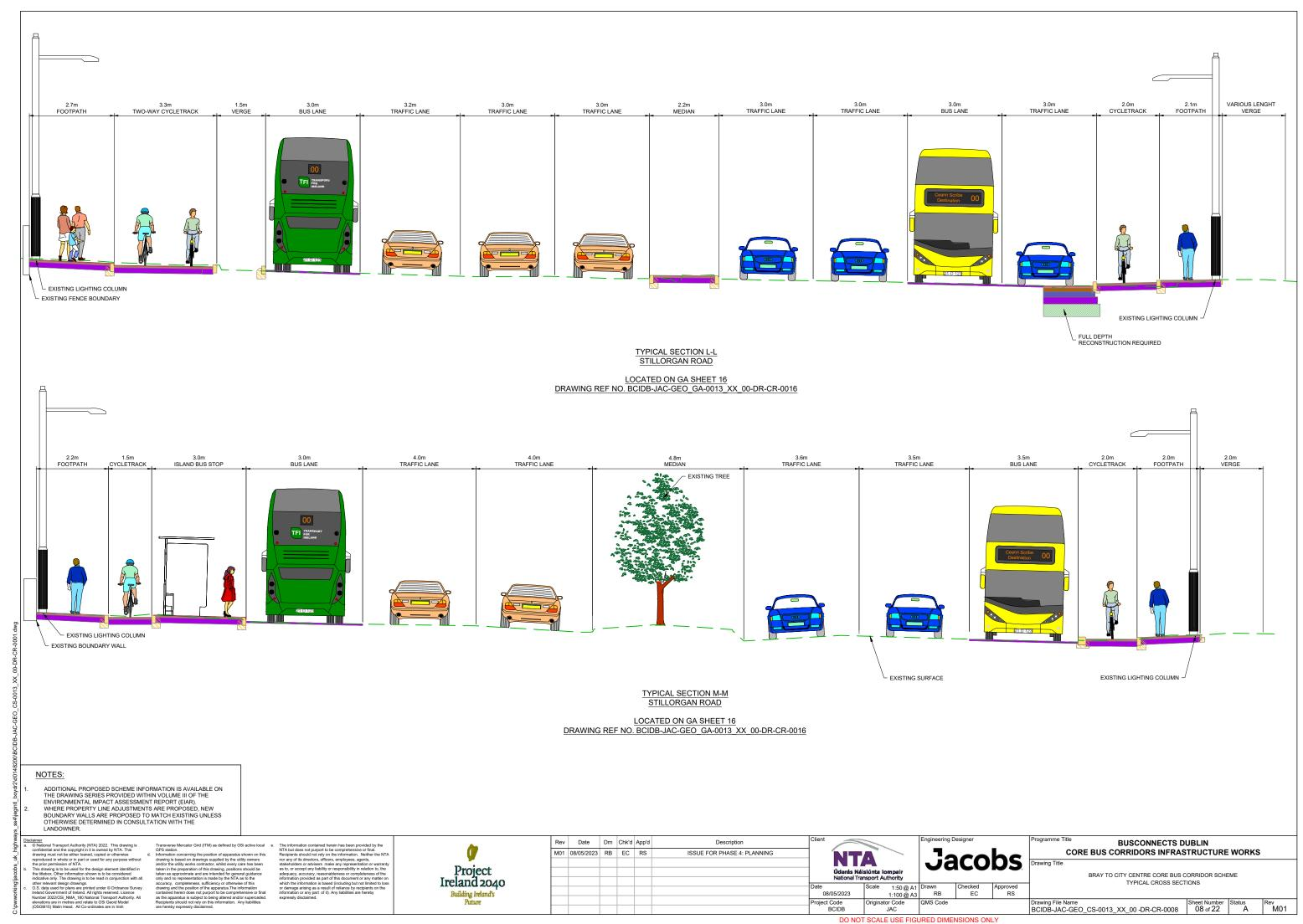
	Rev	Date	Drn	Chk'd	App'd	Description	ľ
	M01	08/05/2023	RB	EC	RS	ISSUE FOR PHASE 4: PLANNING	1
*							1
040							L
nd's							1
							h

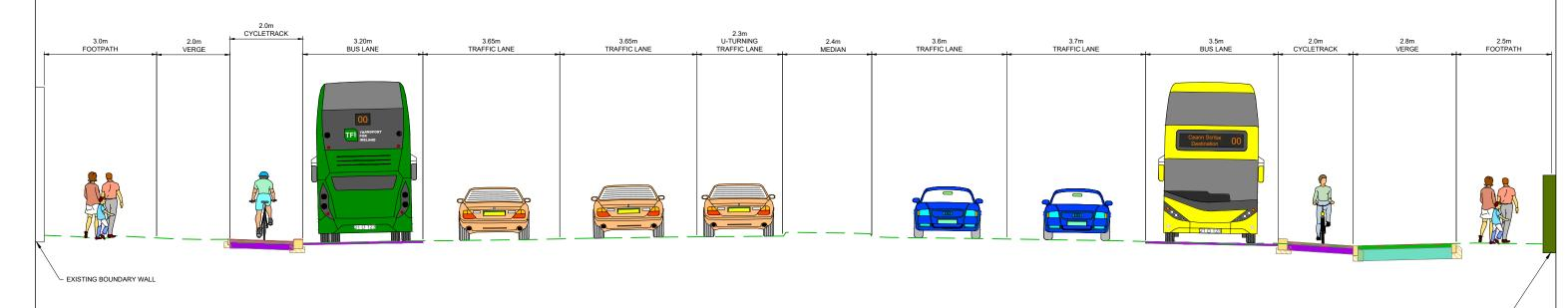
- Contraction of the Contraction	-		Engineering D	esigner	
	siúnta lo		Ja	CO	bs
	Scale	1:50 @ A1	Drawn	Checked	Approved
23		1:100 @ A3	RB	EC	RS

BUSCONNECTS DUBLIN CORE BUS CORRIDORS INFRASTRUCTURE WORKS BRAY TO CITY CENTRE CORE BUS CORRIDOR SCHEME EC QMS Code

 Drawing File Name
 Sheet Number

 BCIDB-JAC-GEO_CS-0013_XX_00 -DR-CR-0006
 37 of 22





TYPICAL SECTION N-N STILLORGAN ROAD

LOCATED ON GA SHEET 17 DRAWING REF NO. BCIDB-JAC-GEO_GA-0013_XX_00-DR-CR-0017

NOTES:

ADDITIONAL PROPOSED SCHEME INFORMATION IS AVAILABLE ON THE DRAWING SERIES PROVIDED WITHIN VOLUME III OF THE ENVIRONMENTAL IMPACT ASSESSMENT REPORT (EIAR). WHERE PROPERTY LINE ADJUSTMENTS ARE PROPOSED, NEW BOUNDARY WALLS ARE PROPOSED TO MATCH EXISTING UNLESS OTHERWISE DETERMINED IN CONSULTATION WITH THE LANDOWNER.



	O.IIO.II.	Description	App'd	Chk'd	Drn	Date	Rev
N'		ISSUE FOR PHASE 4: PLANNING	RS	EC	RB	08/05/2023	M01
Údará : Nationa							
3/05/2023	Date 08/0						
Code BCIDB	Project C B0						

NTA Scale 1:50 @ A1 1:100 @ A3 rawn RB

Jacobs Checked EC

Title BUSCONNECTS DUBLIN
CORE BUS CORRIDORS INFRASTRUCTURE WORKS BRAY TO CITY CENTRE CORE BUS CORRIDOR SCHEME

 Drawing File Name
 Sheet Number

 BCIDB-JAC-GEO_CS-0013_XX_00 -DR-CR-0009
 Sheet Number

 09 of 22

EXISTING BOUNDARY

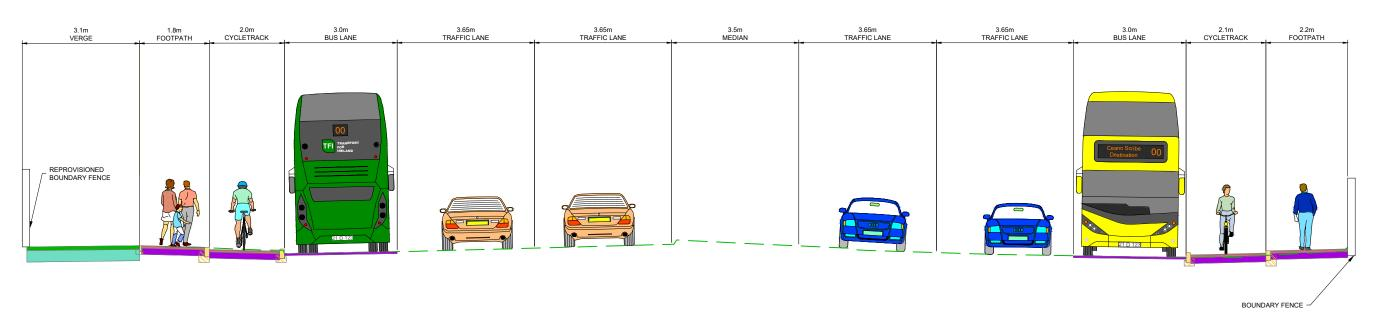
WALL AND HEDGE

Rev M01

Originator Code JAC DO NOT SCALE USE FIGURED DIMENSIONS ONLY

QMS Code

LOCATED ON GA SHEET 19 DRAWING REF NO. BCIDB-JAC-GEO_GA-0013_XX_00-DR-CR-0019



TYPICAL SECTION P-P STILLORGAN ROAD

LOCATED ON GA SHEET 20 DRAWING REF NO. BCIDB-JAC-GEO_GA-0013_XX_00-DR-CR-0020

NOTES:

- BOUNDARY FENCE

ADDITIONAL PROPOSED SCHEME INFORMATION IS AVAILABLE ON THE DRAWING SERIES PROVIDED WITHIN VOLUME III OF THE ENVIRONMENTAL IMPACT ASSESSMENT REPORT (EIAR). WHERE PROPERTY LINE ADJUSTMENTS ARE PROPOSED, NEW BOUNDARY WALLS ARE PROPOSED TO MATCH EXISTING UNLESS OTHERWISE DETERMINED IN CONSULTATION WITH THE LANDOWNER.



R	ev	Date	Drn	Chk'd	App'd	Description	C
М	01	08/05/2023	RB	EC	RS	ISSUE FOR PHASE 4: PLANNING	
							-
							ľ
							Ь.

1:50 @ A1 1:100 @ A3

QMS Code

Jacobs rawn RB Checked EC

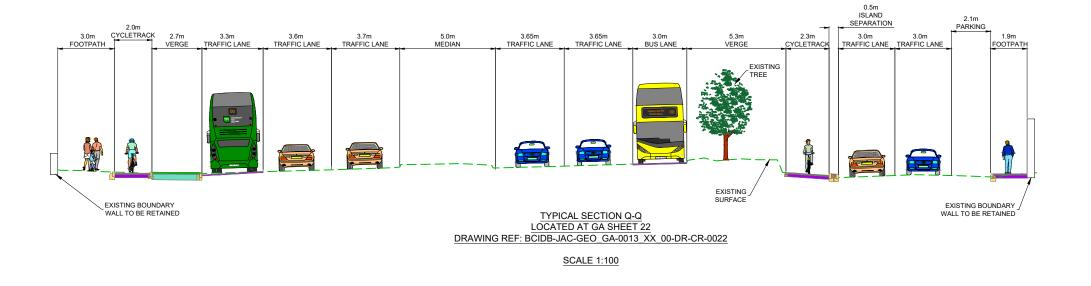
Title BUSCONNECTS DUBLIN
CORE BUS CORRIDORS INFRASTRUCTURE WORKS BRAY TO CITY CENTRE CORE BUS CORRIDOR SCHEME | Drawing File Name | Sheet Number | Sheet Number | 10 of 22 | 10 of 22 |

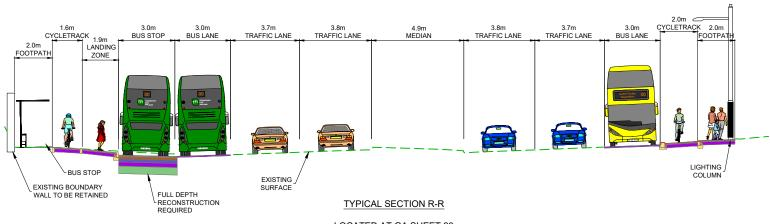
Rev M01

Originator Code

08/05/2023

roject Code BCIDB





LOCATED AT GA SHEET 23
DRAWING REF: BCIDB-JAC-GEO_GA-0013_XX_00-DR-CR-0023

SCALE 1:100

NOTES:

- ADDITIONAL PROPOSED SCHEME INFORMATION IS AVAILABLE ON THE DRAWING SERIES PROVIDED WITHIN VOLUME III OF THE ENVIRONMENTAL IMPACT ASSESSMENT REPORT (EIAR). WHERE PROPERTY LINE ADJUSTMENTS ARE PROPOSED, NEW BOUNDARY WALLS ARE PROPOSED TO MATCH EXISTING UNLESS OTHERWISE DETERMINED IN CONSULTATION WITH THE LANDOWNER.



	Rev	Date	Drn	Chk'd	App'd	Description
	M01	08/05/2023	RB	EC	RS	ISSUE FOR PHASE 4: PLANNING
ject						
ject d 2040 Ireland's						
Indand's						
1179						

			Engineering Designer						
arás Nái ional Trai			Jacobs						
	Scale	1:50 @ A1	Drawn	Checked	Approved				
023		1:100 @ A3	RB	EC	RS				
	Origina	tor Code	QMS Code						

BUSCONNECTS DUBLIN CORE BUS CORRIDORS INFRASTRUCTURE WORKS BRAY TO CITY CENTRE CORE BUS CORRIDOR SCHEME

Drawing File Name
BCIDB-JAC-GEO_CS-0013_XX_00 -DR-CR-0011
Sheet Number 11 of 22

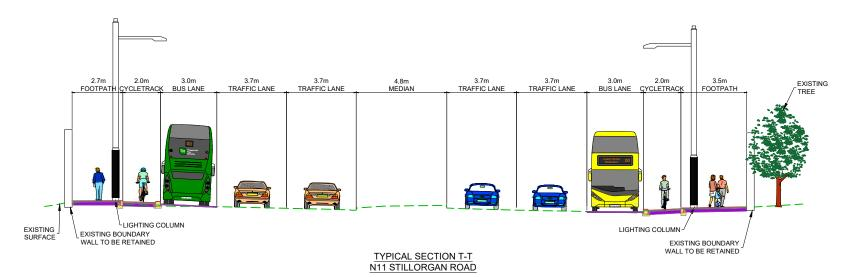
Originator Code JAC

08/05/2023

BCIDB

LOCATED ON GA SHEET 24 DRAWING REF NO. BCIDB-JAC-GEO GA-0013 XX 00-DR-CR-0024

SCALE 1:100



LOCATED ON GA SHEET 25 DRAWING REF NO. BCIDB-JAC-GEO_GA-0013_XX_00-DR-CR-0025

SCALE 1:100

NOTES:

ADDITIONAL PROPOSED SCHEME INFORMATION IS AVAILABLE ON THE DRAWING SERIES PROVIDED WITHIN VOLUME III OF THE ENVIRONMENTAL IMPACT ASSESSMENT REPORT (EIAR). WHERE PROPERTY LINE ADJUSTMENTS ARE PROPOSED, NEW BOUNDARY WALLS ARE PROPOSED TO MATCH EXISTING UNLESS OTHERWISE DETERMINED IN CONSULTATION WITH THE LANDOWNER.

Disclaimer

a. © National Transport Authority (NTA) 2022. This drawing is confidential and the copyright in it is owned by NTA. This drawing must not be either loaned, copied or otherwise reproduced in whole or in part or used for any purpose without the prior permission of NTA.

b. This drawing is to be used for the design element identified in

indicative only. The drawing is to be read in conjunction other relevant design drawings.

c. O.S. data used for plans are printed under © Ordnance streland Government of Ireland. All rights reserved. Licen Number 202/OSI, NMA, 180 National Transport Authori elevations are in metres and relate to OSI Geoid Model (OSIGMIK) Mella Model. ALI Conference are in trick.

Transverse Mercator Crist (TTM) as defined by CSI active local e. GPS station.
Information concerning the position of apparatus shown on this drawing is based on drawings supplied by the utility owners and/or the utility works contractor, whilst every care has been as approximate and are intended for general guidance only and no representation is made by the NTA as to the accuracy, completeness, sufficiency or otherwise of this drawing and the position of the apparatus. The information contained herein does not purpor to be comprehensive or final

The information contained herein has been provided by the MIX had token on pupper to be comprehensive or final. Recipients should not rely on the information. Neither the NTA nor any of its directors, officers, employees, agents, stakeholders or advisers make any representation or warrantly set to a cross part of the public provided by the public of set to a cross part of the public provided in a comprehension of the adequacy, accuracy, reasonableness or completeness of the normation provided as part of this document or any matter on which the information is based (including but not limited to loss of damage arising as a result of reliance by recipients on the



CI	Description	App'd	Chk'd	Drn	Date	Rev
	ISSUE FOR PHASE 4: PLANNING	RS	EC	RB	08/05/2023	M01
Da						
0						
_						

ITA

If A proved position of the province of t

QMS Code

Programme Title

BUSCONNECTS DUBLIN

CORE BUS CORRIDORS INFRASTRUCTURE WORKS

Drawing Title

BRAY TO CITY CENTRE CORE BUS CORRIDOR SCHEME

TYPICAL CROSS SECTIONS

Drawing File Name
BCIDB-JAC-GEO_CS-0013_XX_00 -DR-CR-0012
Sheet Number
12 of 22

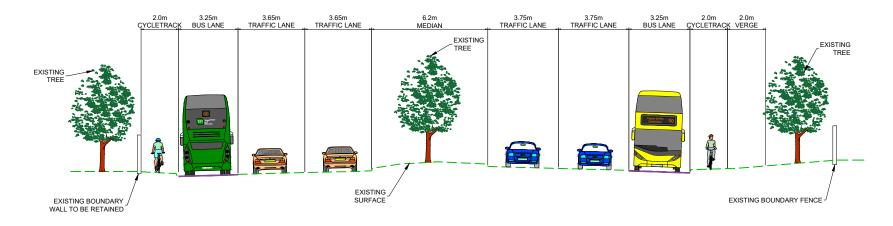
Originator Code

08/05/2023

oject Code BCIDB

LOCATED ON GA SHEET 28 DRAWING REF NO. BCIDB-JAC-GEO_GA-0013_XX_00-DR-CR-0028

SCALE 1:100



TYPICAL SECTION V-V N11 STILLORGAN ROAD

LOCATED ON GA SHEET 29 DRAWING REF NO. BCIDB-JAC-GEO_GA-0013_XX_00-DR-CR-0029

SCALE 1:100

NOTES:

- ADDITIONAL PROPOSED SCHEME INFORMATION IS AVAILABLE ON THE DRAWING SERIES PROVIDED WITHIN VOLUME III OF THE ENVIRONMENTAL IMPACT ASSESSMENT REPORT (EIAR). WHERE PROPERTY LINE ADJUSTMENTS ARE PROPOSED, NEW BOUNDARY WALLS ARE PROPOSED TO MATCH EXISTING UNLESS OTHERWISE DETERMINED IN CONSULTATION WITH THE LANDOWNER.

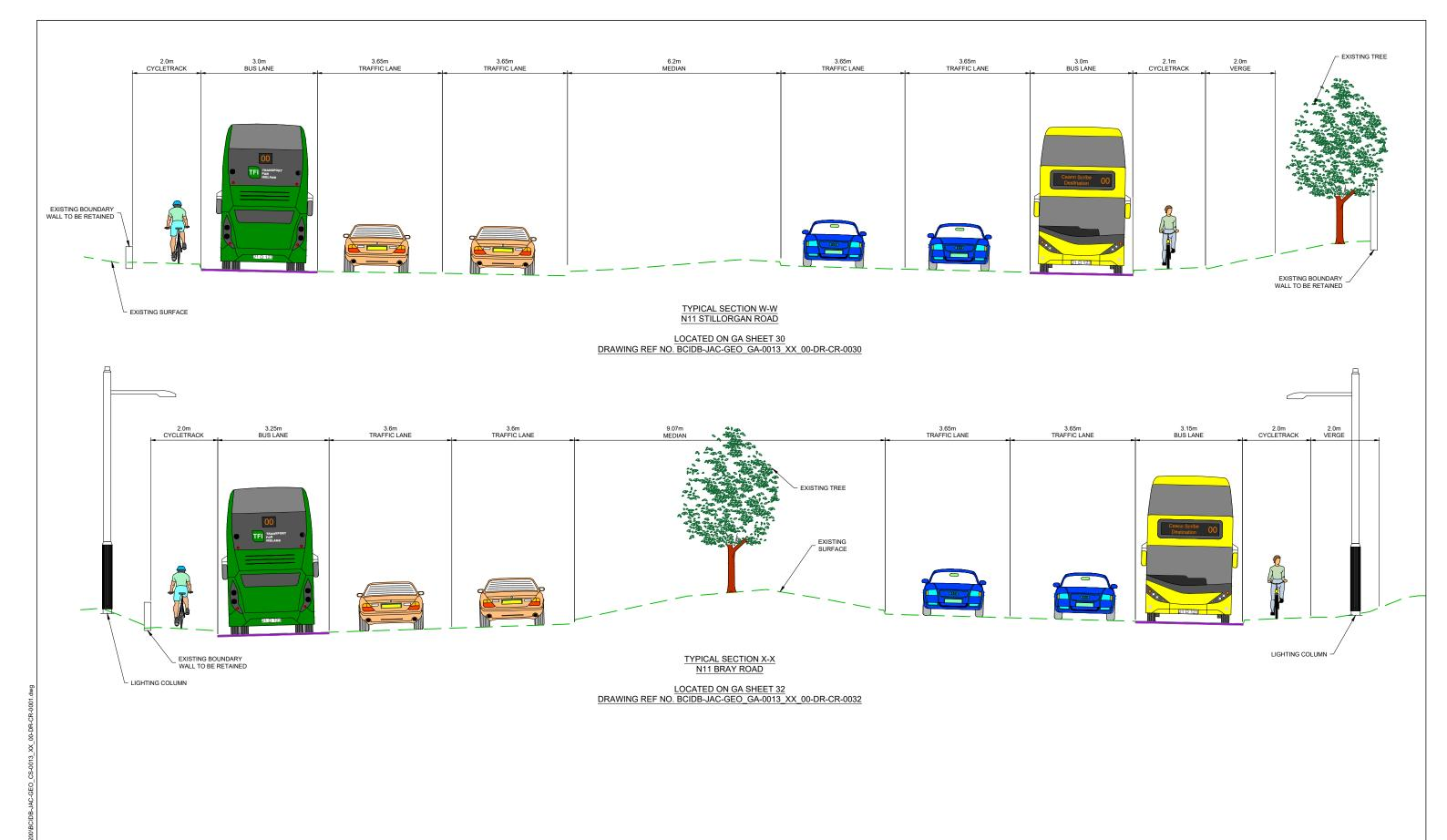


	Rev	Date	Drn	Chk'd	App'd	Description
	M01	08/05/2023	RB	EC	RS	ISSUE FOR PHASE 4: PLANNING
t						
·L						
040 ud's						
111.2						

- Charles			Engineering D	ngineering Designer					
Odarás Nái National Tra			Ja	CO	bs				
	Scale	1:50 @ A1	Drawn	Checked	Approved				
/2023		1:100 @ A3	RB	EC	RS				
do	Origina	CI-	OMC C-4-						

QMS Code

_	Programme Title	E BUS C	BUSCONNECT			WORKS	
ed S	Drawing Title	BRAY TO	CITY CENTRE CORE TYPICAL CROSS			ME	
	Drawing File Name	CS-0013	XX 00 -DR-CR-00	13	Sheet Number 13 of 22	Status A	Rev M01



NOTES:

ADDITIONAL PROPOSED SCHEME INFORMATION IS AVAILABLE ON THE DRAWING SERIES PROVIDED WITHIN VOLUME III OF THE ENVIRONMENTAL IMPACT ASSESSMENT REPORT (EIAR). WHERE PROPERTY LINE ADJUSTMENTS ARE PROPOSED, NEW BOUNDARY WALLS ARE PROPOSED TO MATCH EXISTING UNLESS OTHERWISE DETERMINED IN CONSULTATION WITH THE LANDOWNER.




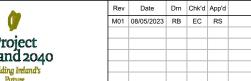
Clier	Description	App'd	Chk'd	Drn	Date	Rev
	ISSUE FOR PHASE 4: PLANNING	RS	EC	RB	08/05/2023	M01
Date						
Date						
Desi						

Jacobs NTA 1:50 @ A1 1:100 @ A3

Title BUSCONNECTS DUBLIN
CORE BUS CORRIDORS INFRASTRUCTURE WORKS BRAY TO CITY CENTRE CORE BUS CORRIDOR SCHEME rawn RB Checked EC QMS Code Drawing File Name
BCIDB-JAC-GEO_CS-0013_XX_00 -DR-CR-0014
Sheet Number 14 of 22 Rev M01

Originator Code







Jacobs Drawn RB Checked EC

BUSCONNECTS DUBLIN CORE BUS CORRIDORS INFRASTRUCTURE WORKS BRAY TO CITY CENTRE CORE BUS CORRIDOR SCHEME

Rev M01

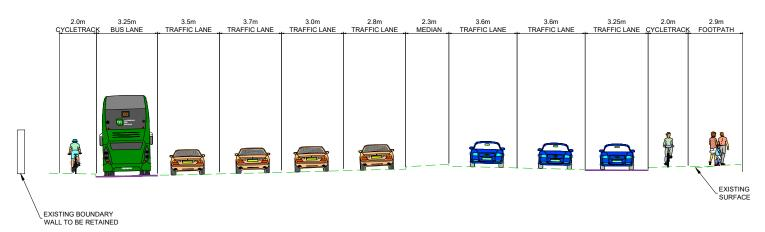
Drawing File Name
BCIDB-JAC-GEO_CS-0013_XX_00 -DR-CR-0015
Sheet Number 15 of 22

1.4m BUS STOP 2.0m LAYBY CYCLETRACK 2.7m 1.5m BUS STOP CYCLETRACK 3.65m 4.9m FOOTPATH 2.9m BUS LANE 3.65m TRAFFIC LANE 3.65m TRAFFIC LANE 3.65m TRAFFIC LANE 3.15m BUS LANE 3.65m TRAFFIC LANE EXISTING FENCE EXISTING SURFACE EXISTING WALL FULL DEPTH RECONSTRUCTION -REQUIRED TYPICAL SECTION Y-Y

N11 BRAY ROAD

LOCATED AT GA SHEET 33 DRAWING REF: BCIDB-JAC-GEO_GA-0013_XX_00-DR-CR-0033

SCALE 1:100



TYPICAL SECTION Z-Z N11 BRAY ROAD

LOCATED AT GA SHEET 35 DRAWING REF: BCIDB-JAC-GEO_GA-0013_XX_00-DR-CR-0035

SCALE 1:100

ADDITIONAL PROPOSED SCHEME INFORMATION IS AVAILABLE ON THE DRAWING SERIES PROVIDED WITHIN VOLUME III OF THE ENVIRONMENTAL IMPACT ASSESSMENT REPORT (EIAR). WHERE PROPERTY LINE ADJUSTMENTS ARE PROPOSED, NEW BOUNDARY WALLS ARE PROPOSED TO MATCH EXISTING UNLESS OTHERWISE DETERMINED IN CONSULTATION WITH THE LANDOWNER.

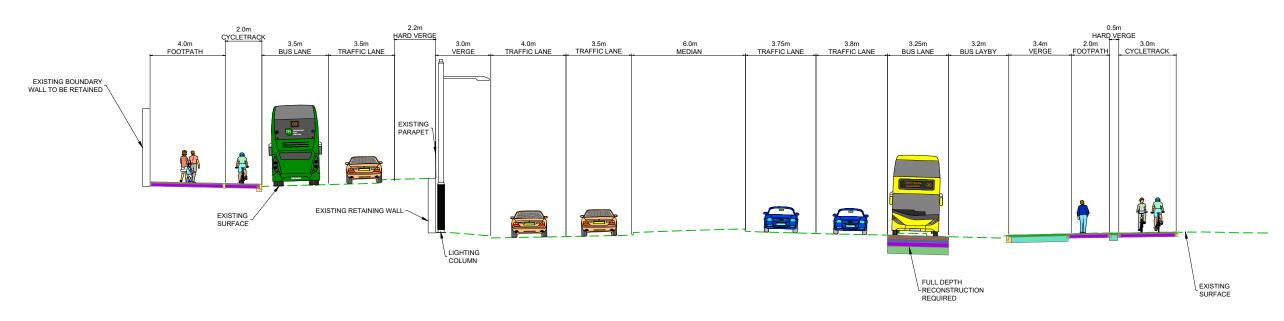
Project Ireland 2040 Building Ireland's Puture

Description

TYPICAL SECTION AA-AA N11 BRAY ROAD

LOCATED AT GA SHEET 37 DRAWING REF: BCIDB-JAC-GEO GA-0013 XX 00-DR-CR-0037

SCALE 1:100



TYPICAL SECTION AB-AB N11 BRAY ROAD

LOCATED AT GA SHEET 38 DRAWING REF: BCIDB-JAC-GEO GA-0013 XX 00-DR-CR-0038

SCALE 1:100

NOTES:

- ADDITIONAL PROPOSED SCHEME INFORMATION IS AVAILABLE ON THE DRAWING SERIES PROVIDED WITHIN VOLUME III OF THE ENVIRONMENTAL IMPACT ASSESSMENT REPORT (EIAR).

 WHERE PROPERTY LINE ADJUSTMENTS ARE PROPOSED, NEW BOUNDARY WALLS ARE PROPOSED TO MATCH EXISTING UNLESS OTHERWISE DETERMINED IN CONSULTATION WITH THE LANDOWNER.
- Disclaimer

 a. © National Transport Authority (NTA) 2022. This drawing is confidential and the copyright in it is owned by NTA. This drawing must not be either loaned, copied or otherwise reproduced in whole or in part or used for any purpose without the prior permission of NTA.

 b. This drawing is to be used for the design element identified in
- indicative only. The drawing is to be read in conjunction w other relevant design drawings.

 c. O.S. data used for plans are printed under @ Ordnance Si Ireland Government of Ireland. All rights reserved. Licenci Number 2022/OSI_MMA_180 National Transport Authority elevations are in metres and relate to OSI Geoid Model (OSIGMIST) Melin Heard All Co-priditates are in Irish
- Transverse Mercator Grid (TM) as defined by OSi active local e. GPS station.

 d. Information concerning the position of apparatus shown on this drawing is based on drawings supplied by the utility owners and/or the utility works contractor, white every care has been applied to the contract of the utility works and the contract of the utility works are described to the contract of the utility owners are described for the utility owners are described to the contract of the utility of the utility of the third of the utility of the contract of the utility of
- The information contained herein has been provided by the NTA but does not purport to be comprehensive or final. Receptions should not rely on the information. Neither the NTA Receptions should not rely on the information or warranty as to, are captured as the properties of the state of



	Rev	Date	Dm	Chk'd	App'd	Description
	M01	08/05/2023	RB	EC	RS	ISSUE FOR PHASE 4: PLANNING
ct						
2040						
and's						
W11W 3						

Engineering Designer

Jacobs

Jacobs

Scale 1:100 @ A1 Drawn
1:200 @ A3 RB EC Approved RS

QMS Code

Programme Title
BUSCONNECTS DUBLIN
CORE BUS CORRIDORS INFRASTRUCTURE WORKS

Drawing Title
BRAY TO CITY CENTRE CORE BUS CORRIDOR SCHEME
TYPICAL CROSS SECTIONS

Drawing File Name
BCIDB-JAC-GEO_CS-0013_XX_00 -DR-CR-0016
Sheet Number 16 of 22

Rev M01

BCIDB JAC DO NOT SCALE USE FIGURED DIMENSIONS ONLY

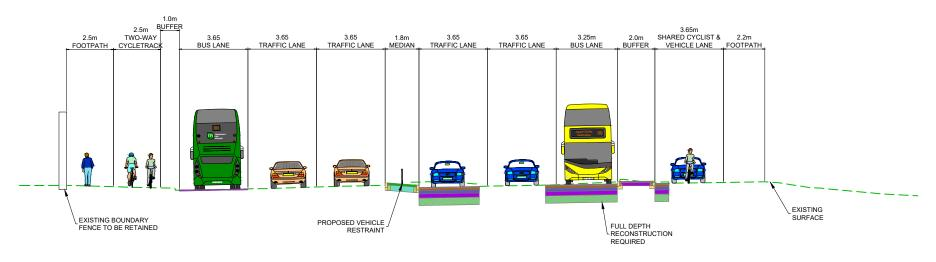
Originator Code

08/05/2023

Project Code BCIDB TYPICAL SECTION AC-AC N11 BRAY ROAD

LOCATED AT GA SHEET 38 DRAWING REF: BCIDB-JAC-GEO_GA-0013_XX_00-DR-CR-0038

SCALE 1:100



TYPICAL SECTION AD-AD N11 BRAY ROAD

LOCATED AT GA SHEET 39
DRAWING REF: BCIDB-JAC-GEO_GA-0013_XX_00-DR-CR-0039

SCALE 1:100

NOTES:

- ADDITIONAL PROPOSED SCHEME INFORMATION IS AVAILABLE ON THE DRAWING SERIES PROVIDED WITHIN VOLUME III OF THE ENVIRONMENTAL IMPACT ASSESSMENT REPORT (EIAR). WHERE PROPERTY LINE ADJUSTMENTS ARE PROPOSED, NEW BOUNDARY WALLS ARE PROPOSED TO MATCH EXISTING UNLESS OTHERWISE DETERMINED IN CONSULTATION WITH THE LANDOWNER.



С	Description	App'd	Chk'd	Drn	Date	Rev	
ı	ISSUE FOR PHASE 4: PLANNING	RS	EC	RB	08/05/2023	M01	
ı							
D							
P							

Jacobs NTA Scale 1:100 @ A1 1:200 @ A3 Drawn RB Checked EC

QMS Code

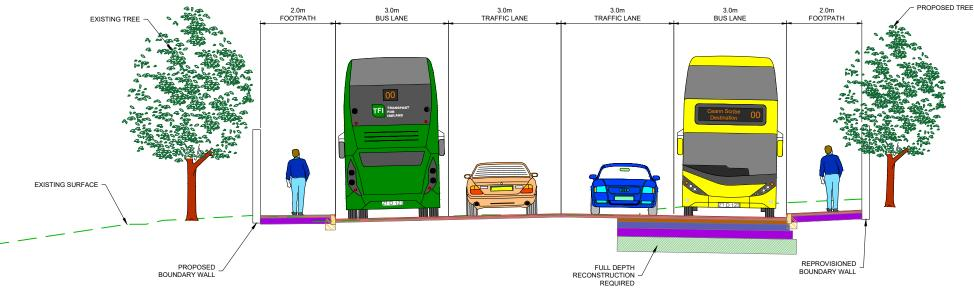
BUSCONNECTS DUBLIN CORE BUS CORRIDORS INFRASTRUCTURE WORKS BRAY TO CITY CENTRE CORE BUS CORRIDOR SCHEME

Drawing File Name
BCIDB-JAC-GEO_CS-0013_XX_00 -DR-CR-0017
Sheet Number 17 of 22

Rev M01

Project Code BCIDB JAC DO NOT SCALE USE FIGURED DIMENSIONS ONLY

Originator Code



TYPICAL SECTION AF-AF R837 DUBLIN ROAD

LOCATED AT GA SHEET 41
DRAWING REF: BCIDB-JAC-GEO_GA-0013_XX_00-DR-CR-0041

NOTES:

ADDITIONAL PROPOSED SCHEME INFORMATION IS AVAILABLE ON THE DRAWING SERIES PROVIDED WITHIN VOLUME III OF THE ENVIRONMENTAL IMPACT ASSESSMENT REPORT (EIAR). WHERE PROPERTY LINE ADJUSTMENTS ARE PROPOSED, NEW BOUNDARY WALLS ARE PROPOSED TO MATCH EXISTING UNLESS OTHERWISE DETERMINED IN CONSULTATION WITH THE LANDOWNER.



Clie	Description	App'd	Chk'd	Drn	Date	Rev
	ISSUE FOR PHASE 4: PLANNING	RS	EC	RB	08/05/2023	M01
Dat						
Da						
Dro						

Jacobs

Scale 1:100 @ A1 1:200 @ A3 rawn RB Checked EC

BUSCONNECTS DUBLIN CORE BUS CORRIDORS INFRASTRUCTURE WORKS BRAY TO CITY CENTRE CORE BUS CORRIDOR SCHEME

 Drawing File Name
 Sheet Number

 BCIDB-JAC-GEO_CS-0013_XX_00 -DR-CR-0018
 Sheet Number

 18 of 22

Rev M01

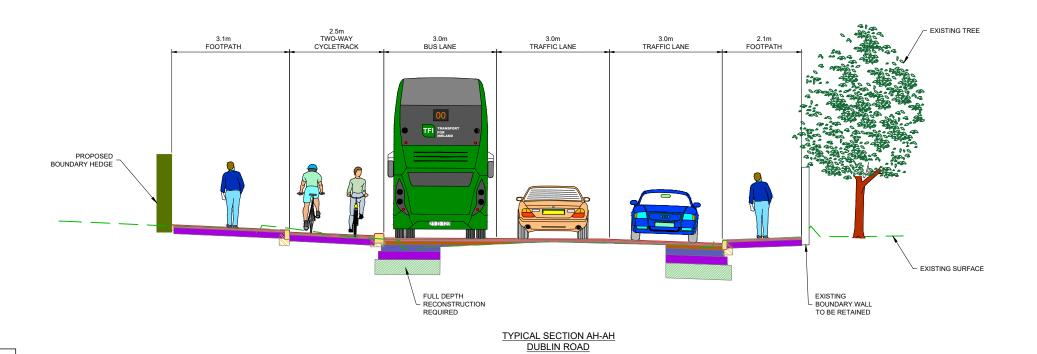
Originator Code

JAC

QMS Code

08/05/2023

oject Code BCIDB



NOTES:

ADDITIONAL PROPOSED SCHEME INFORMATION IS AVAILABLE ON THE DRAWING SERIES PROVIDED WITHIN VOLUME III OF THE ENVIRONMENTAL IMPACT ASSESSMENT REPORT (EIAR). WHERE PROPERTY LINE ADJUSTMENTS ARE PROPOSED, NEW BOUNDARY WALLS ARE PROPOSED TO MATCH EXISTING UNLESS OTHERWISE DETERMINED IN CONSULTATION WITH THE LANDOWNER.

Project Ireland 2040 Building Ireland's Puture

Rev Date Drn Chk'd App'd Description M01 08/05/2023 RB EC RS ISSUE FOR PHASE 4: PLANNING

LOCATED AT GA SHEET 43
DRAWING REF: BCIDB-JAC-GEO GA-0013 XX 00-DR-CR-0043

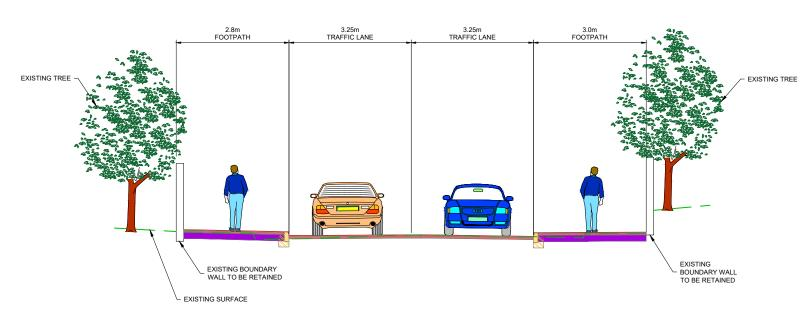
Jacobs Scale 1:100 @ A1 E 1:200 @ A3 Originator Code JAC rawn RB Checked EC

QMS Code

BUSCONNECTS DUBLIN CORE BUS CORRIDORS INFRASTRUCTURE WORKS BRAY TO CITY CENTRE CORE BUS CORRIDOR SCHEME
 Drawing File Name
 Sheet Number

 BCIDB-JAC-GEO_CS-0013_XX_00 -DR-CR-0019
 Sheet Number

 19 of 22



TYPICAL SECTION AJ-AJ

<u>DUBLIN ROAD</u>

LOCATED AT GA SHEET 45
DRAWING REF: BCIDB-JAC-GEO_GA-0013_XX_00-DR-CR-0045

NOTES:

- ADDITIONAL PROPOSED SCHEME INFORMATION IS AVAILABLE ON THE DRAWING SERIES PROVIDED WITHIN VOLUME III OF THE ENVIRONMENTAL IMPACT ASSESSMENT REPORT (EIAR). WHERE PROPERTY LINE ADJUSTMENTS ARE PROPOSED, NEW BOUNDARY WALLS ARE PROPOSED TO MATCH EXISTING UNLESS OTHERWISE DETERMINED IN CONSULTATION WITH THE LANDOWNER.

- Project Ireland 2040 Building Ireland's Puture

Client	Description	App'd	Chk'd	Drn	Date	Rev	
N'	ISSUE FOR PHASE 4: PLANNING	RS	EC	RB	08/05/2023	M01	
Údará							
Nationa Date							
08/05/2023							
Project Code BCIDB							

Jacobs Scale 1:100 @ A1 1:200 @ A3 Originator Code rawn RB Checked EC

QMS Code

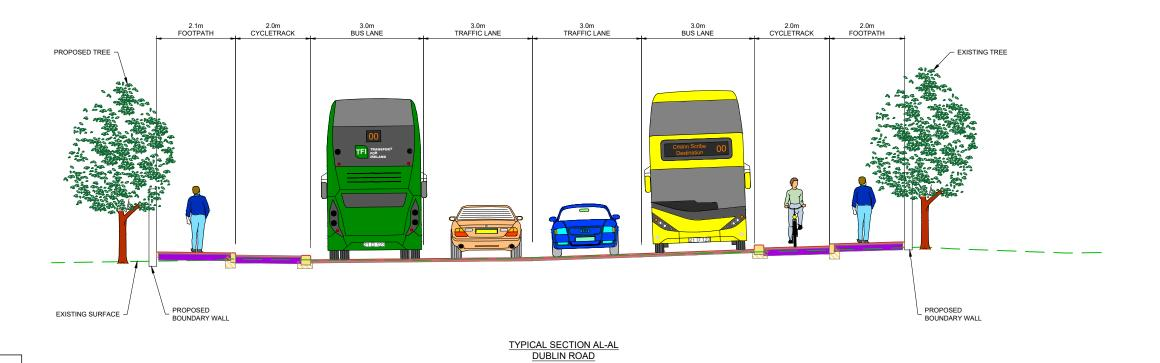
Title BUSCONNECTS DUBLIN
CORE BUS CORRIDORS INFRASTRUCTURE WORKS BRAY TO CITY CENTRE CORE BUS CORRIDOR SCHEME

> Drawing File Name
> BCIDB-JAC-GEO_CS-0013_XX_00 -DR-CR-0020
> Sheet Number
> 20 of 22 Rev M01

JAC

TYPICAL SECTION AK-AK DUBLIN ROAD

LOCATED AT GA SHEET 47 DRAWING REF: BCIDB-JAC-GEO_GA-0013_XX_00-DR-CR-0047



NOTES:

ADDITIONAL PROPOSED SCHEME INFORMATION IS AVAILABLE ON THE DRAWING SERIES PROVIDED WITHIN VOLUME III OF THE ENVIRONMENTAL IMPACT ASSESSMENT REPORT (EIAR). WHERE PROPERTY LINE ADJUSTMENTS ARE PROPOSED, NEW BOUNDARY WALLS ARE PROPOSED TO MATCH EXISTING UNLESS OTHERWISE DETERMINED IN CONSULTATION WITH THE LANDOWNER.

Project Ireland 2040 Building Ireland's Puture

Client	Description	App'd	Chk'd	Drn	Date	Rev	
N'	ISSUE FOR PHASE 4: PLANNING	RS	EC	RB	08/05/2023	M01	
Údará: Nationa							
Date 08/05/2023							
Project Code BCIDB							

LOCATED AT GA SHEET 48
DRAWING REF: BCIDB-JAC-GEO_GA-0013_XX_00-DR-CR-0048

Scale 1:100 @ A1 1:200 @ A3 Originator Code rawn RB Checked EC 08/05/2023

QMS Code

Jacobs

Title BUSCONNECTS DUBLIN
CORE BUS CORRIDORS INFRASTRUCTURE WORKS BRAY TO CITY CENTRE CORE BUS CORRIDOR SCHEME

Rev M01

 Drawing File Name
 Sheet Number

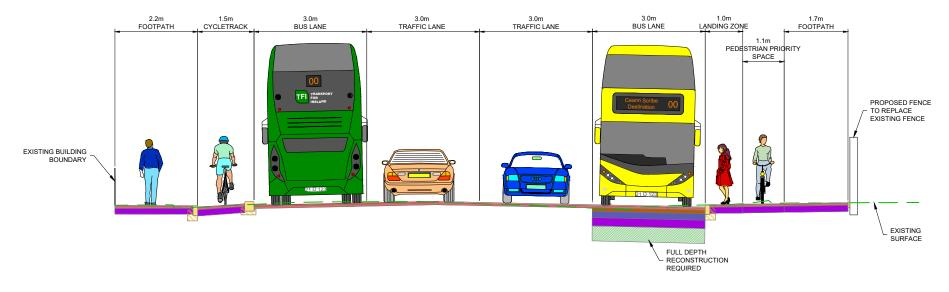
 BCIDB-JAC-GEO_CS-0013_XX_00 -DR-CR-0021
 Sheet Number

 21 of 22

JAC

TYPICAL SECTION AM-AM DUBLIN ROAD

LOCATED AT GA SHEET 50 DRAWING REF: BCIDB-JAC-GEO_GA-0013_XX_00-DR-CR-0050



TYPICAL SECTION AN-AN CASTLE STREET

LOCATED AT GA SHEET 52 DRAWING REF: BCIDB-JAC-GEO_GA-0013_XX_00-DR-CR-0052

NOTES:

- ADDITIONAL PROPOSED SCHEME INFORMATION IS AVAILABLE ON THE DRAWING SERIES PROVIDED WITHIN VOLUME III OF THE ENVIRONMENTAL IMPACT ASSESSMENT REPORT (EIAR). WHERE PROPERTY LINE ADJUSTMENTS ARE PROPOSED, NEW BOUNDARY WALLS ARE PROPOSED TO MATCH EXISTING UNLESS OTHERWISE DETERMINED IN CONSULTATION WITH THE LANDOWNER.



C	Description	App'd	Chk'd	Drn	Date	Rev
	ISSUE FOR PHASE 4: PLANNING	RS	EC	RB	08/05/2023	M01
l						
l						
ŀ						
ľ						
F						

NTZ Údarás Nái: National Trar			Ja Sandaring D	esigner ICO	b
5/2023	Scale	1:100 @ A1 1:200 @ A3	Drawn RB	Checked EC	Approv F

QMS Code

e:		JSCONNECTS DUBLIN RIDORS INFRASTRUCTURE WORKS
	Drawing Title	
*	BRAY TO CITY	CENTRE CORE BUS CORRIDOR SCHEME

Drawing File Name
BCIDB-JAC-GEO_CS-0013_XX_00 -DR-CR-0022
Sheet Number
22 of 22

JAC