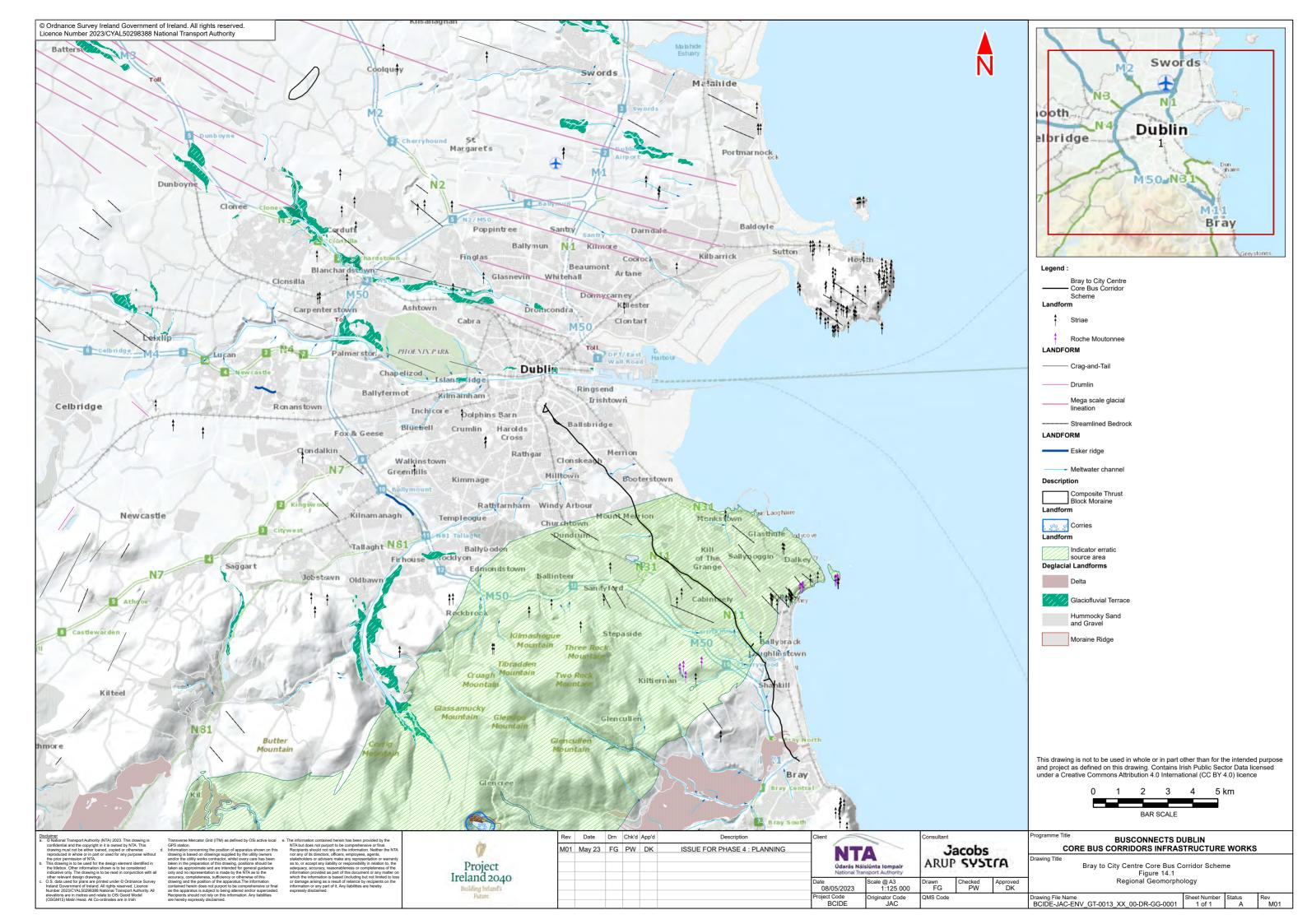


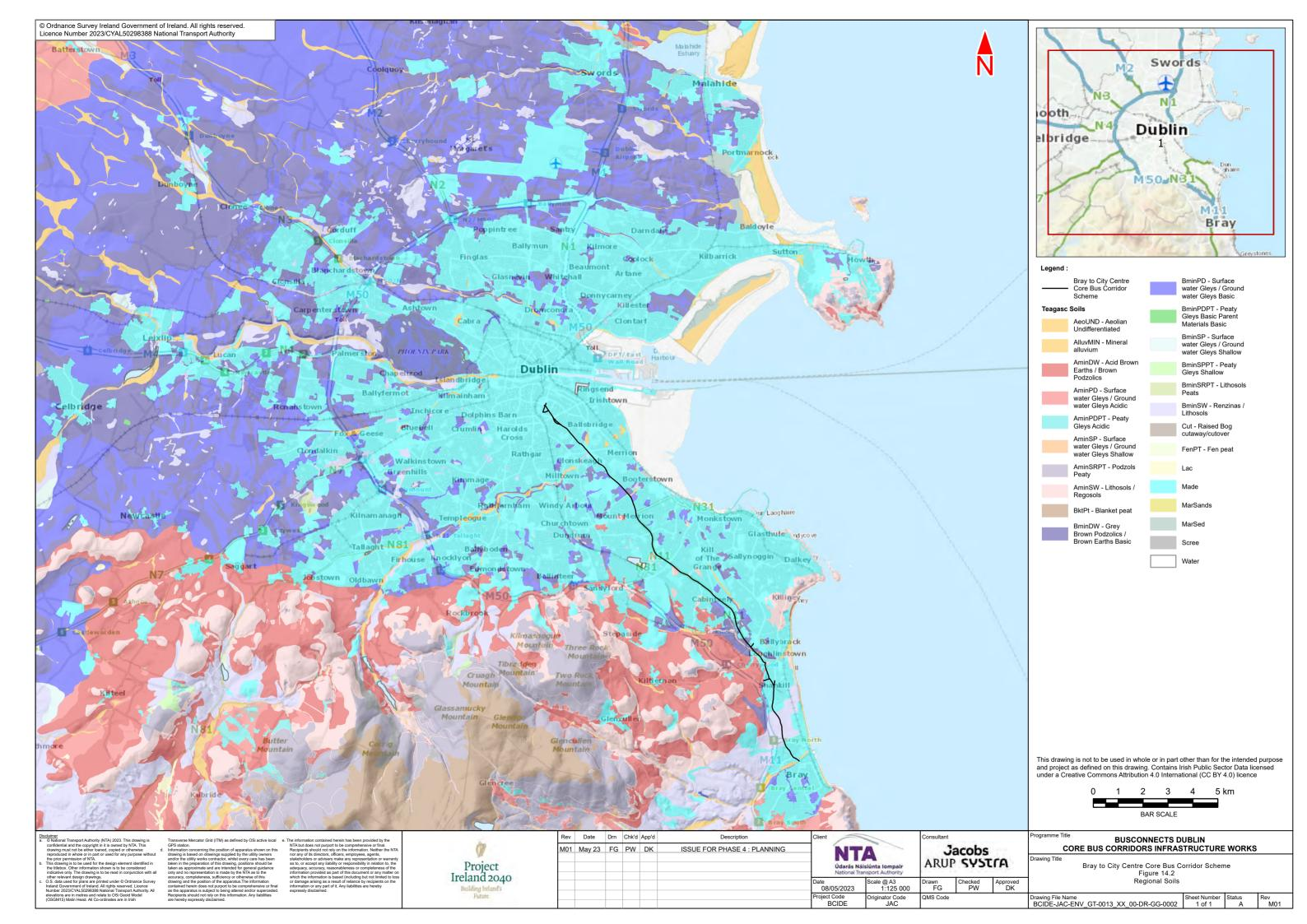
14.1 Regional Geomorphology




14.2 Regional Soils



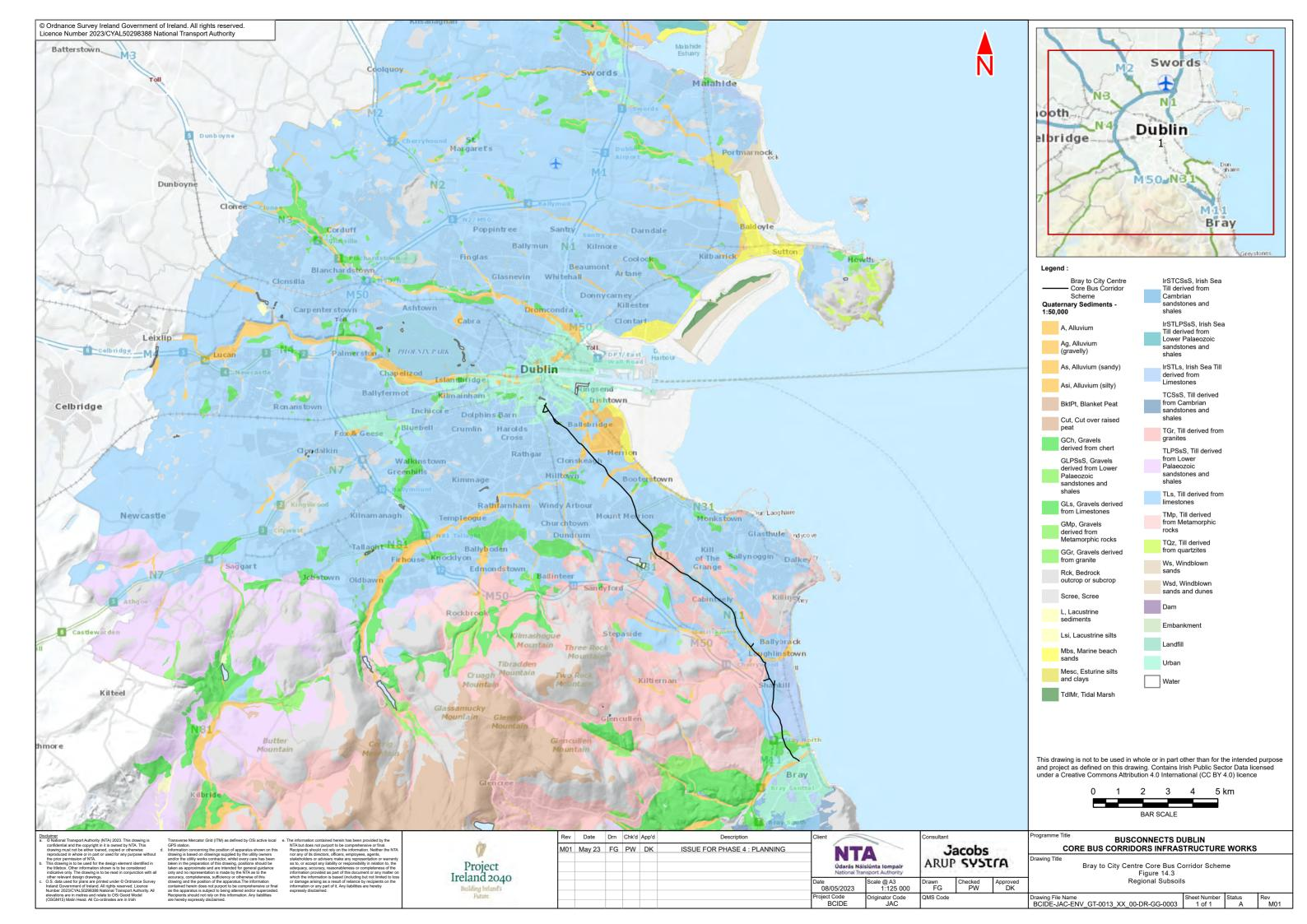




14.3 Regional Subsoils




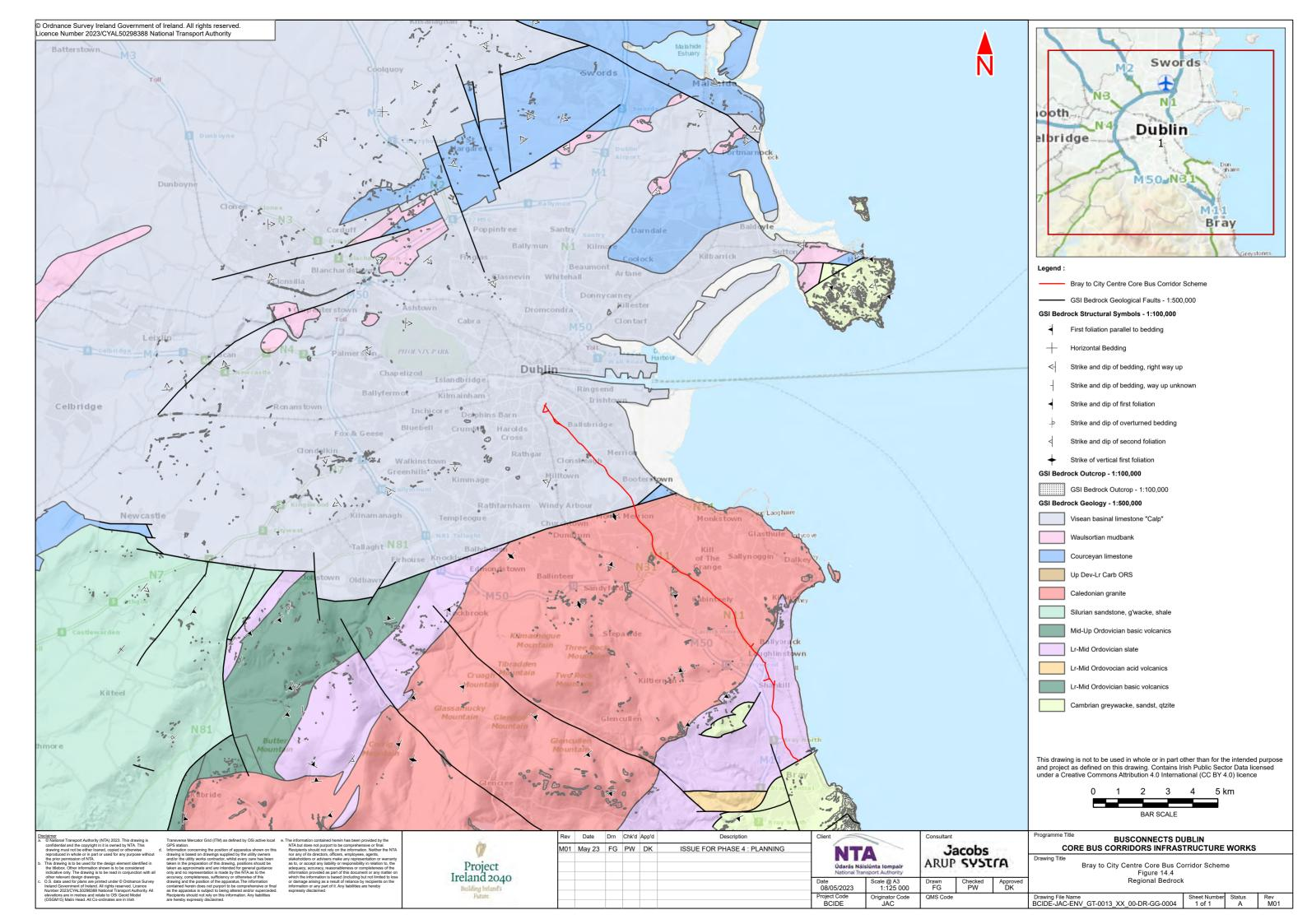




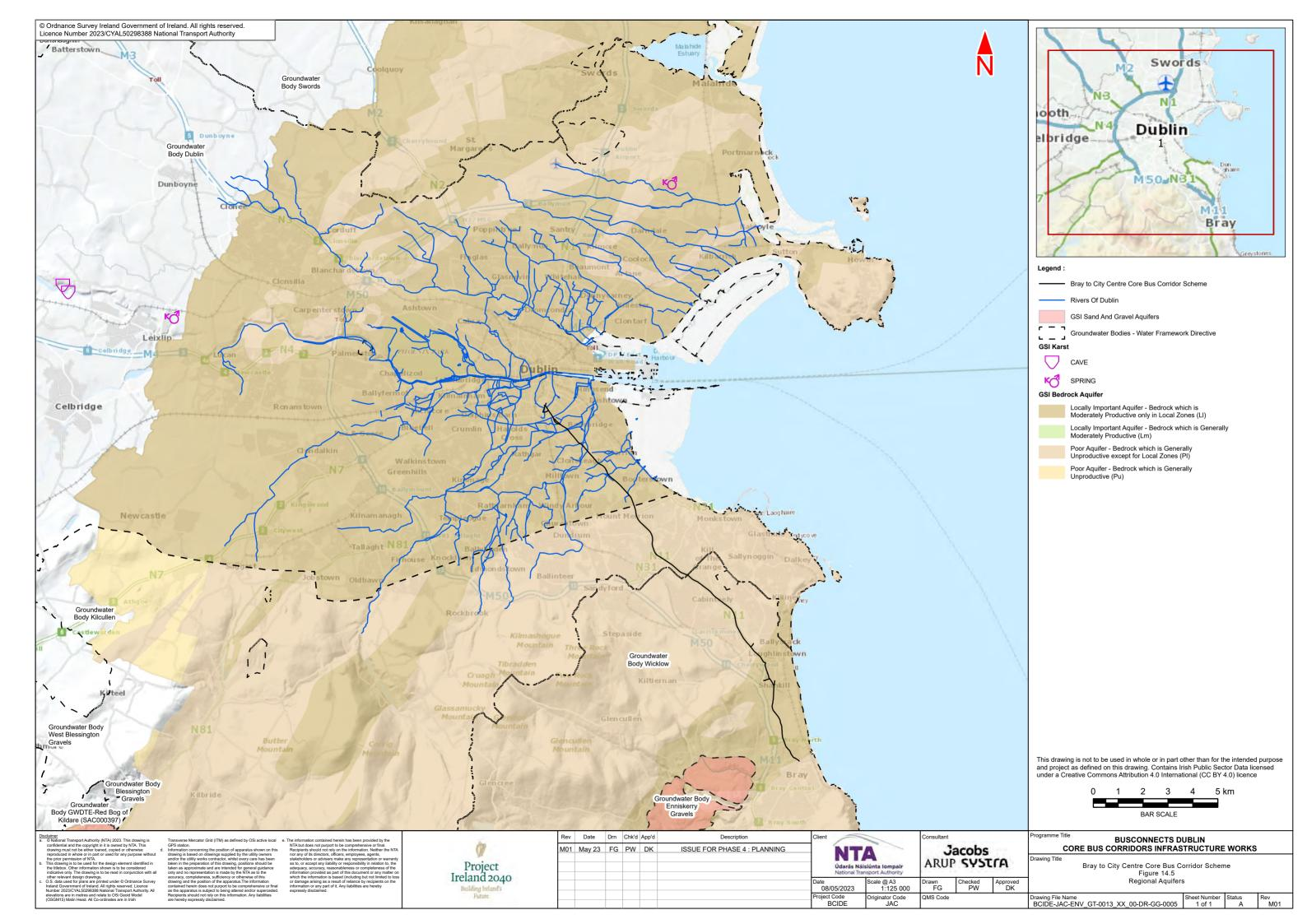
14.4 Regional Bedrock








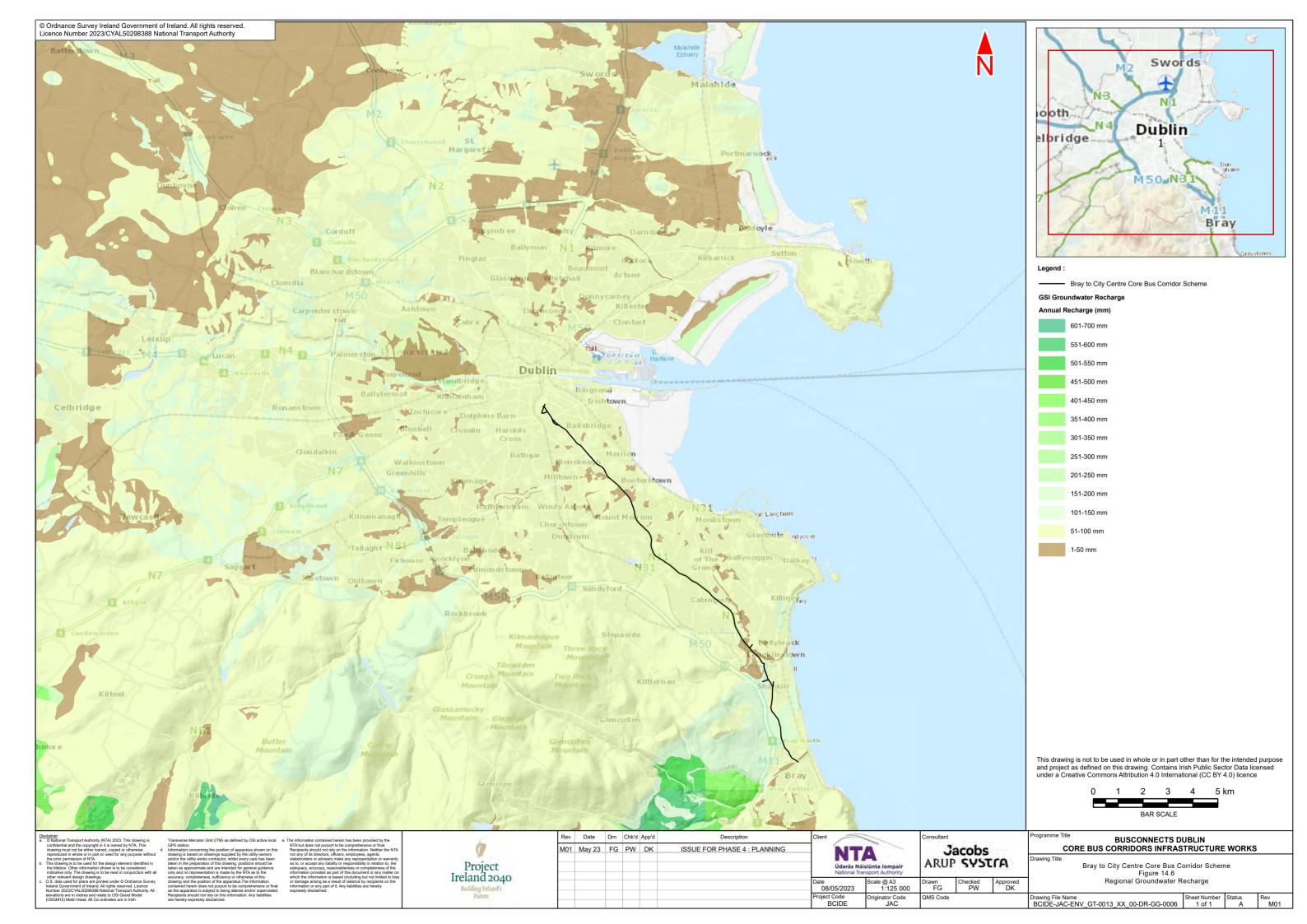
14.5 Regional Aquifers




14.6 Regional Groundwater Recharge



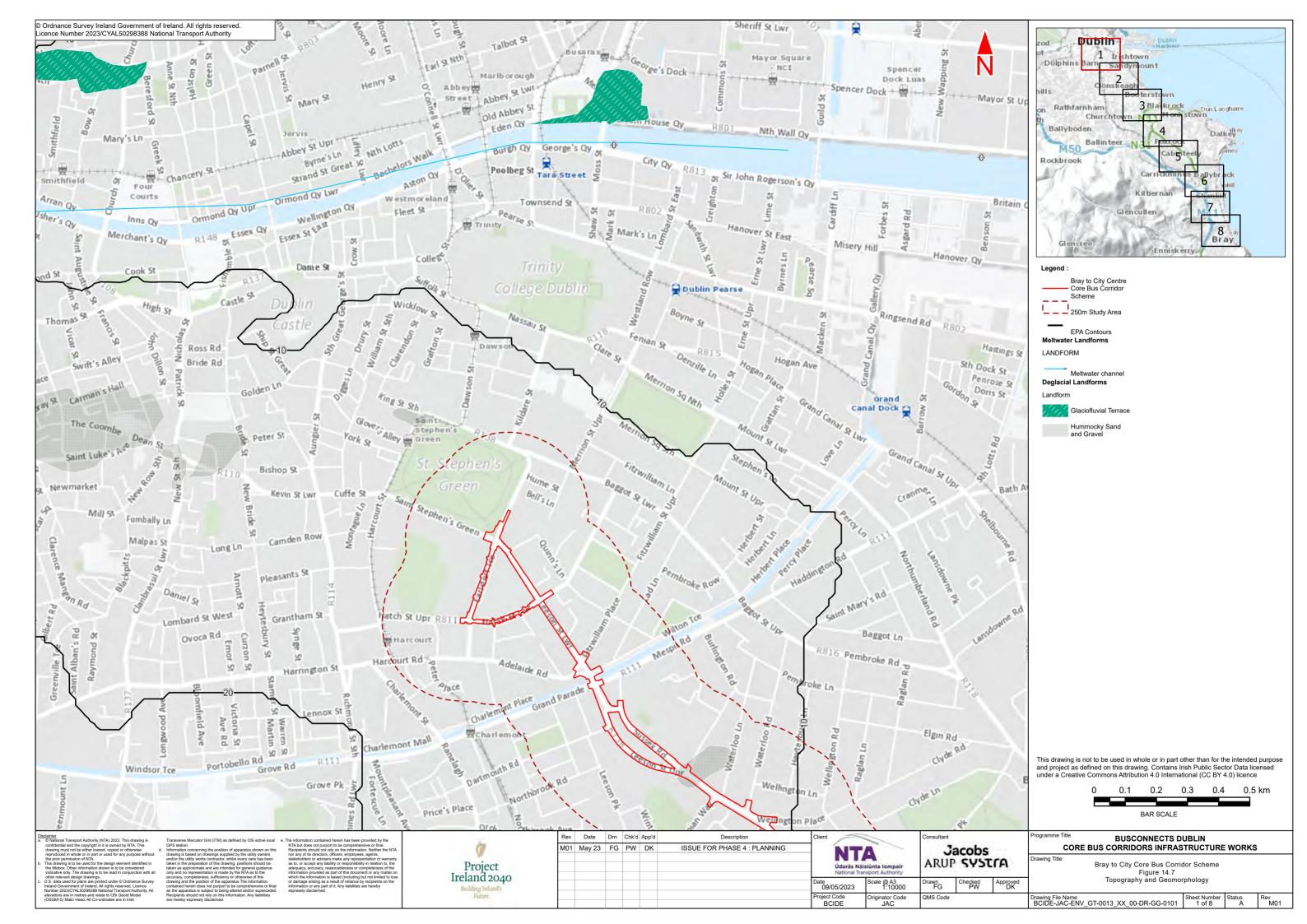


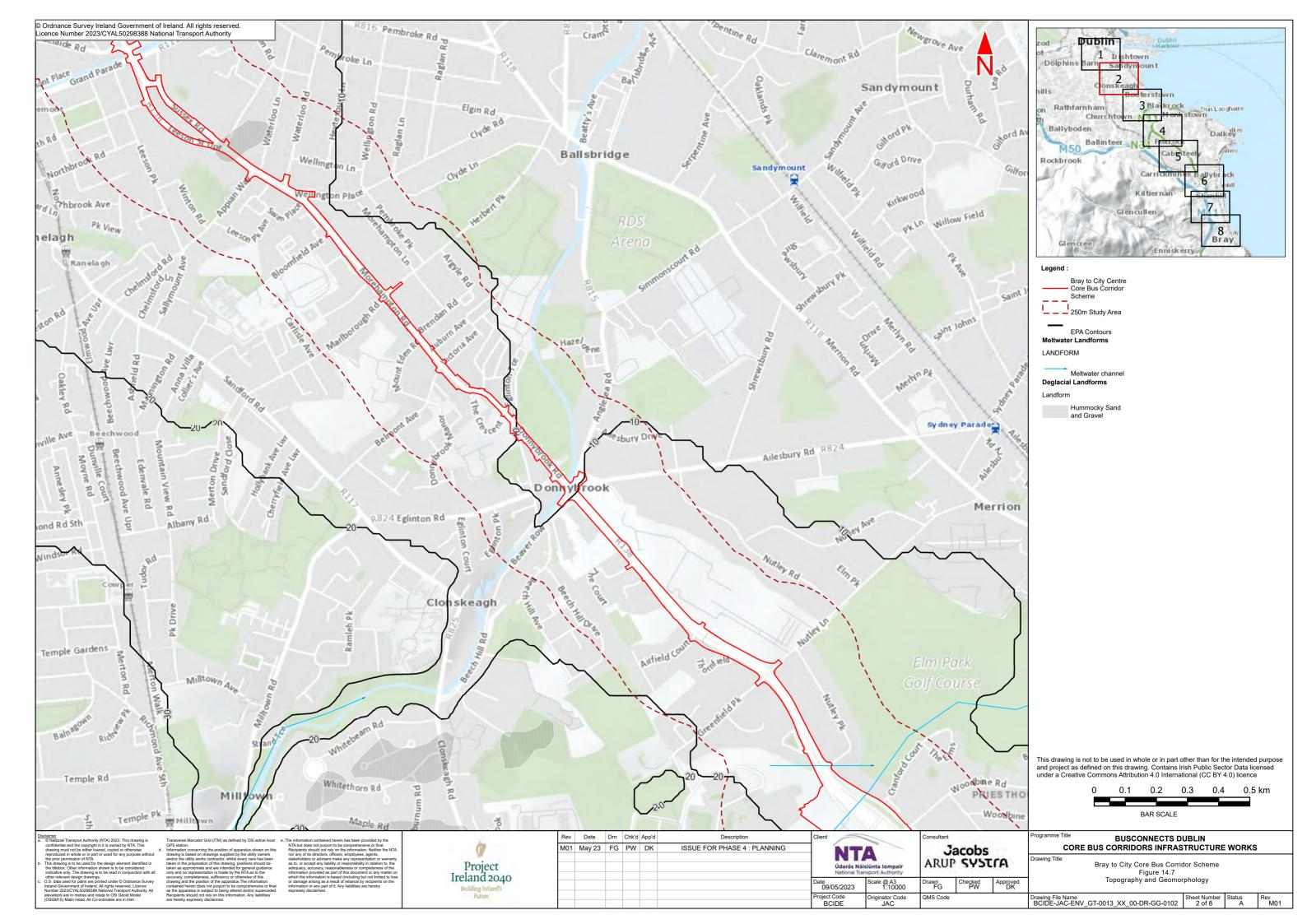


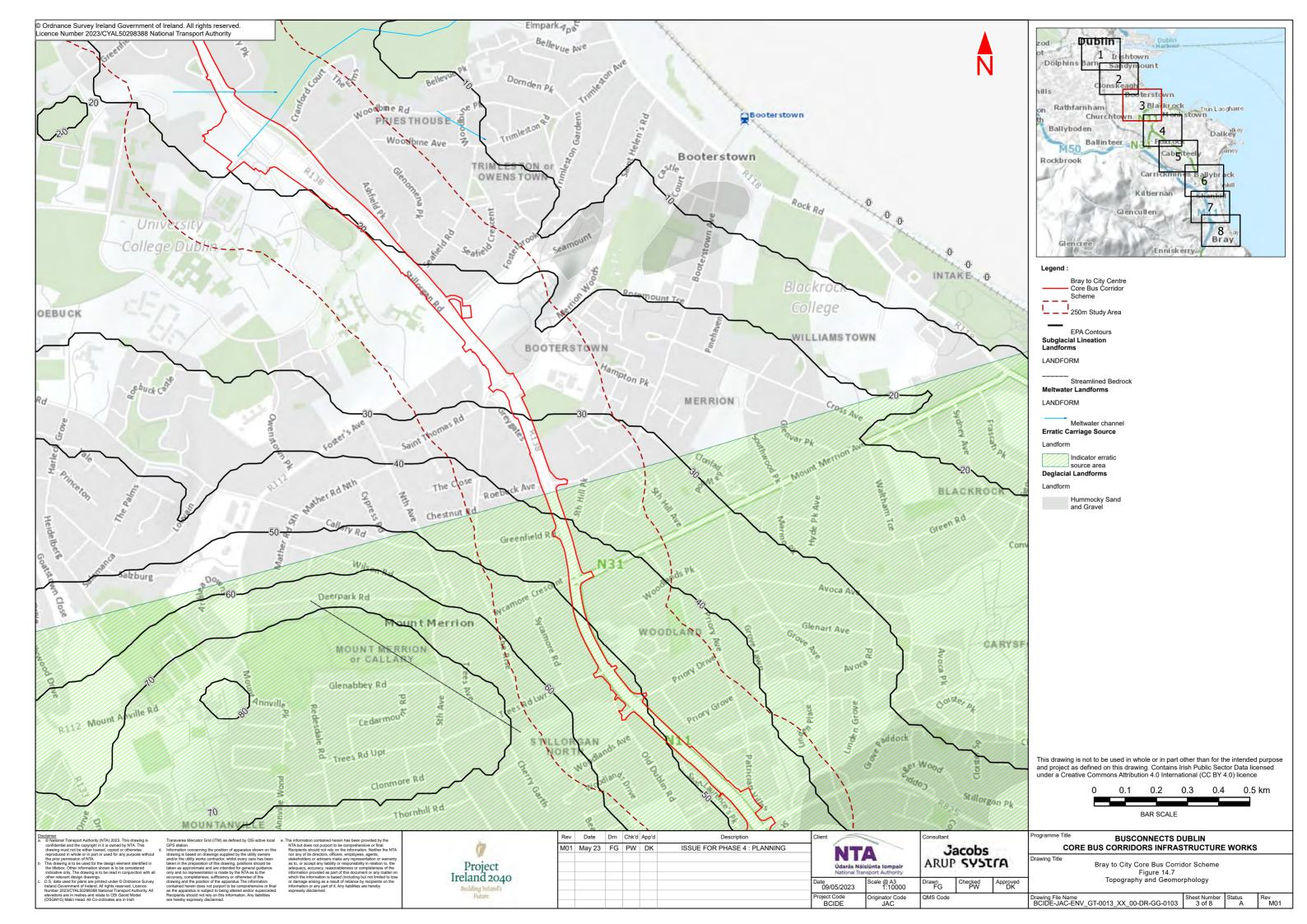
14.7 Topography and Geomorphology

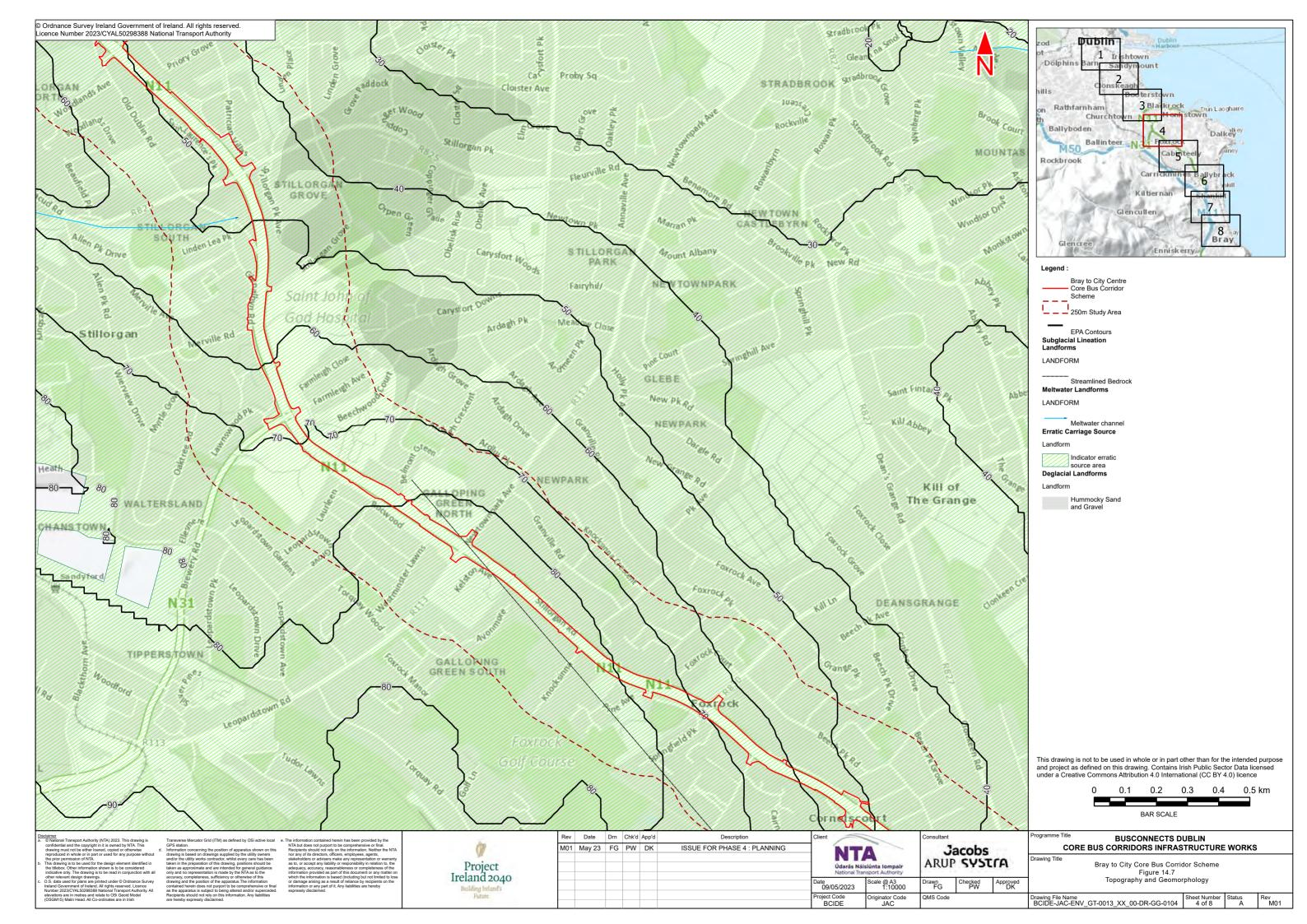


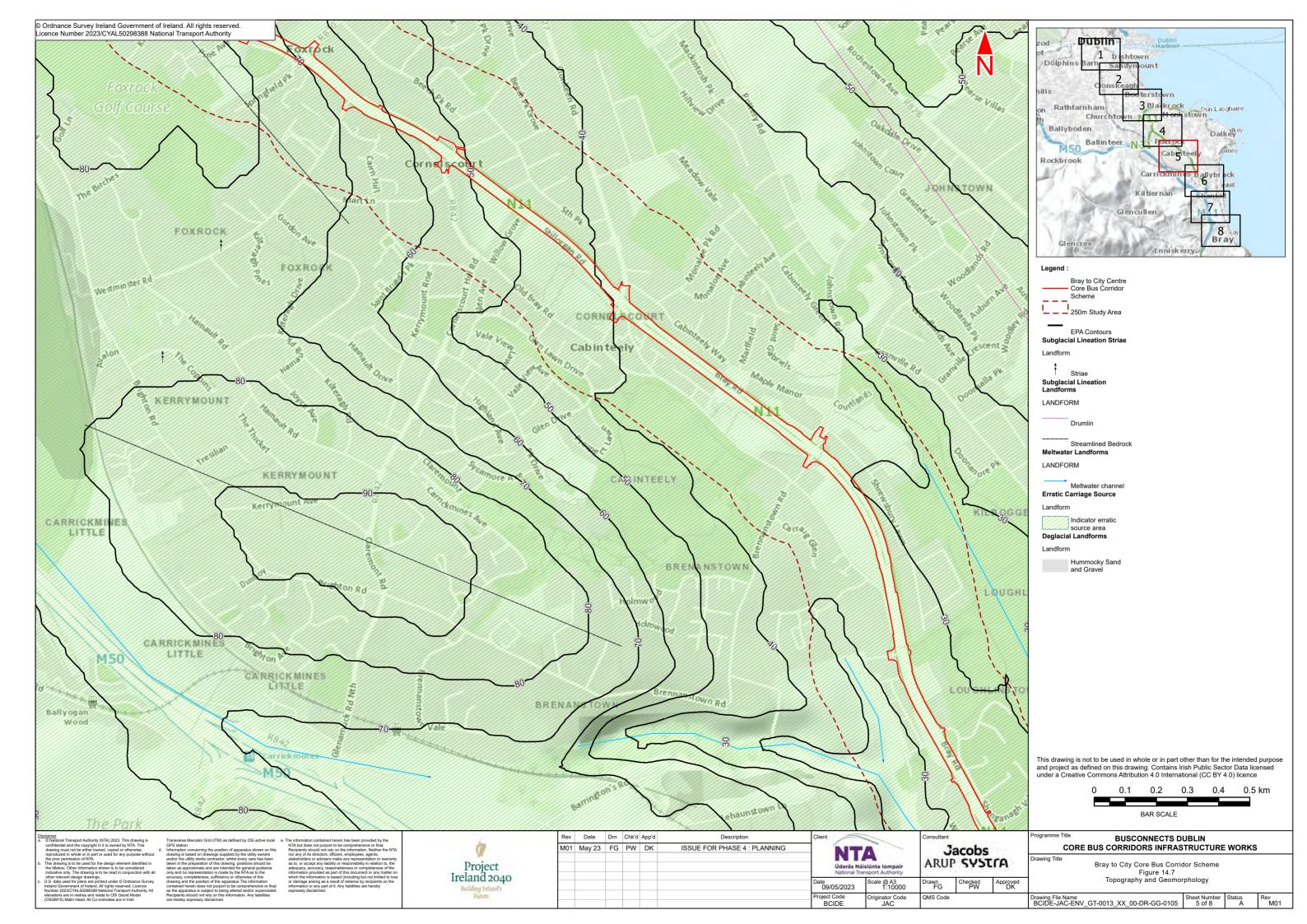


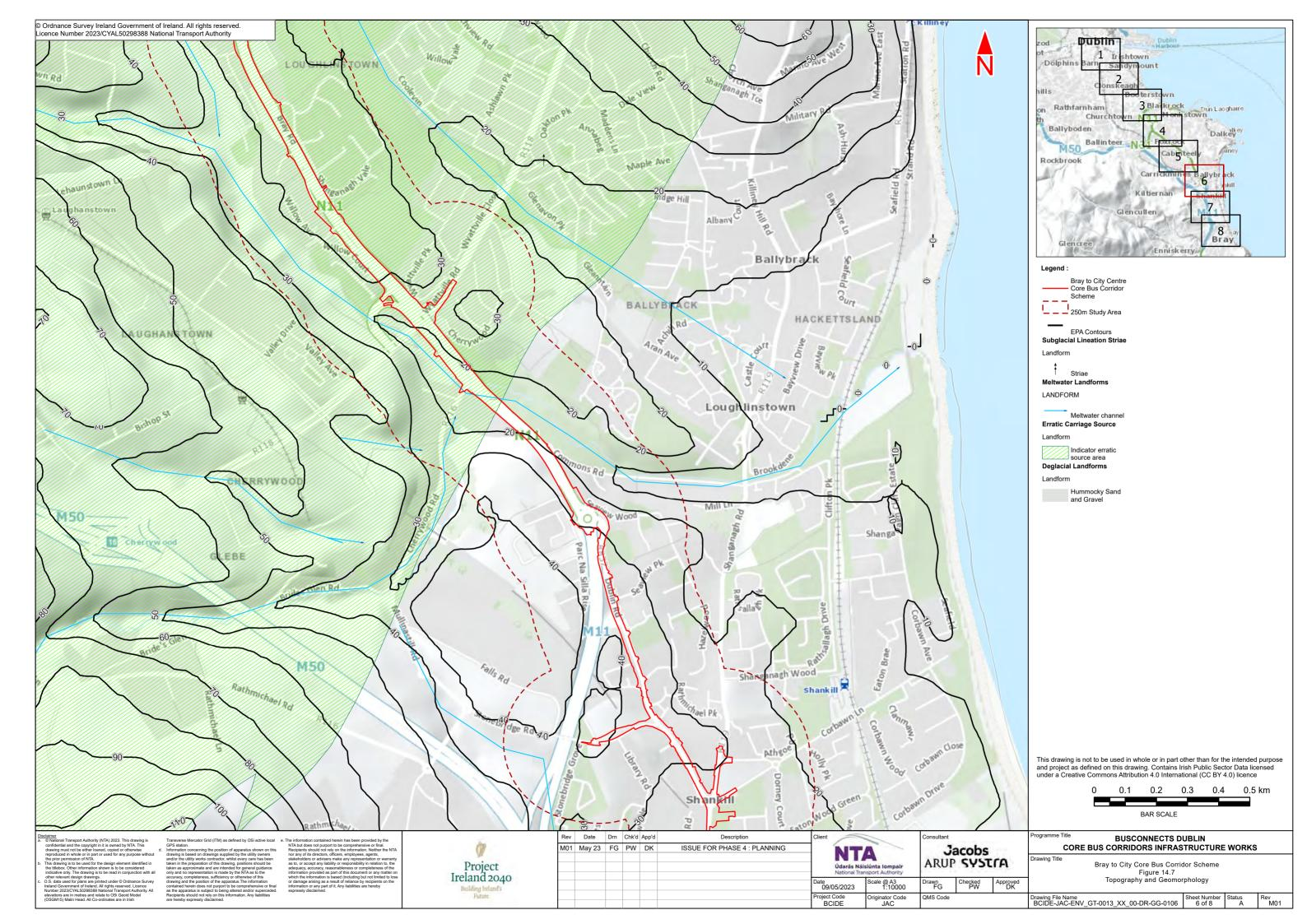


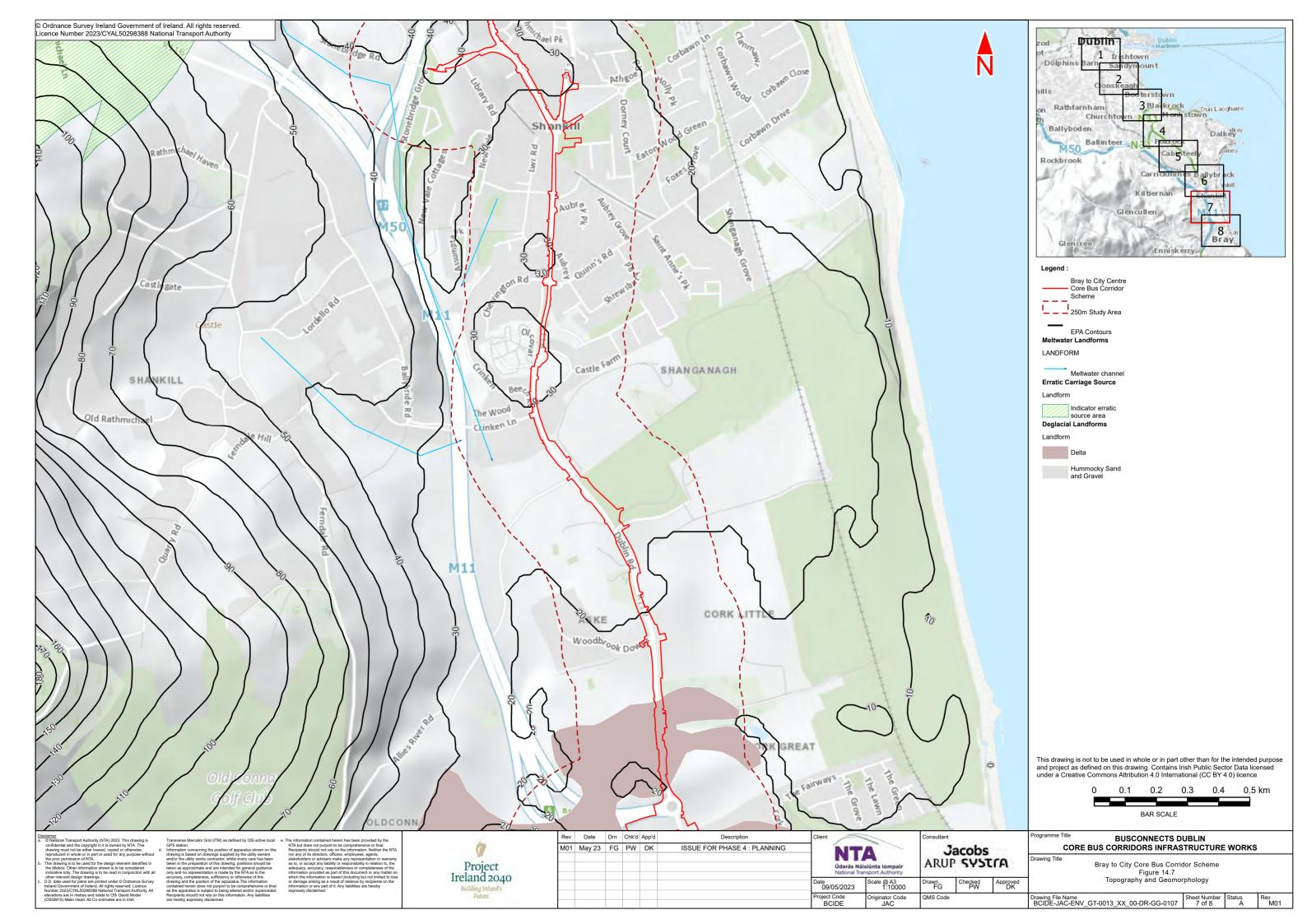


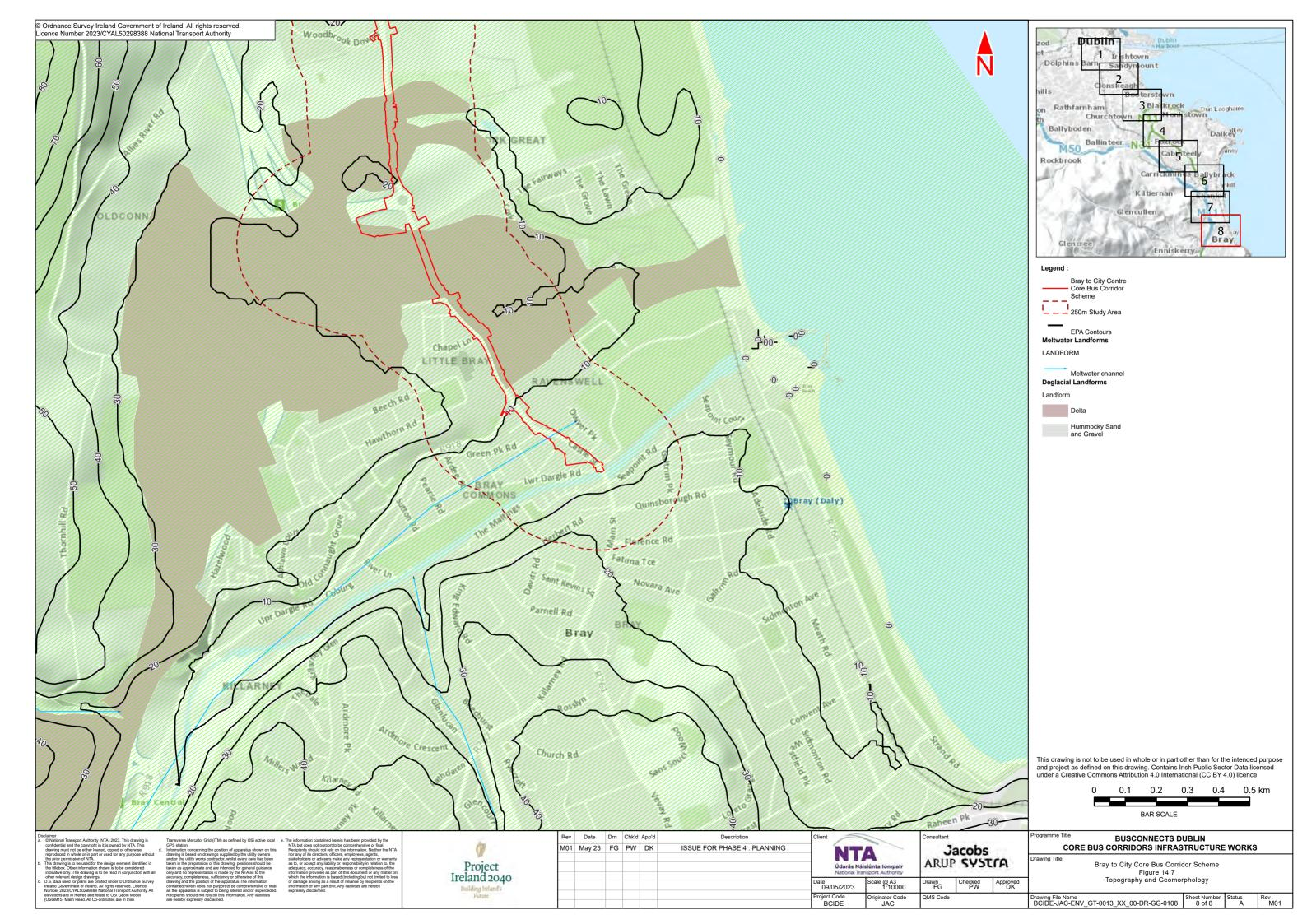










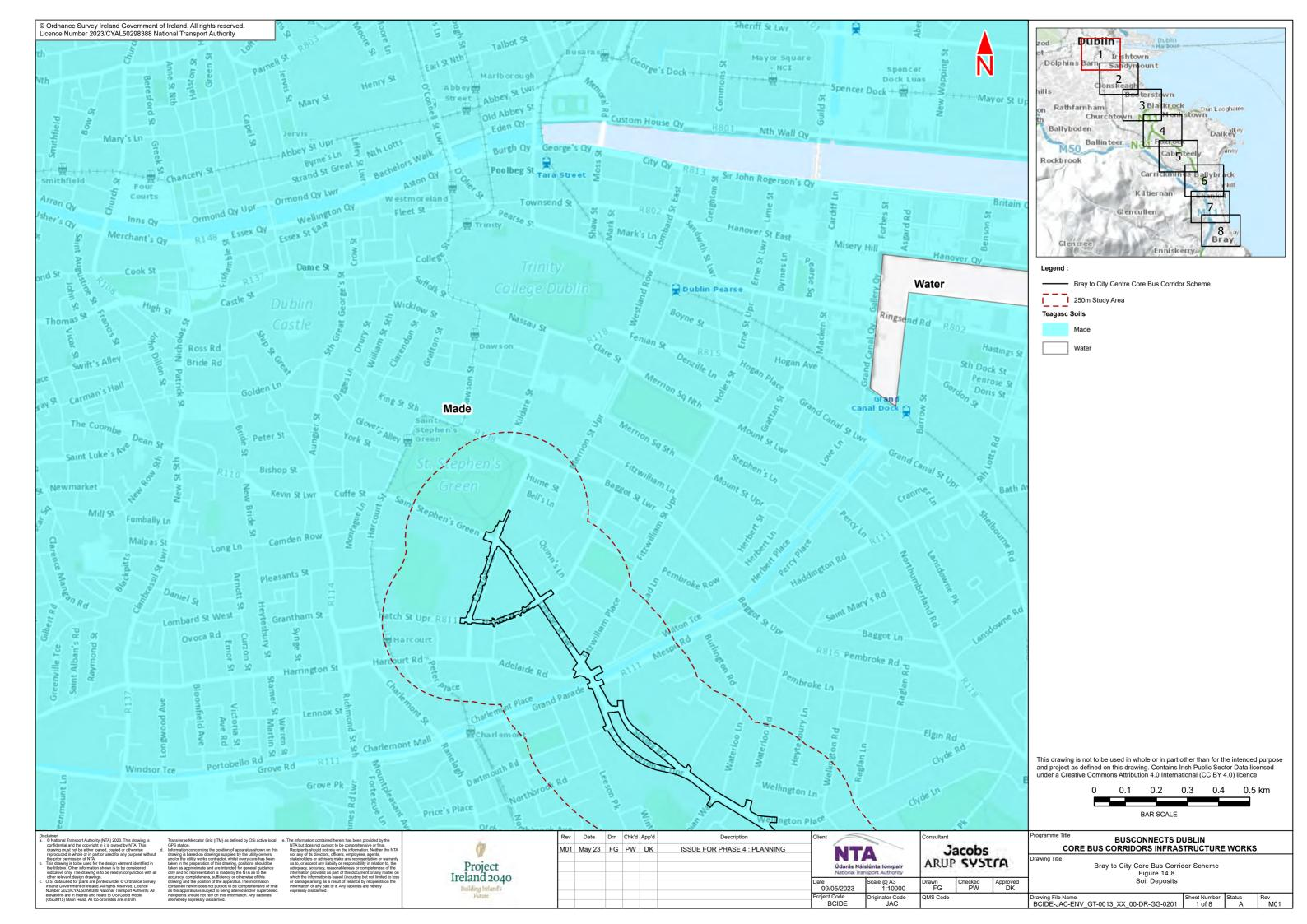


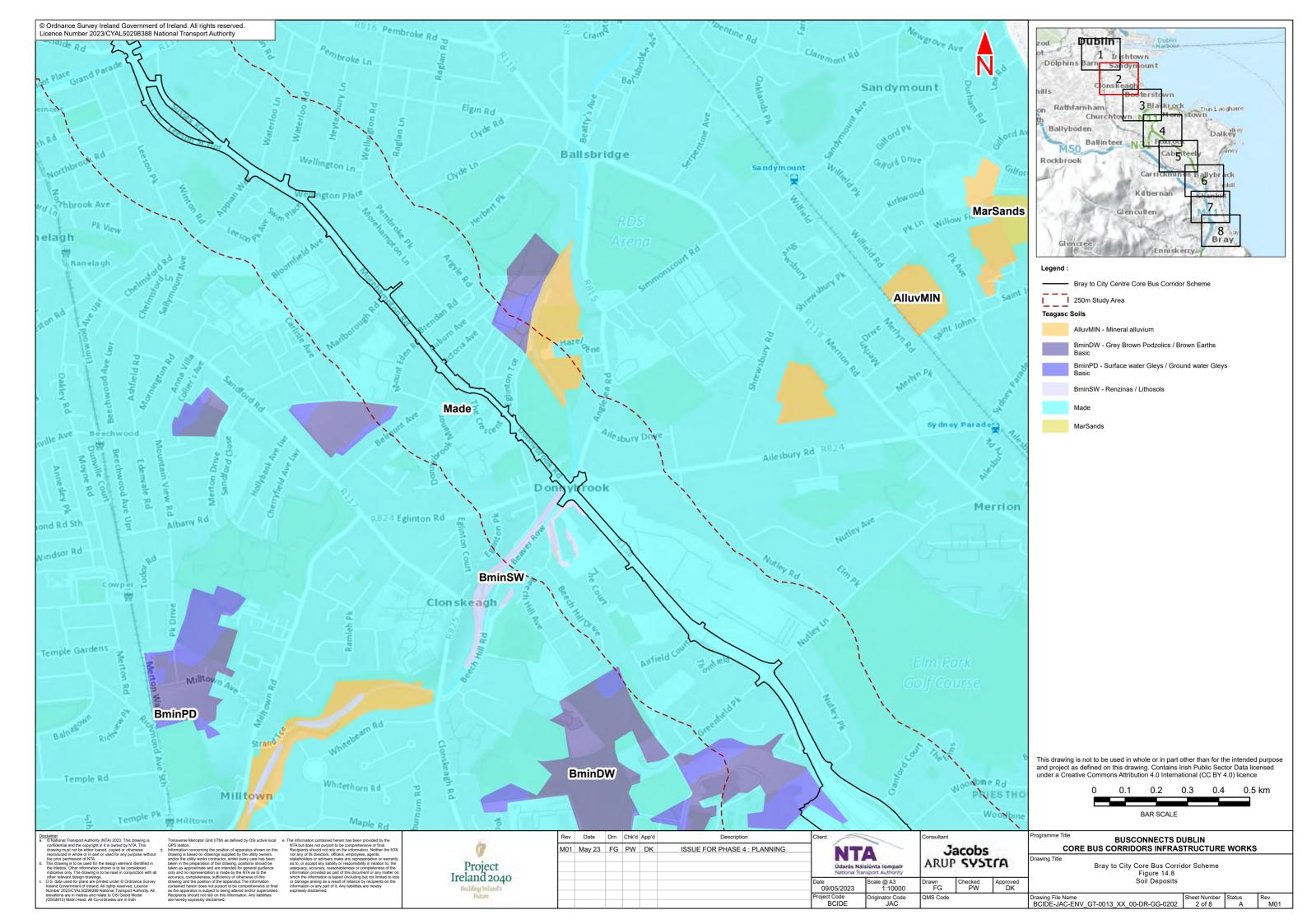


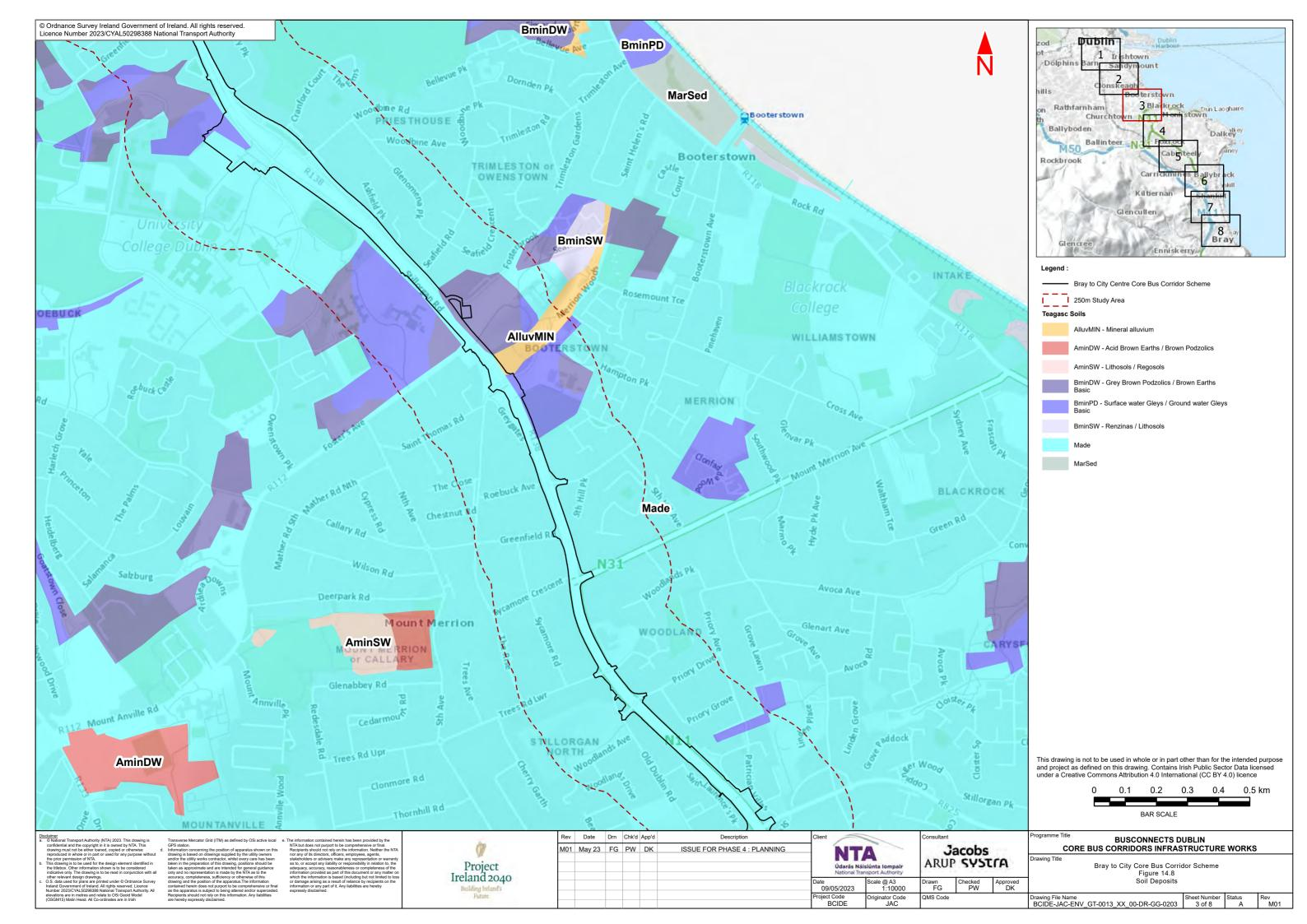
14.8 Soil Deposits

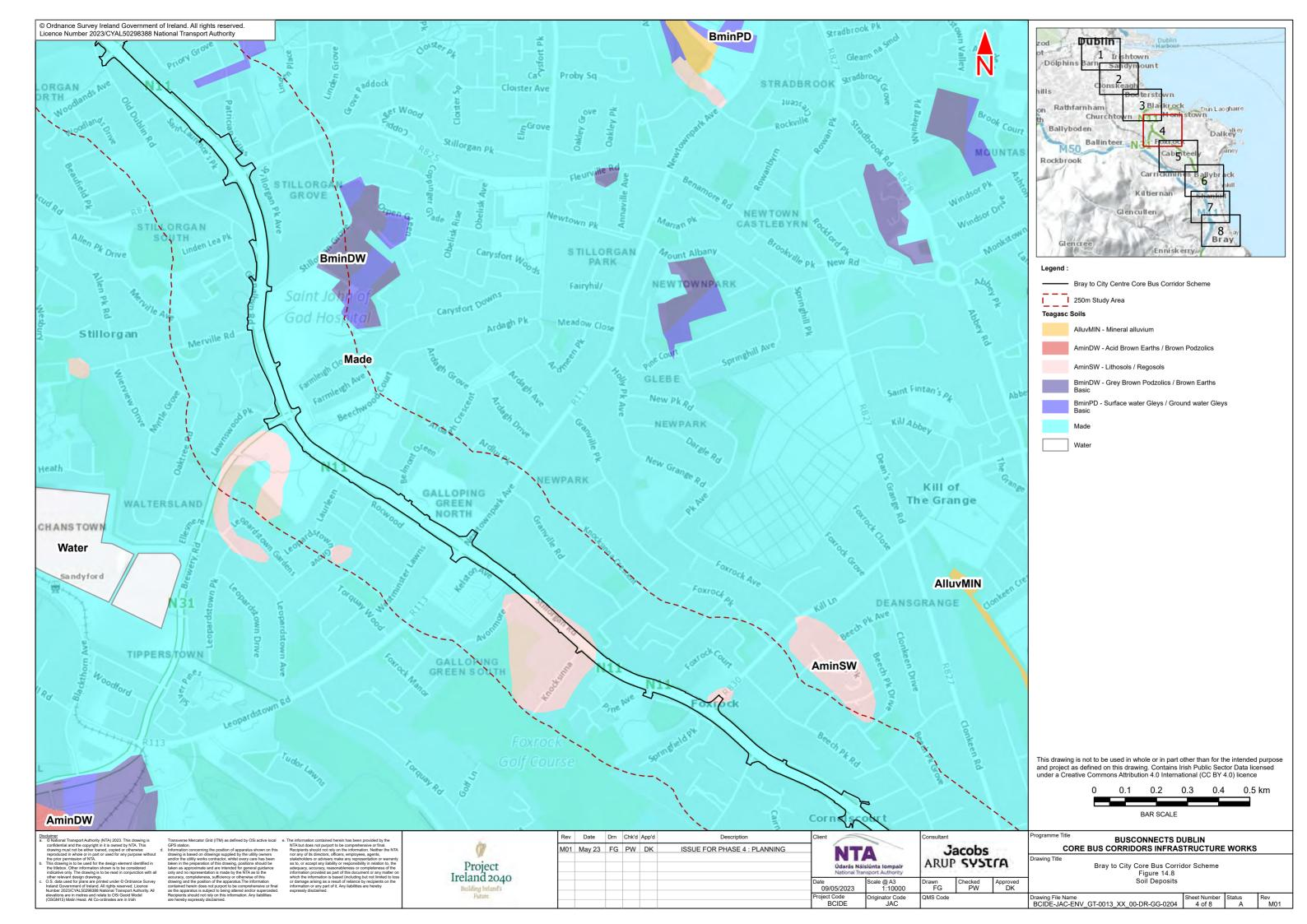


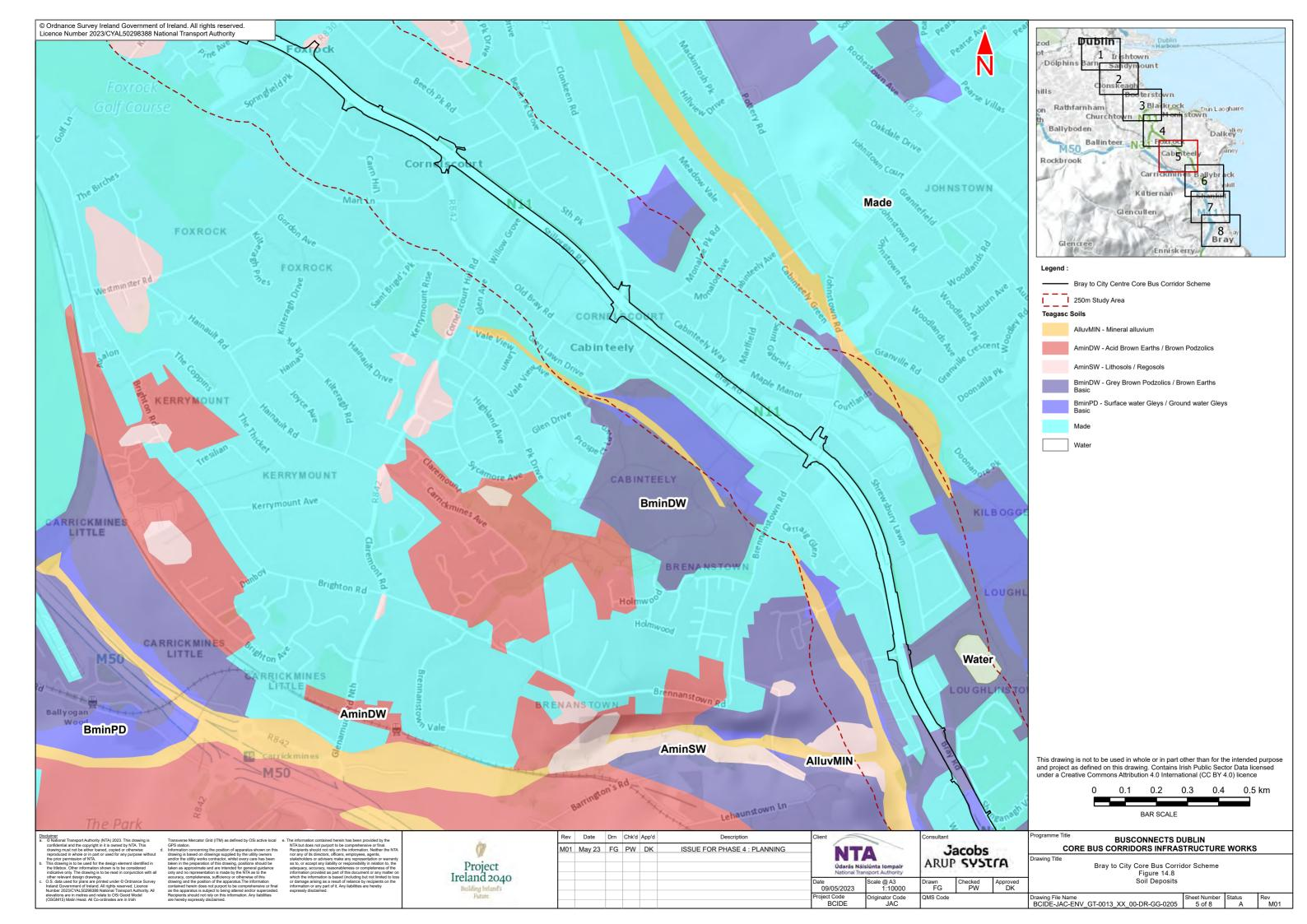


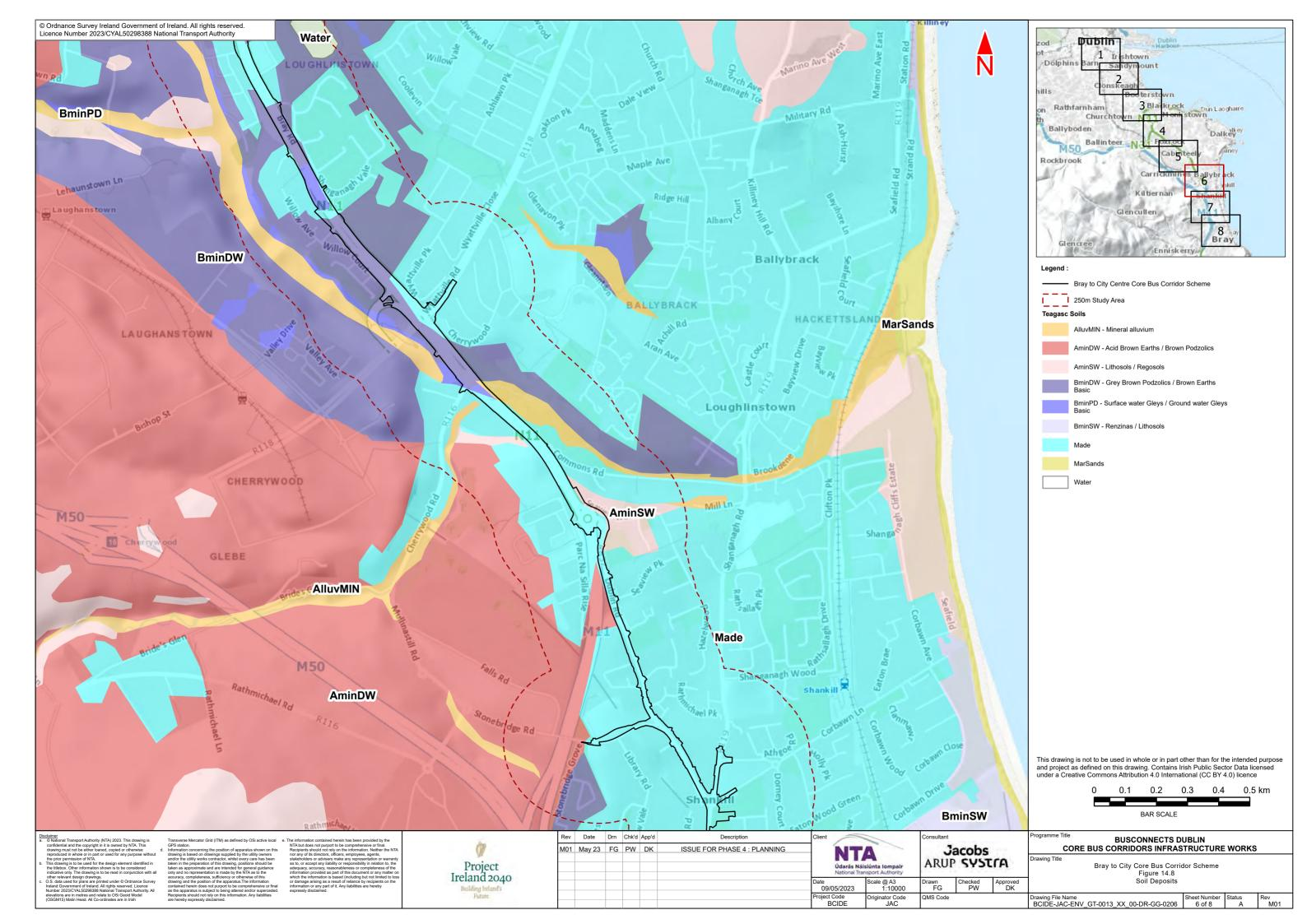


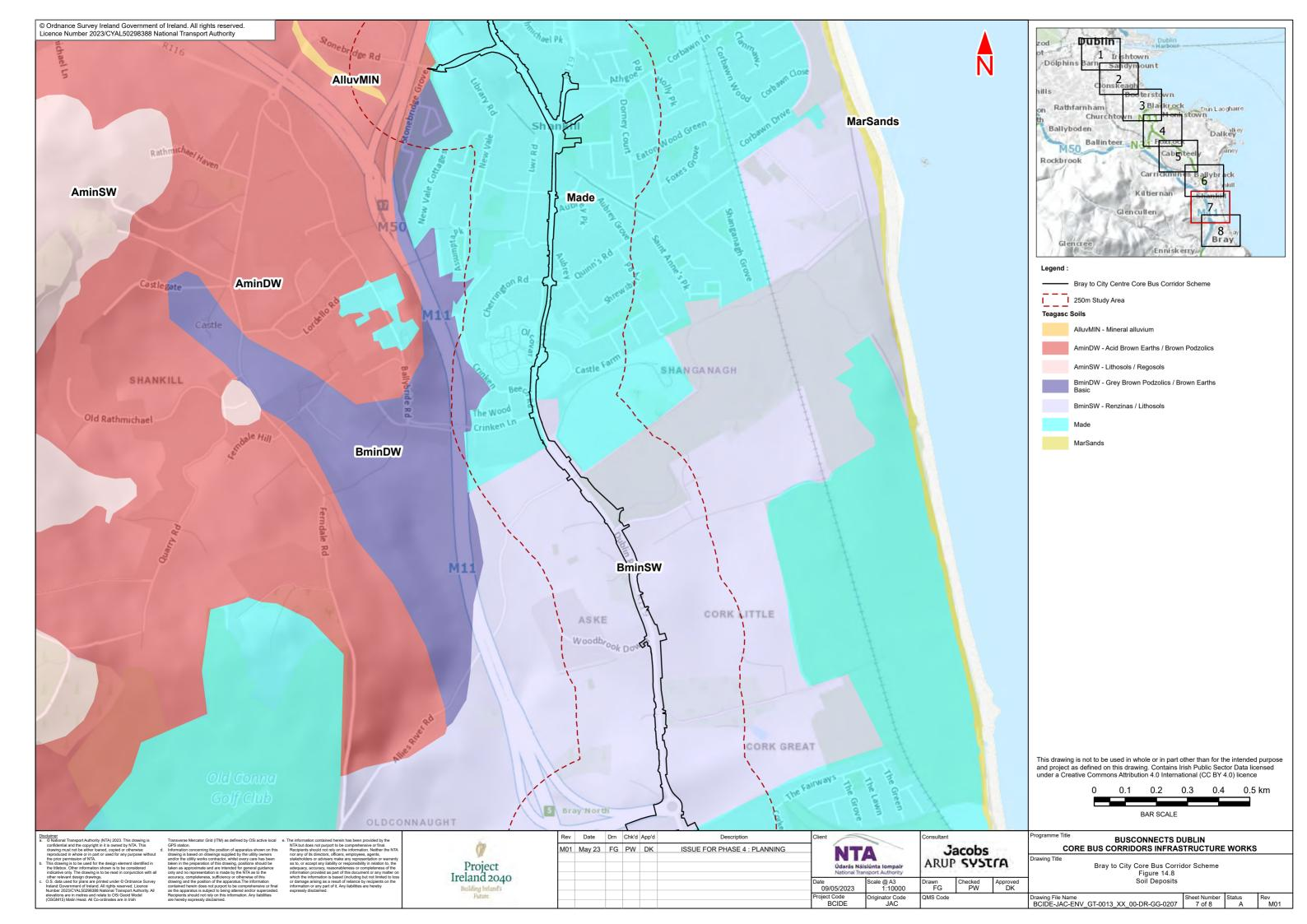


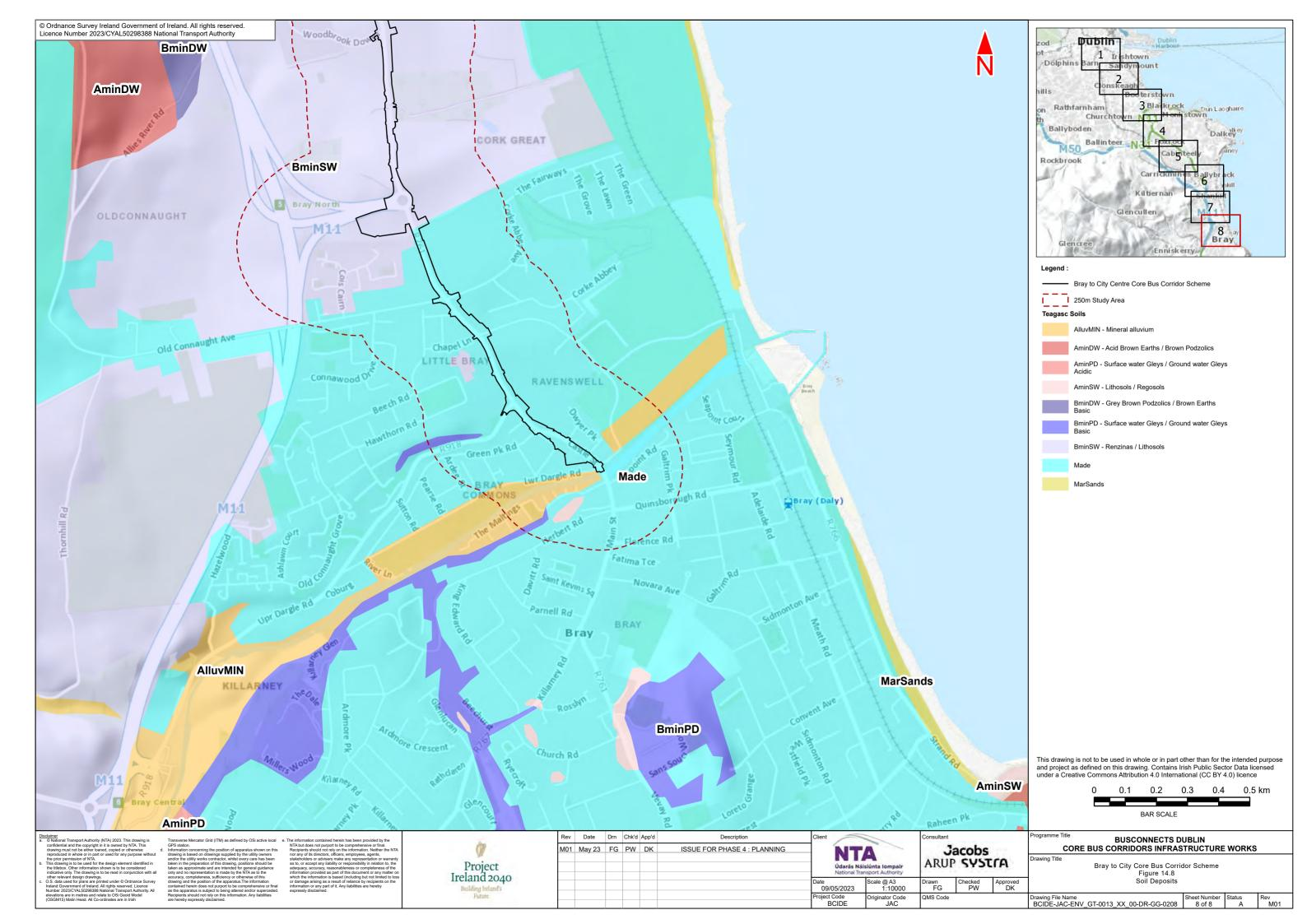








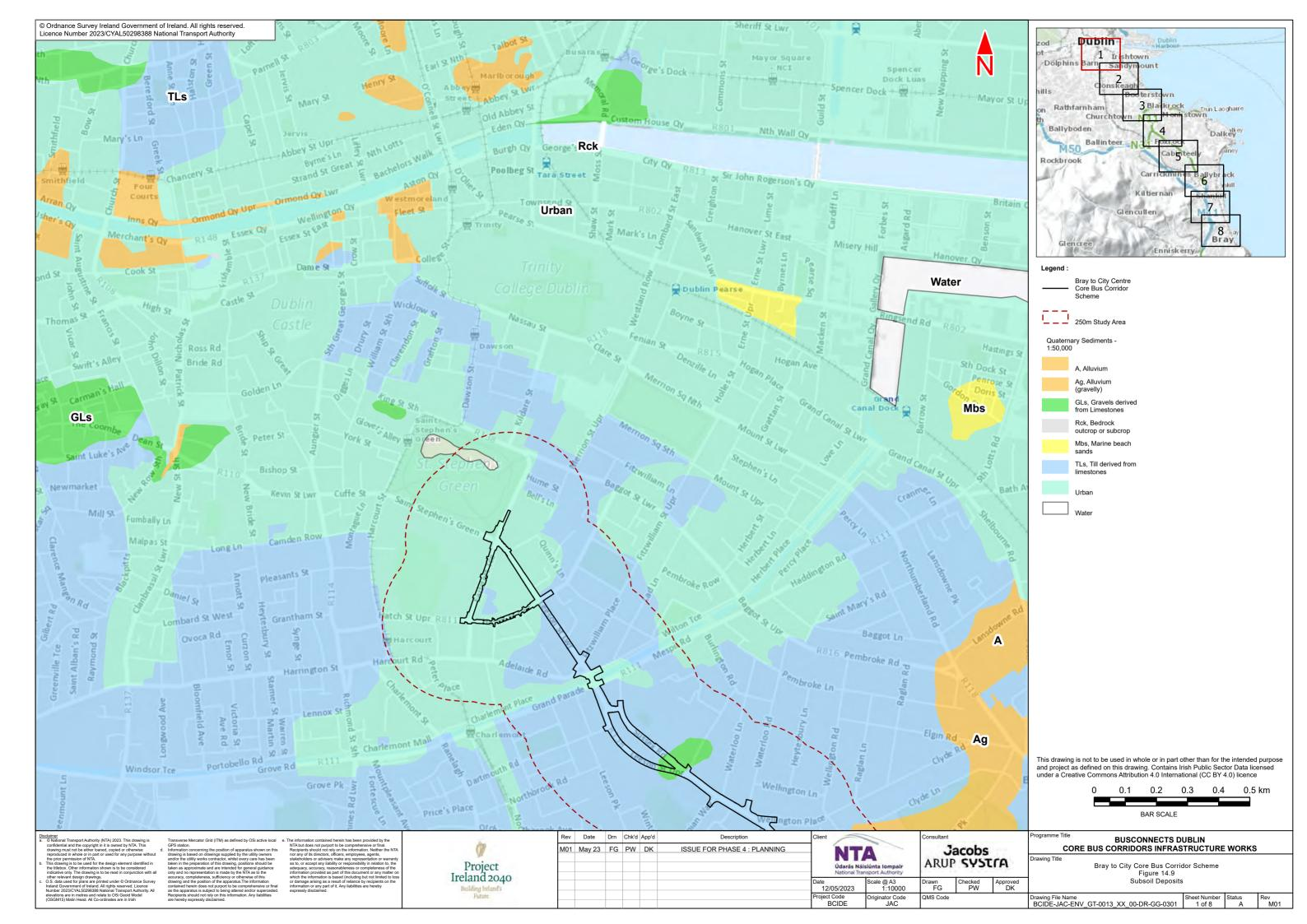


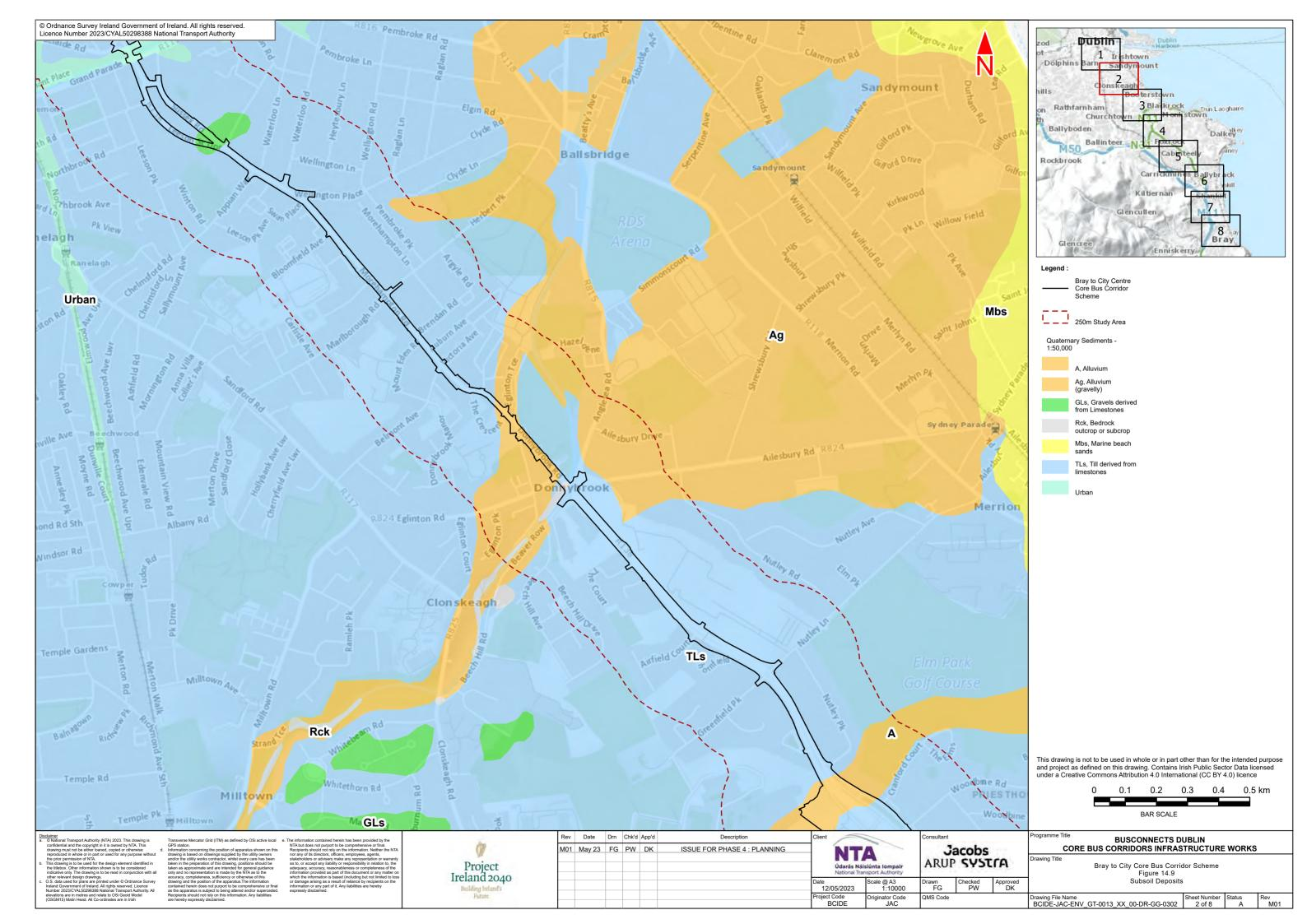


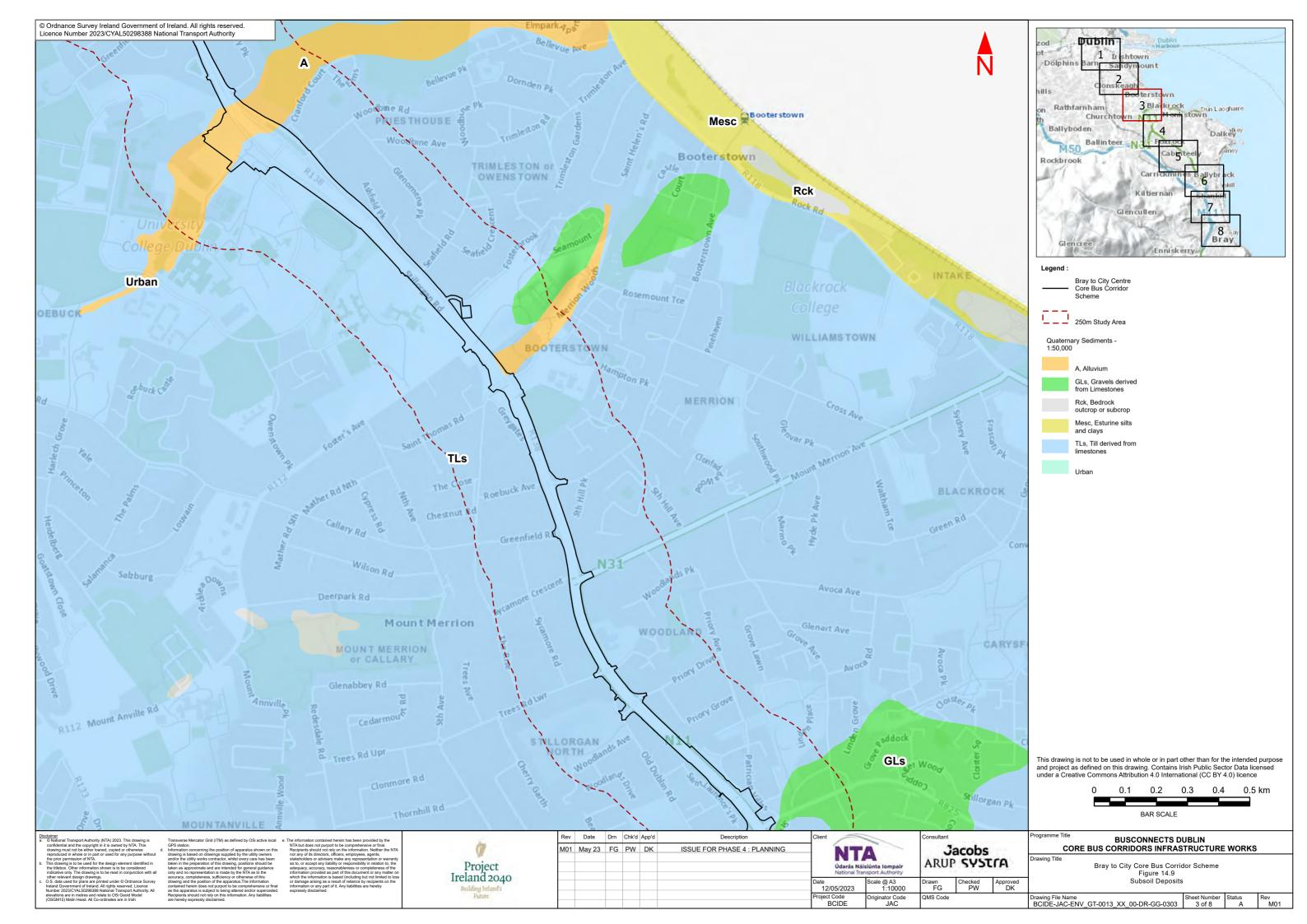
14.9 Subsoil Deposits

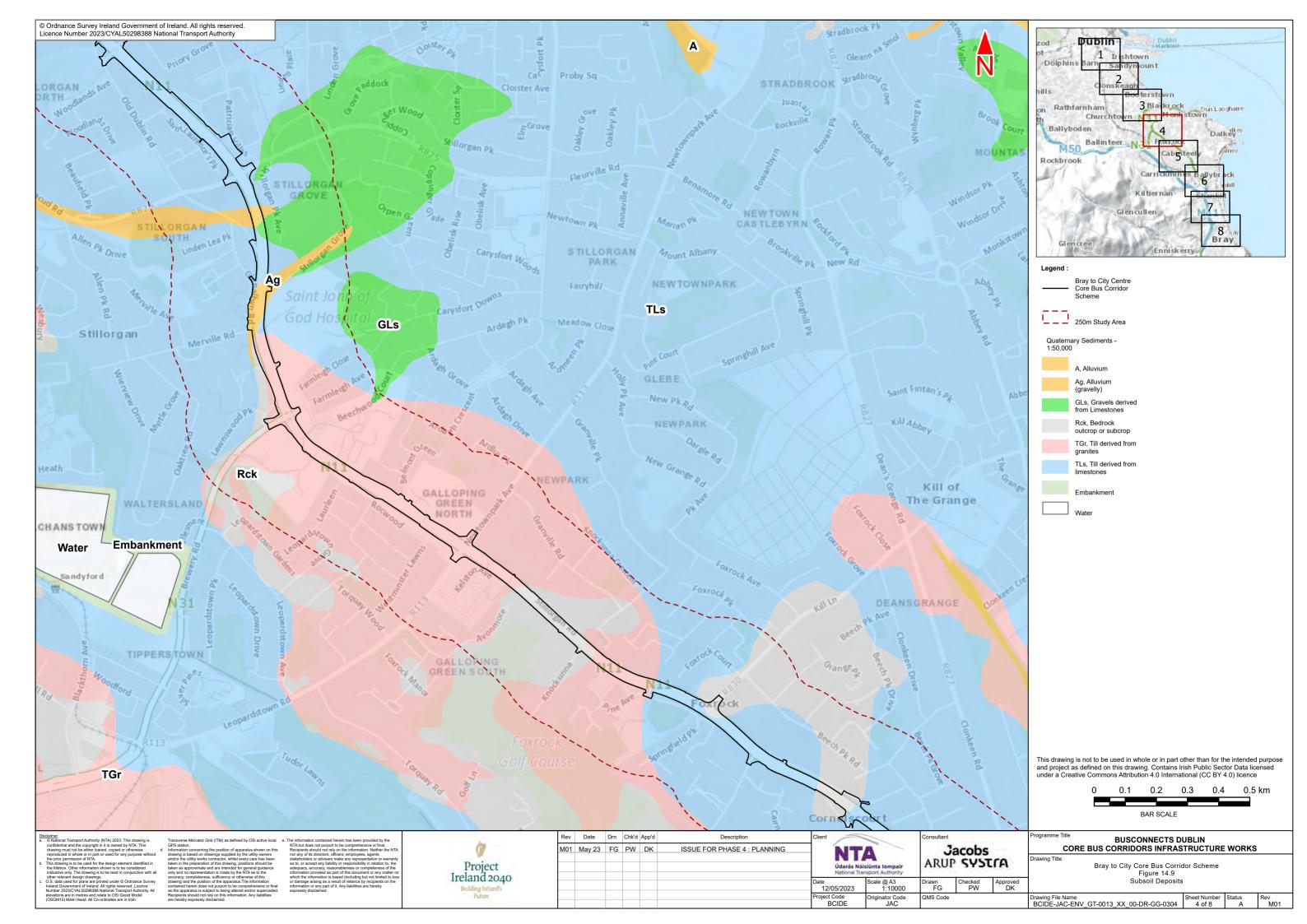


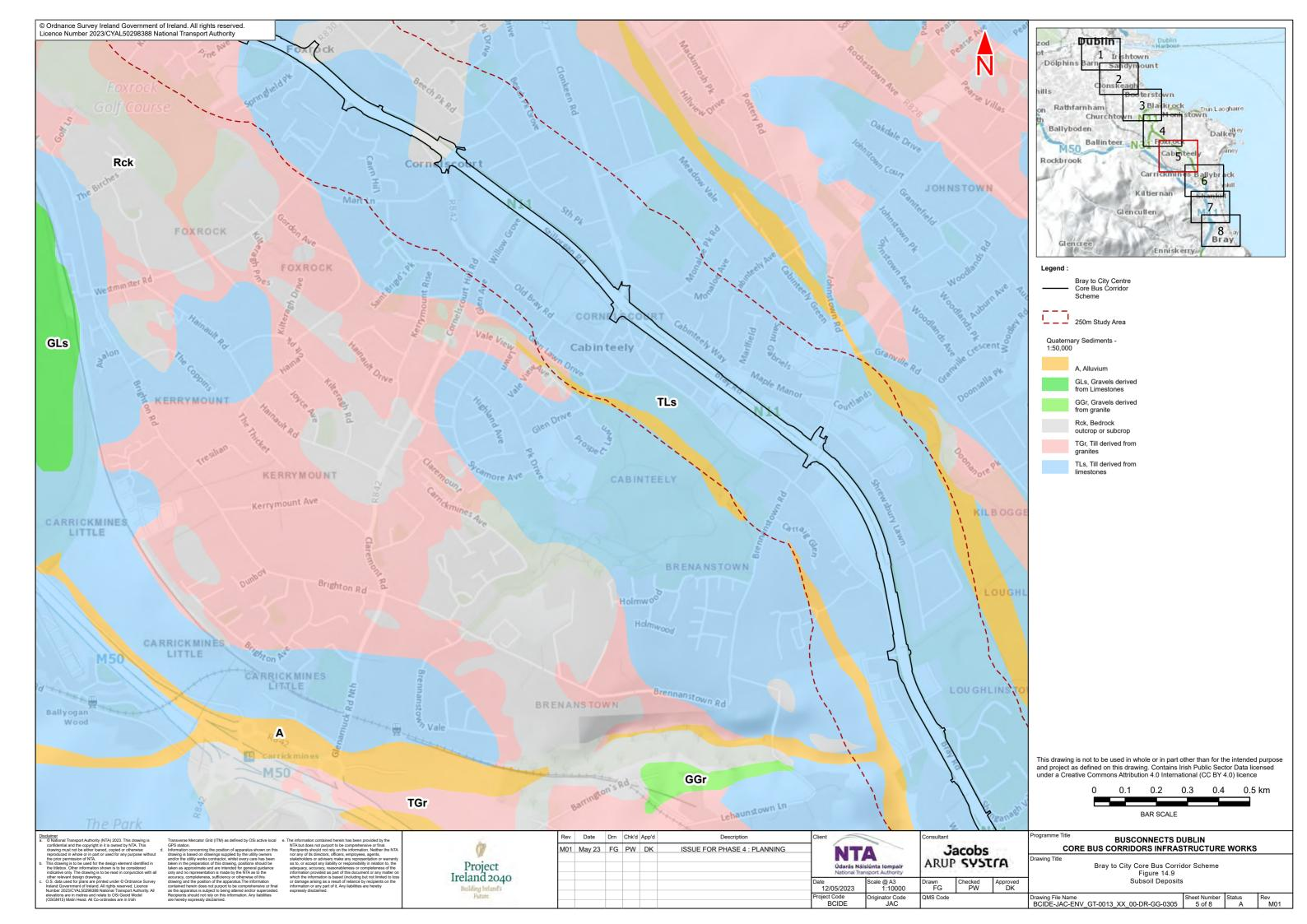


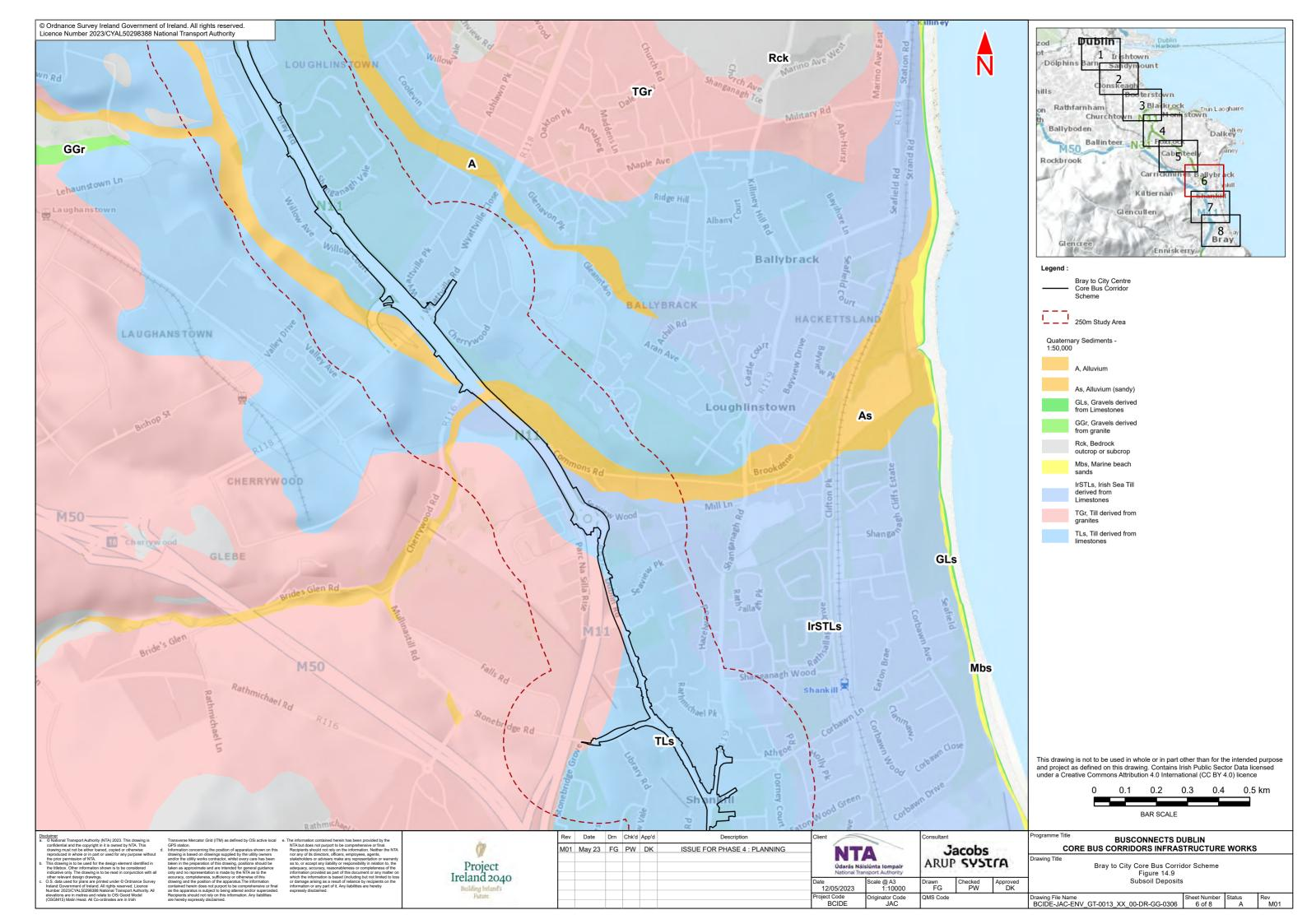


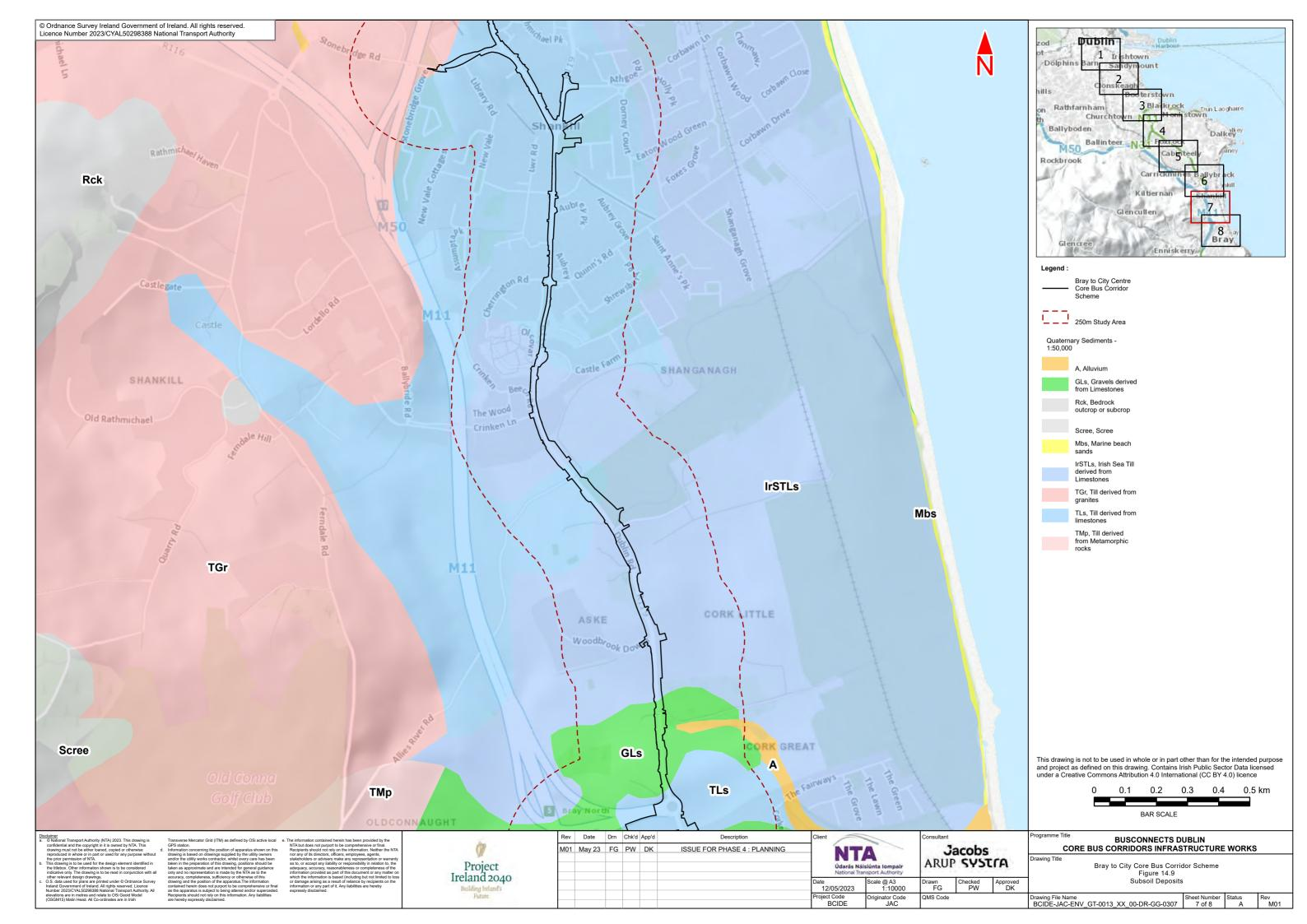


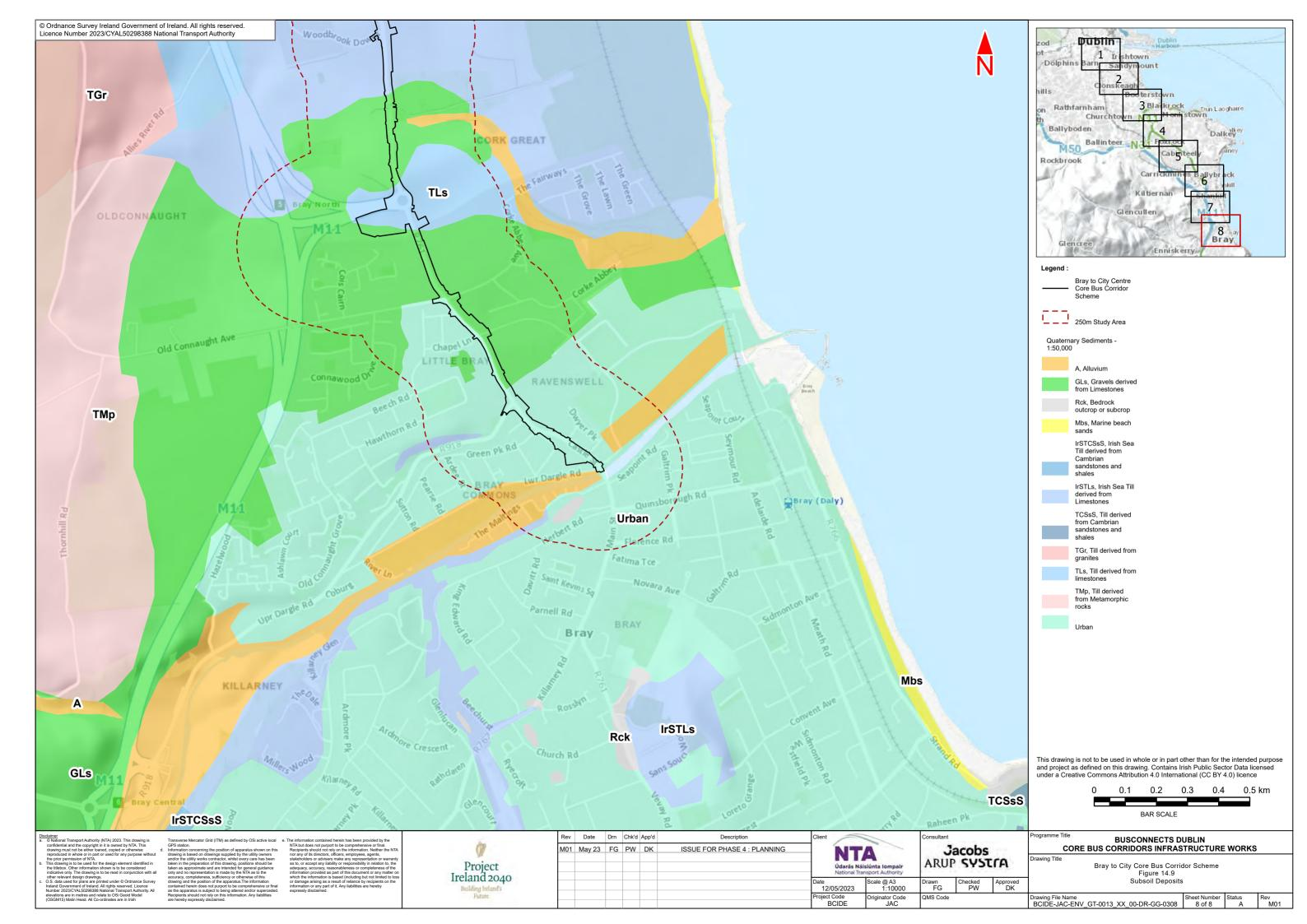









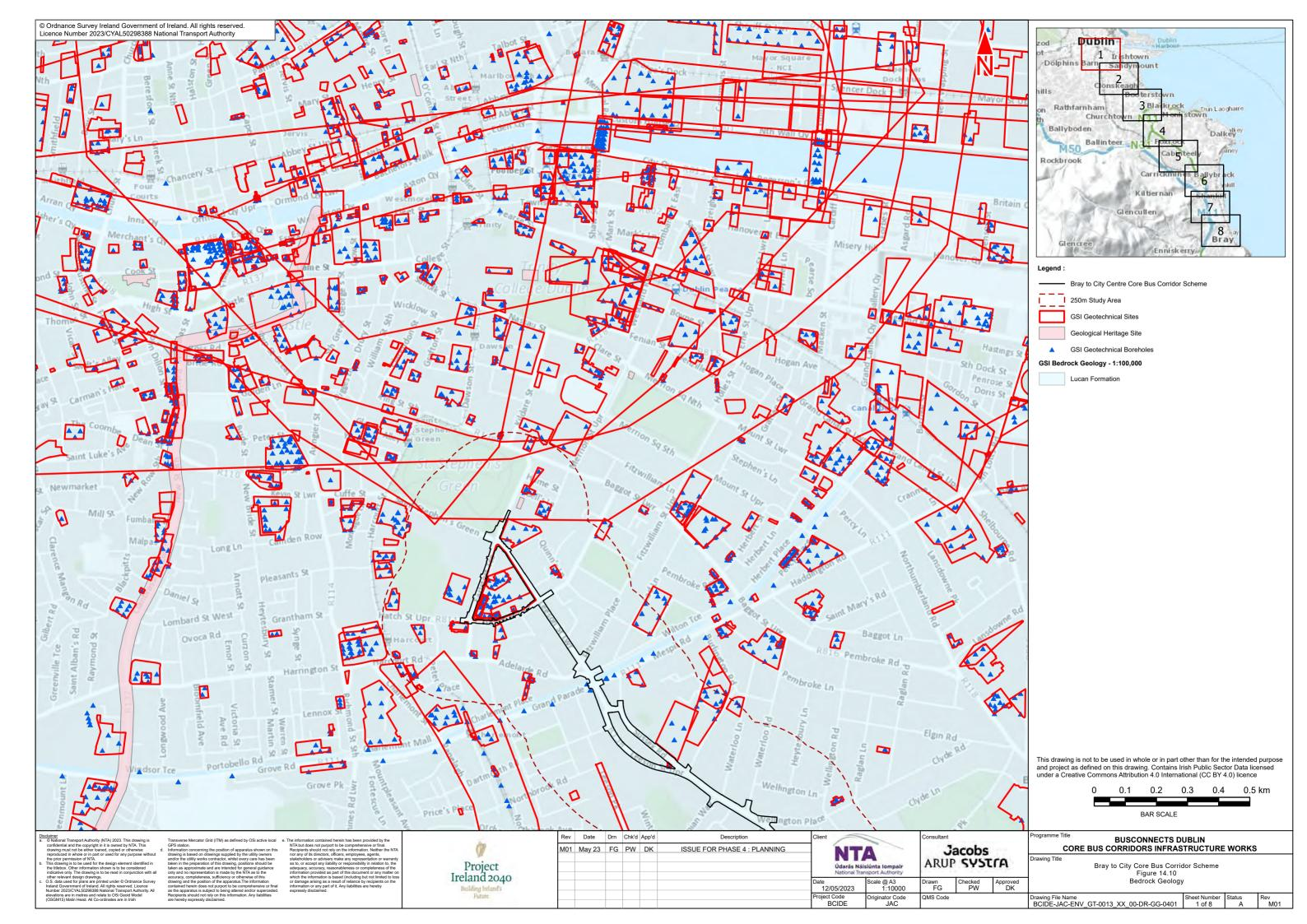


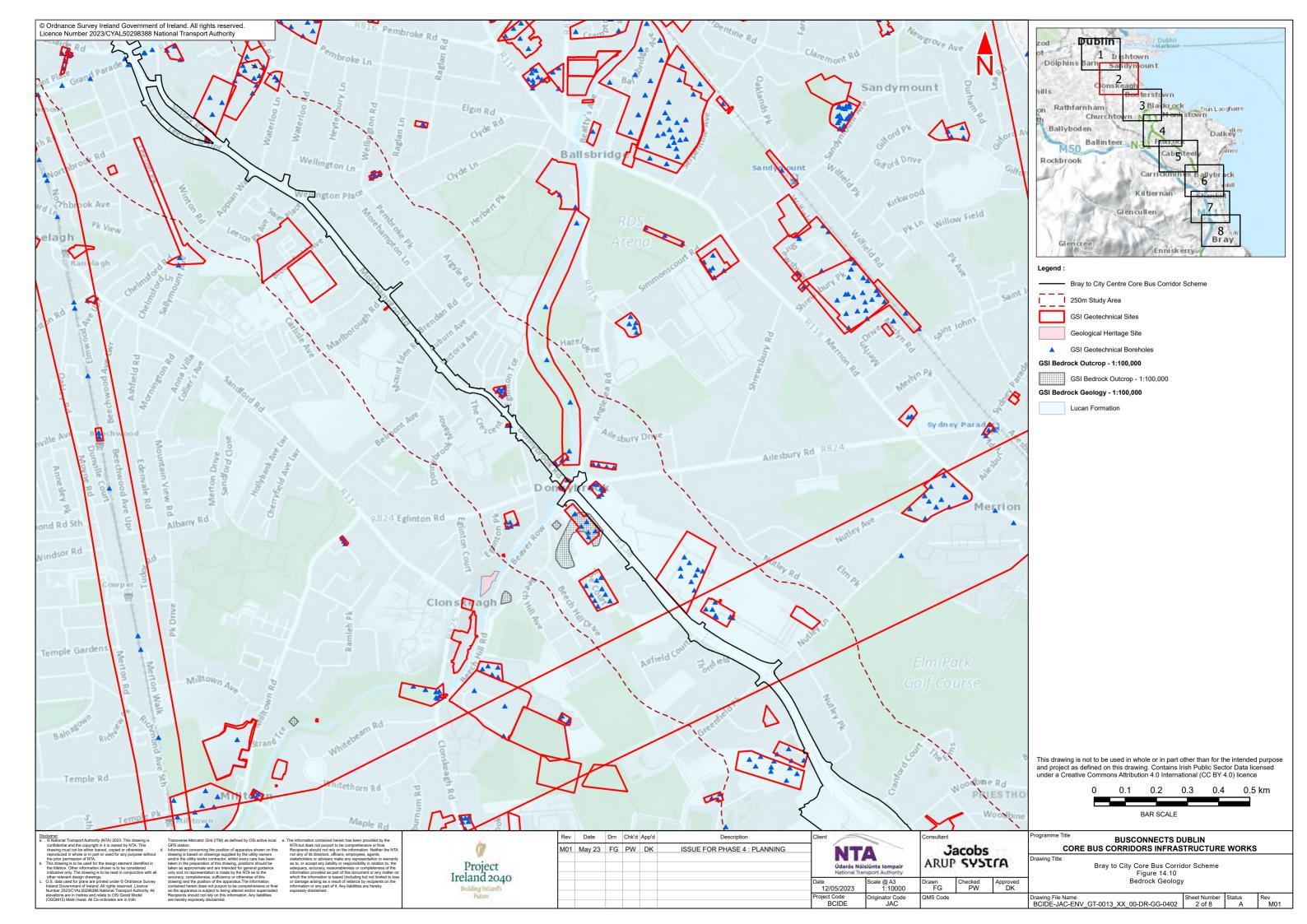


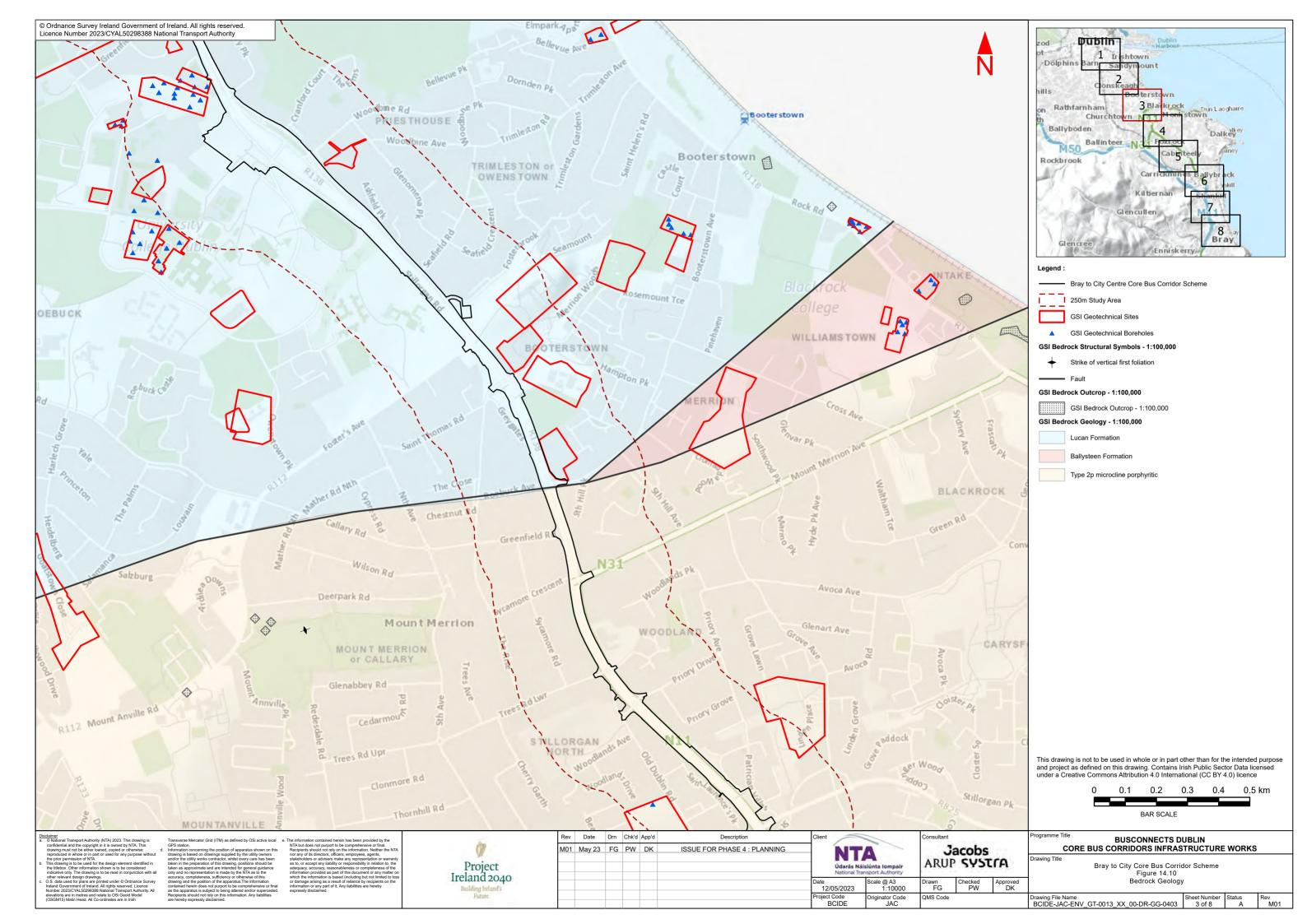
14.10 Bedrock Geology

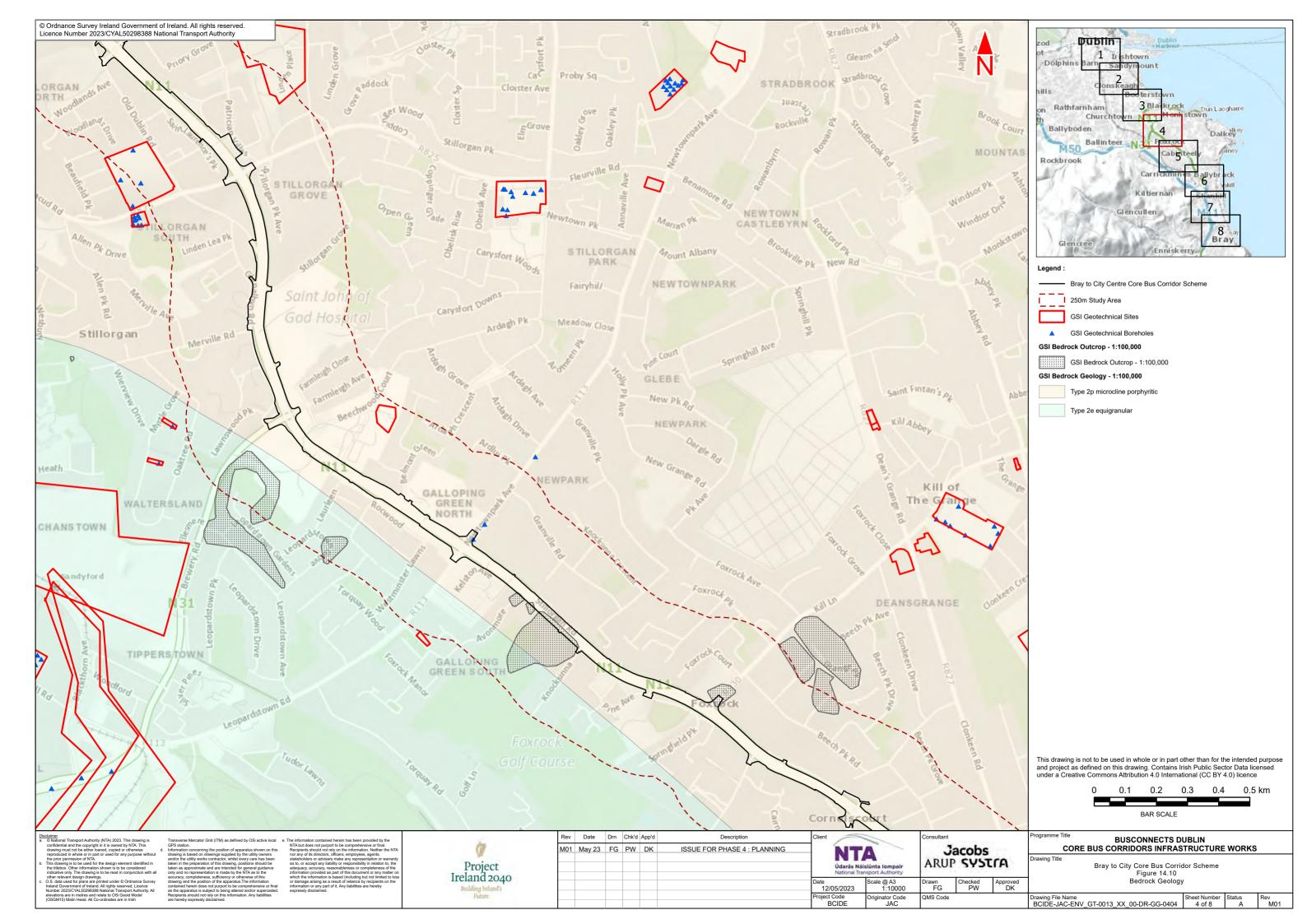


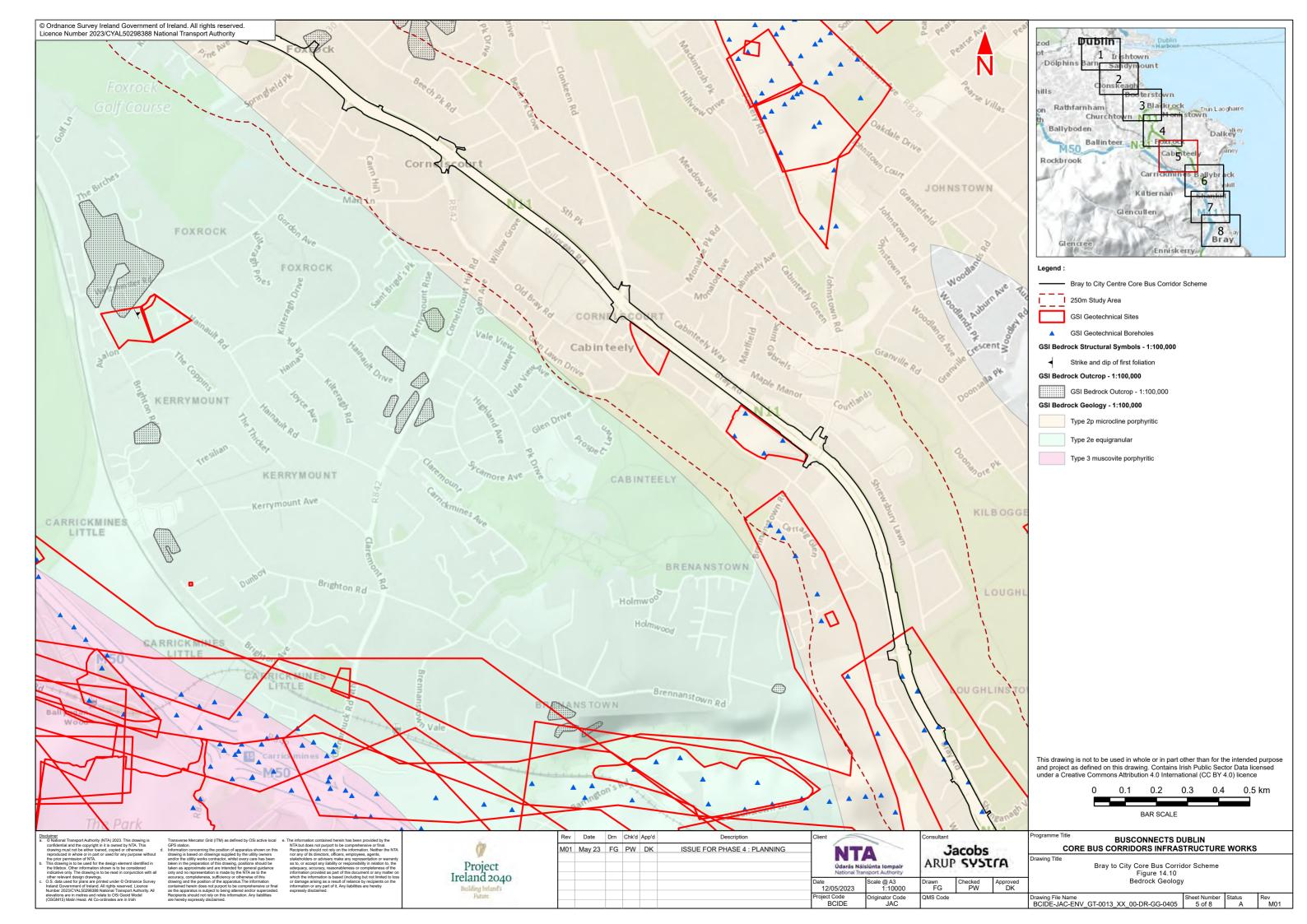


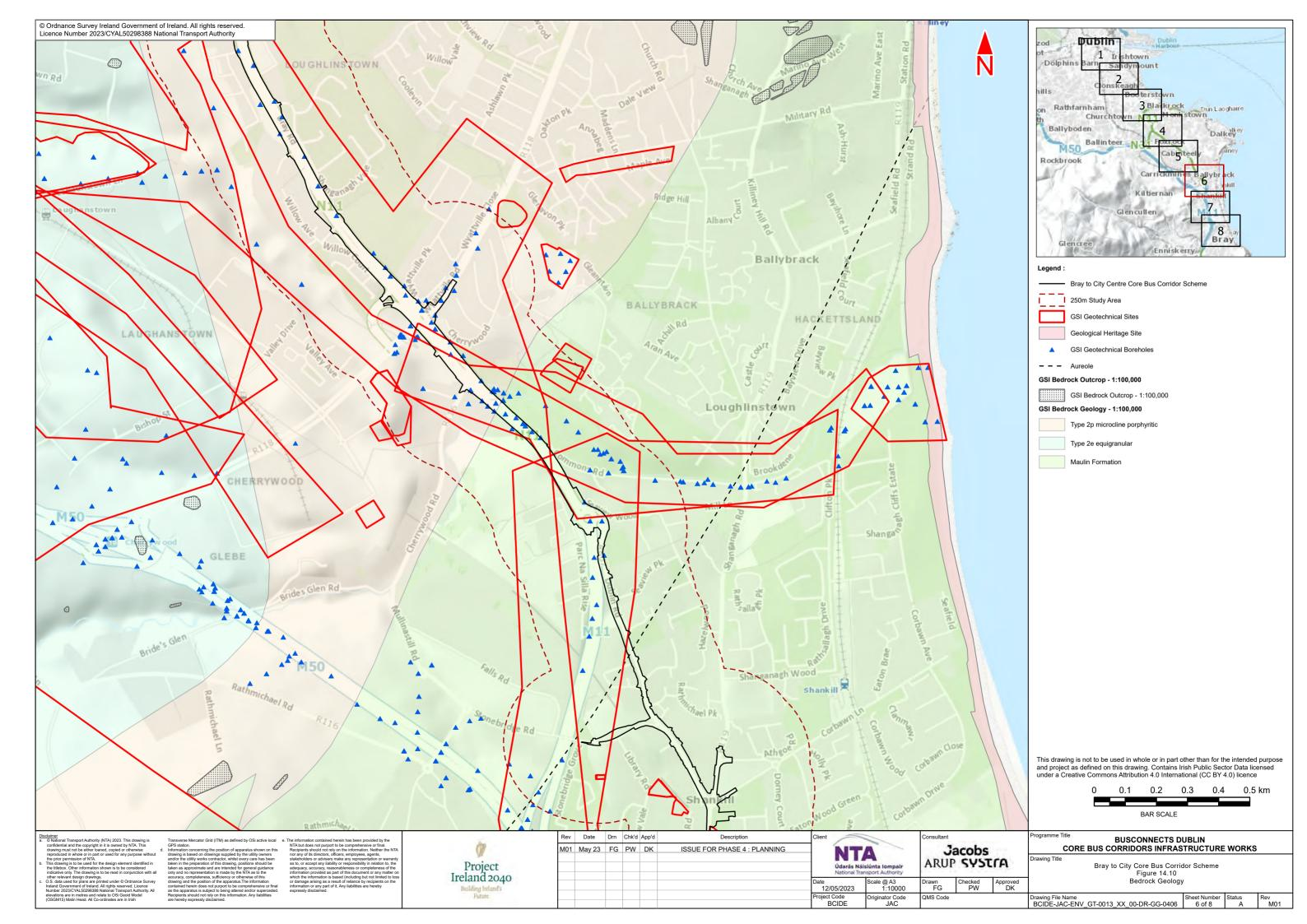


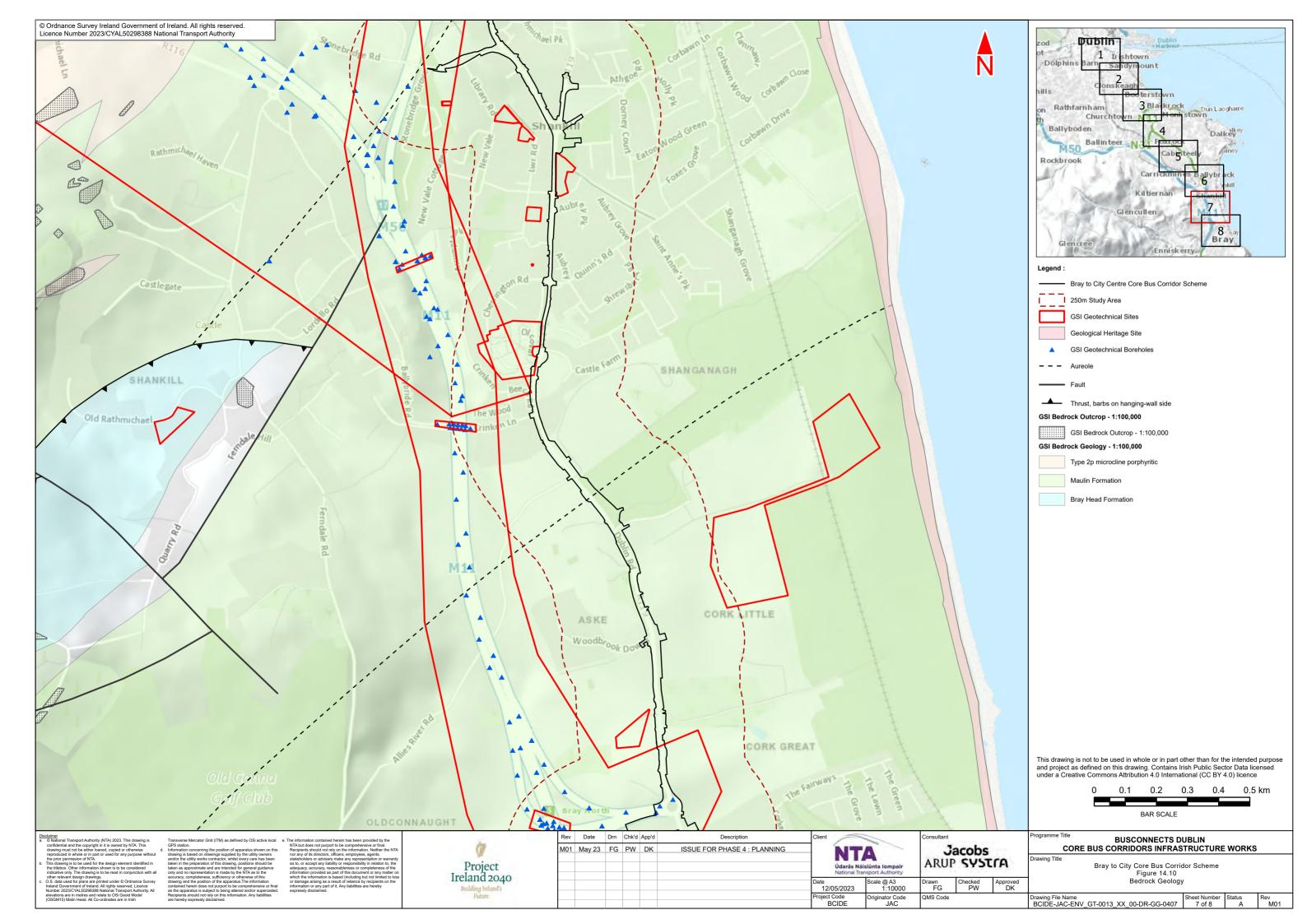


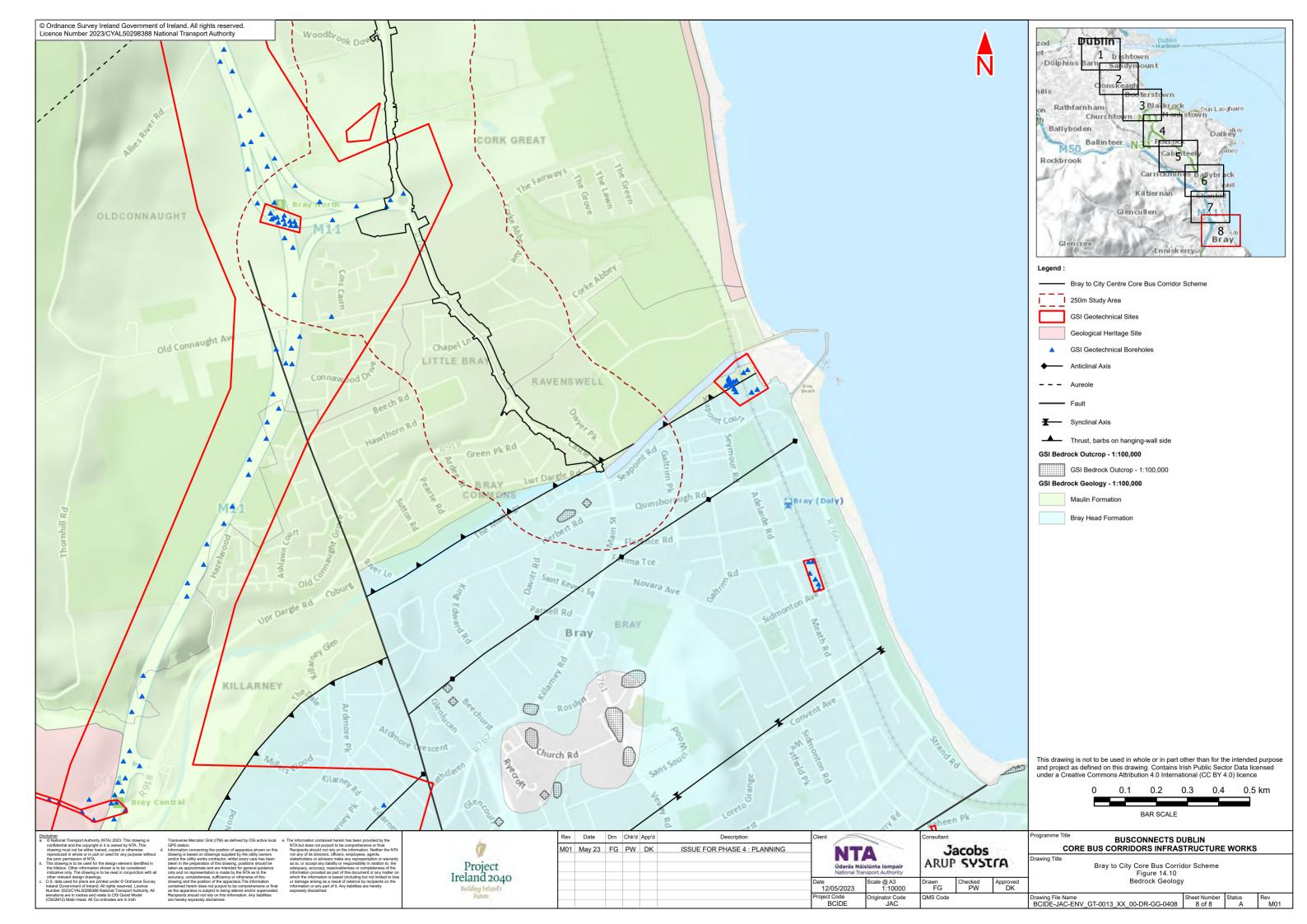




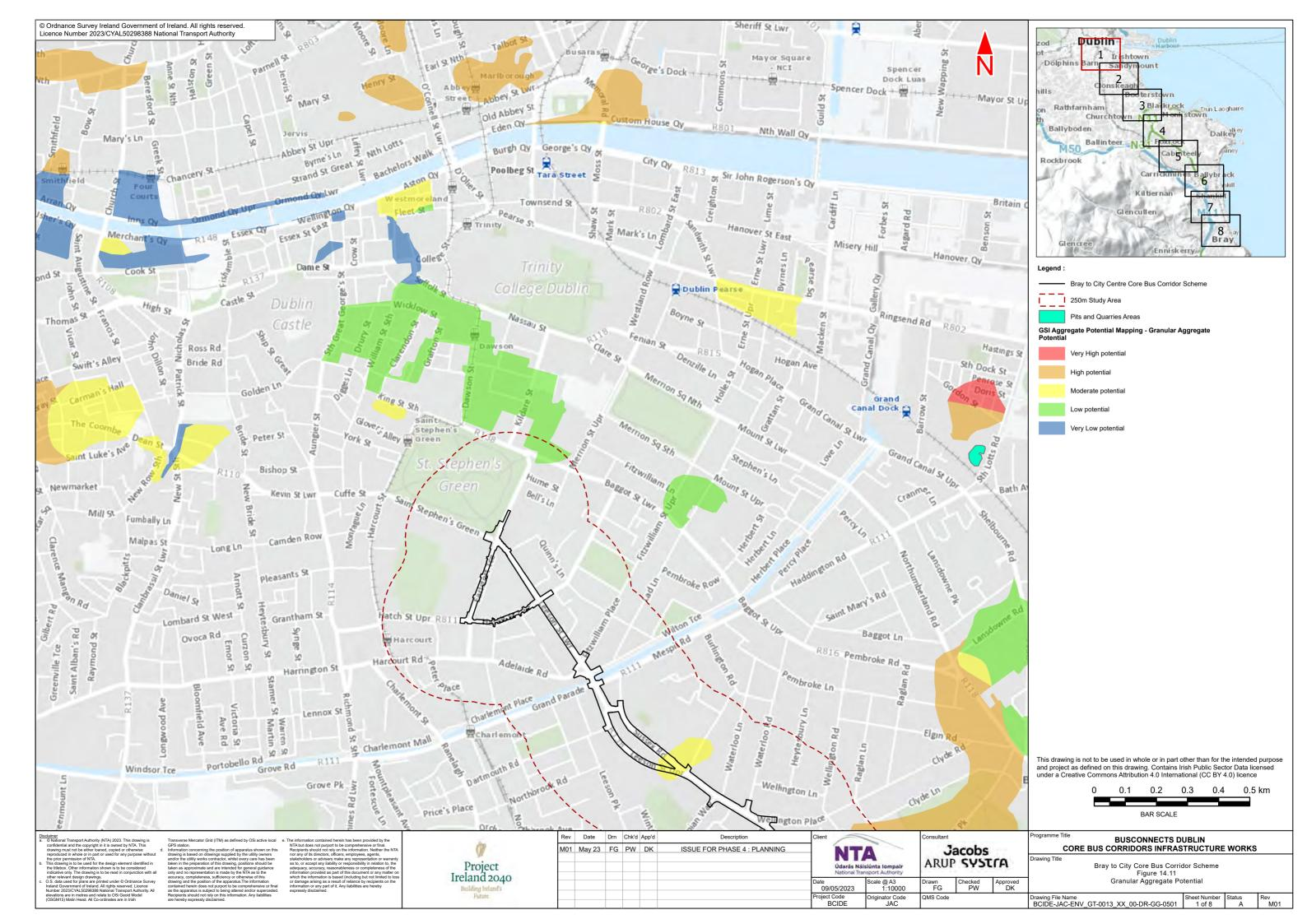


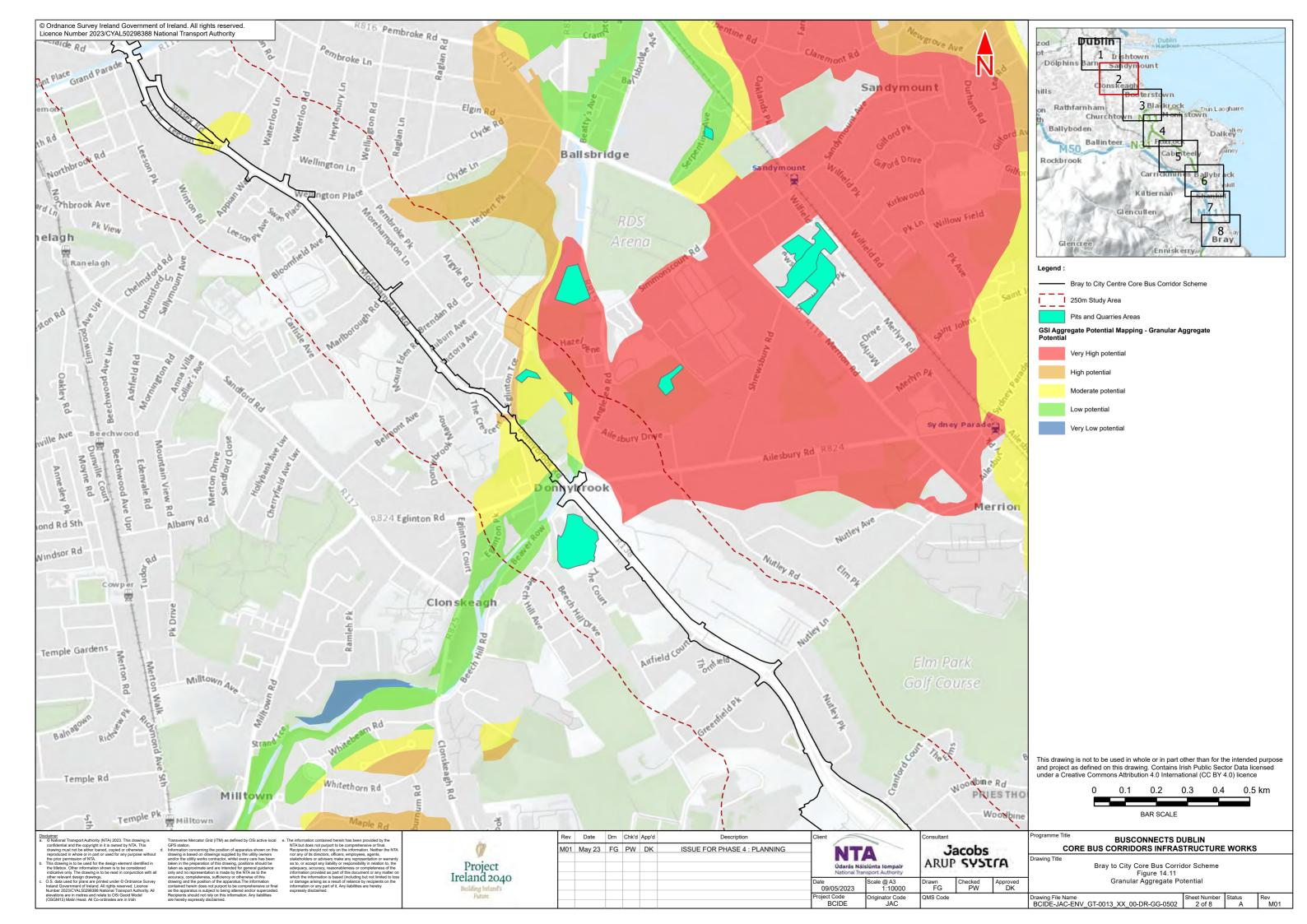


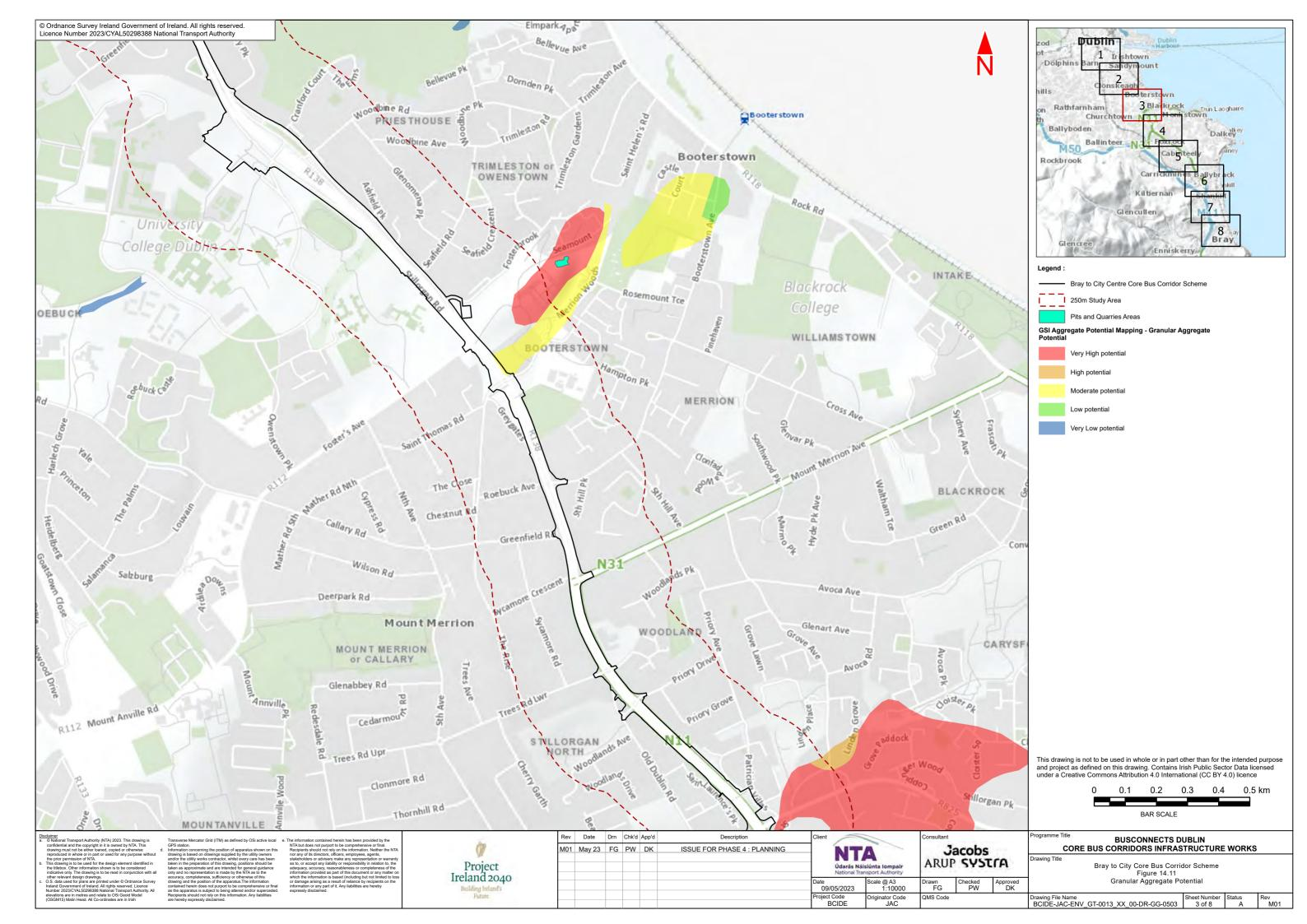


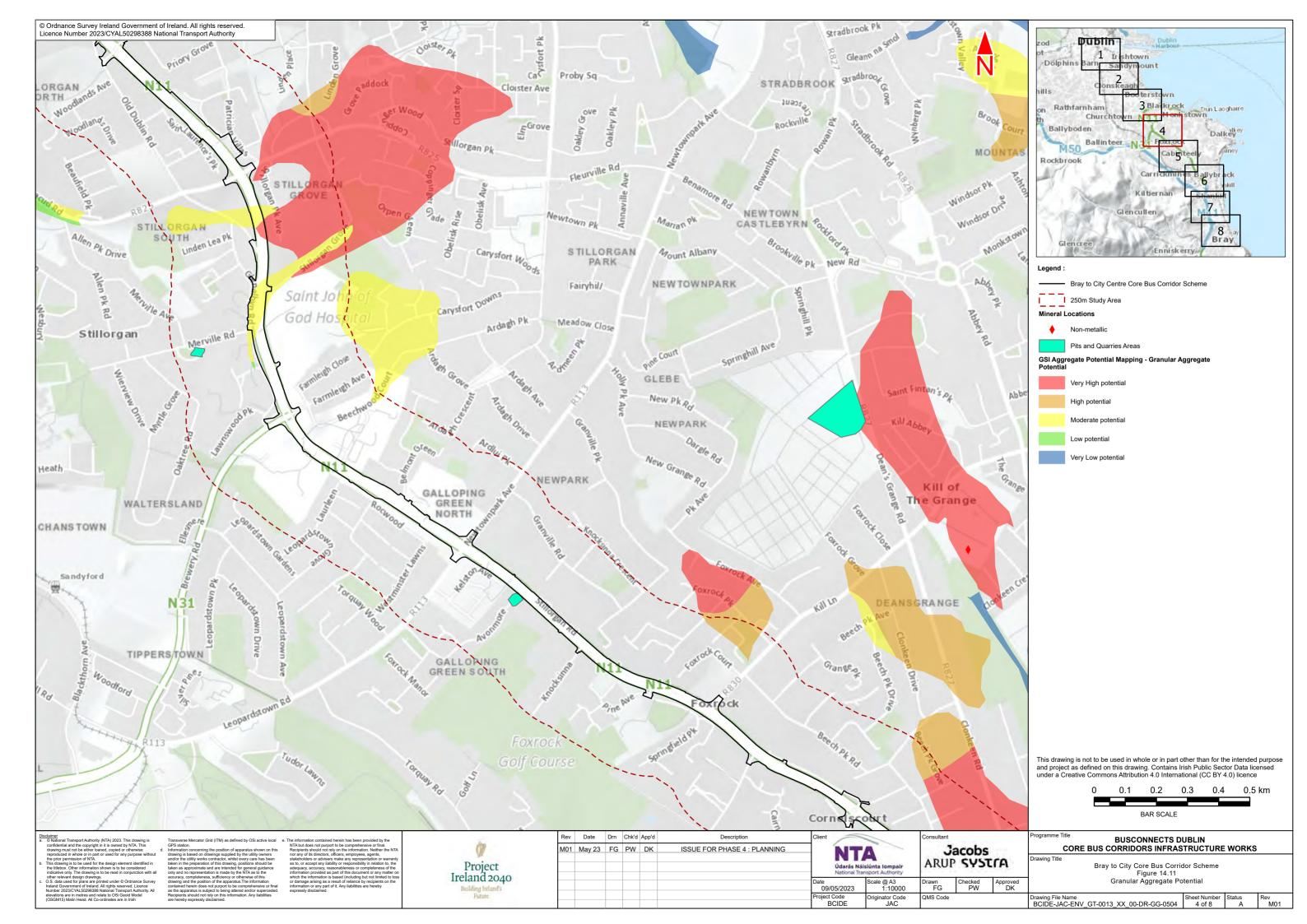


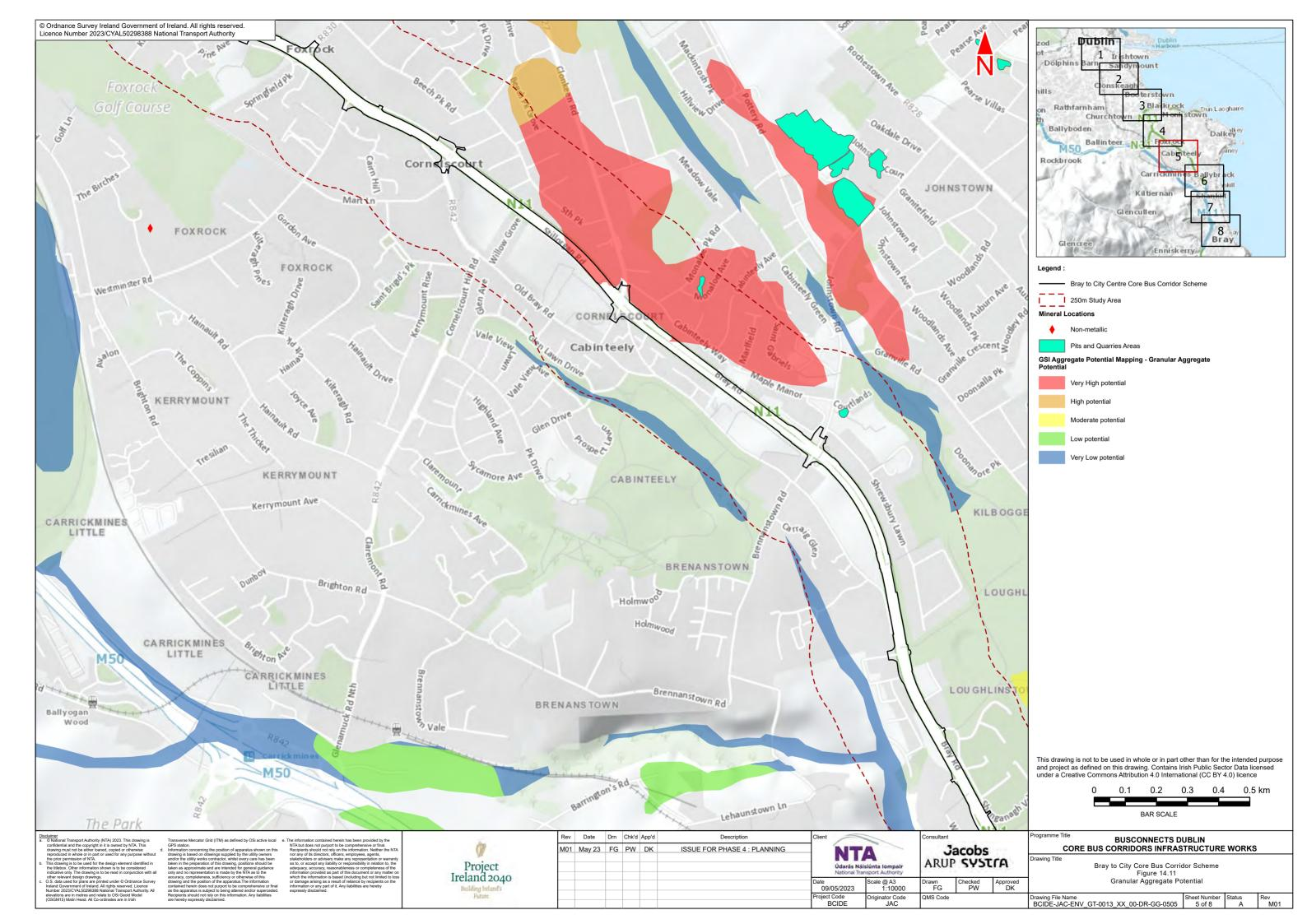
14.11 Granular Aggregate Potential

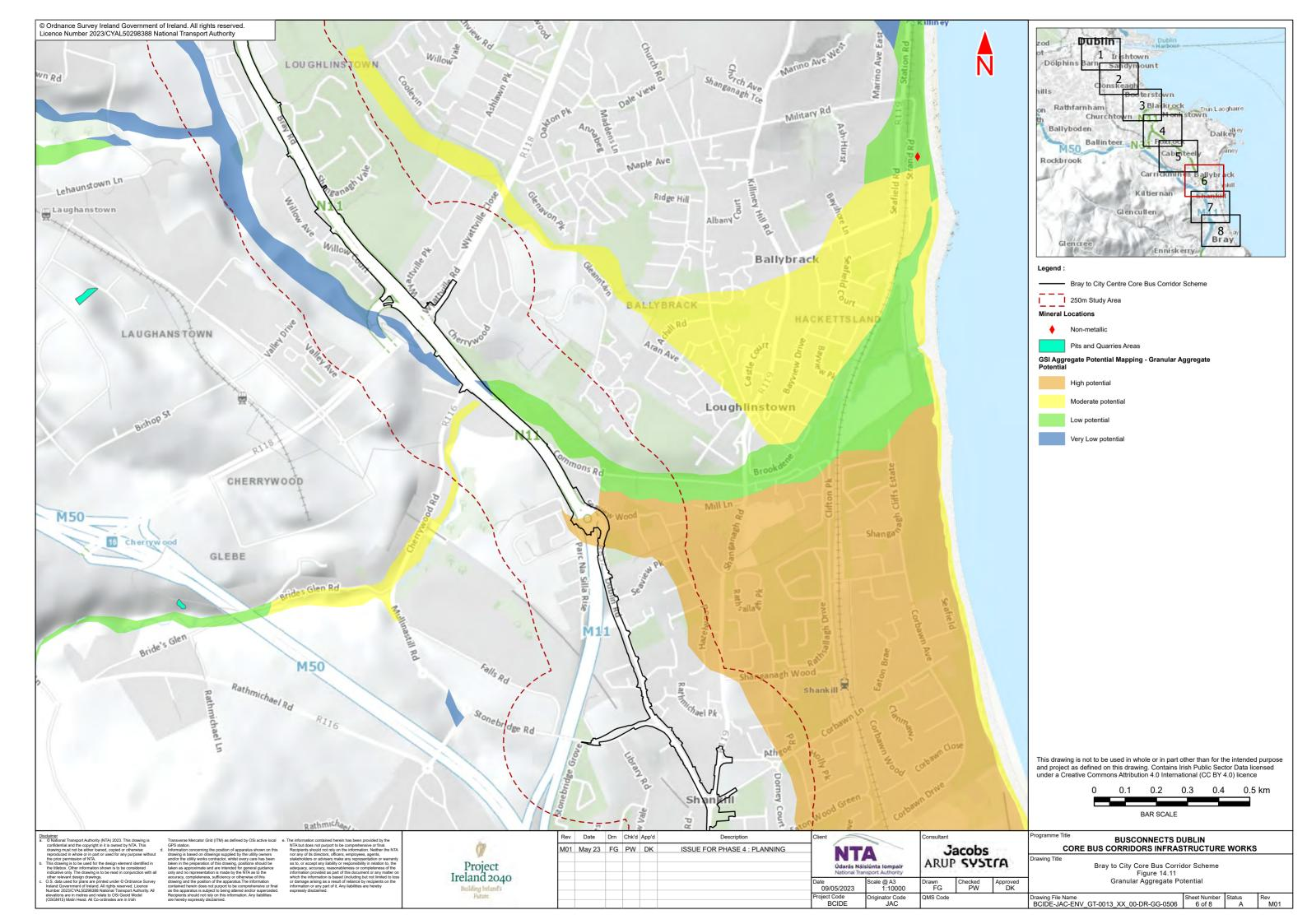


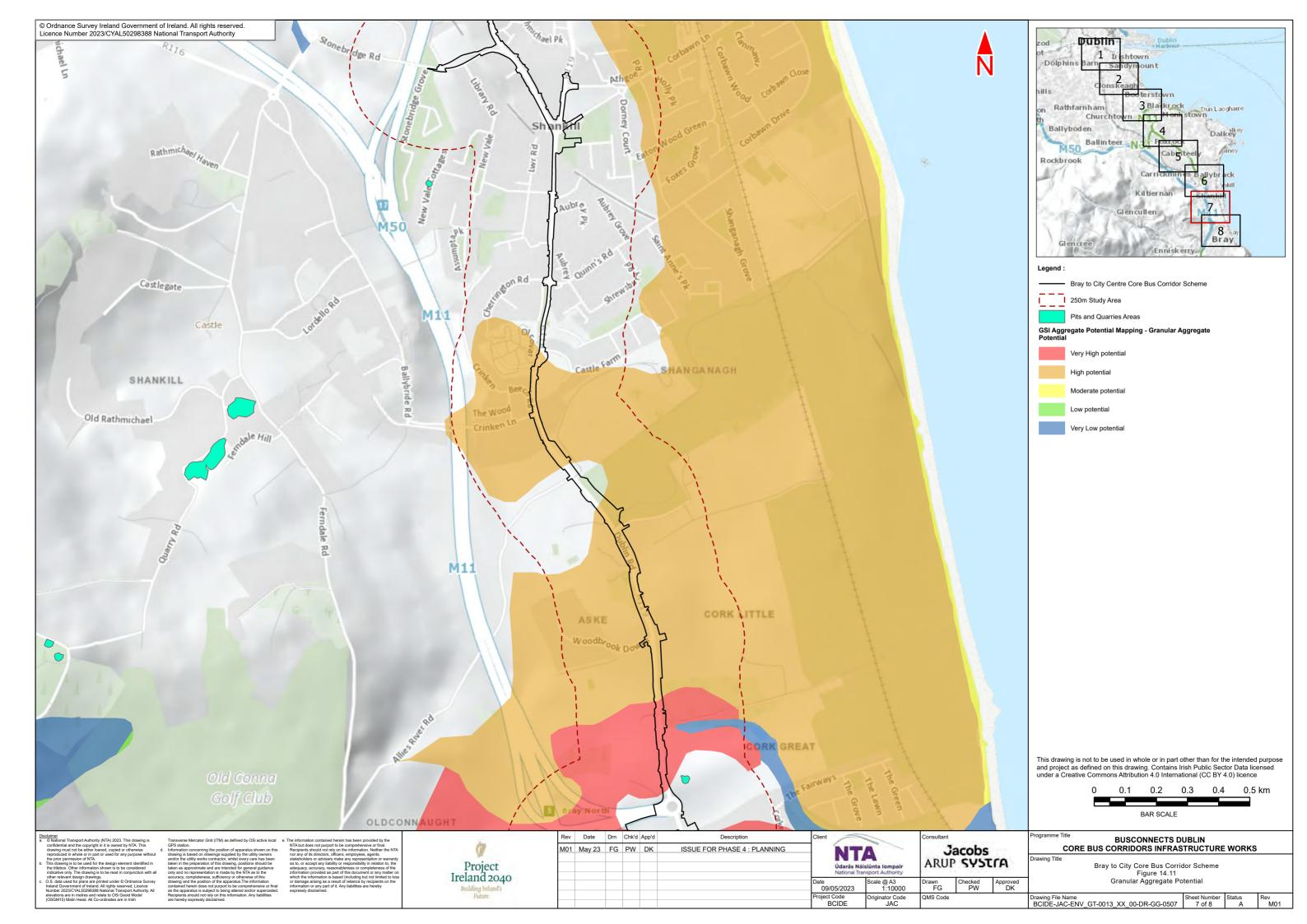


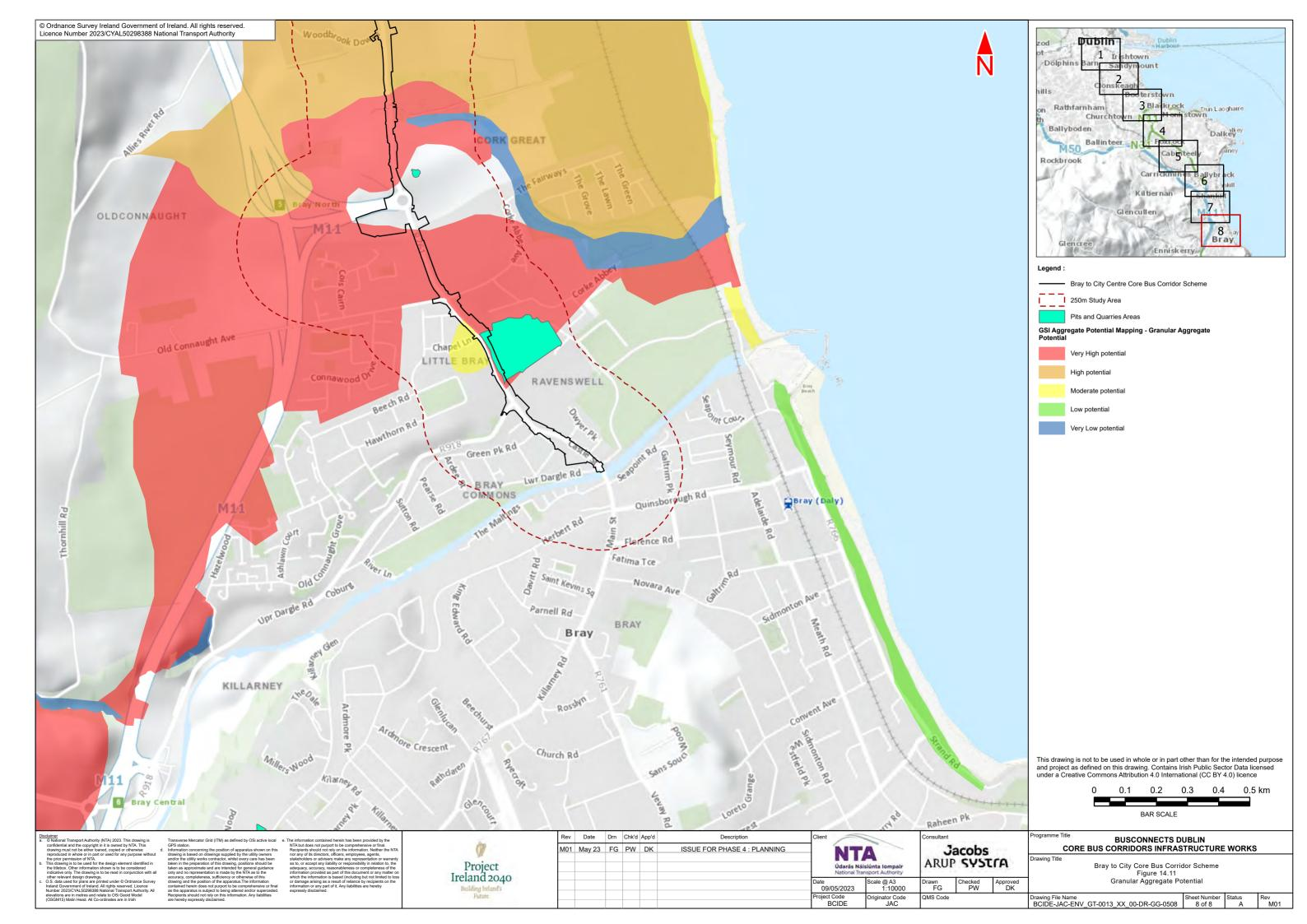








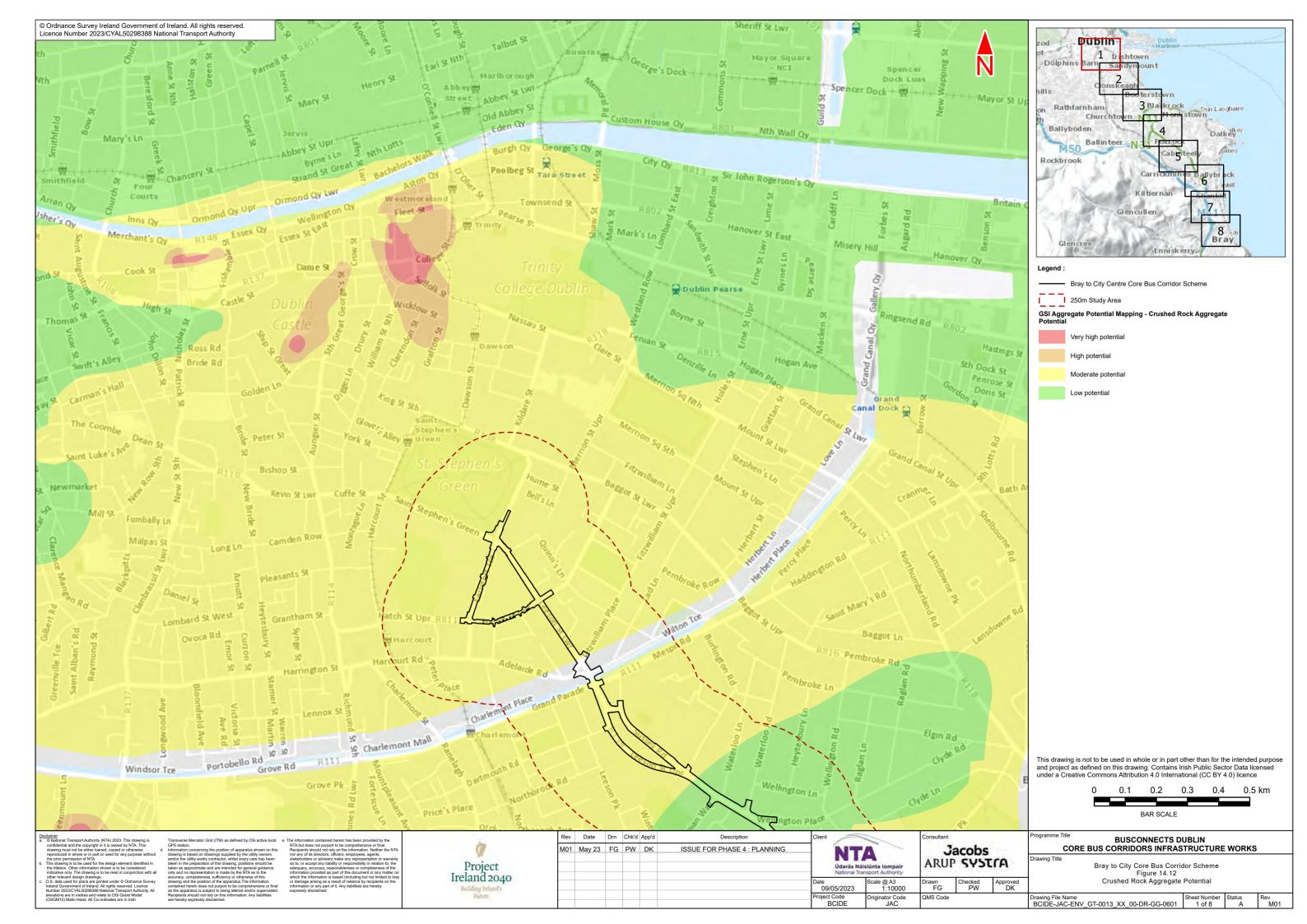


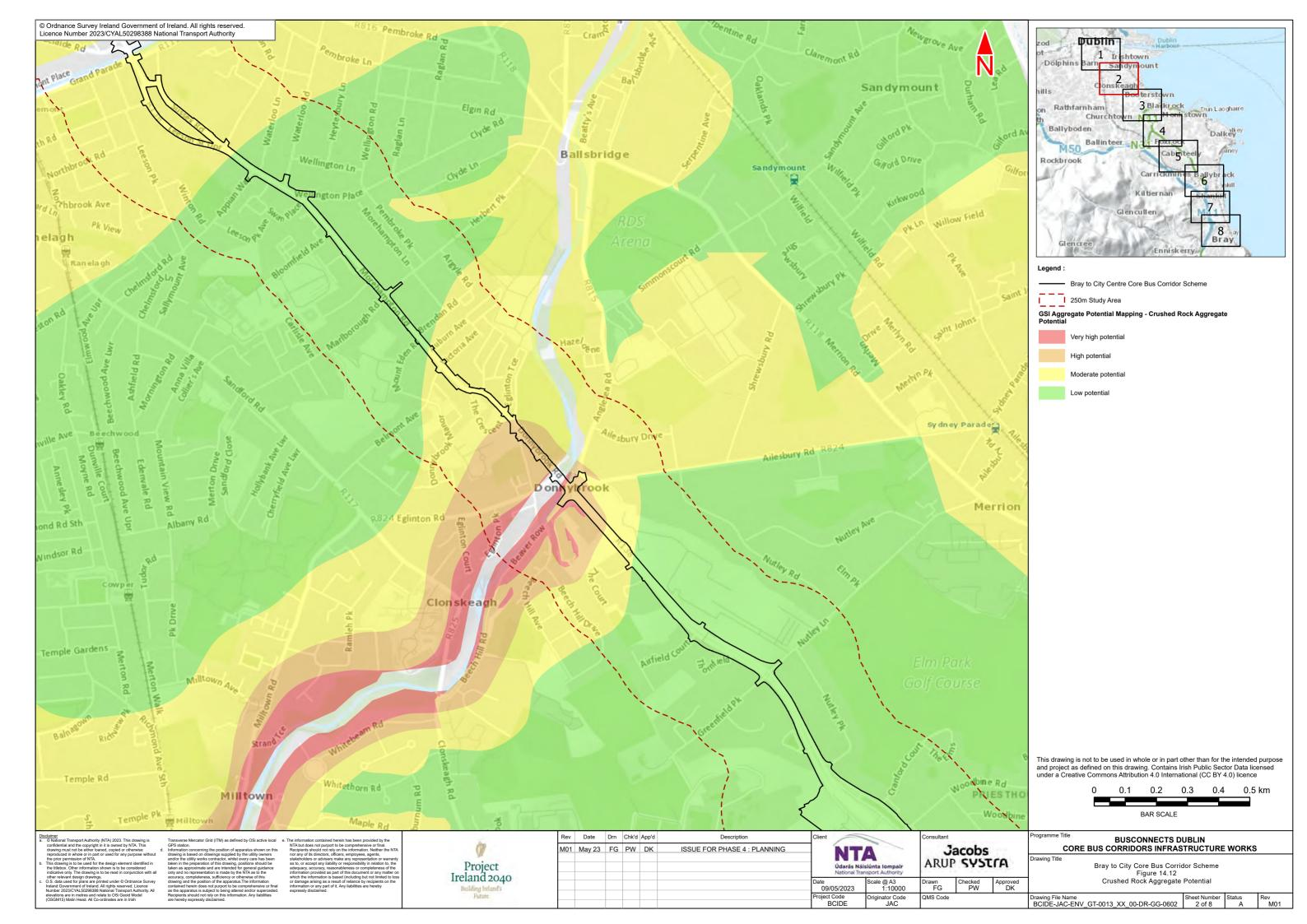


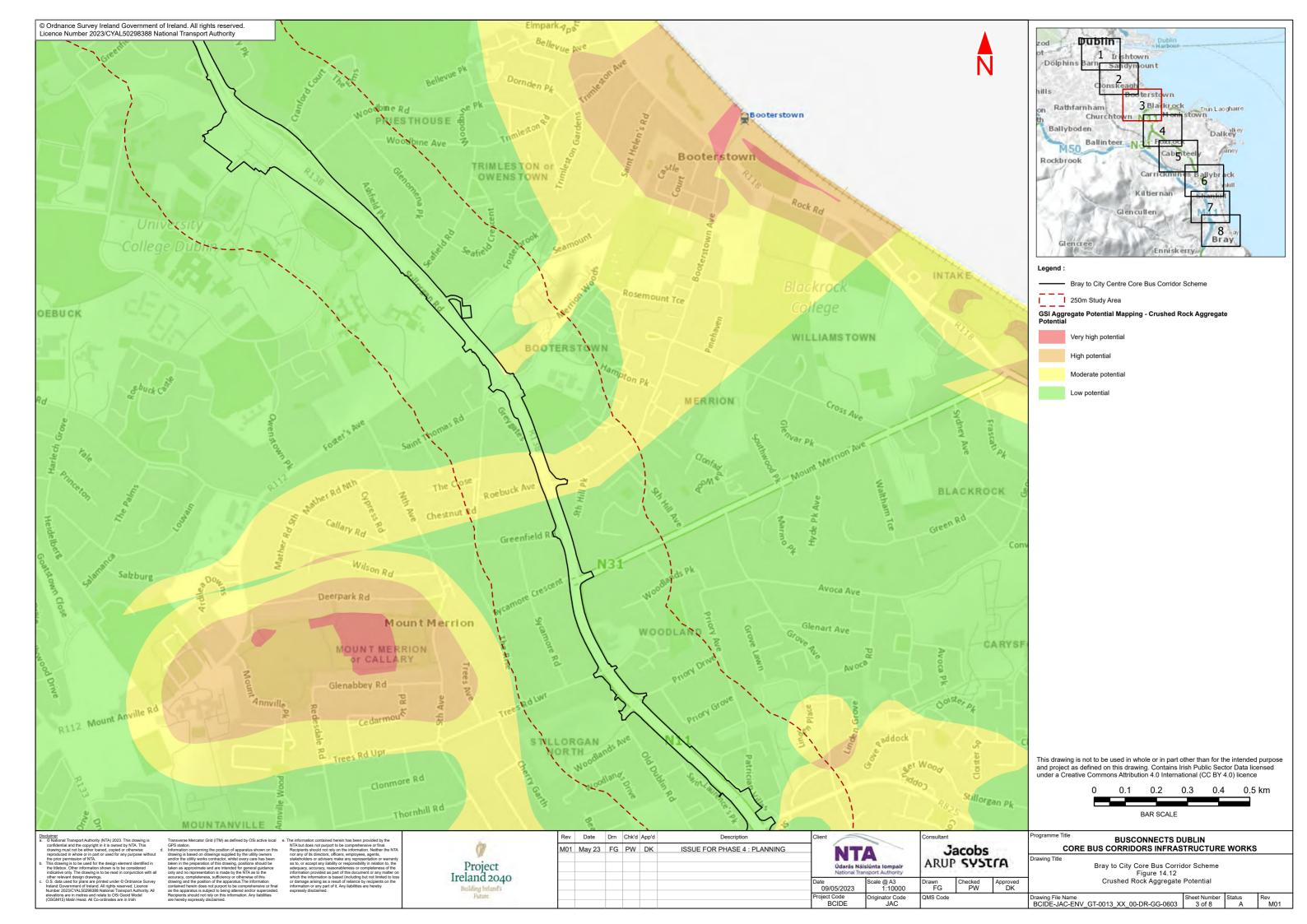
14.12 Crushed Rock Aggregate Potential

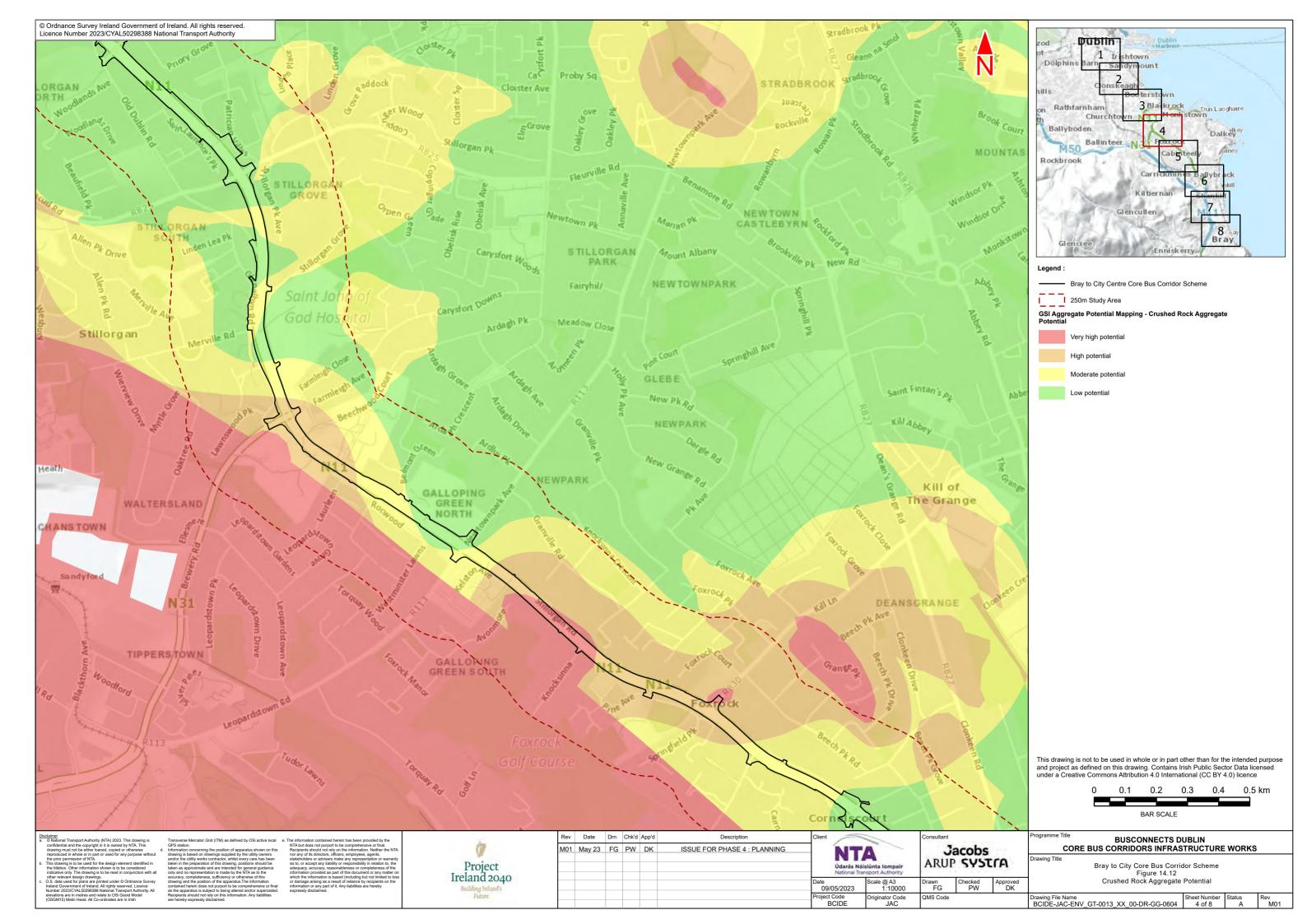


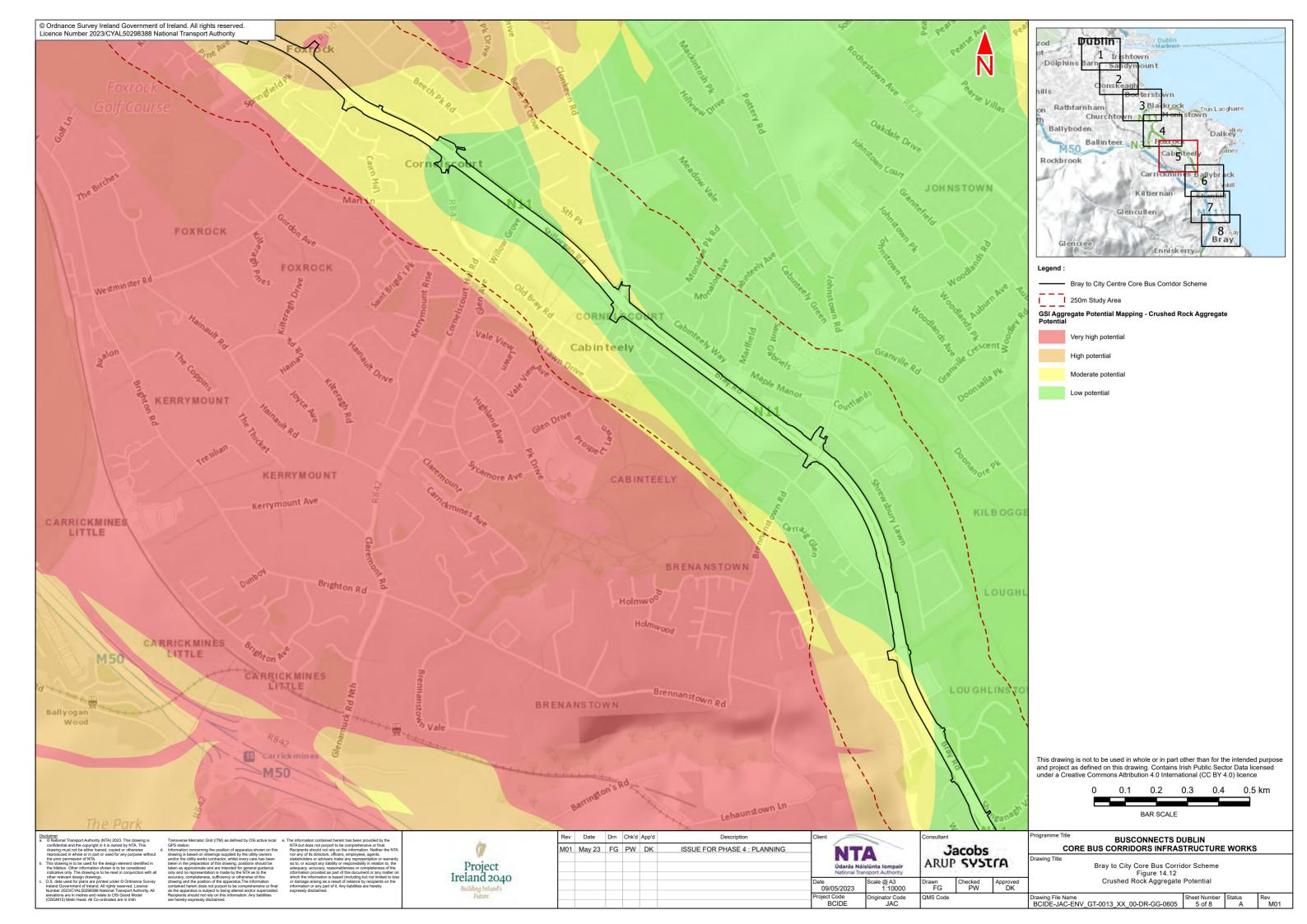


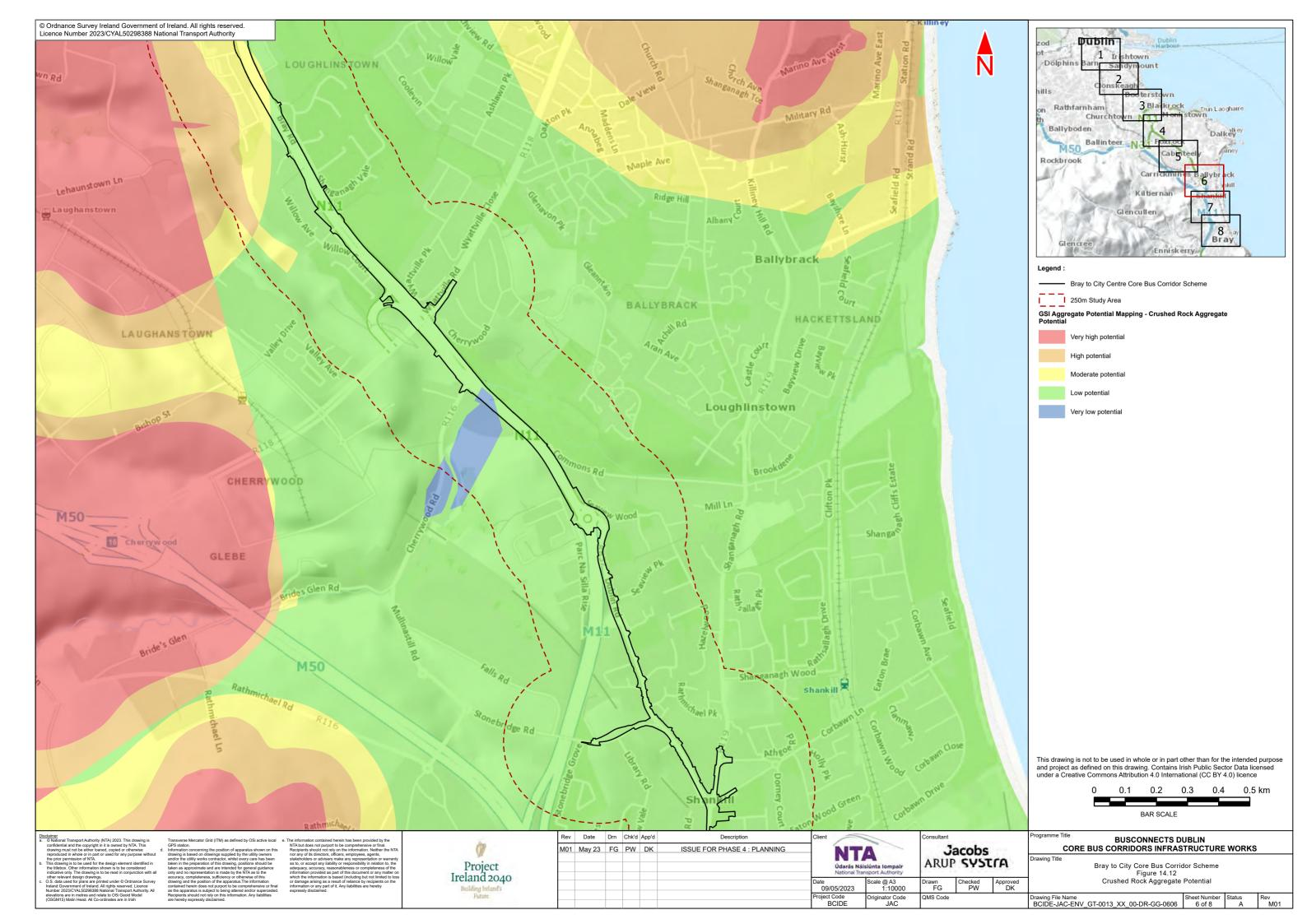


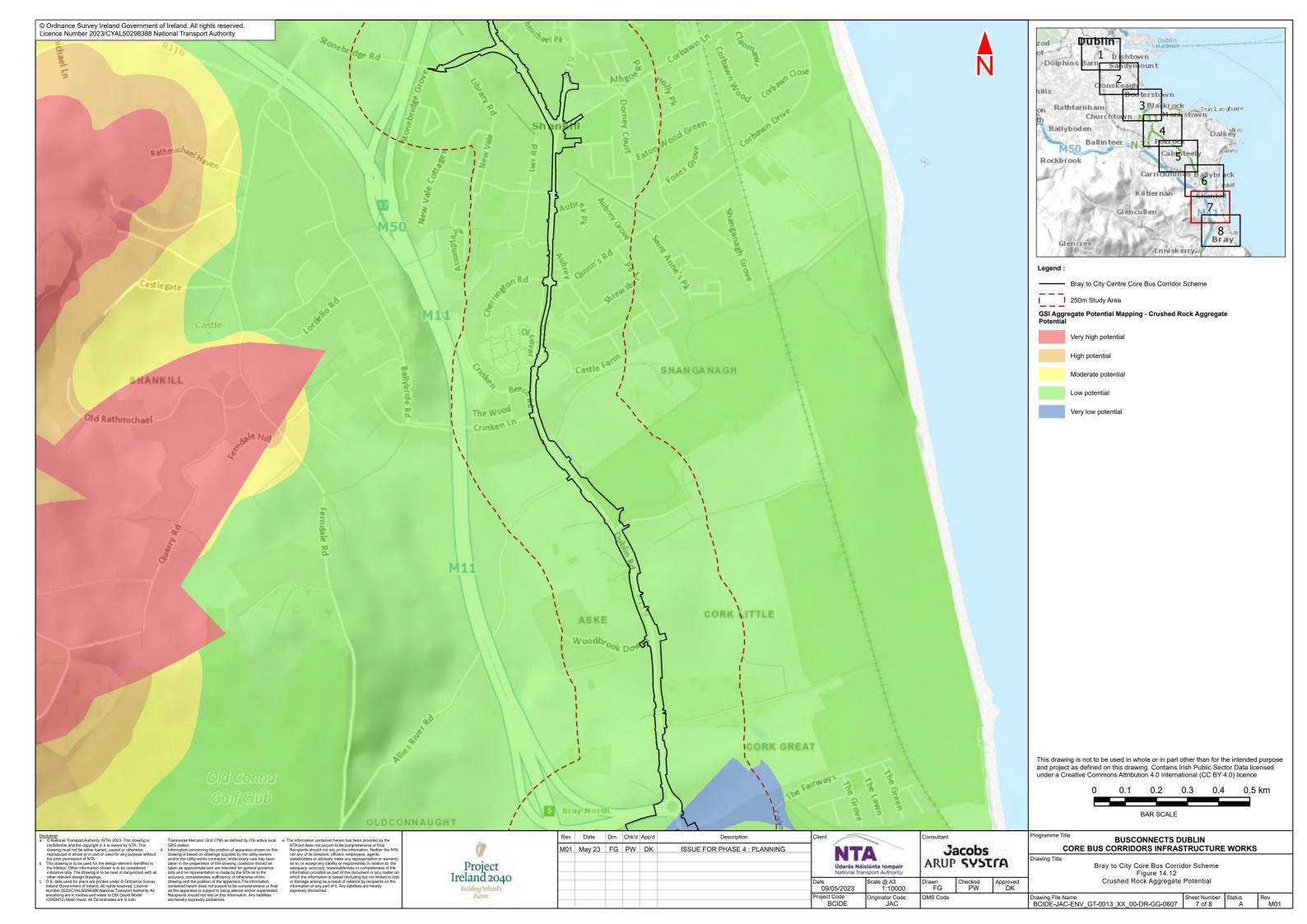


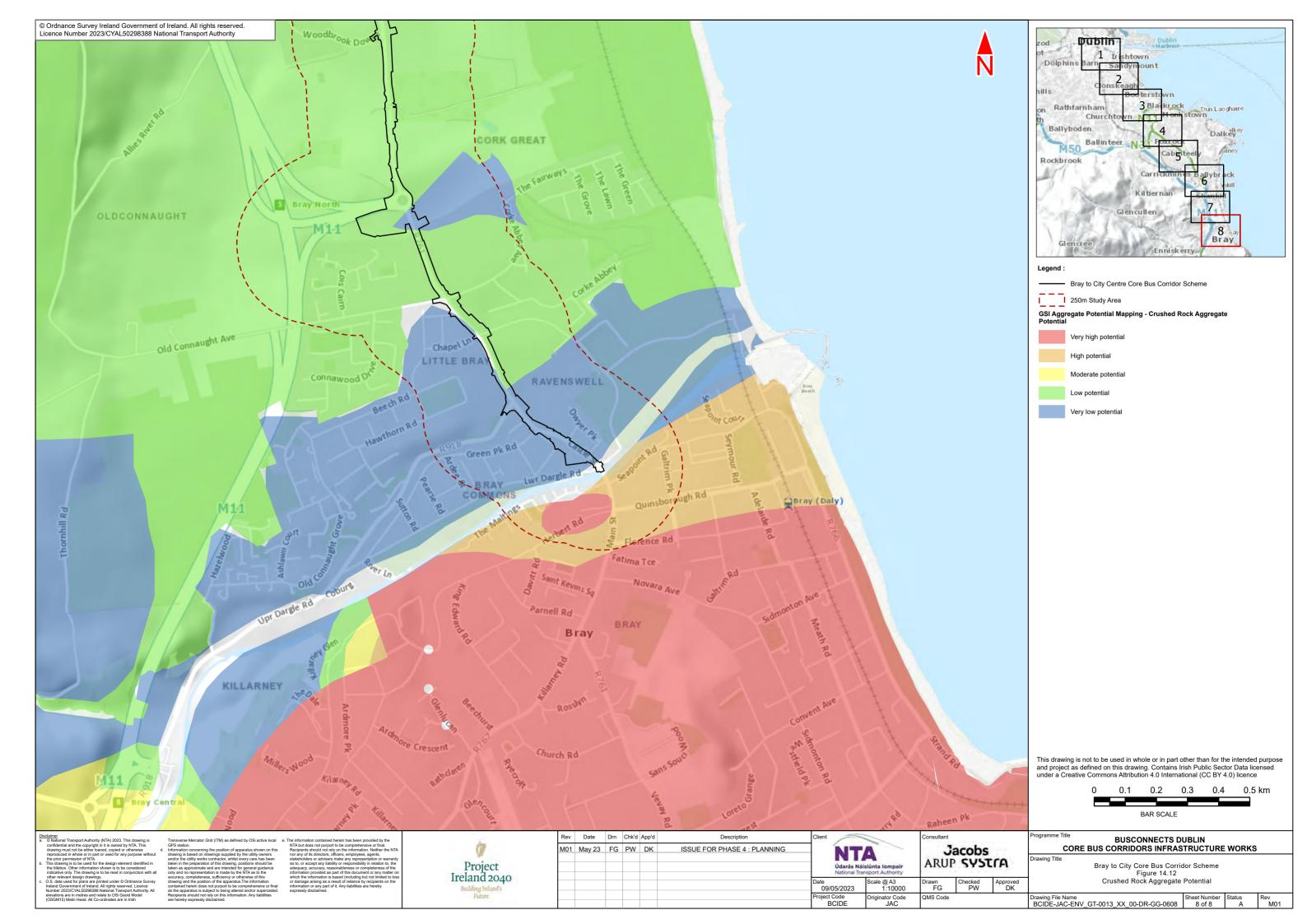










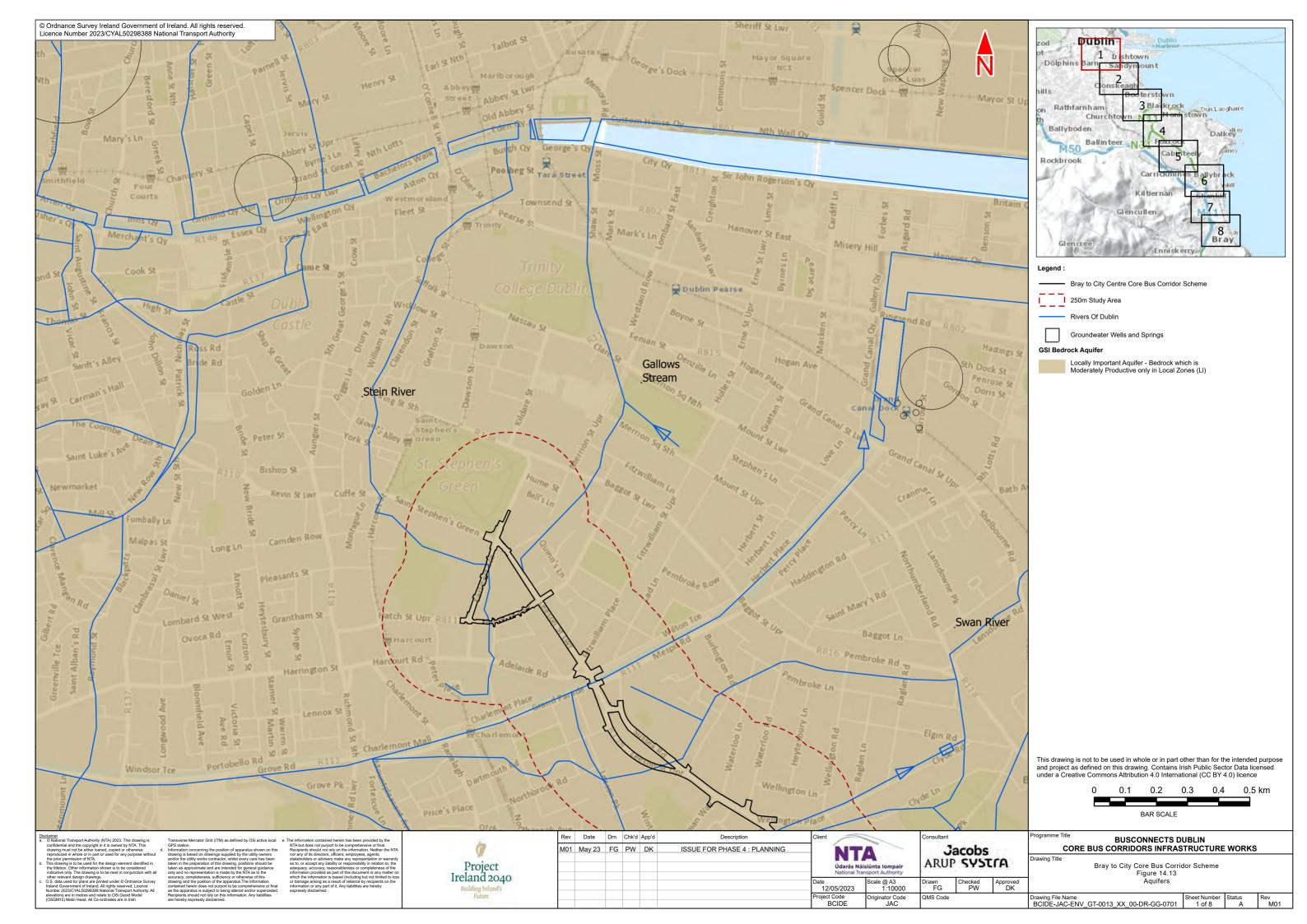


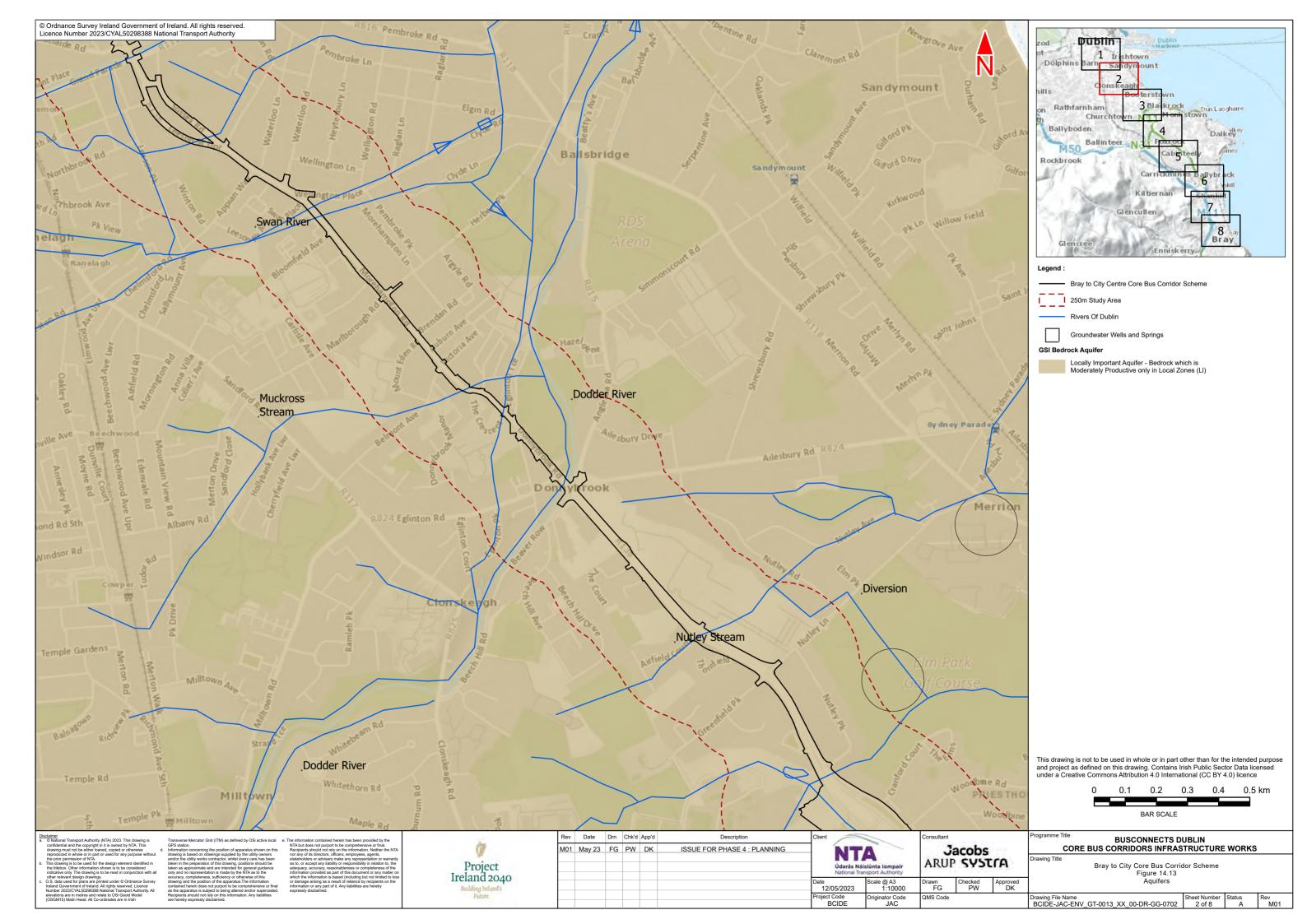


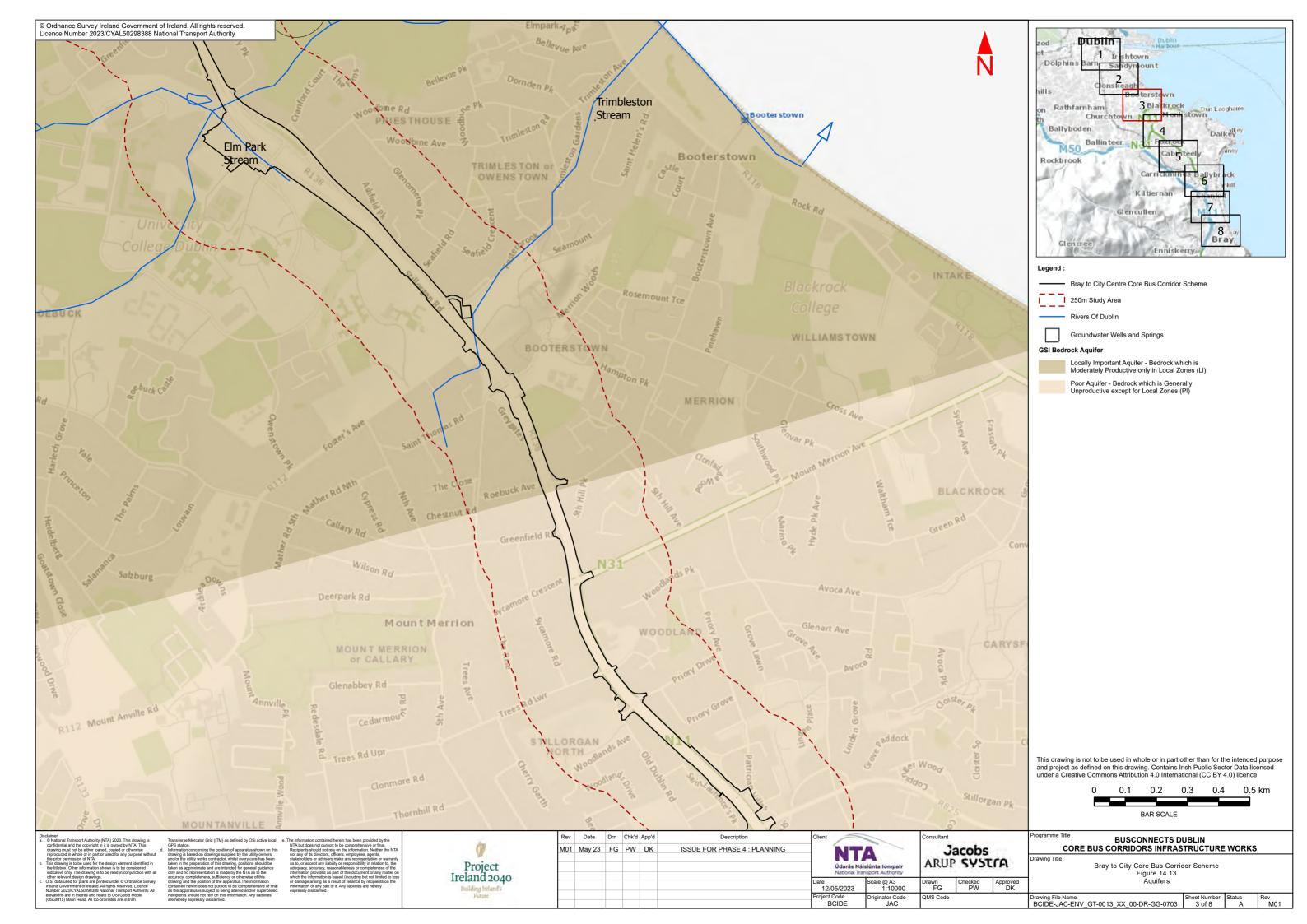
14.13 Aquifers

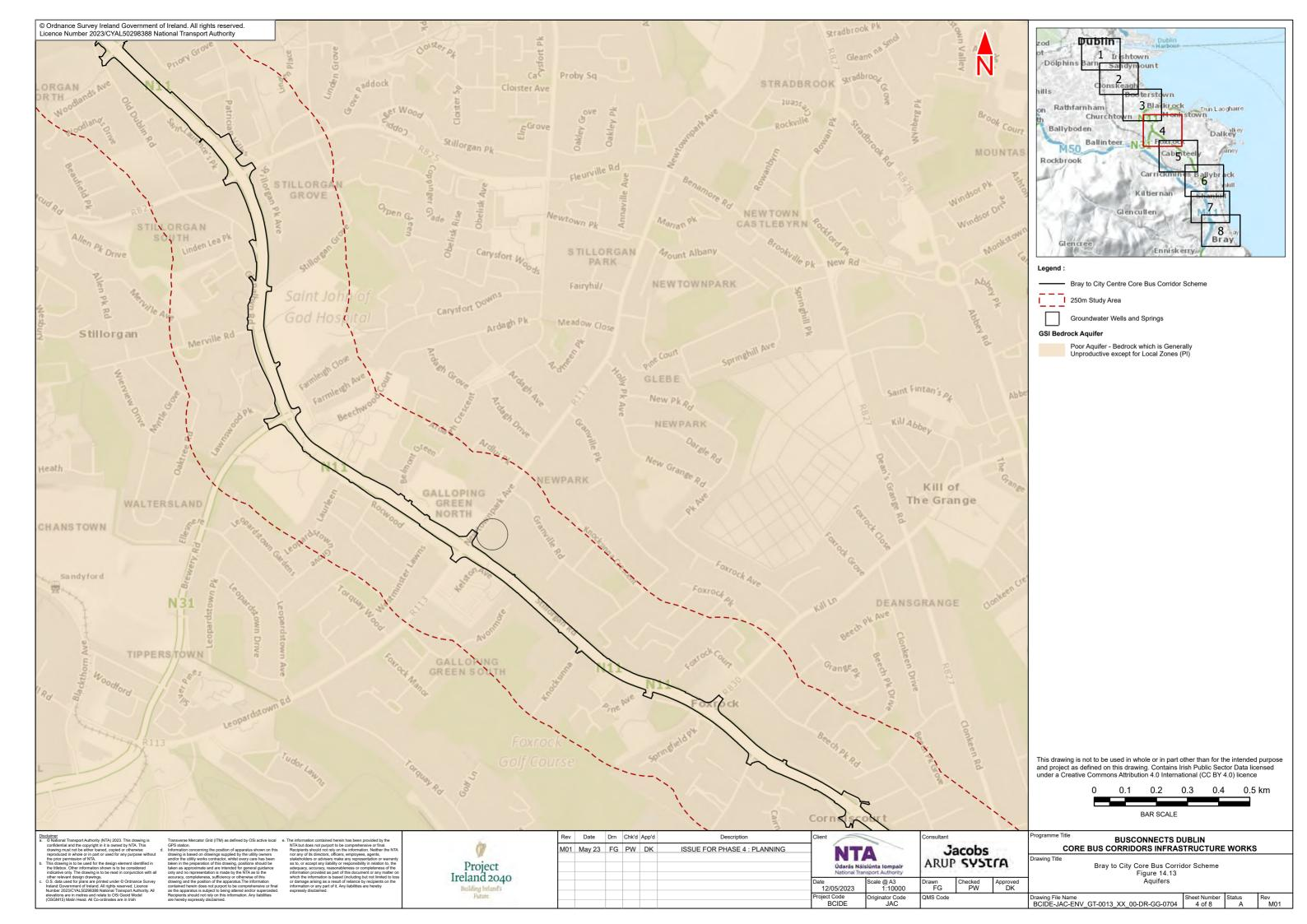


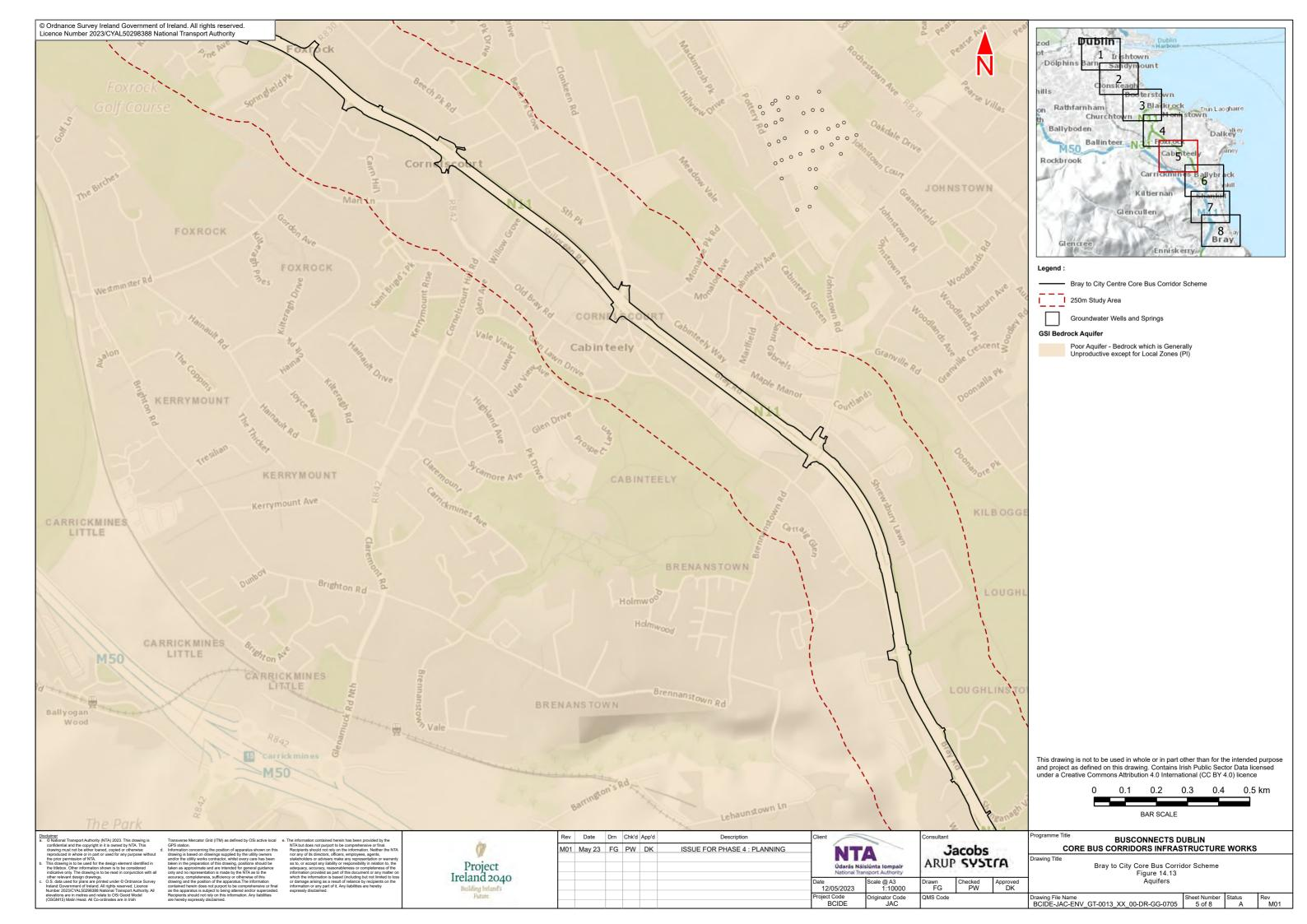


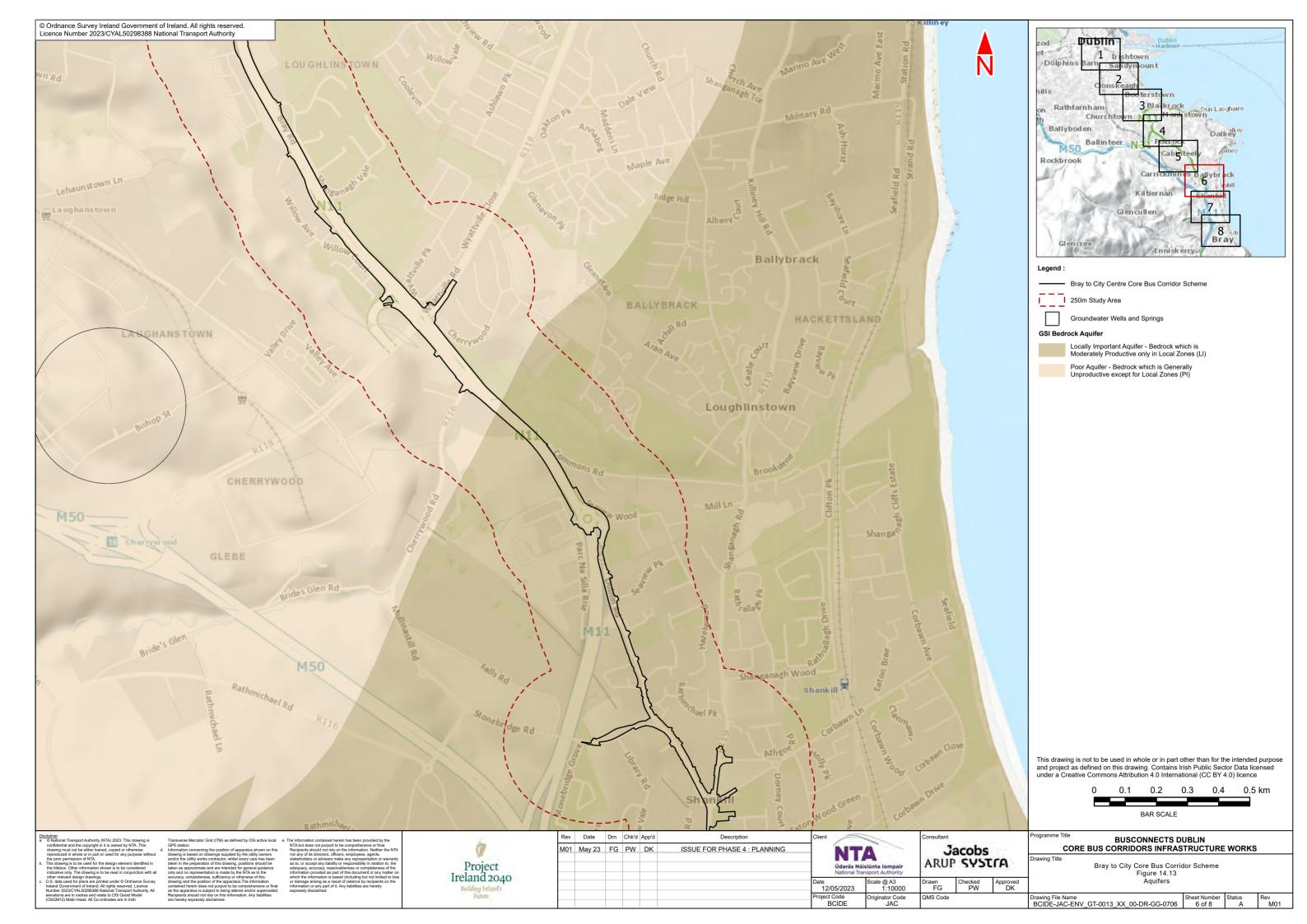


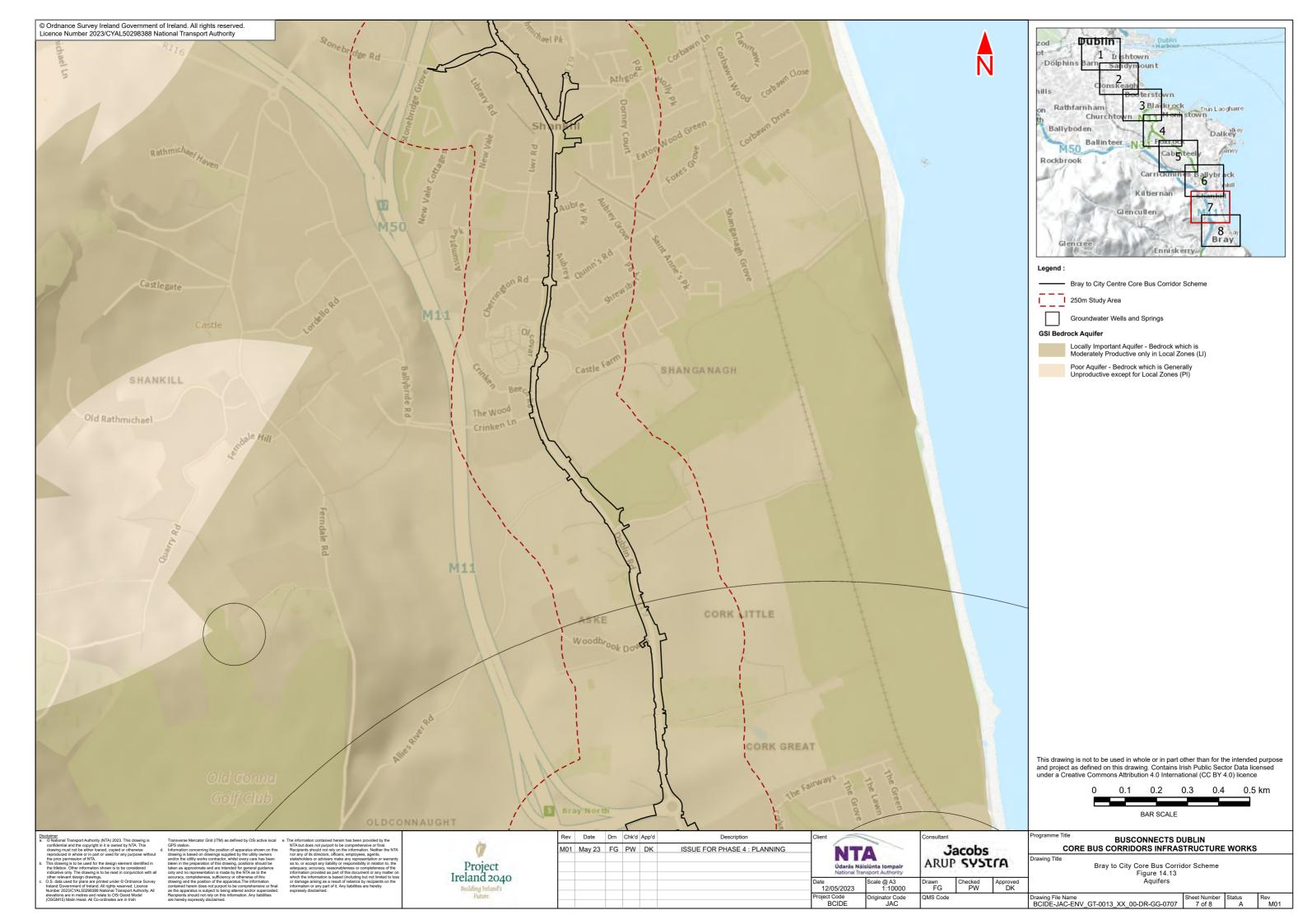


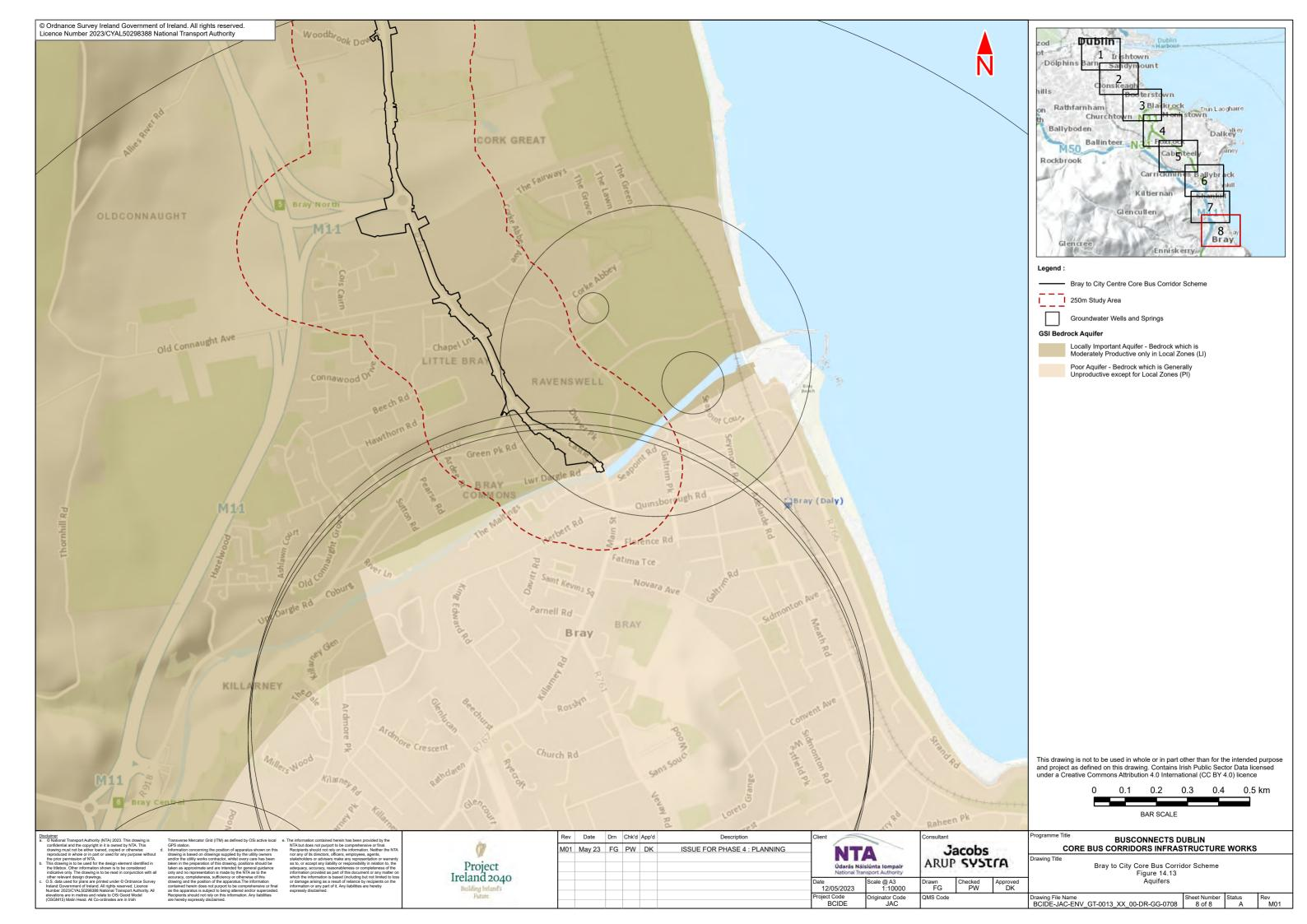




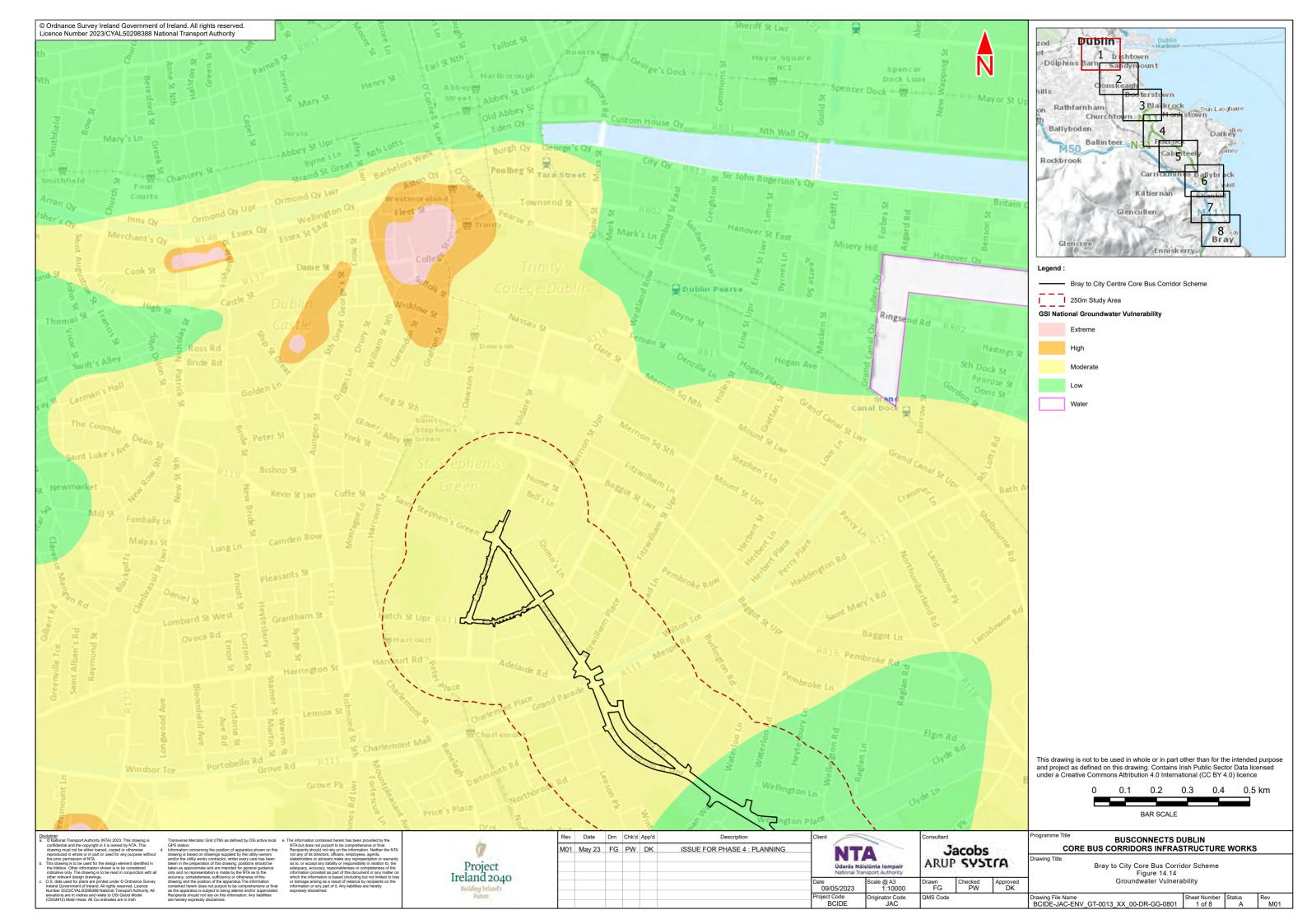


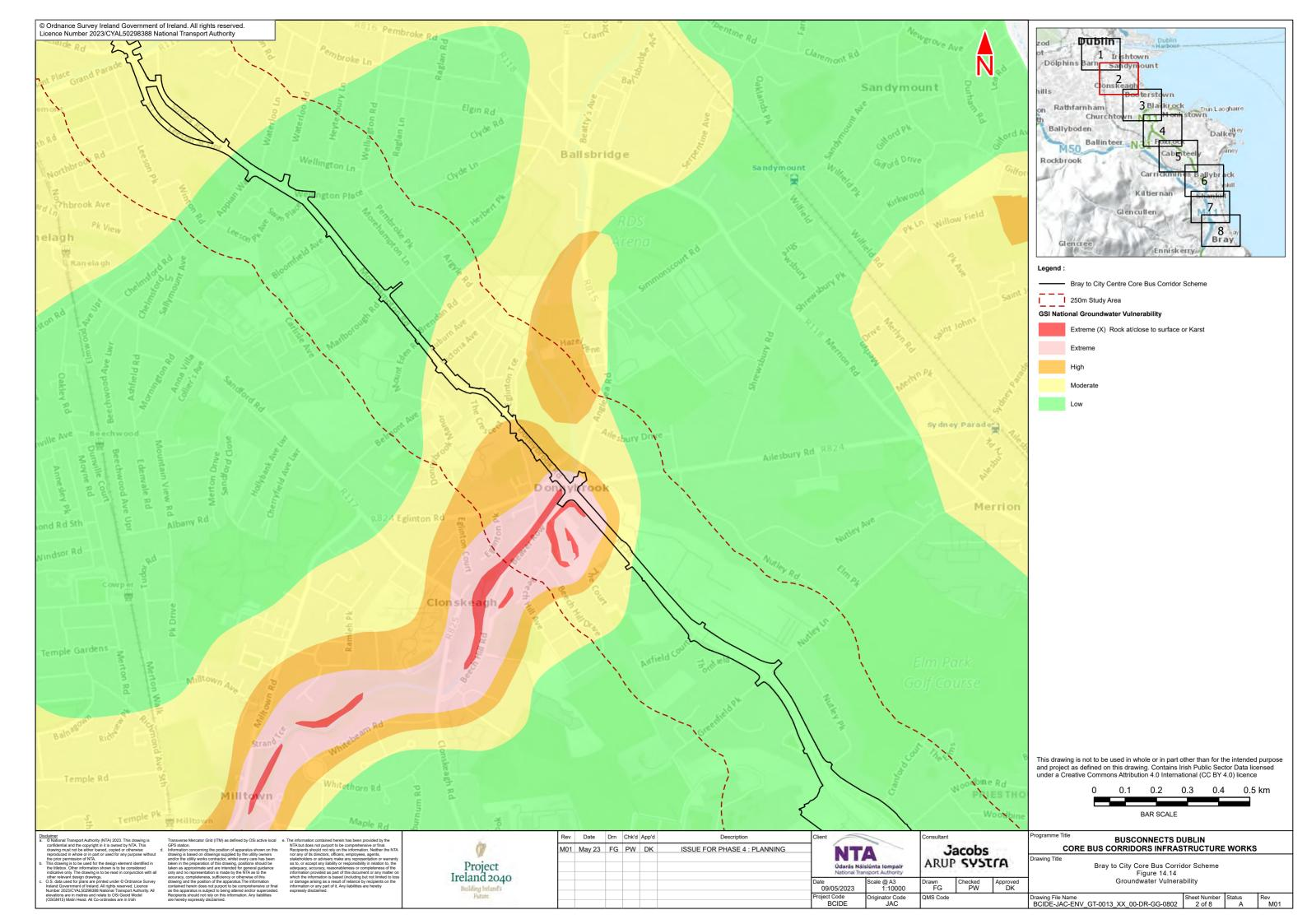


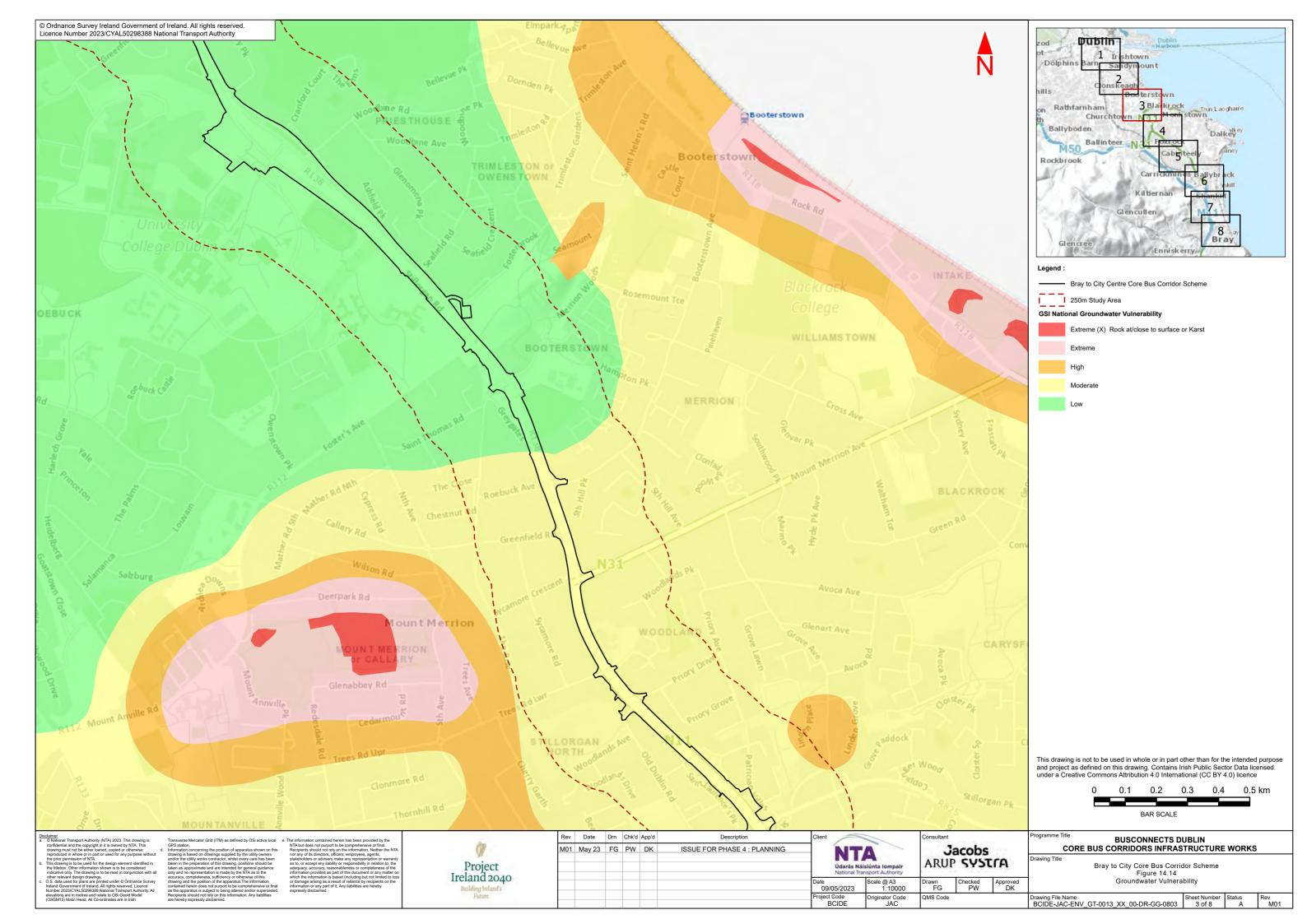


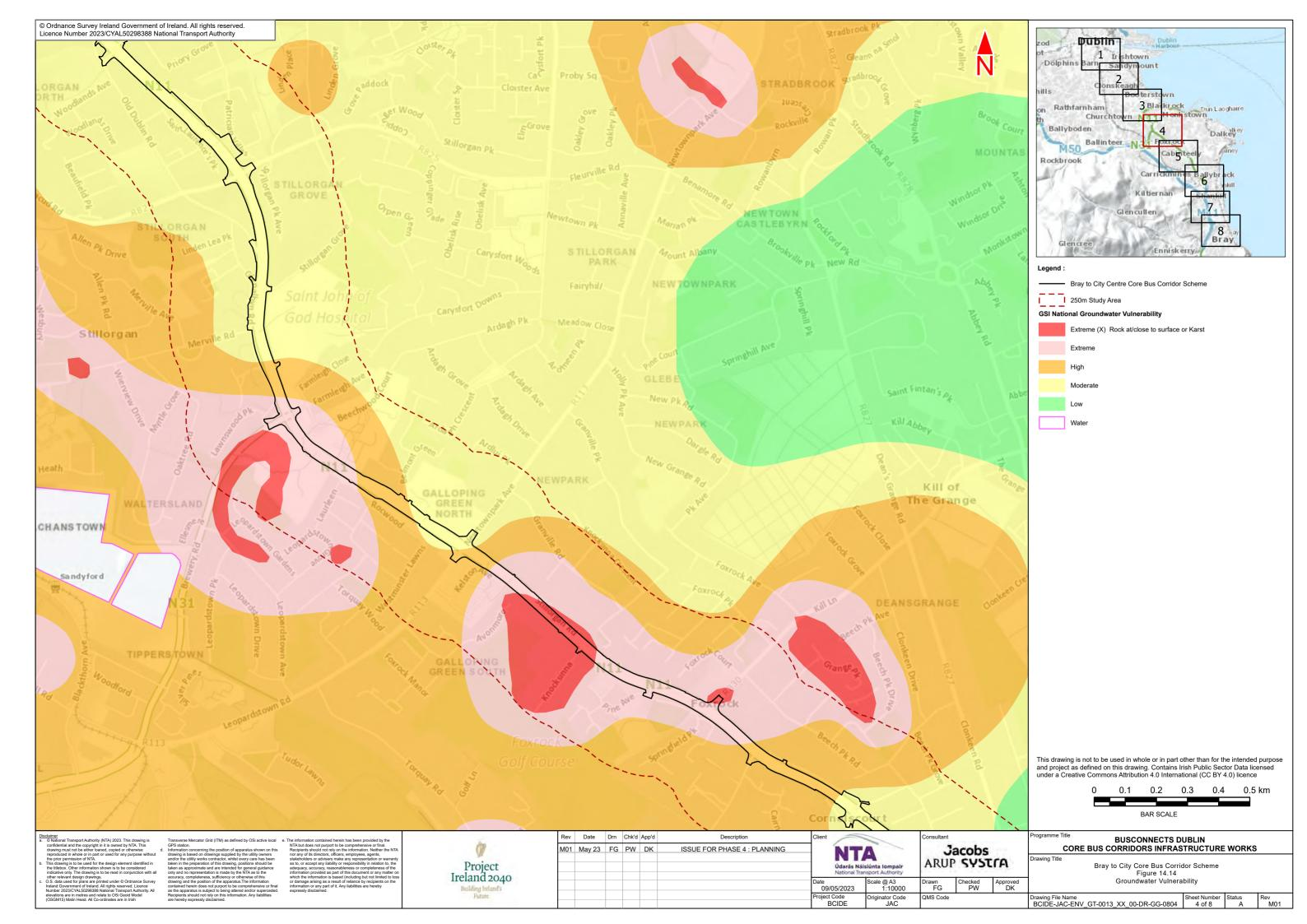


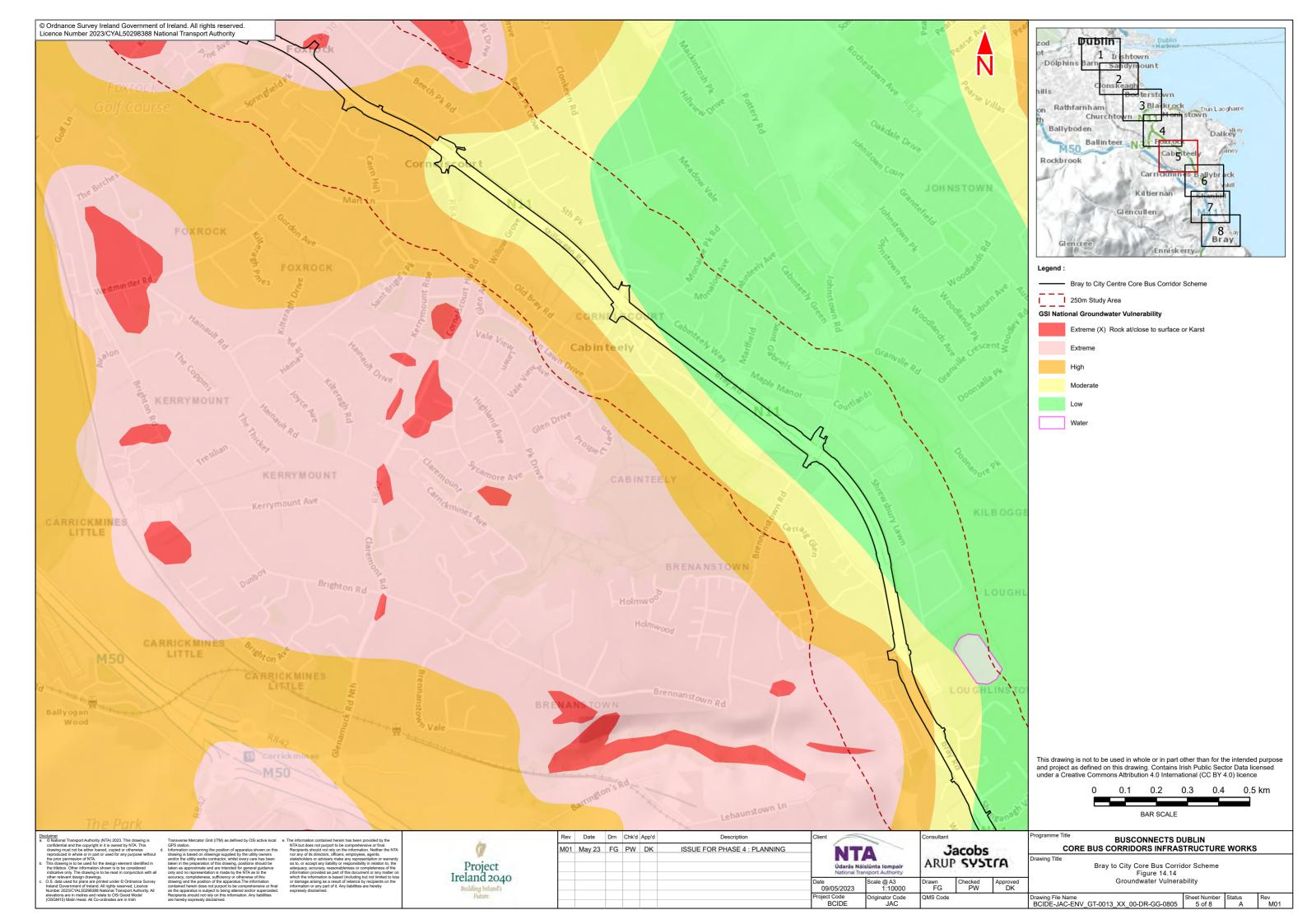
14.14 Groundwater Vulnerability

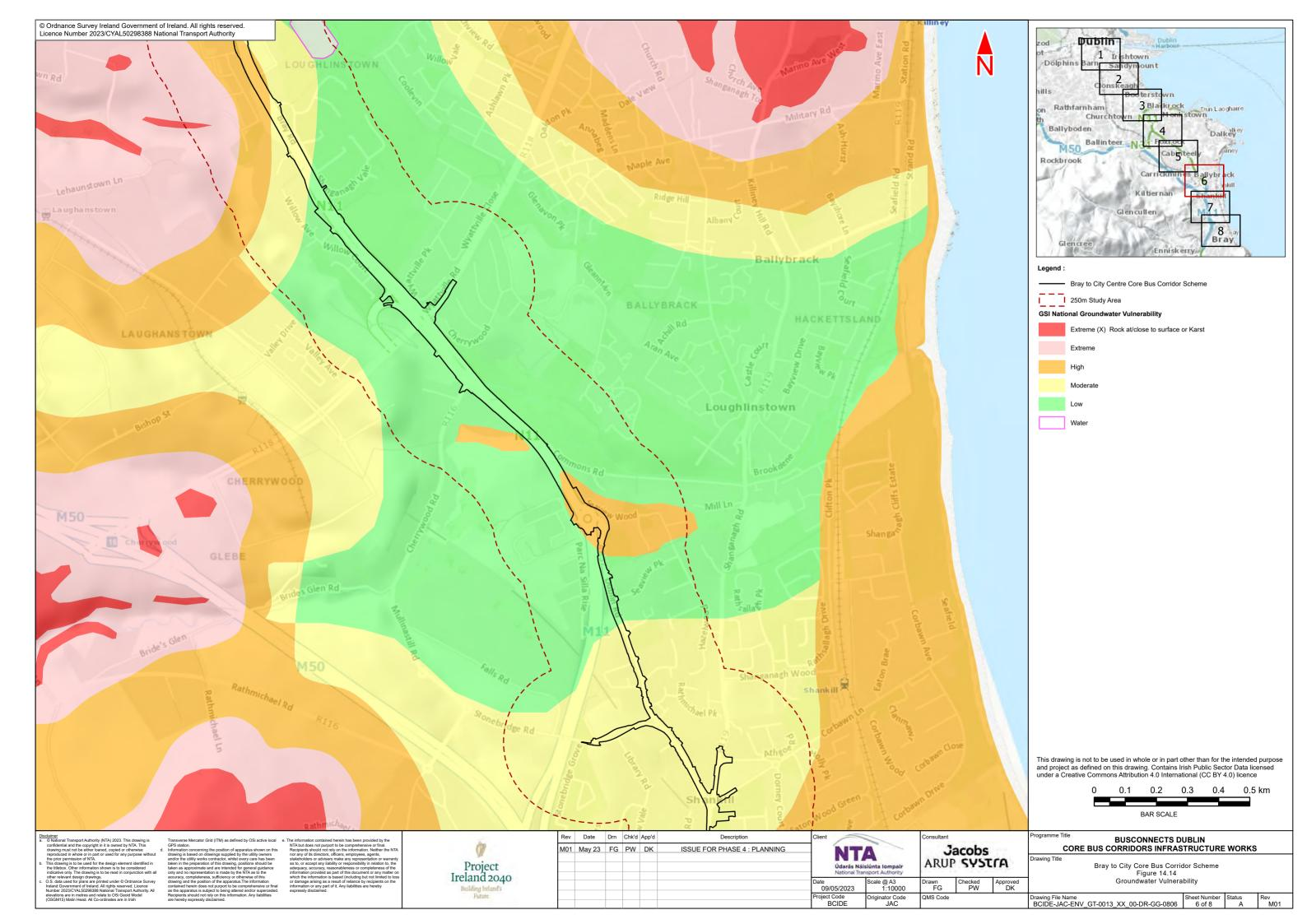


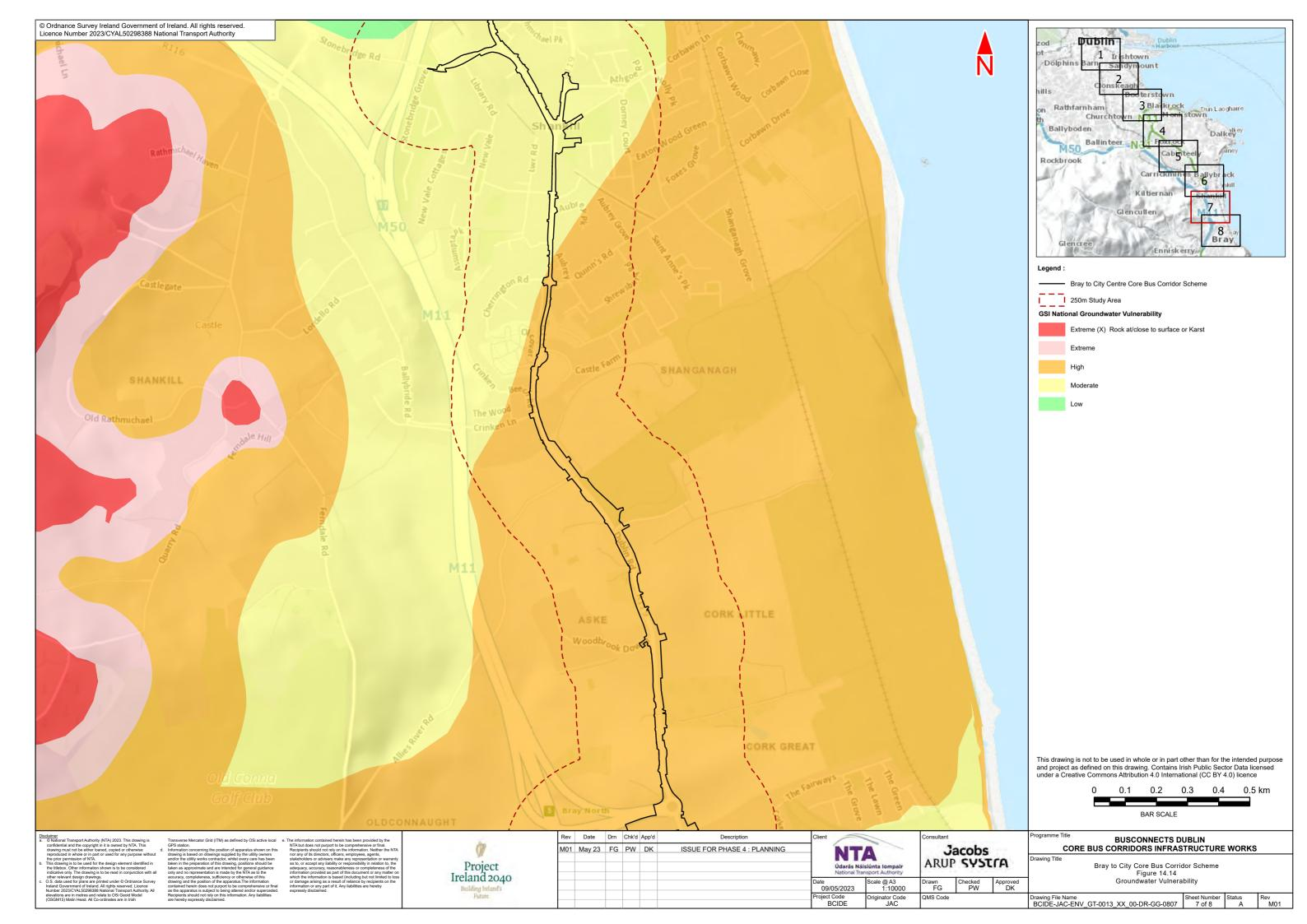


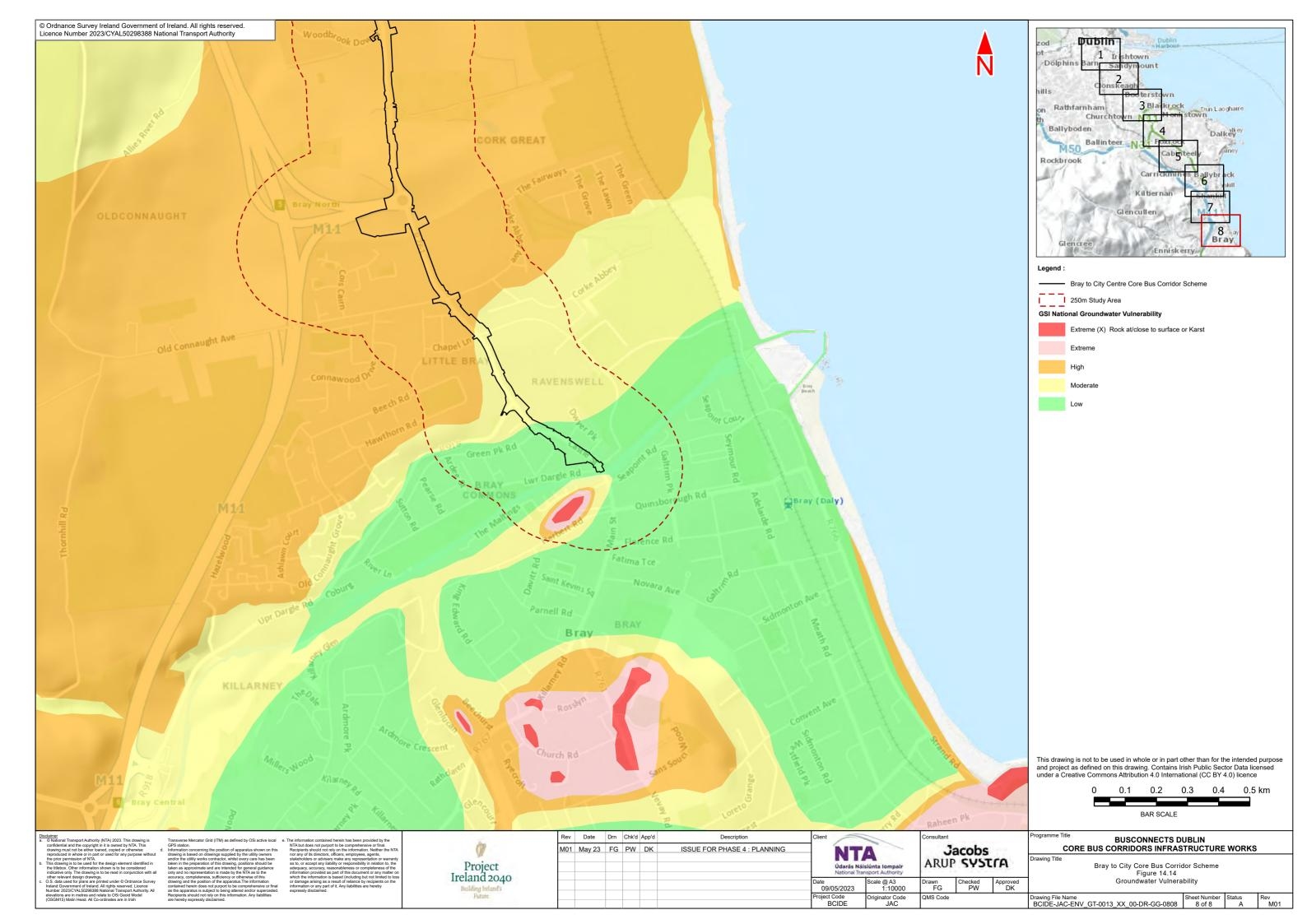












14.15 Groundwater Recharge

