

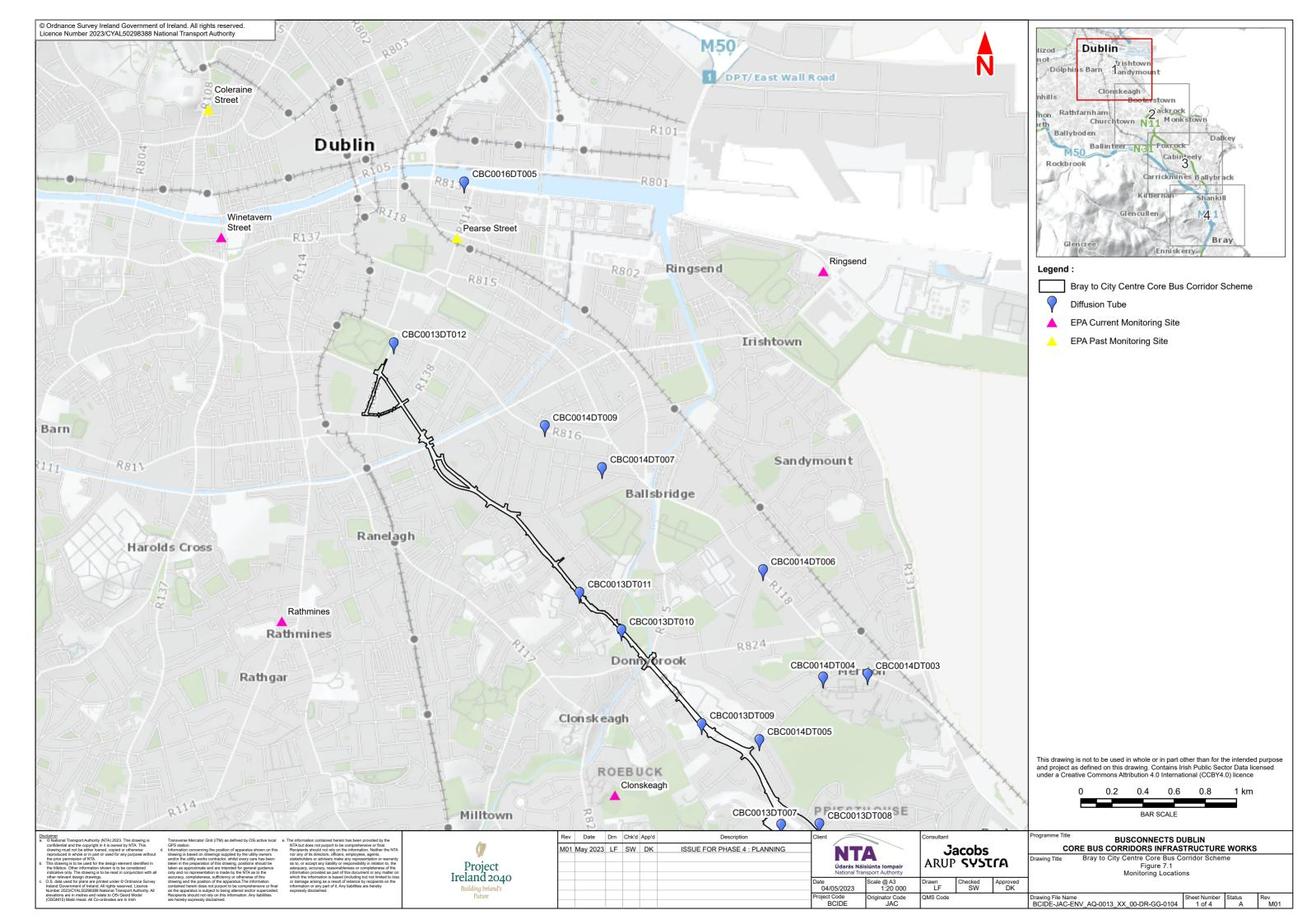
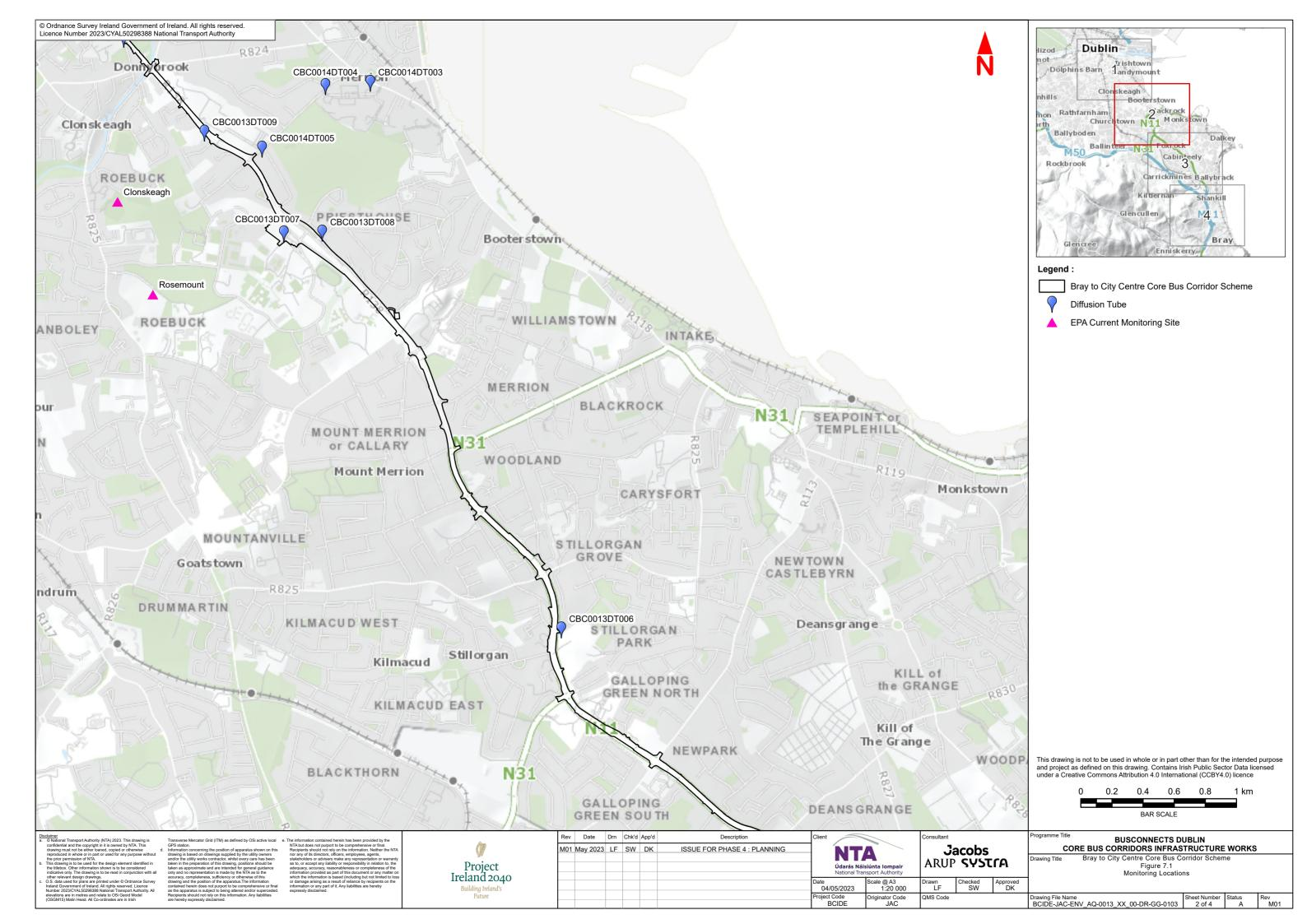
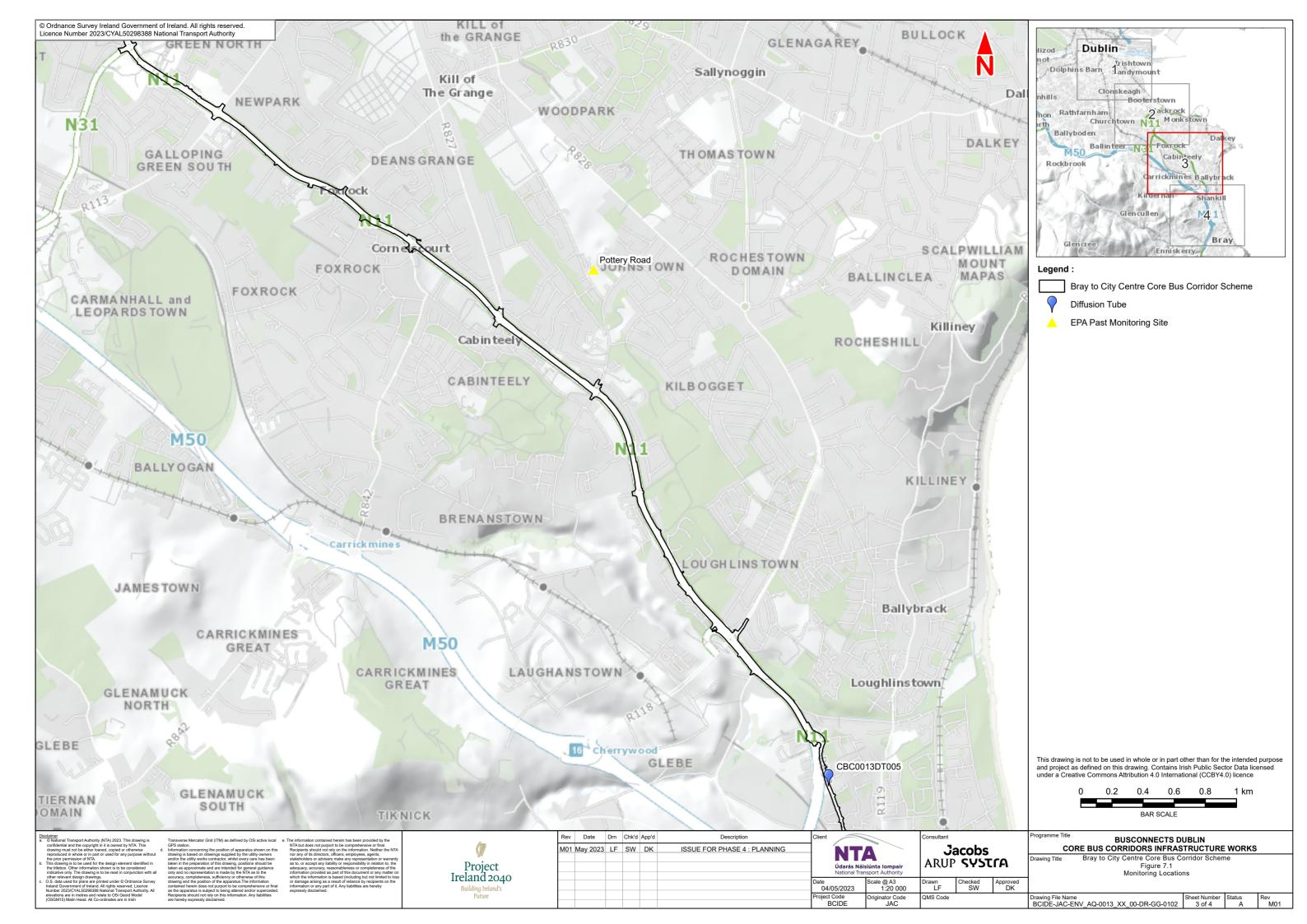
7.1 Monitoring Locations

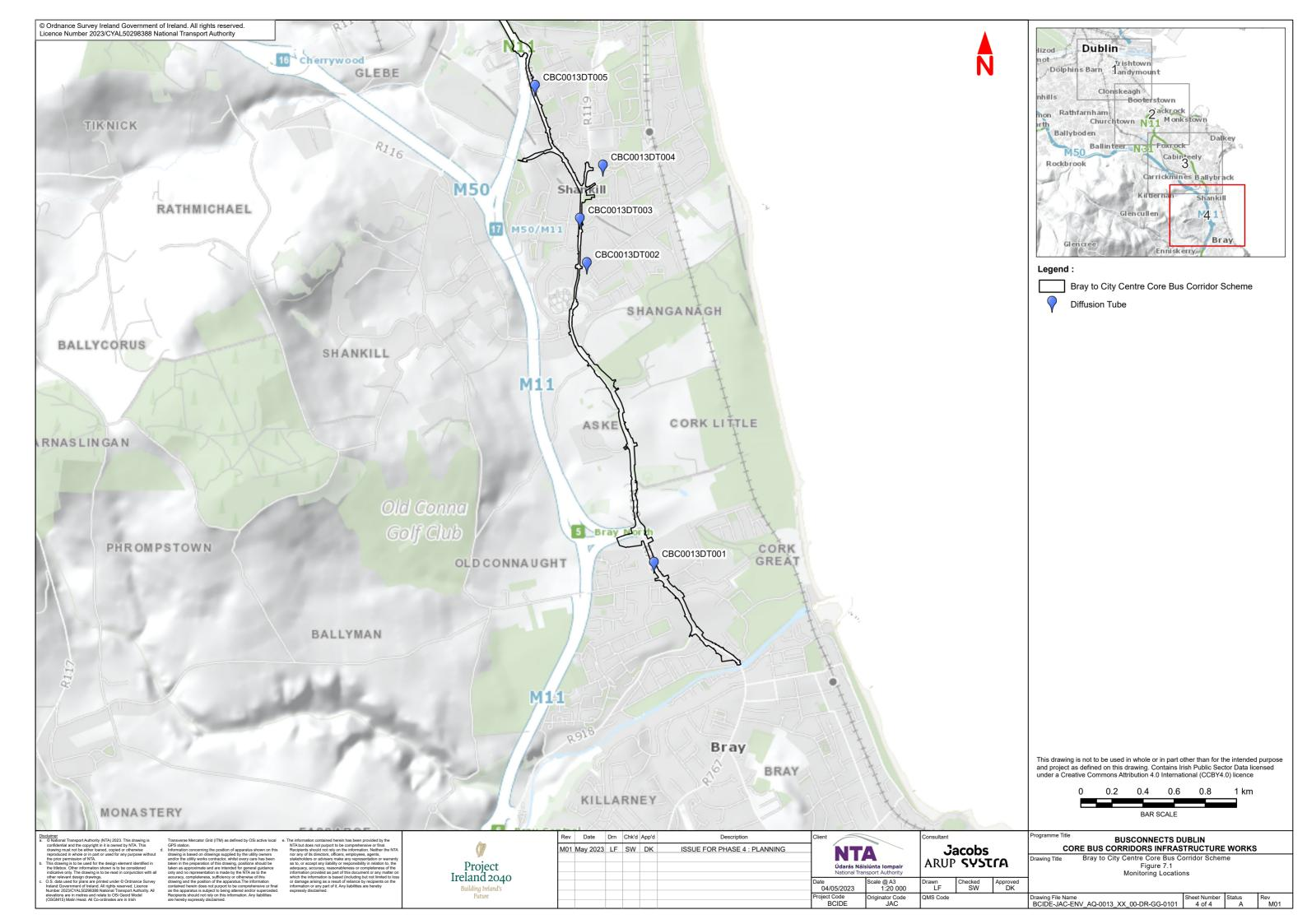









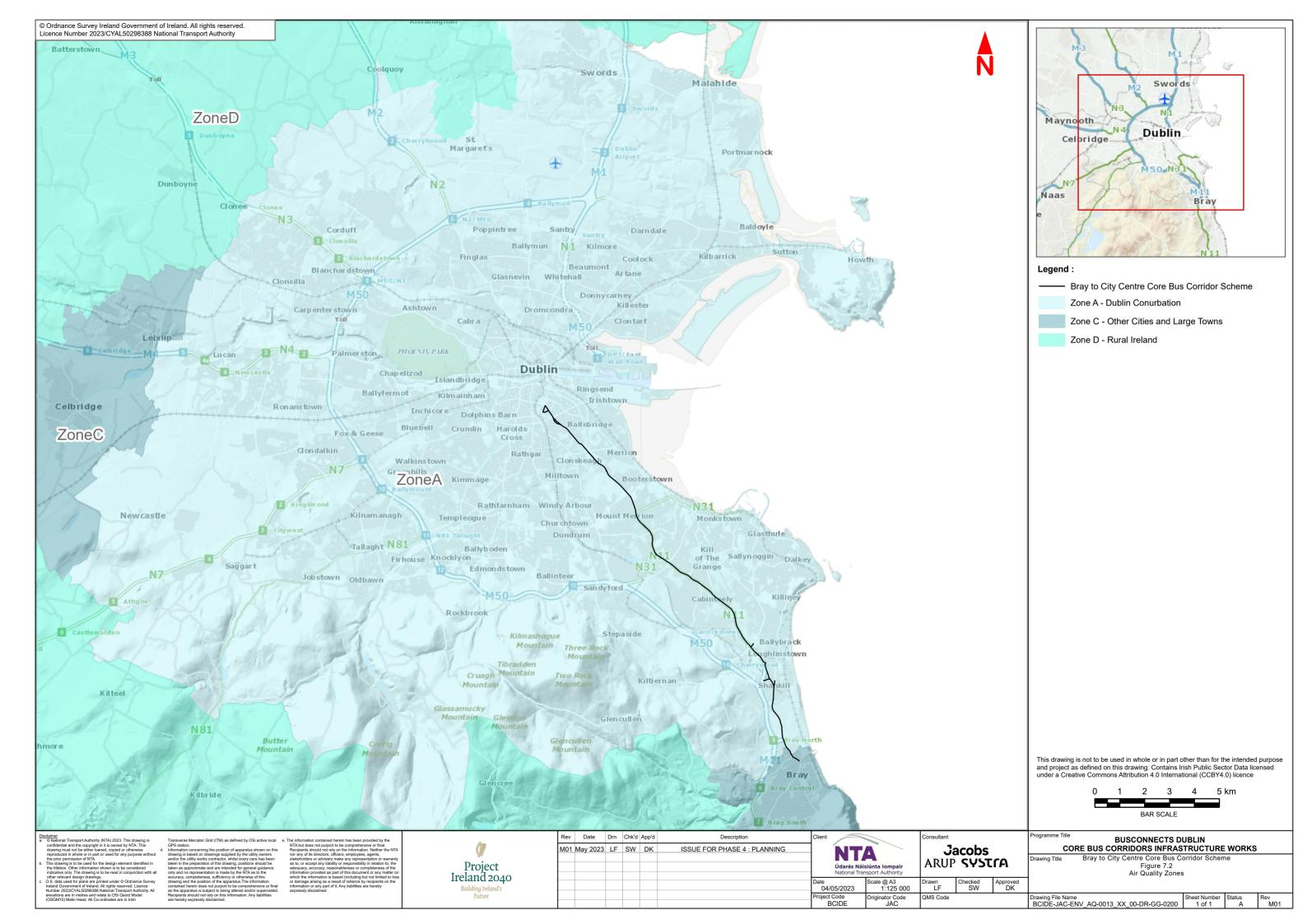




7.2 Air Quality Zones




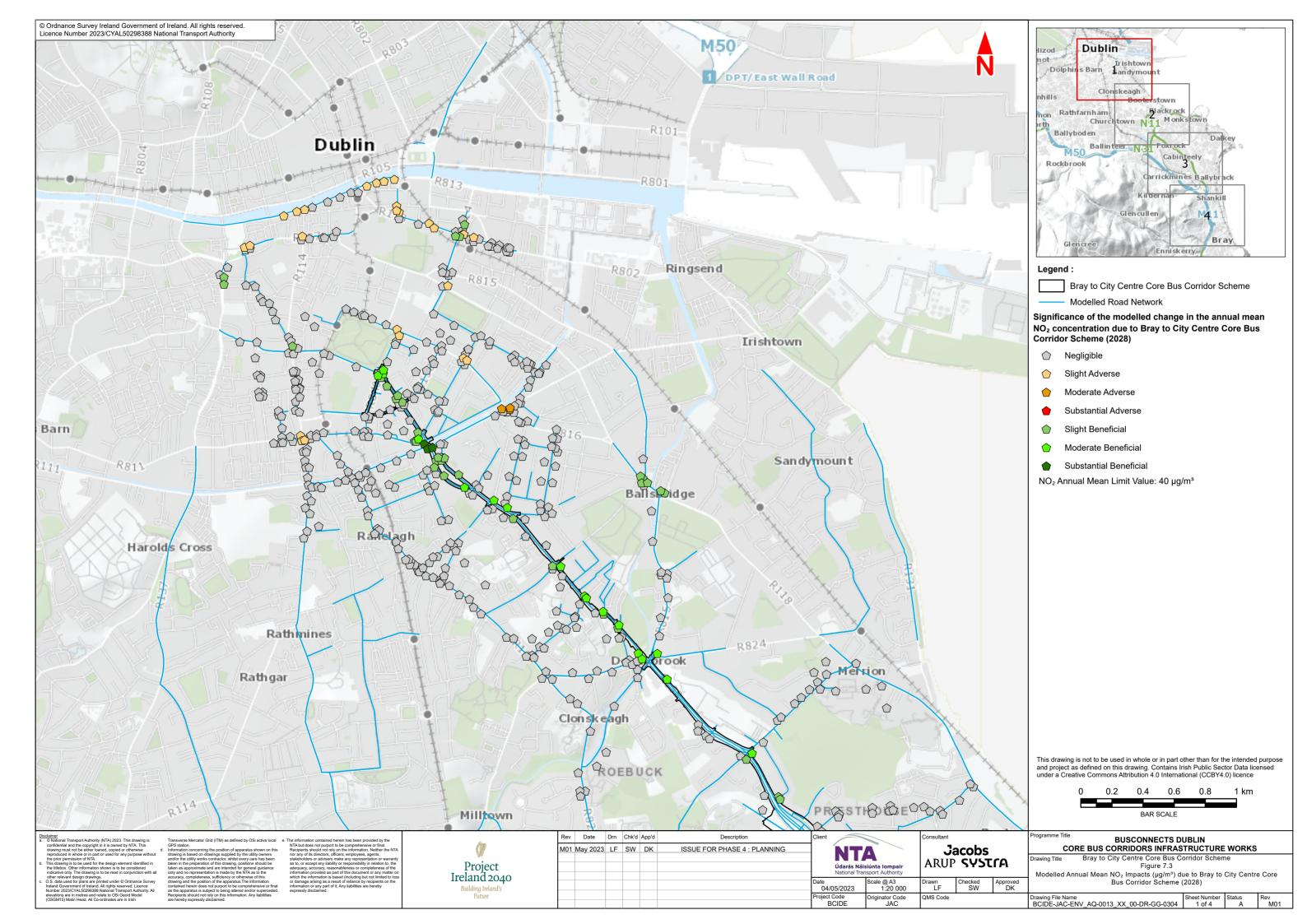


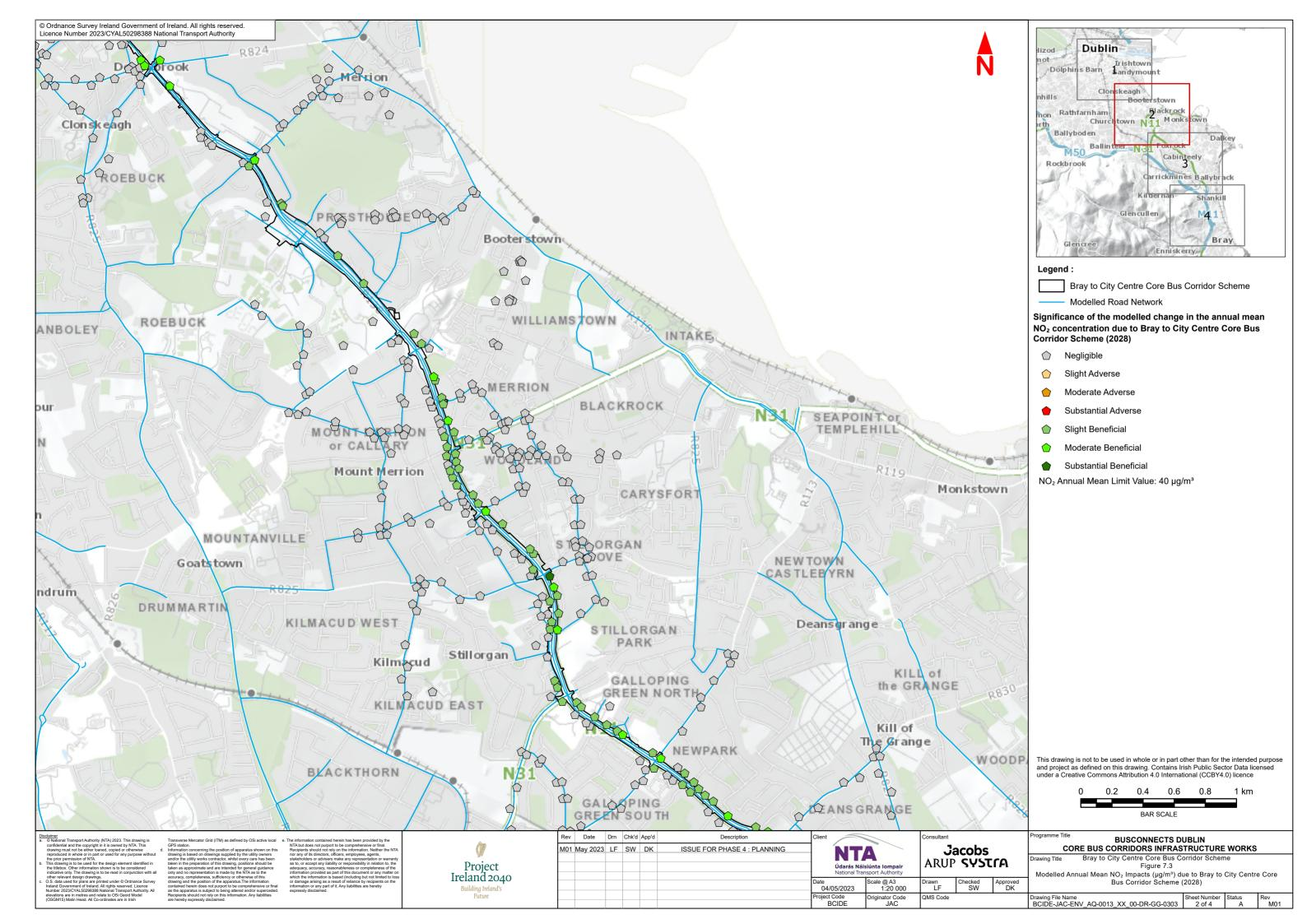


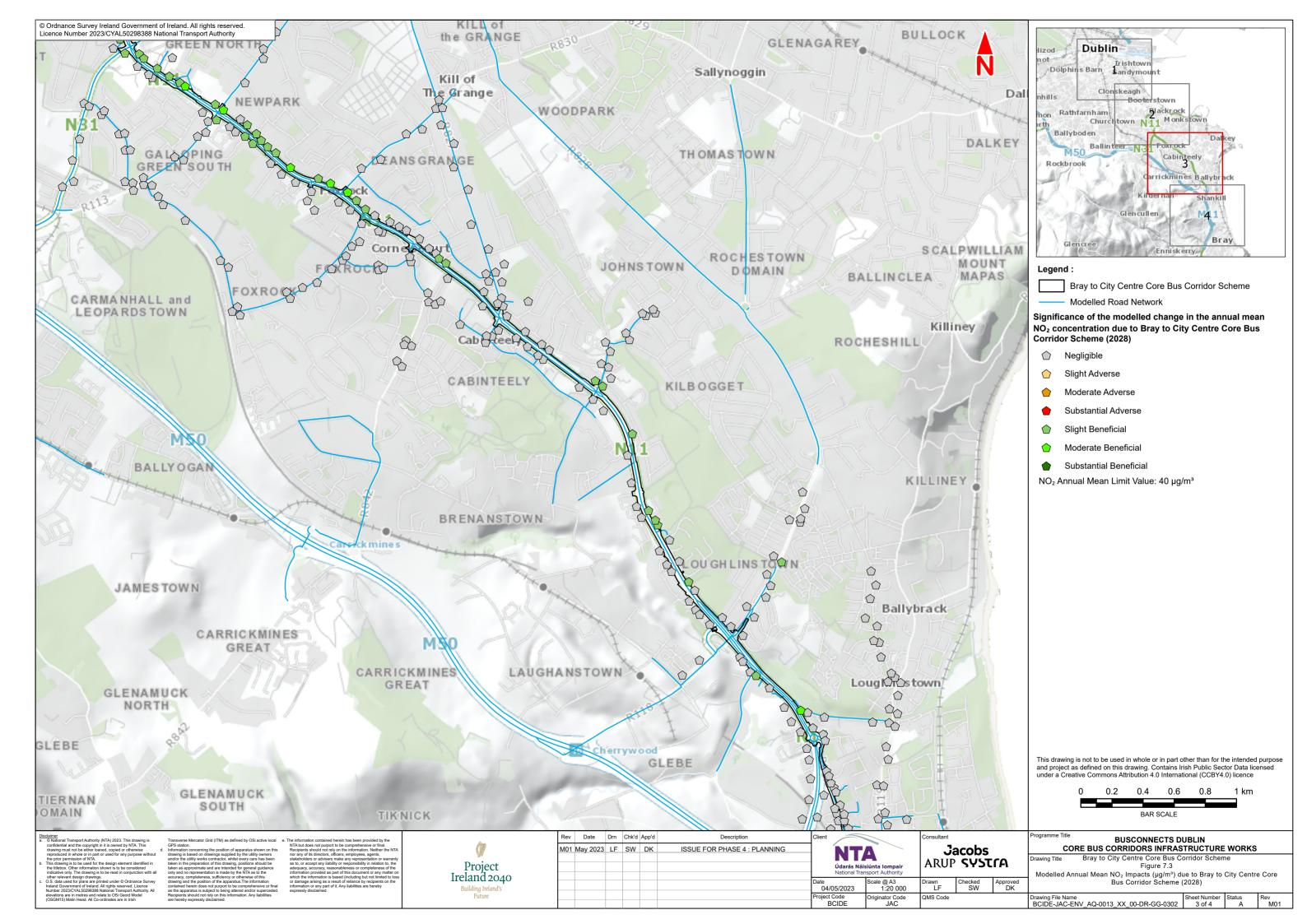
7.3
Modelled Annual Mean
NO₂ Impacts (μg/m³) due to
Bray to City Centre Core Bus
Corridor Scheme (2028)

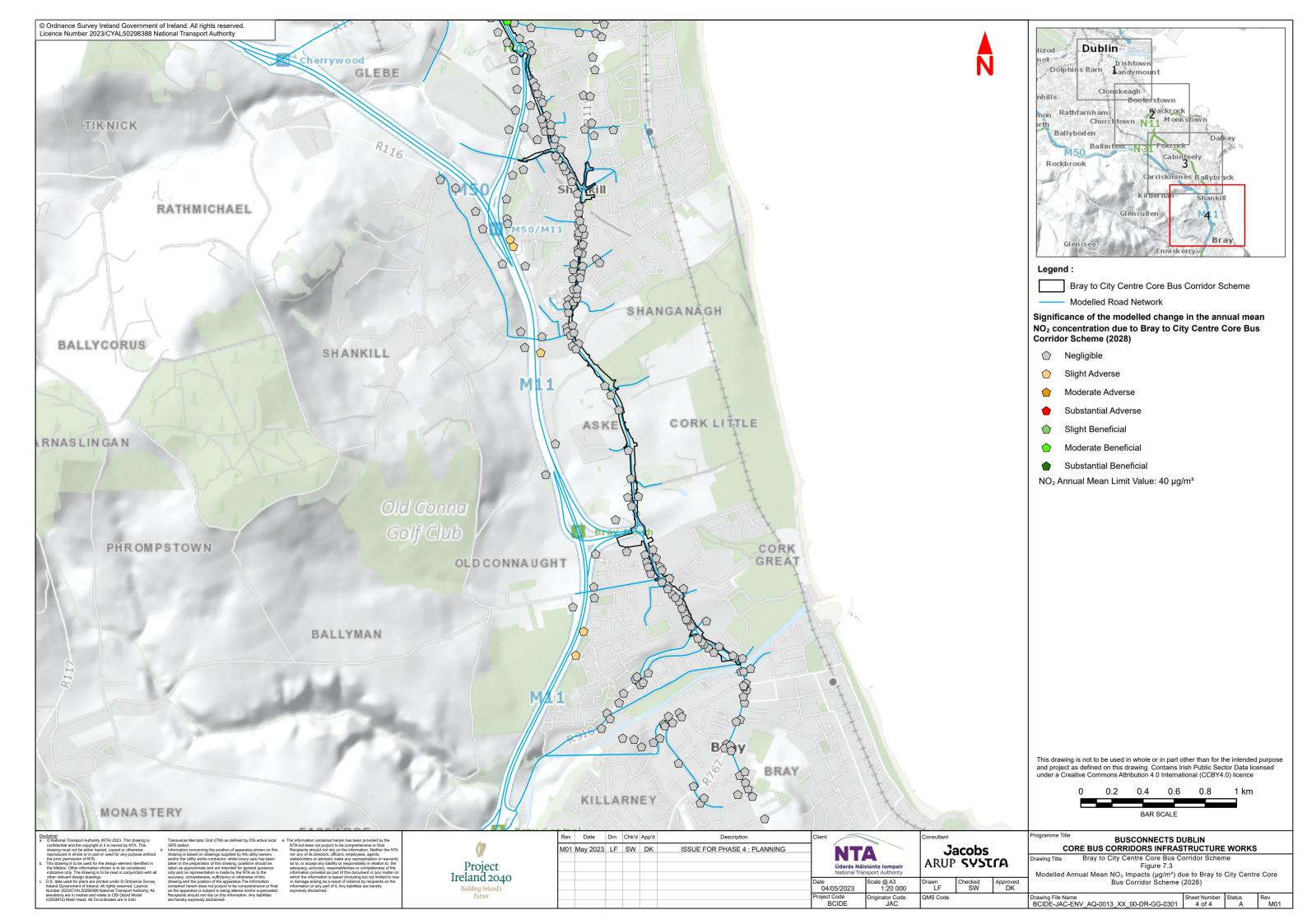








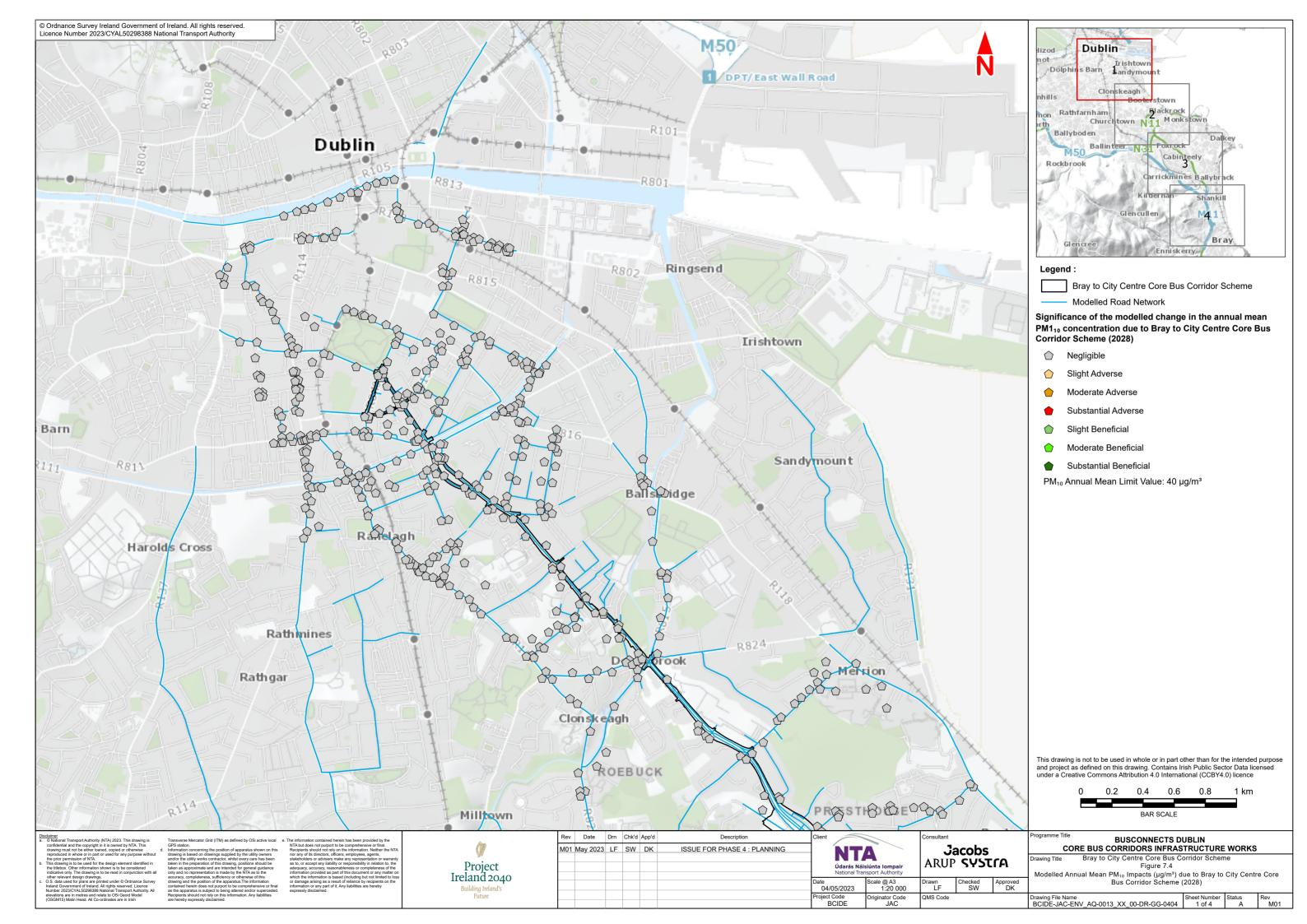


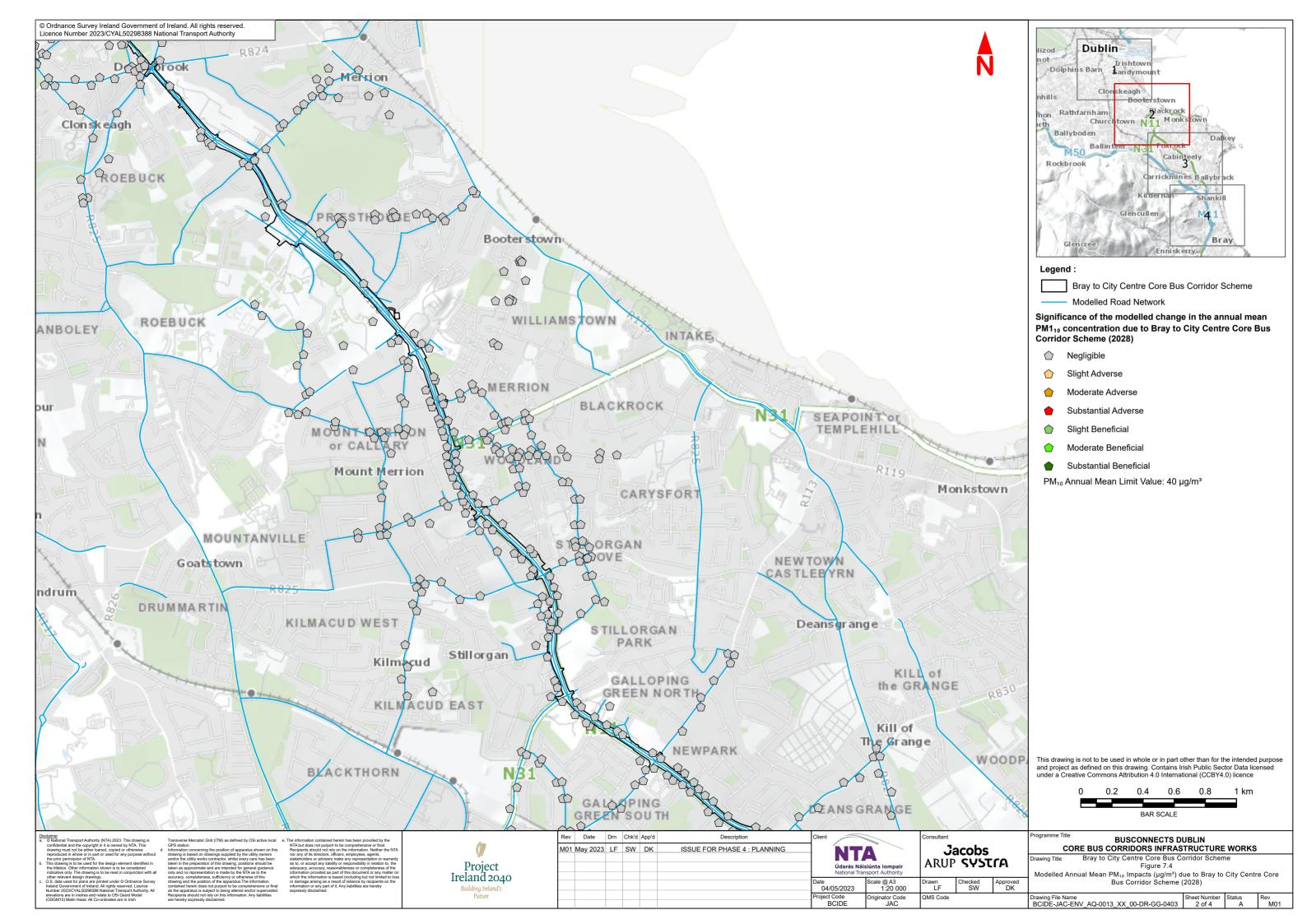


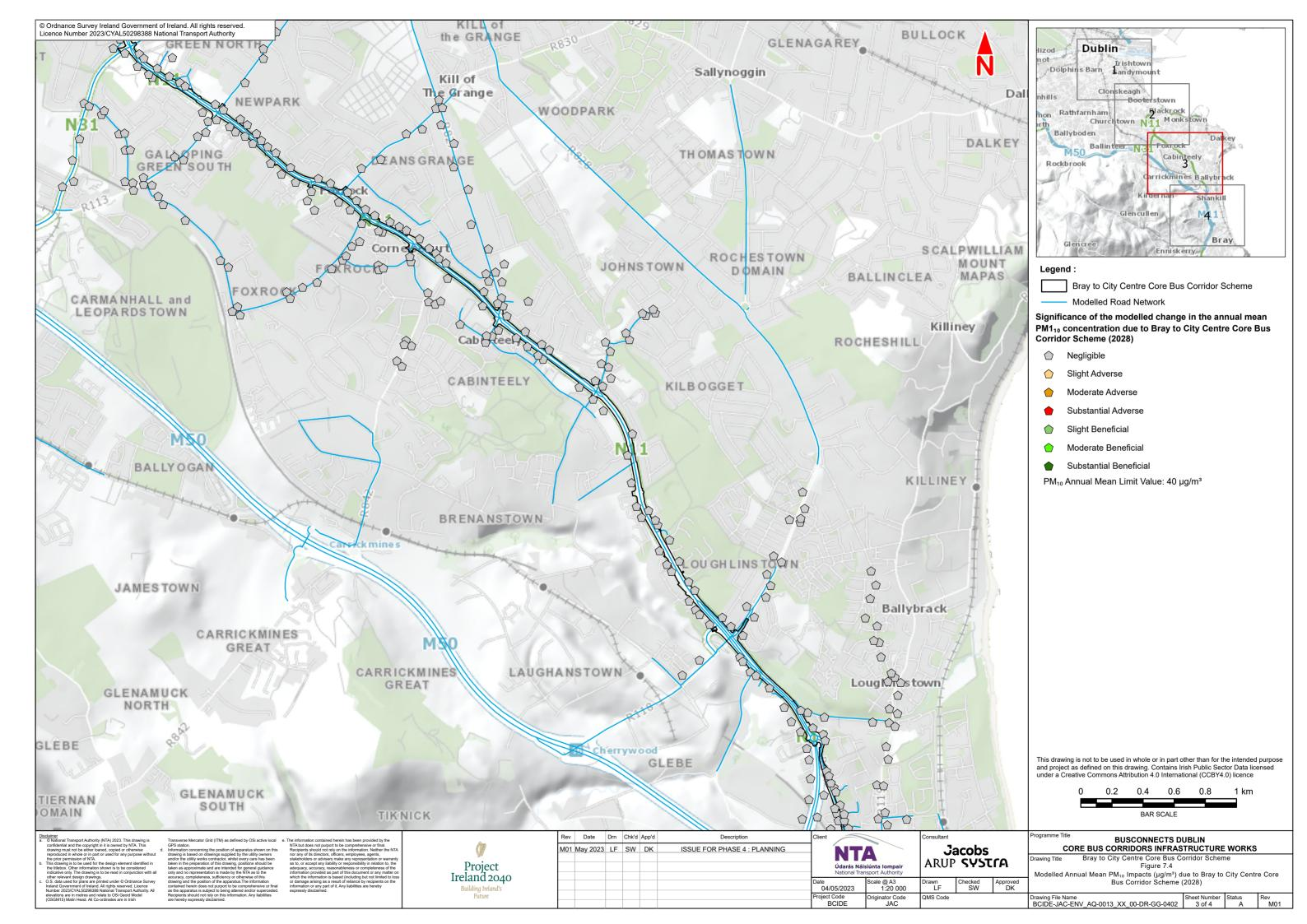
7.4
Modelled Annual Mean
PM₁₀ Impacts (µg/m³) due to
Bray to City Centre Core Bus
Corridor Scheme (2028)

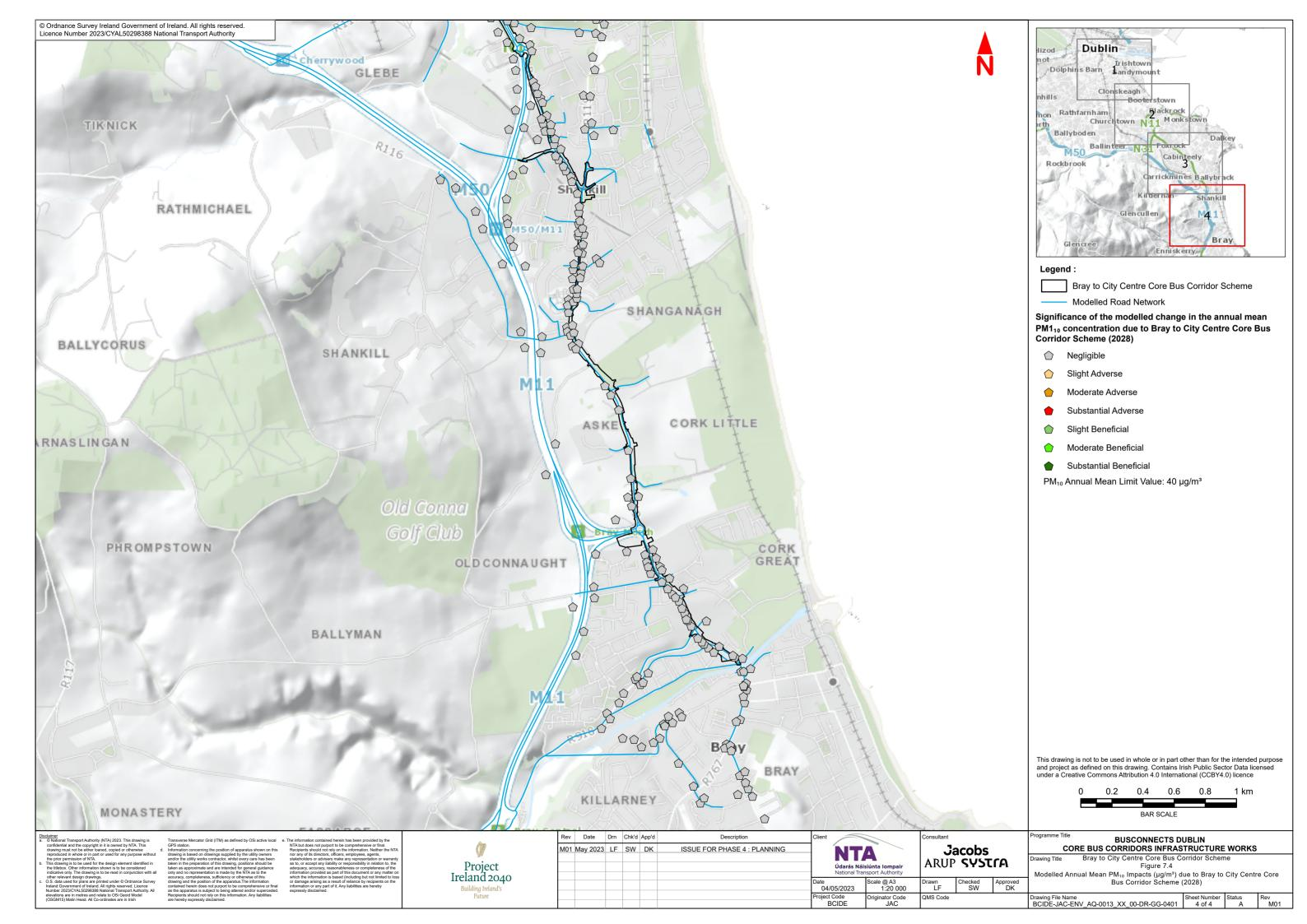









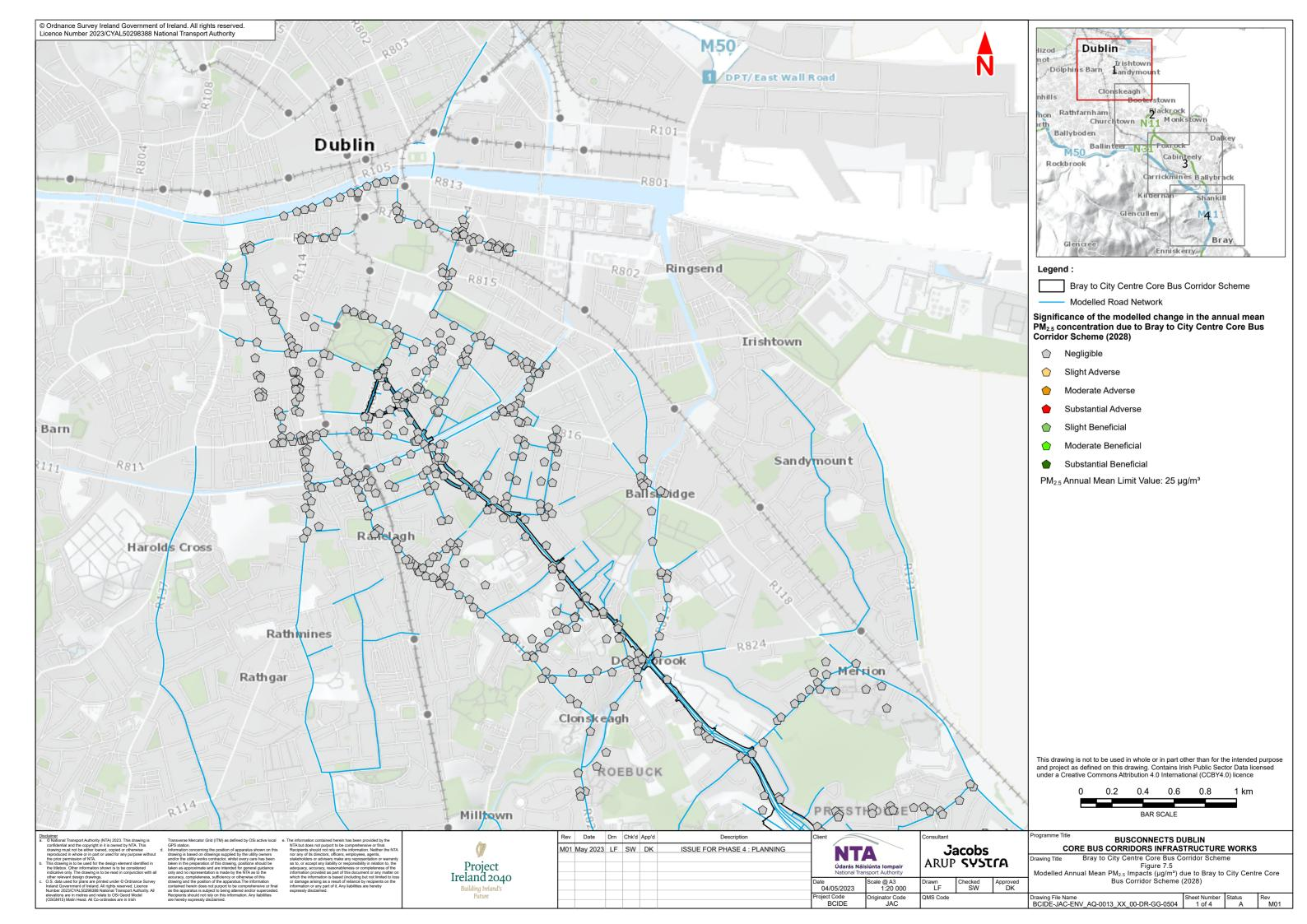


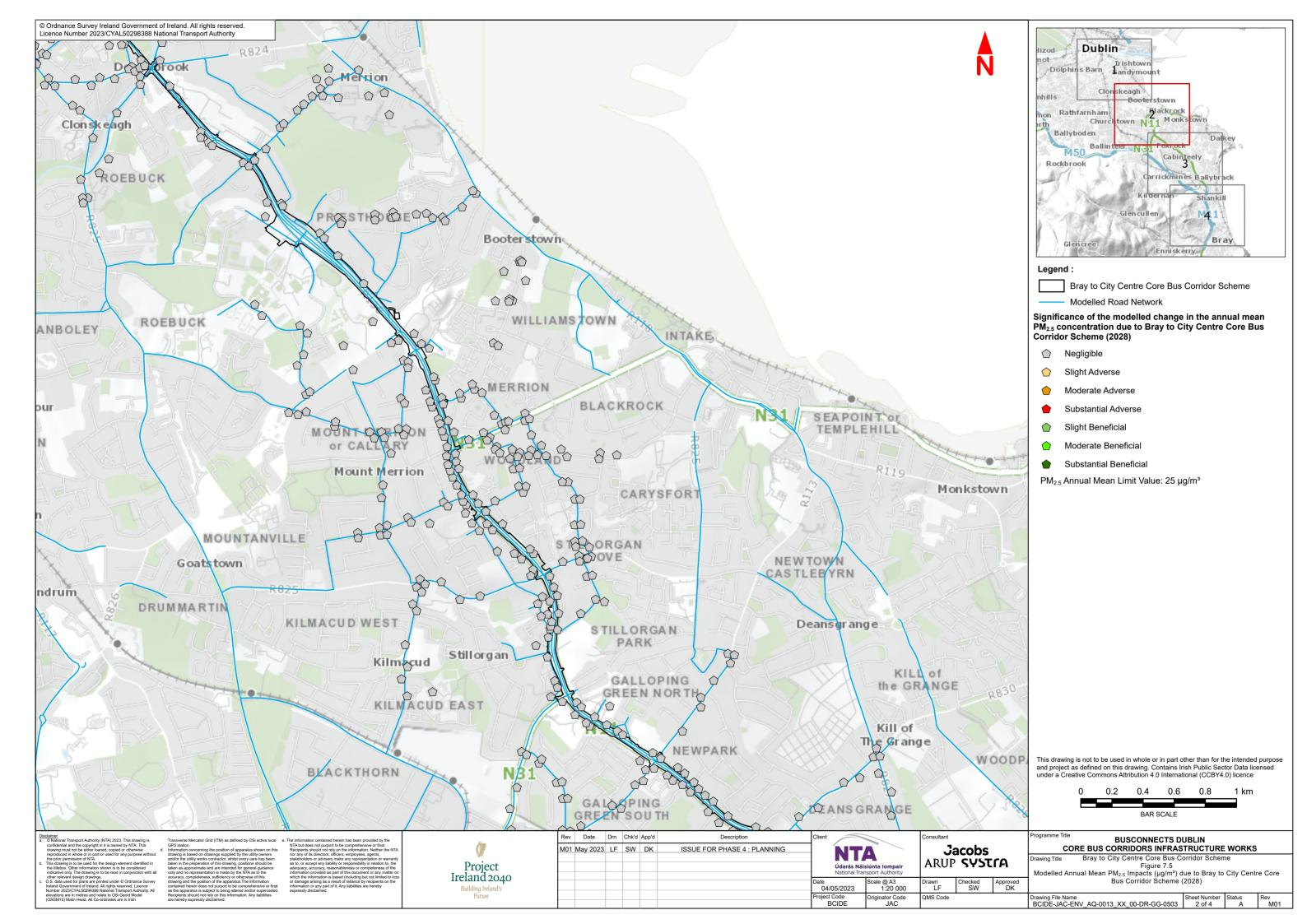


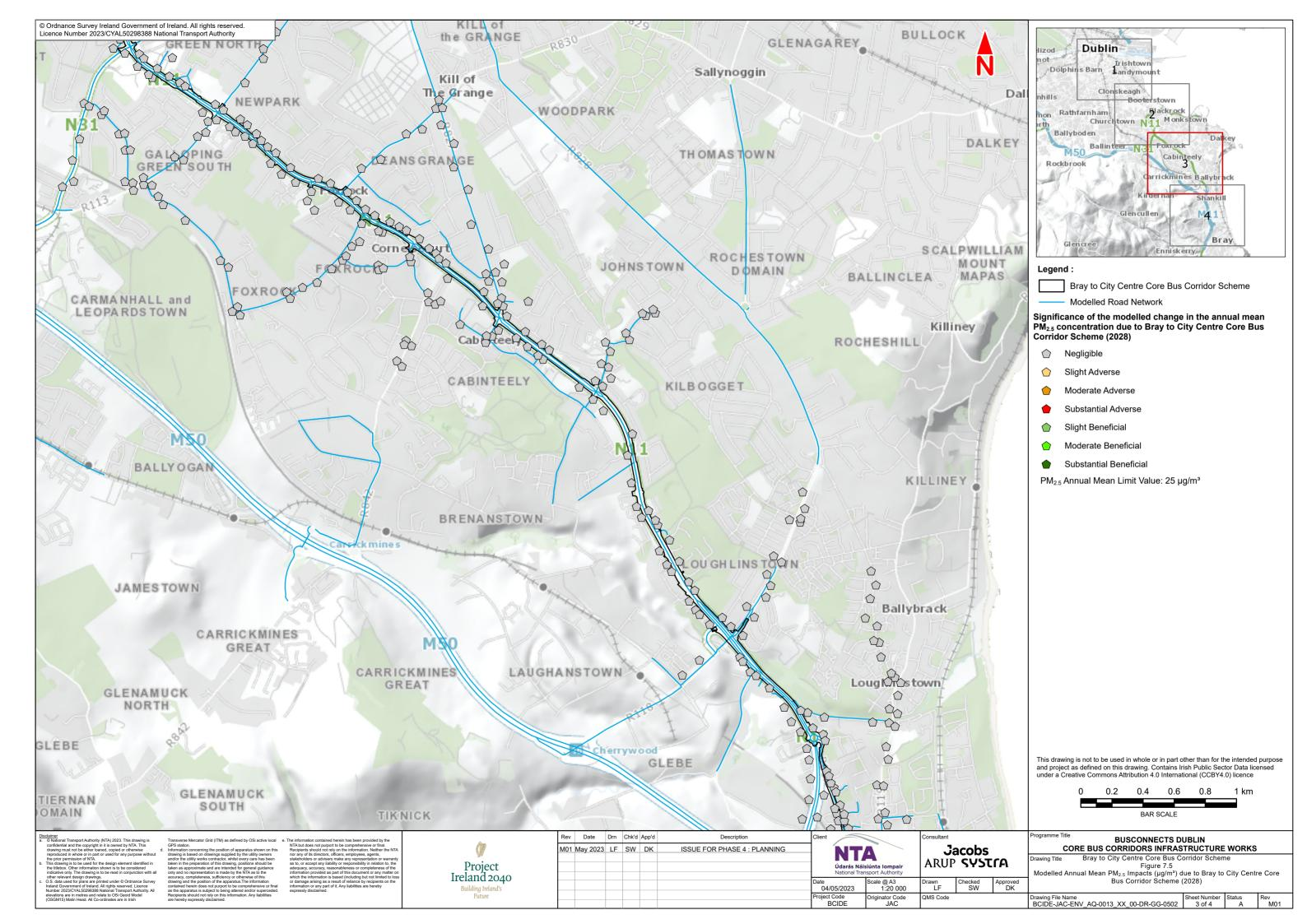
7.5
Modelled Annual Mean
PM_{2.5} Impacts (μg/m³) due to
Bray to City Centre Core Bus
Corridor Scheme (2028)

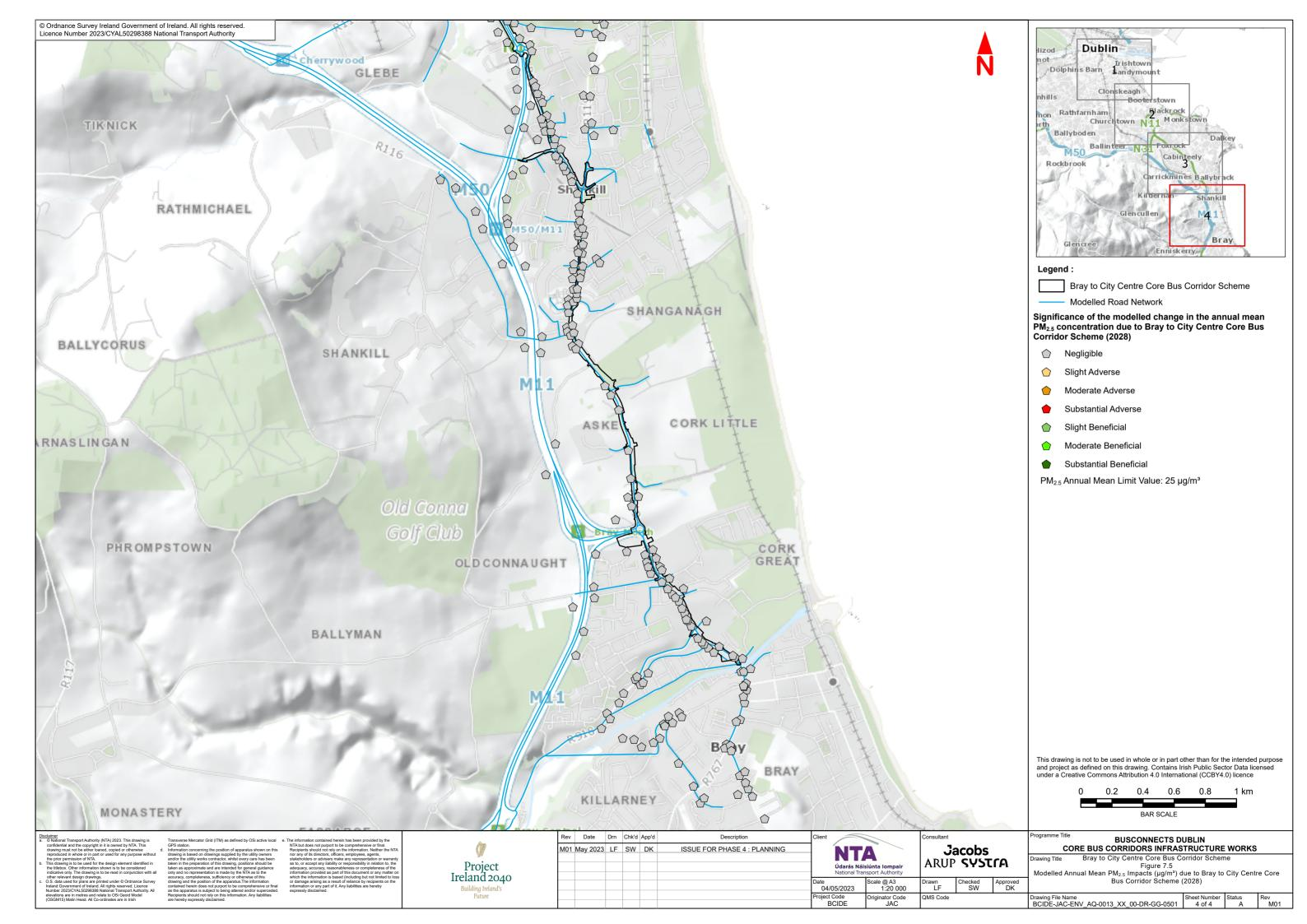









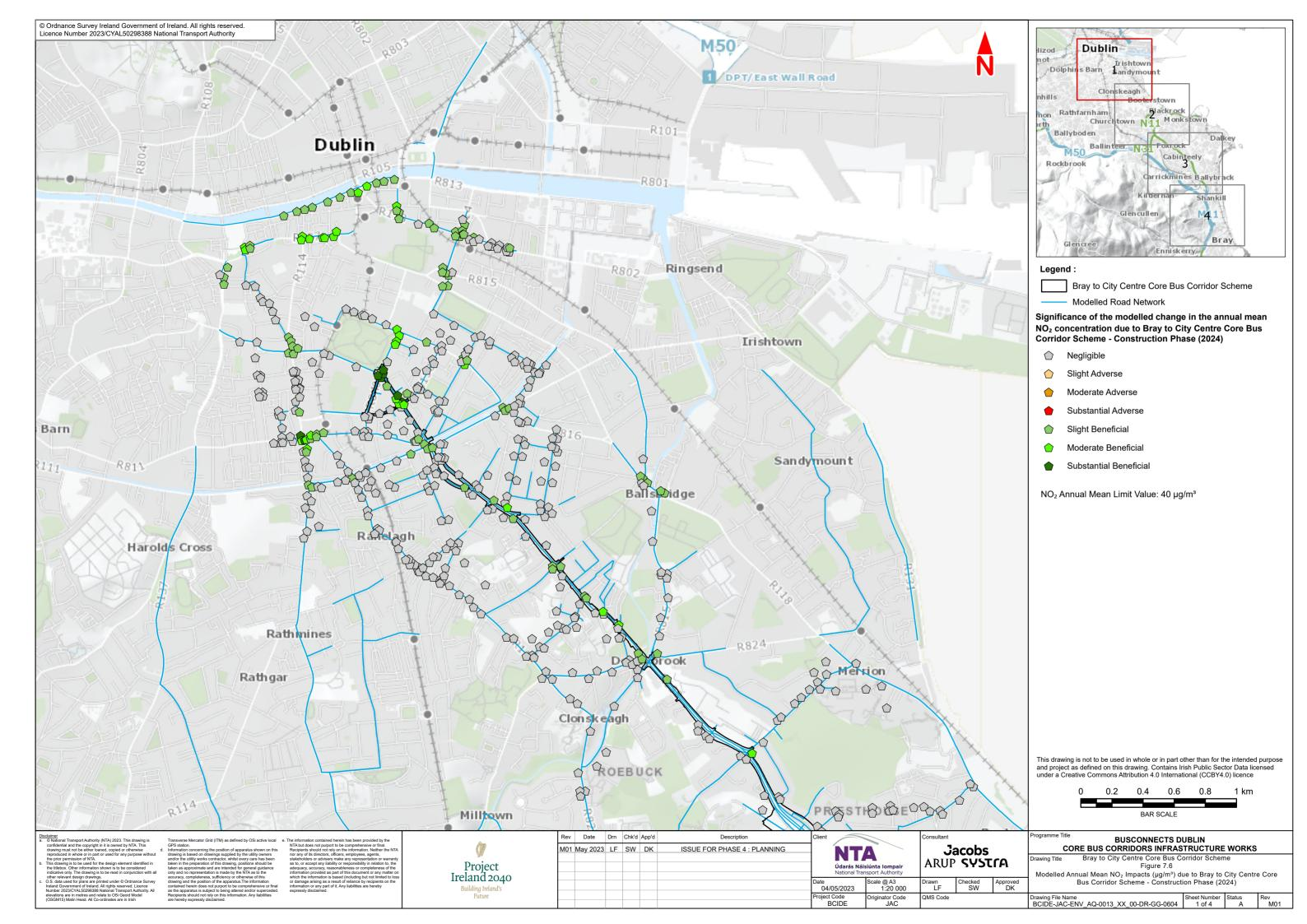


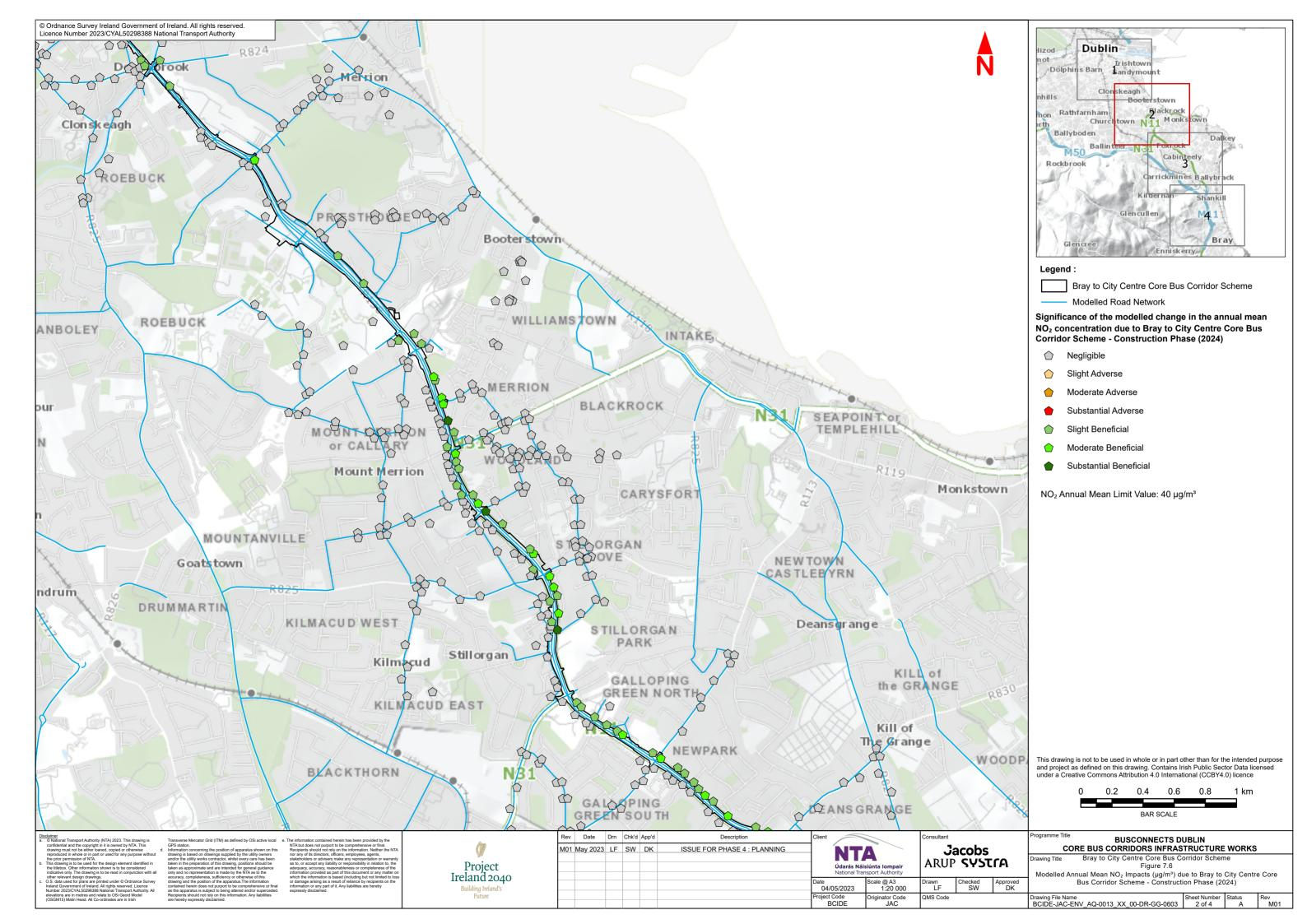


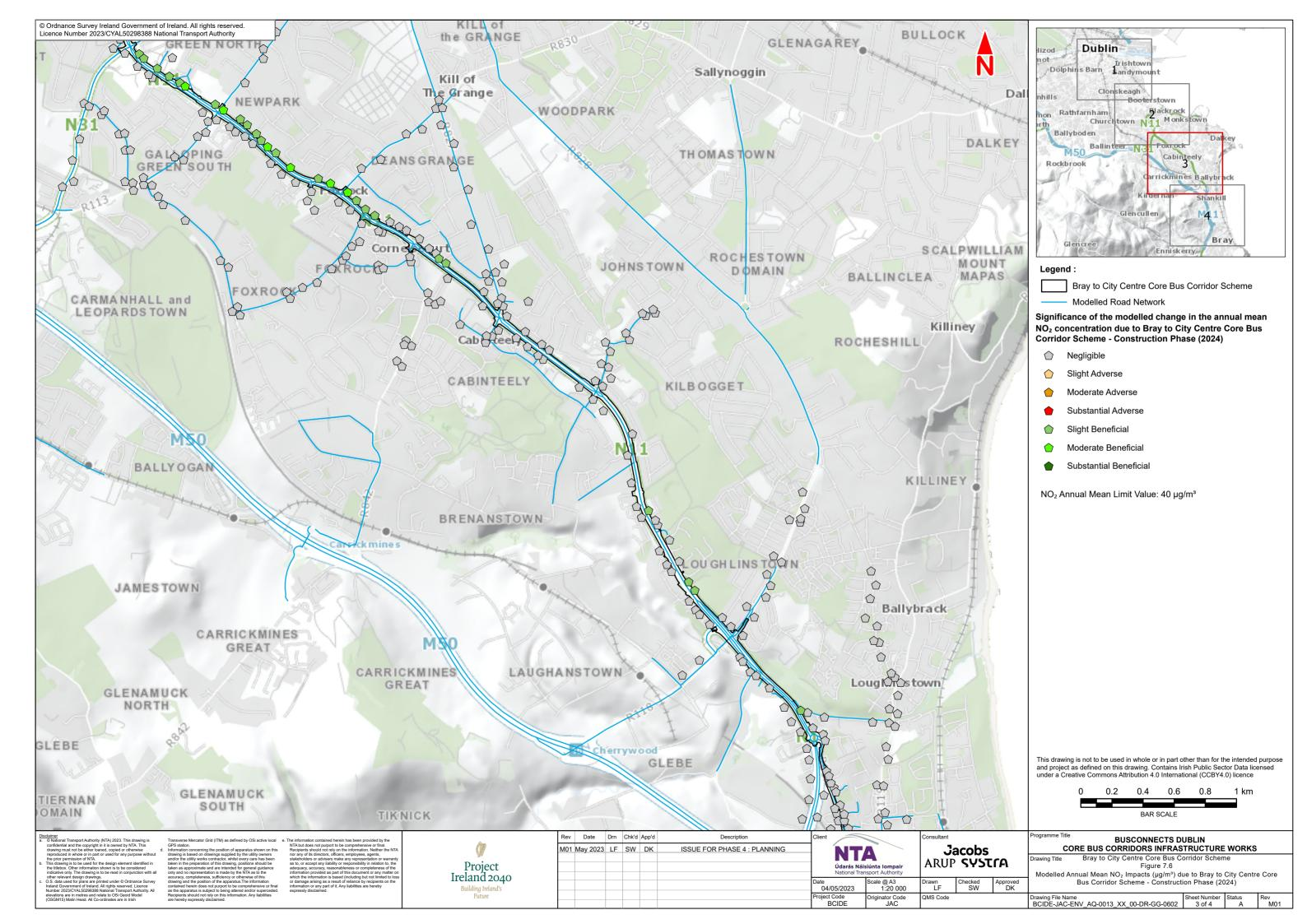
7.6
Modelled Annual Mean
NO₂ Impacts (μg/m³) due to
Bray to City Centre Core Bus
Corridor Scheme - Construction
Phase (2024)

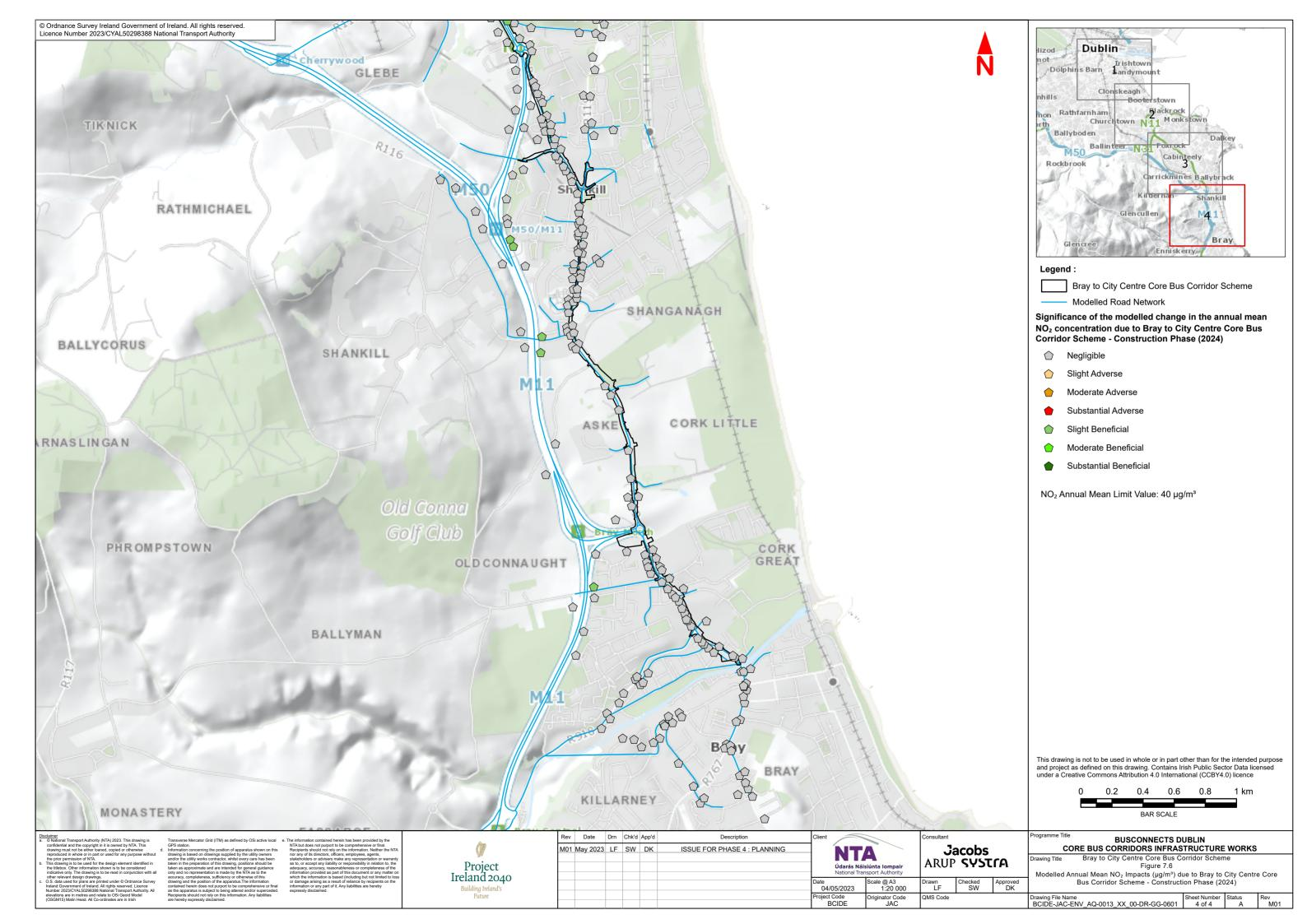









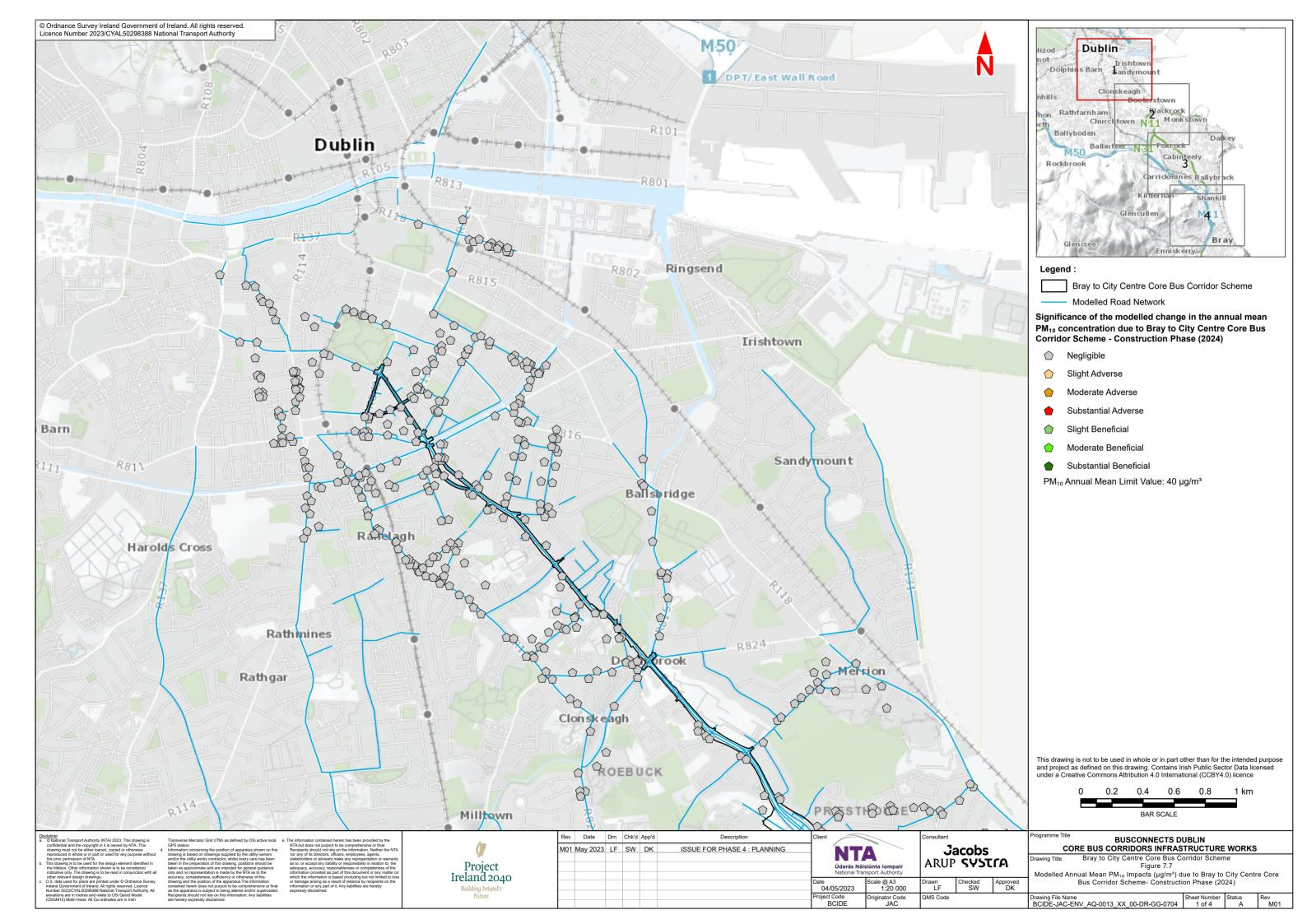


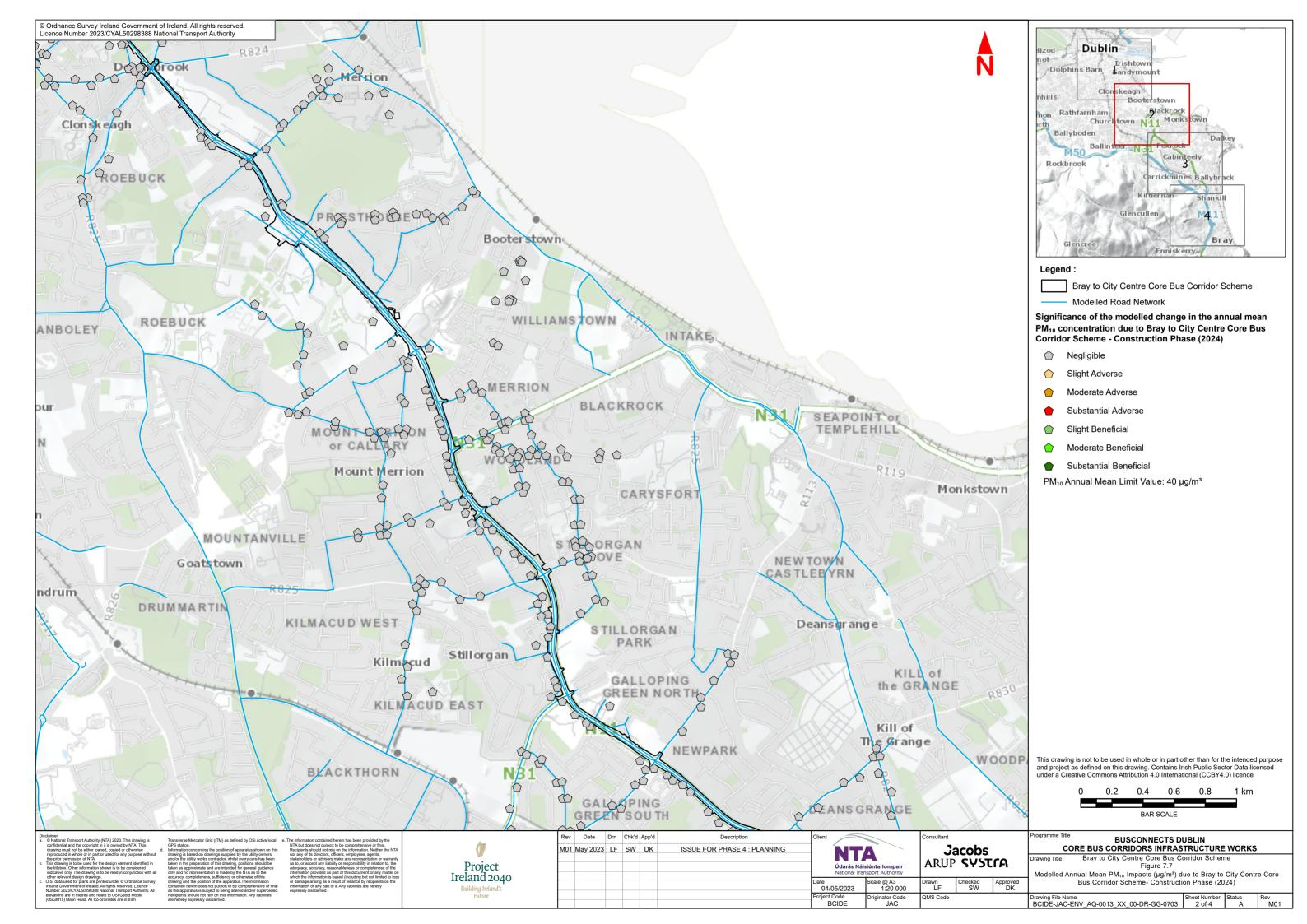


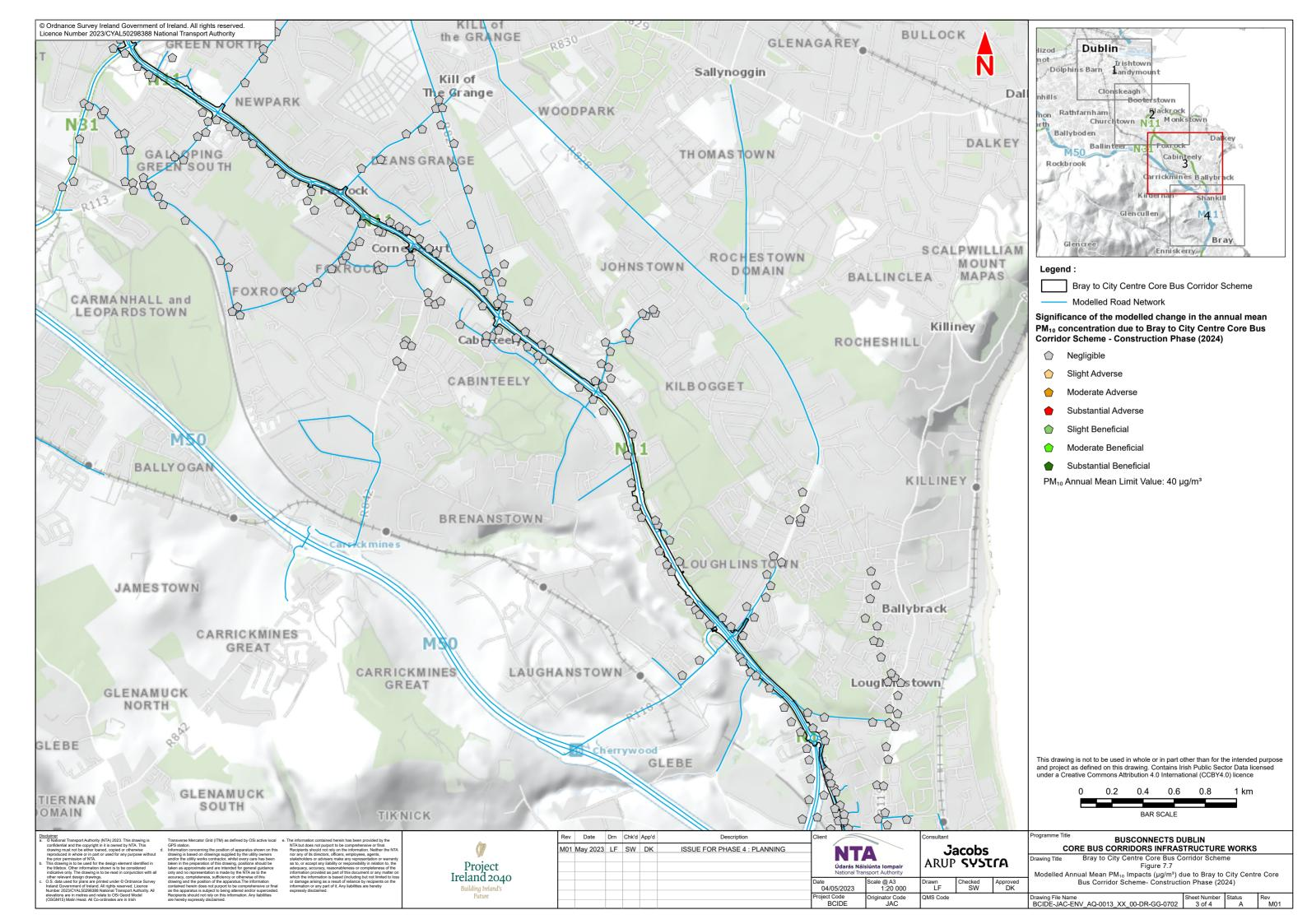
7.7
Modelled Annual Mean
PM₁₀ Impacts (µg/m³) due to
Bray to City Centre Core Bus
Corridor Scheme - Construction
Phase (2024)

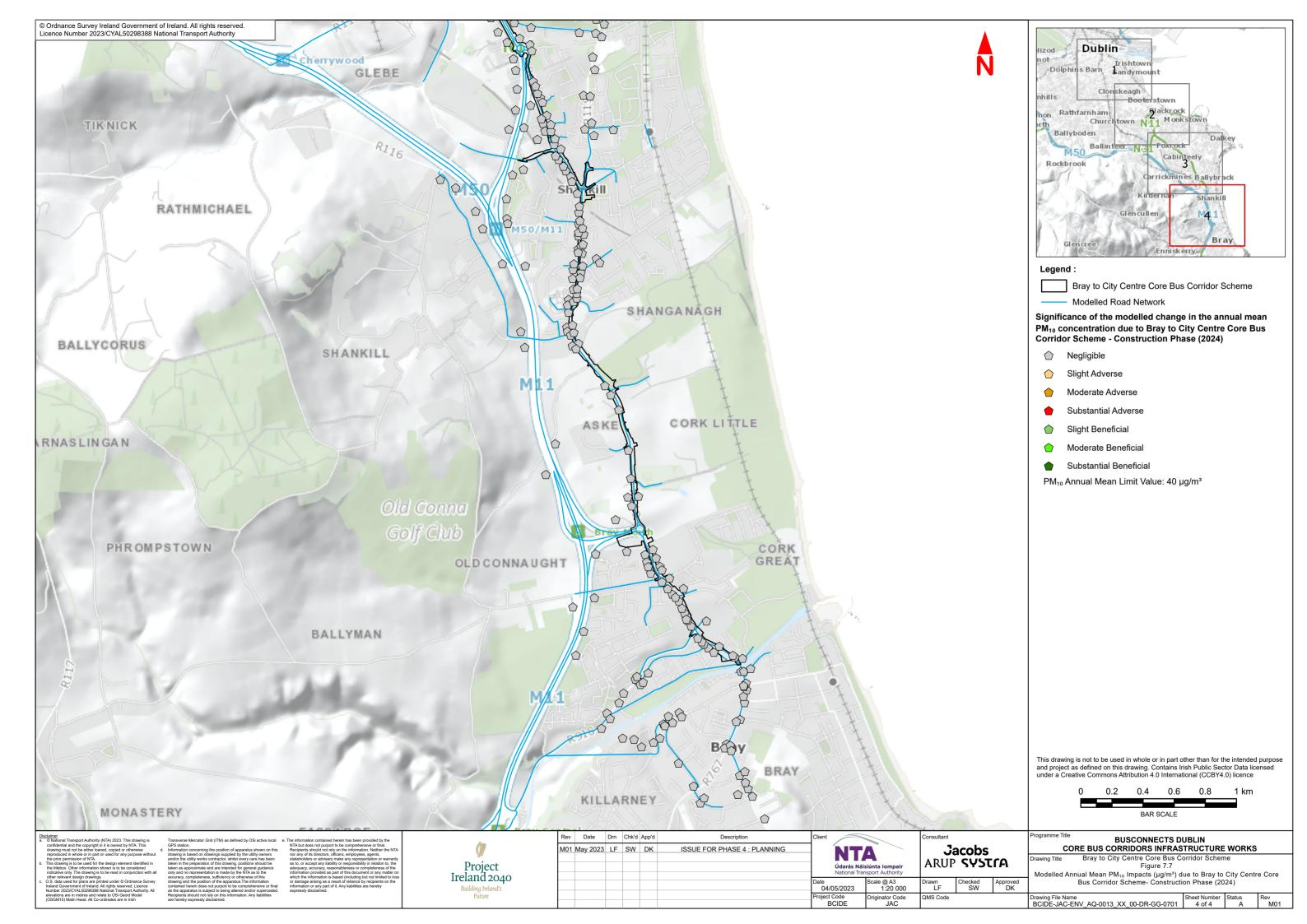












7.8 Modelled Annual Mean PM_{2.5} Impacts (μg/m³) due to Bray to City Centre Core Bus Corridor Scheme - Construction Phase (2024)



