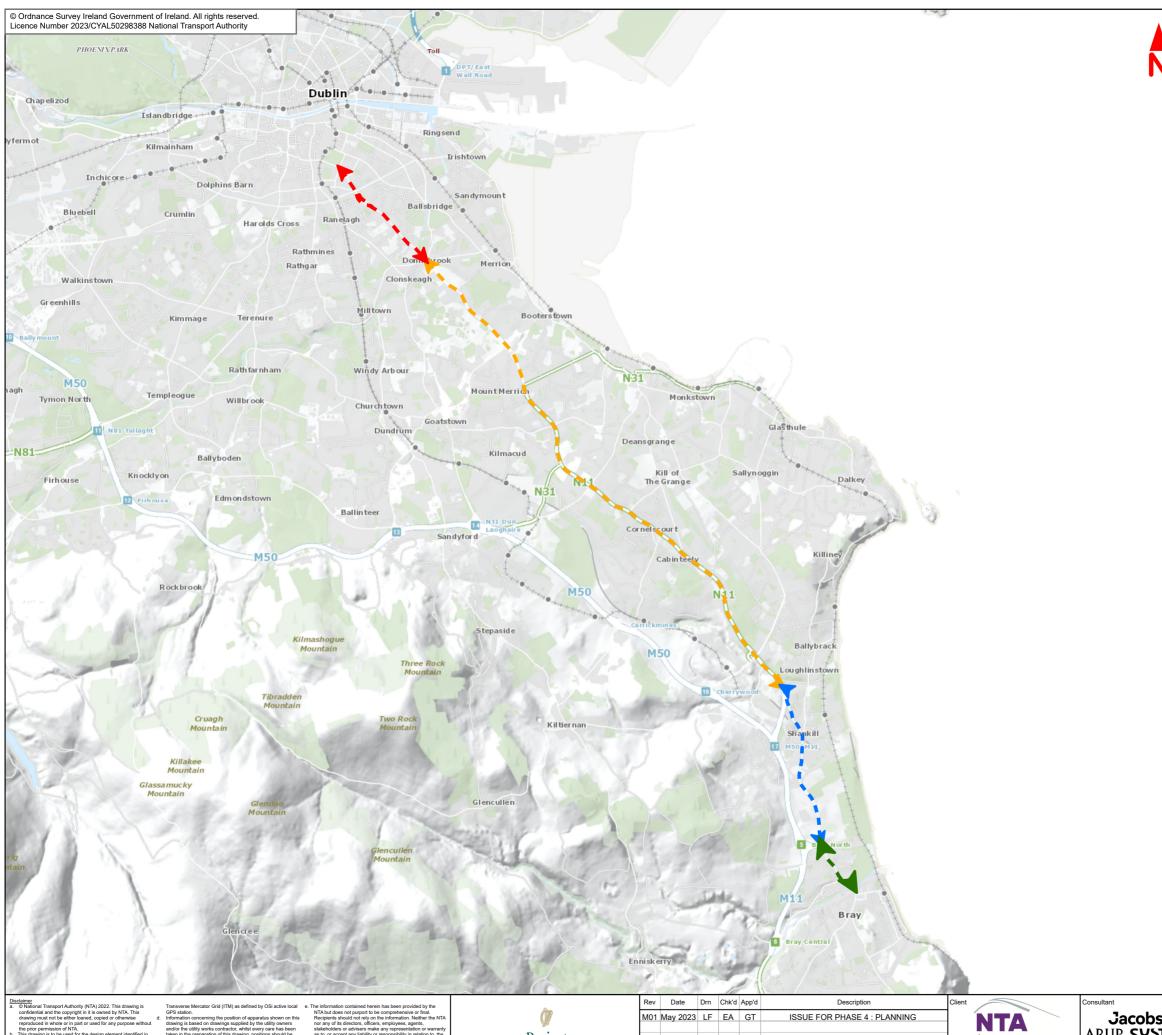
Appendix A6.1 Sub Appendix **Appendix 3 –** Maps



6.1 Proposed Scheme Extents







confidential and the copyright in it is owned by NTA. This drawing must not be either leaned, copied or dherwise the prior pemission of NTA. This drawing is to be used for any purpose without the prior pemission of NTA. This drawing is to be used for the design element identified in the tilebox. Other information shown is to be considered indicative only. The drawing is to be read in conjunction with all other relevant design drawings. O.S. data used for plans are printed under © Ordnance Survey Trainal Government of Iseland. All right reserved. Lenence Number 2022/DS, NNA_160 National Transport Authority. All elevations are in metes and relate to OS Glocol Model

Information concerning the position of apparatus shown on this if any is based or dawings supplied by the utility owners randfor the utility works contractor, whill every care has been aware the preparation of this drawing, positions should be aware as approximate and are intended for general guidance aware as approximate and are intended for general guidance the transmission of the sequence drawing and the position of the apparatus. The information contained herein does not purpor to be comprehensive or final is the apparatus is subject to being allered and/or superceded. Recipitate should not rely on this information. Any liabilities

Recipients should not rely on the information. Neither the NTA or any of 18 directors, officers, employees, agents, tableholders or advisers make any representation or warrantly also or account and tablity or responsibility in reliation to, the dequare, accuracy, reasonablemess or completeness of the which the information is based (including but not limited to loss or damage arising as a result of reliance by recipients on the findmation and reliance by recipients on the screensily disclaimed. Project Ireland 2040 Building Ireland's Future

Rev	Date	Drn	Chk'd	App'd	Description	Client		Consultant			
M01	May 2023	LF	EA	GT	ISSUE FOR PHASE 4 : PLANNING		NTTA Údarás Náisiúnta Iompair National Transport Authority		Jacobs ARUP SYSTIA		
						Date 09/05/2023	Scale @ A3 1:75 000	Drawn LF	Checked EA	Approve GT	
						Project Code BCIDE	Originator Code JAC	QMS Code			

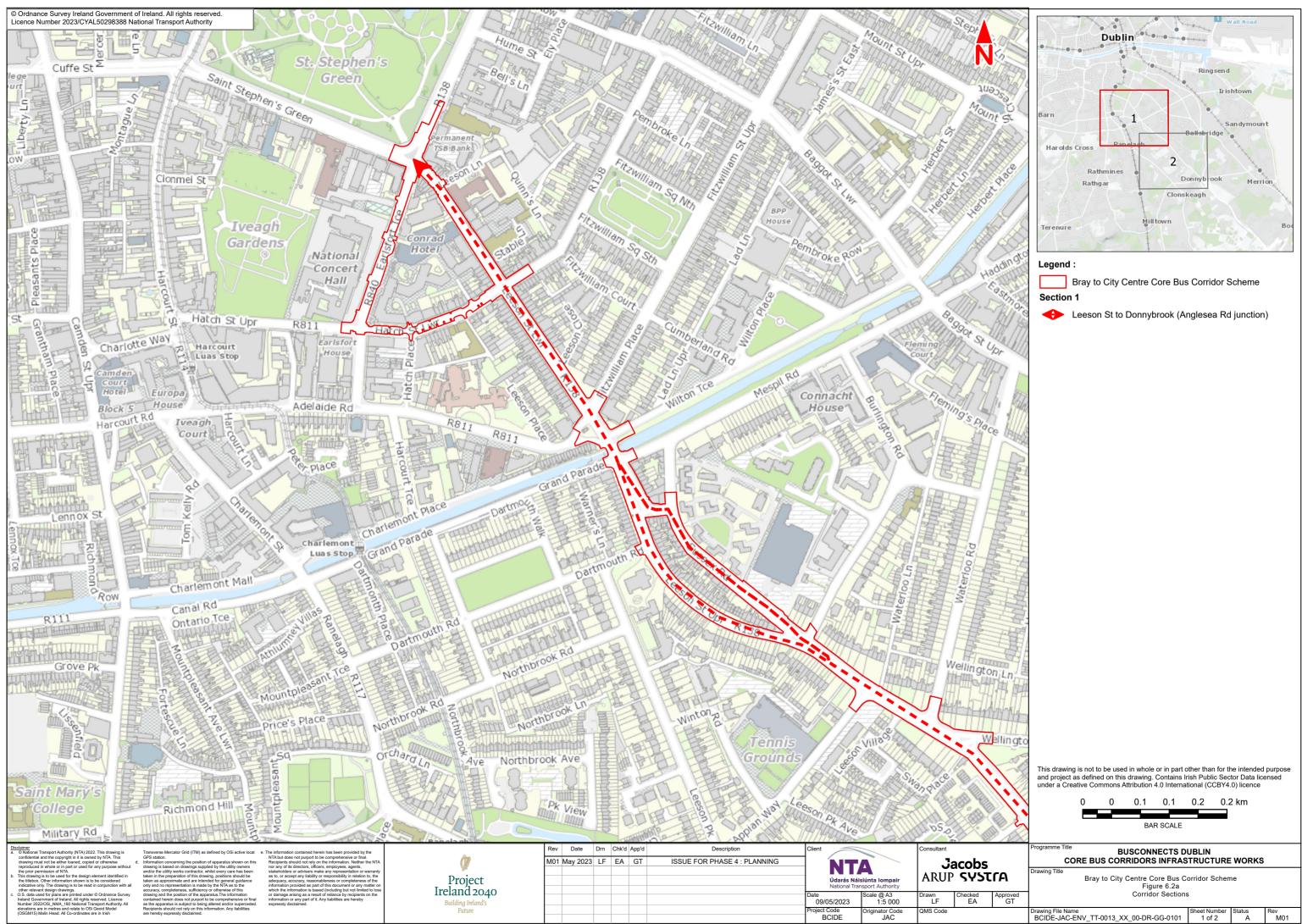
ļ		
ļ	J	

	Dublin M50-N31 Bray Greystones
	Legend :
	Section 1
	Leeson St to Donnybrook (Anglesea Rd junction)
	Section 2
	Donnybrook (Anglesea Rd junction) to Loughlinstown Roundabout
	Section 3
	Loughlinstown Roundabout to Bray North (Wilford
	Roundabout)
	Section 4
	Bray North (Wilford Roundabout) to Bray South (Fran
	O'Toole Bridge)
	This drawing is not to be used in whole or in part other than for the intended purpose and project as defined on this drawing. Contains Irish Public Sector Data licensed under a Creative Commons Attribution 4.0 International (CCBY4.0) licence 0 1 2 3 4 5 km
	BAR SCALE
	BUSCONNECTS DUBLIN CORE BUS CORRIDORS INFRASTRUCTURE WORKS
	Drawing Title Bray to City Centre Core Bus Corridor Scheme
oved	Figure 6.1 Proposed Scheme Extents
GΤ	Drawing File Name Sheet Number Status Rev
	BCIDE-JAC-ENV_TT-0013_XX_00-DR-GG-0003 1 of 1 A M01

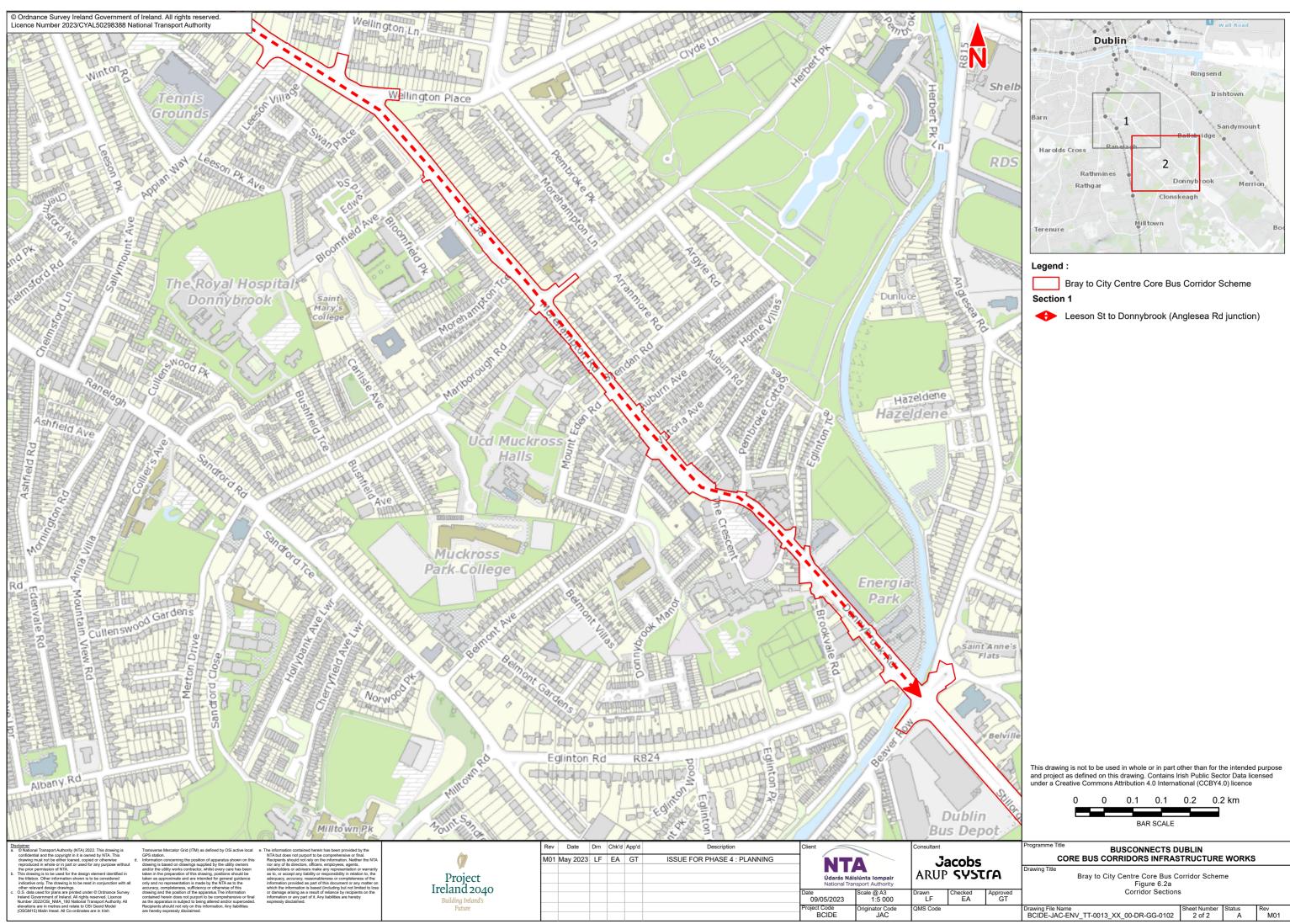
6.2 Corridor Sections







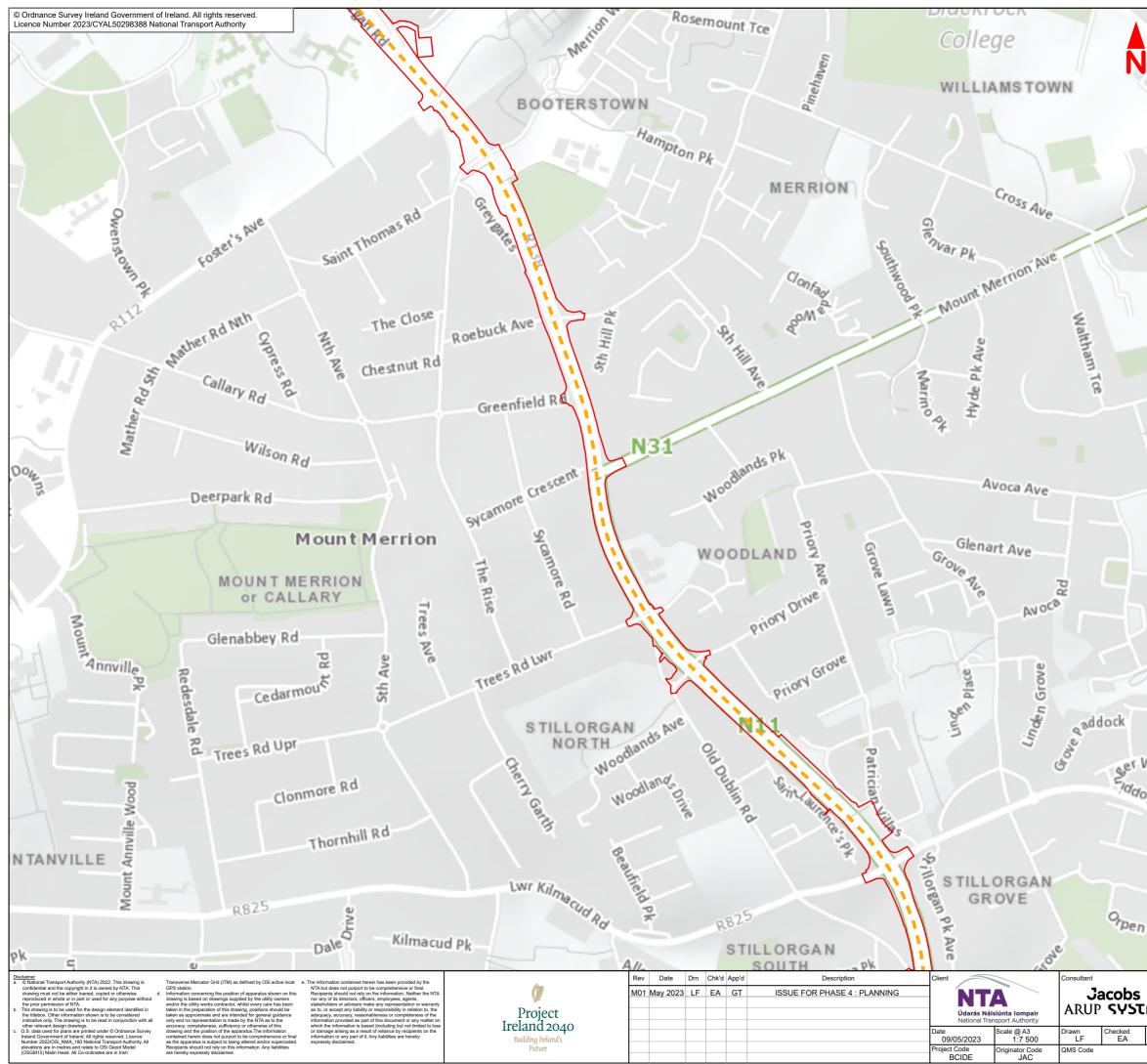
BCIDE-JAC-ENV_11-0013_XA_00-DR-GG-0101	1012	A	IVIU I
BCIDE-JAC-ENV TT-0013 XX 00-DR-GG-0101	1 of 2		M01
Drawing File Name	Sheet Number	Status	Rev



		Status	Rev
BCIDE-JAC-ENV_TT-0013_XX_00-DR-GG-0102	2 of 2	A	M01



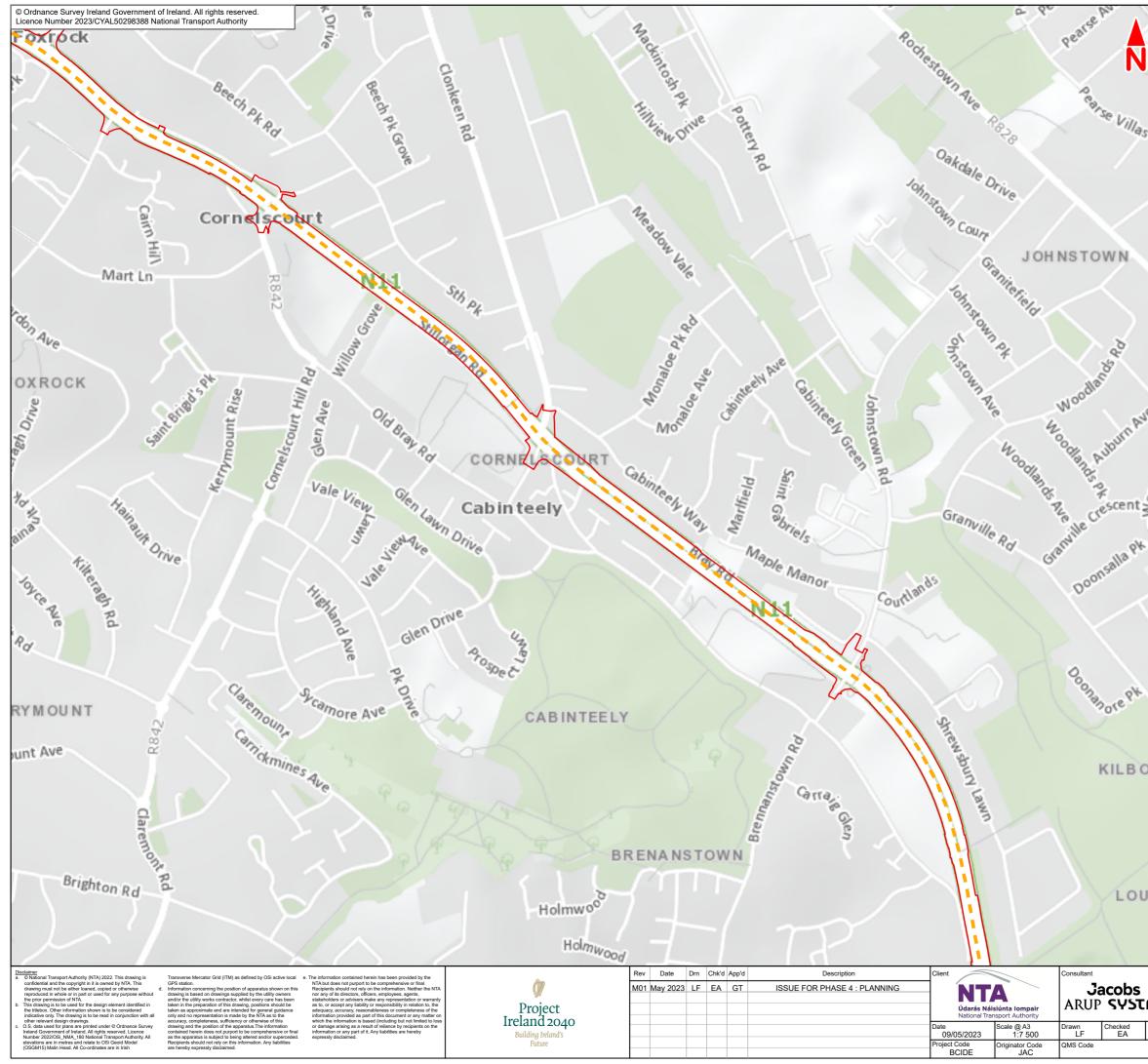
	Clonskeagh 1 Booterstown Ndy Arbour Ur chtown Dundrum Sandyford Stepa side Three Rock Mountain Legend : Bray to City Centre Core Bus Corridor Scheme
++++	Section 2 Donnybrook (Anglesea Rd junction) to Loughlinstown Roundabout
-unt Helen's Rd	
Osem	
losemoi	This drawing is not to be used in whole or in part other than for the intended purpose and project as defined on this drawing. Contains Irish Public Sector Data licensed under a Creative Commons Attribution 4.0 International (CCBY4.0) licence 0 0.1 0.1 0.2 0.3 0.4 km BAR SCALE
i TrA	Programme Title BUSCONNECTS DUBLIN CORE BUS CORRIDORS INFRASTRUCTURE WORKS Drawing Title Bray to City Centre Core Bus Corridor Scheme Figure 6.2b
Approved GT	Drawing File Name BCIDE-LAC-ENV, TT-0013, XX, 00-DR-GG-0103, 1 of 5 A M01



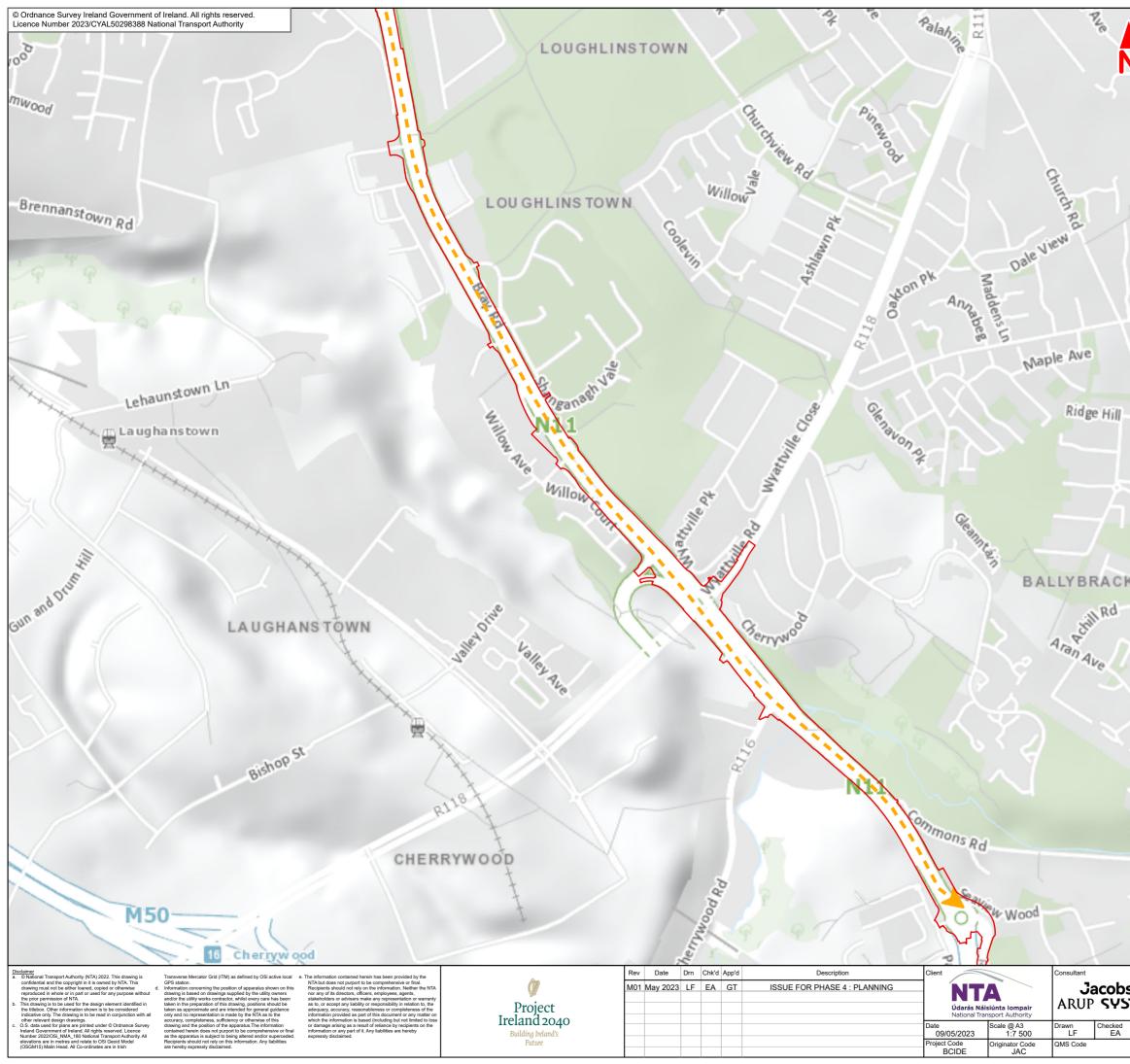
	Clonskeagh 1 Booterstown My Arbour Merrion N31 My Arbour Merrion N31 Monkstown Glasthule M13 of The Sallynoggin Dalke Grange Killiney Killiney Killiney Killiney Killiney Killiney Killiney Killiney Killiney Killiney Killiney Killiney
BI	Bray to City Centre Core Bus Corridor Scheme Section 2
Gree	Donnybrook (Anglesea Rd junction) to Loughlinstown Roundabout
A	
Avoca Pk	
00	
\mathbf{P}	
Was	
Wood OO	
Ro	
	This drawing is not to be used in whole or in part other than for the intended purpose and project as defined on this drawing. Contains Irish Public Sector Data licensed
Ge	under a Creative Commons Attribution 4.0 International (CCBY4.0) licence 0 0.1 0.1 0.2 0.3 0.4 km
n	Programme Title BUSCONNECTS DUBLIN
ITA	CORE BUS CORRIDORS INFRASTRUCTURE WORKS Drawing Title Bray to City Centre Core Bus Corridor Scheme
Approved GT	Figure 6.2b Corridor Sections Drawing File Name Sheet Number Status Rev
	Drawing File Name Sheet Number Status Rev BCIDE-JAC-ENV_TT-0013_XX_00-DR-GG-0104 2 of 5 A M01



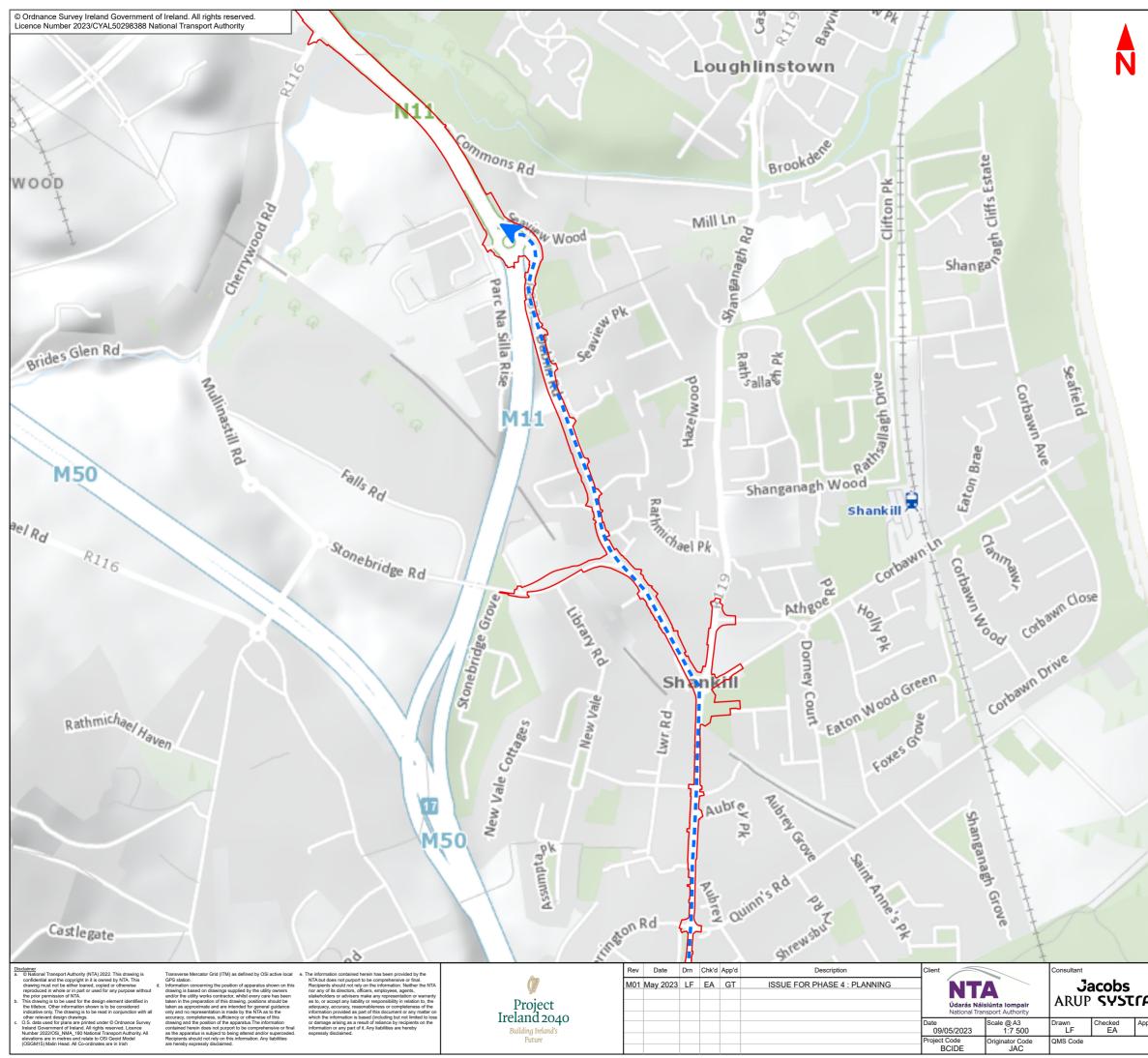
	Merrion Clonskeagh
	Hilltown 1 Booterstown
	ndy Arbour
	urchtown Mount MeZion Monkstown
\sim	Dundrum Glasthule
	N113 of The Sallynoggin Dalke
d	inteer N31 Grange
	13 San dy ford Cabin 4-ely Killiney
	N11
	ue Stepaside Carrocmines
1	Three Rock M50 5. Ballybrack
	Mountain
1	Legend :
	Bray to City Centre Core Bus Corridor
	Scheme Section 2
	Donnybrook (Anglesea Rd junction) to
-	Loughlinstown Roundabout
R827	
19-	
10	
6 31	
>	
ço.	
1001	
04 CO	
0,	
20	
D	
AL PN	
dh PK AN	
B	
eed	
5 1	
2	
	This drawing is not to be used in whole or in part other than for the intended purpose and project as defined on this drawing. Contains Irish Public Sector Data licensed
X	under a Creative Commons Attribution 4.0 International (CCBY4.0) licence
~	0 0.1 0.1 0.2 0.3 0.4 km
d.	BAR SCALE
	Programme Title BUSCONNECTS DUBLIN
	CORE BUS CORRIDORS INFRASTRUCTURE WORKS Drawing Title
	Bray to City Centre Core Bus Corridor Scheme Figure 6.2b Corridor Sections
Approved GT	Corridor Sections Drawing File Name Sheet Number Status Rev
	Drawing File Name



80	
	Clonskeagh
	lilltown 1 Booterstown
\rightarrow	ndy Arbour Mount Marion N31
	urchtown
15	Dundrum
	N113 of The Sallynoggin Dalker
	inteer N31 Grange
	13 San dy ford Cabin 4-ely Killiney
	Cabineery
	ue Stepaside M50 5. Ballybrack
	Mountain
	Legend :
	Bray to City Centre Core Bus Corridor Scheme
	Scheme Section 2
	Donnybrook (Anglesea Rd junction) to
	Loughlinstown Roundabout
Nº 7	
10	
Wooder P. Ord	
J.	
200	
Ň	
0	
6	
<u></u>	
\sim	
0000	
OGGE	
/	
UGHI	This drawing is not to be used in whole or in part other than for the intended purpose and project as defined on this drawing. Contains Irish Public Sector Data licensed
5 GHL	under a Creative Commons Attribution 4.0 International (CCBY4.0) licence
	0 0.1 0.1 0.2 0.3 0.4 km
	BAR SCALE
	Programme Title
	CORE BUS CORRIDORS INFRASTRUCTURE WORKS
A	Drawing Title Bray to City Centre Core Bus Corridor Scheme
Approved	Figure 6.2b Corridor Sections
GT	Drawing File Name BCIDE-JAC-ENV TT-0013 XX 00-DR-GG-0106 4 of 5 A M01

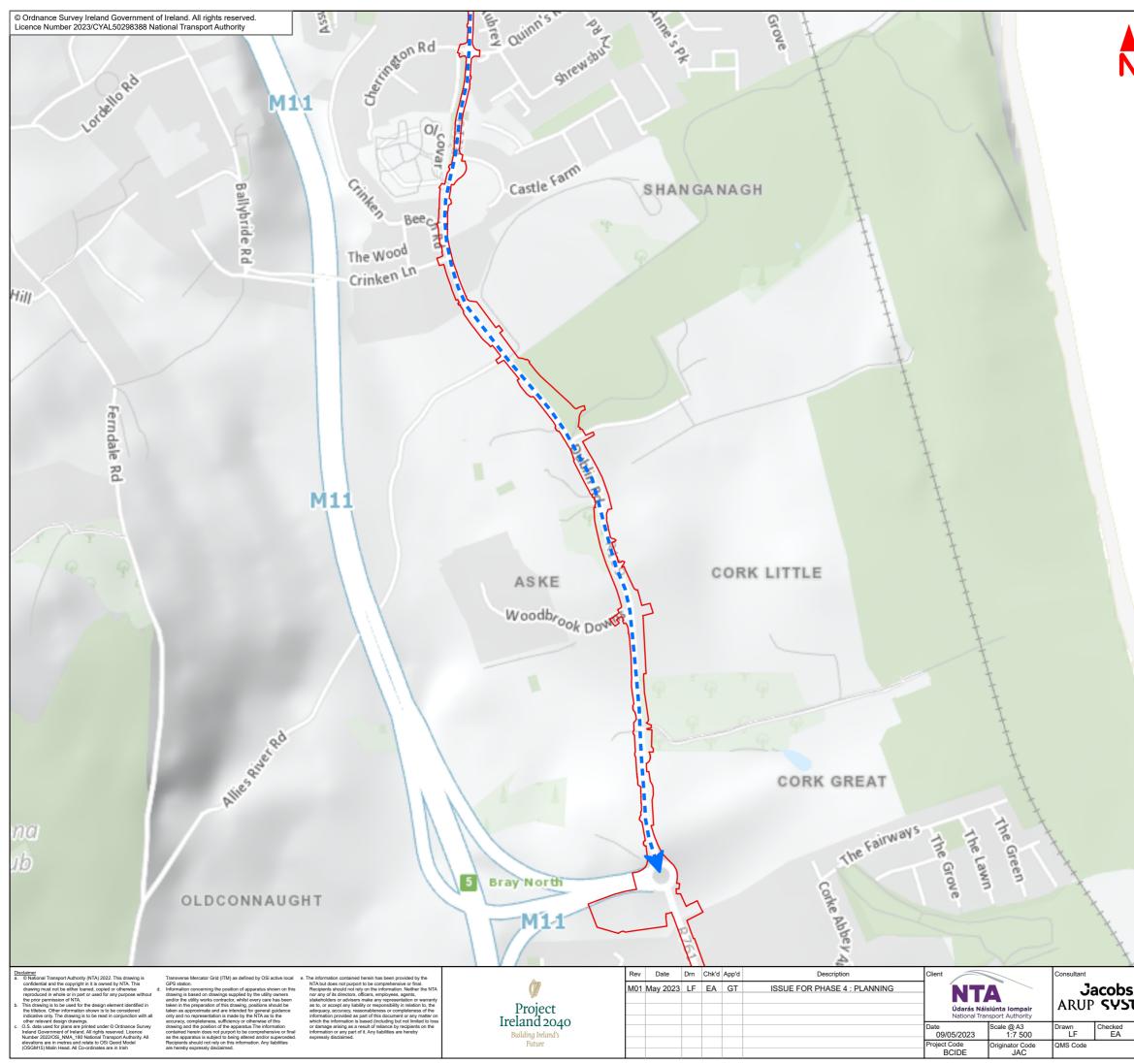


Shang	Three Rock Mountain
	Legend :
	Bray to City Centre Core Bus Corridor Scheme Section 2
\vdash	Donnybrook (Anglesea Rd junction) to
	Loughlinstown Roundabout
Albar	
۲-	
1	
(
5	
> >	
$\lambda 1$	
Lou	
Mill	This drawing is not to be used in whole or in part other than for the intended purpose and project as defined on this drawing. Contains Irish Public Sector Data licensed
IVIIII	under a Creative Commons Attribution 4.0 International (CCBY4.0) licence 0 0.1 0.1 0.2 0.3 0.4 km
	BAR SCALE
δ τιν	Drawing Title Bray to City Centre Core Bus Corridor Scheme
Approved GT	Figure 6.2b Corridor Sections
	Drawing File Name Sheet Number Status Rev BCIDE-JAC-ENV_TT-0013_XX_00-DR-GG-0107 5 of 5 A M01



١		
1		
Ì		

	Image: constraint of the stanking o
A proved GT	This drawing is not to be used in whole or in part other than for the intended purpose and project as defined on this drawing. Contains Irish Public Sector Data licensed under a Creative Commons Attribution 4.0 International (CCBY4.0) licence 0 0.1 0.1 0.2 0.3 0.4 km BAR SCALE Programme Title BUSCONNECTS DUBLIN CORE BUS CORRIDORS INFRASTRUCTURE WORKS Drawing Title Bray to City Centre Core Bus Corridor Scheme Figure 6.2c Corridor Sections
	Drawing File Name Sheet Number Status Rev BCIDE-JAC-ENV TT-0013 XX 00-DR-GG-0108 1 of 2 A M01



	Loughlinstown 1 Shankill 1 MSO/M12 2 5 Bray North
	Legend :
	Bray to City Centre Core Bus Corridor Scheme Section 3
	Loughlinstown Roundabout to Bray North (Wilford Roundabout)
	Roundaboury
	This drawing is not to be used in whole or in part other than for the intended purpose and project as defined on this drawing. Contains Irish Public Sector Data licensed under a Creative Commons Attribution 4.0 International (CCBY4.0) licence
	0 0.1 0.1 0.2 0.3 0.4 km
k	Programme Title BUSCONNECTS DUBLIN CORE BUS CORRIDORS INFRASTRUCTURE WORKS
τία	Drawing Title Bray to City Centre Core Bus Corridor Scheme Figure 6.2c
Approved GT	Corridor Sections Drawing File Name Sheet Number Status Rev
	BCIDE-JAC-ENV_TT-0013_XX_00-DR-GG-0109 2 of 2 A M01

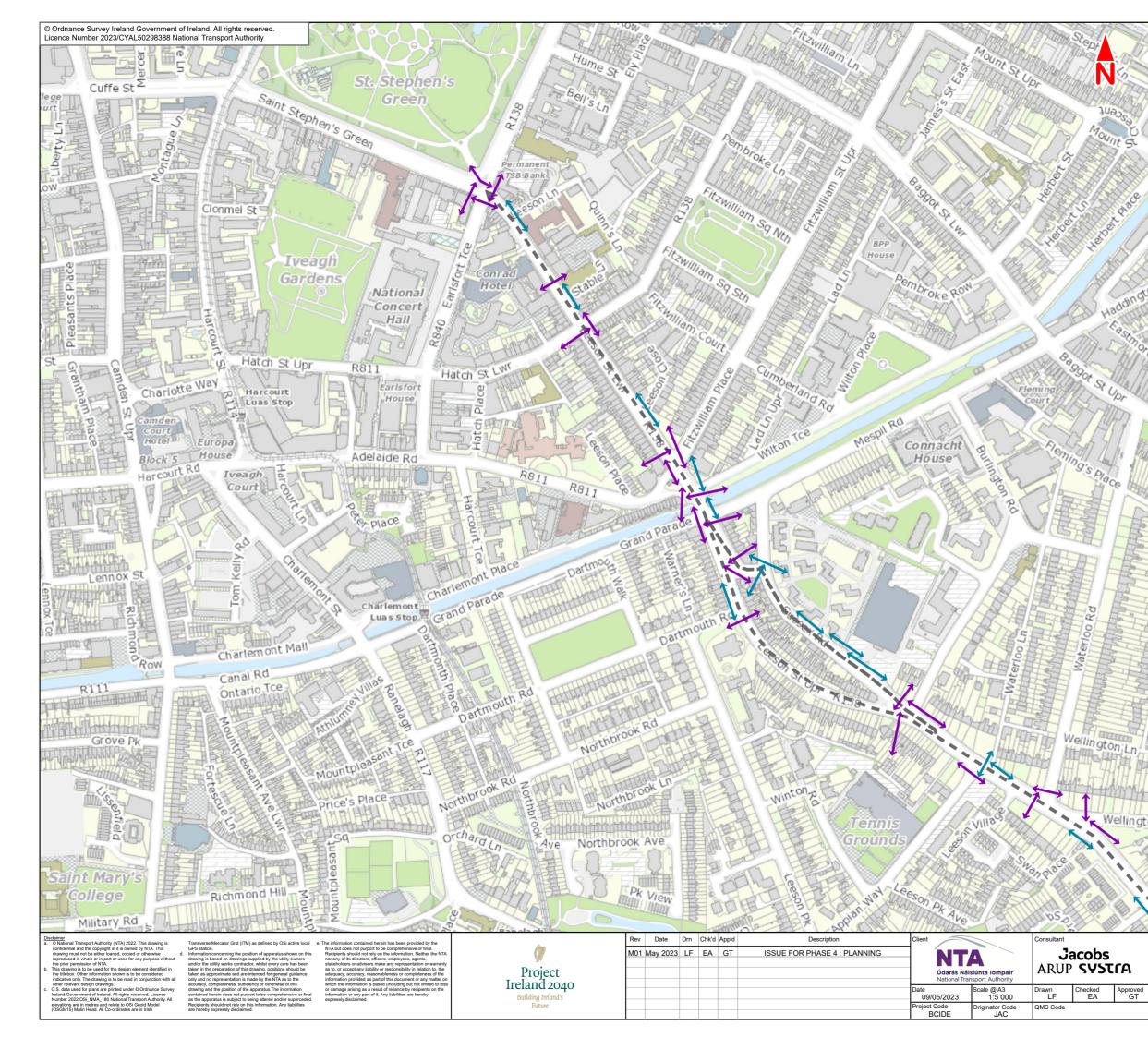


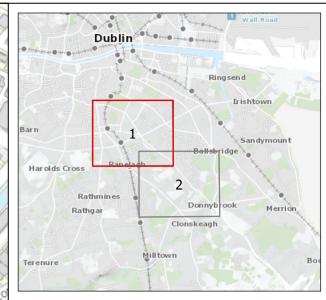
	1	
BE	Image: Section 4 Image: Section 4	
сомі		
Ave Ln 10 File Hormonnam Pl	This drawing is not to be used in whole or in part other than for the intended purpose and project as defined on this drawing. Contains Irish Public Sector Data licensed under a Creative Commons Attribution 4.0 International (CCBY4.0) licence 0 0 0.1 0.1 0.2 0.2 km BAR SCALE Programme Title BUSCONNECTS DUBLIN	
A	CORE BUS CORRIDORS INFRASTRUCTURE WORKS Drawing Title Bray to City Centre Core Bus Corridor Scheme Figure 6.2d	
Approved GT	Corridor Sections Drawing File Name Sheet Number Status Rev	
	BCIDE-JAC-ENV_TT-0013_XX_00-DR-GG-0110 1 of 1 A M01	

6.3 Baseline Pedestrian Facilities









Legend :

Section 1

Leeson St to Donnybrook (Anglesea Rd junction) Indicative Existing Pedestrian Crossings

←→ Signalised Crossing

←→ Uncontrolled Crossing

Note 1: Facilities contained within the Bray to City Centre Core Bus Corridor Scheme boundary are displayed; those outside the scheme boundary are not shown

Note 2: Drawing not to scale, facilities shown in this map are shown indicatively for context

This drawing is not to be used in whole or in part other than for the intended purpose and project as defined on this drawing. Contains Irish Public Sector Data licensed under a Creative Commons Attribution 4.0 International (CCBY4.0) licence

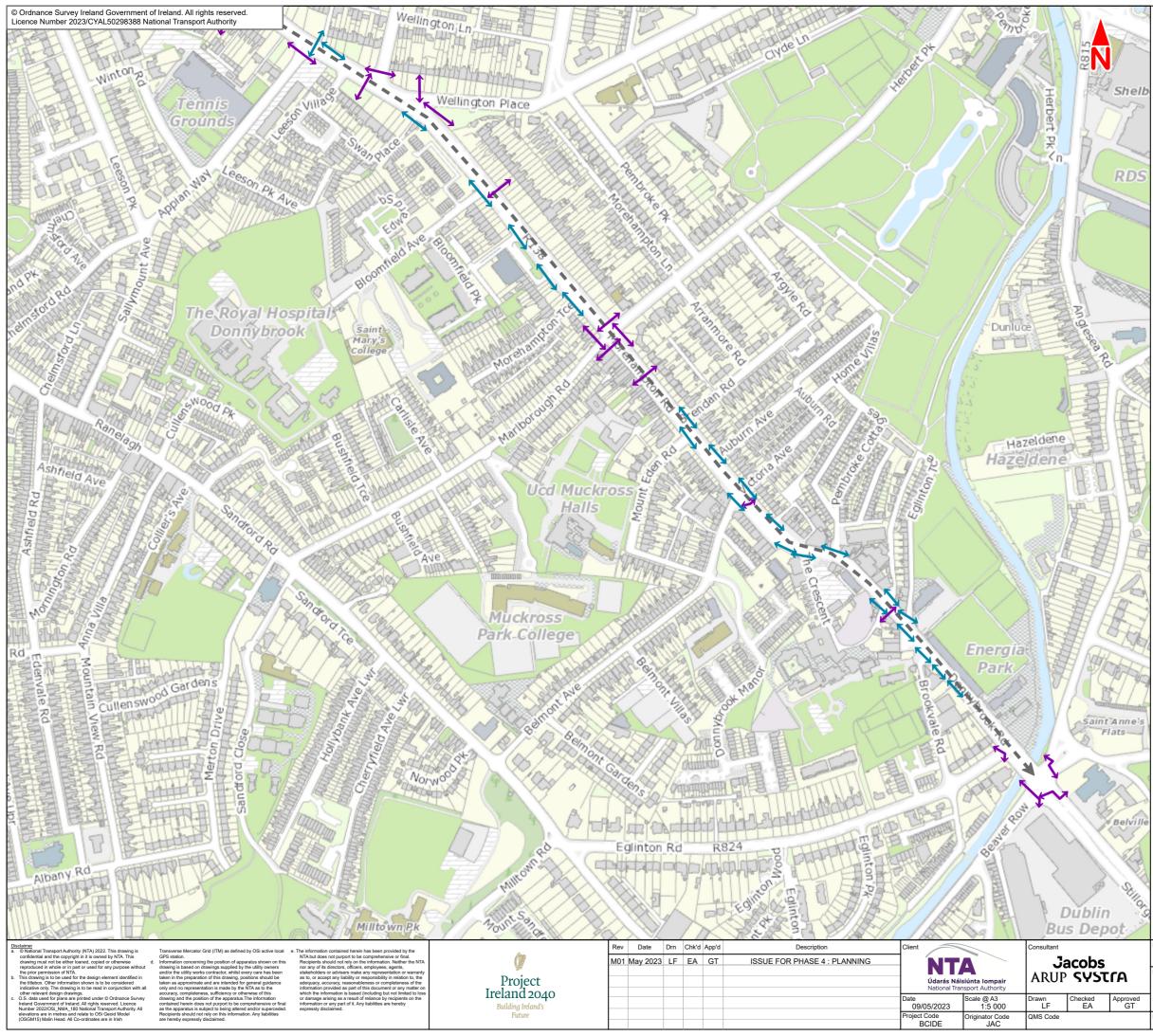
0	0	0.1	0.1	0.2	0.2 km
BAR SCALE					

Drawing Title

Title BUSCONNECTS DUBLIN CORE BUS CORRIDORS INFRASTRUCTURE WORKS

Bray to City Centre Core Bus Corridor Scheme Figure 6.3a Baseline Pedestrian Facilities

Drawing File Name Sheet Number Status Rev BCIDE-JAC-ENV_TT-0013_XX_00-DR-GG-0201 1 of 2 A N	/101
--	------





Legend :

Section 1

Leeson St to Donnybrook (Anglesea Rd junction) Indicative Existing Pedestrian Crossings

←→ Signalised Crossing

←→ Uncontrolled Crossing

Note 1: Facilities contained within the Bray to City Centre Core Bus Corridor Scheme boundary are displayed; those outside the scheme boundary are not shown

Note 2: Drawing not to scale, facilities shown in this map are shown indicatively for context

This drawing is not to be used in whole or in part other than for the intended purpose and project as defined on this drawing. Contains Irish Public Sector Data licensed under a Creative Commons Attribution 4.0 International (CCBY4.0) licence

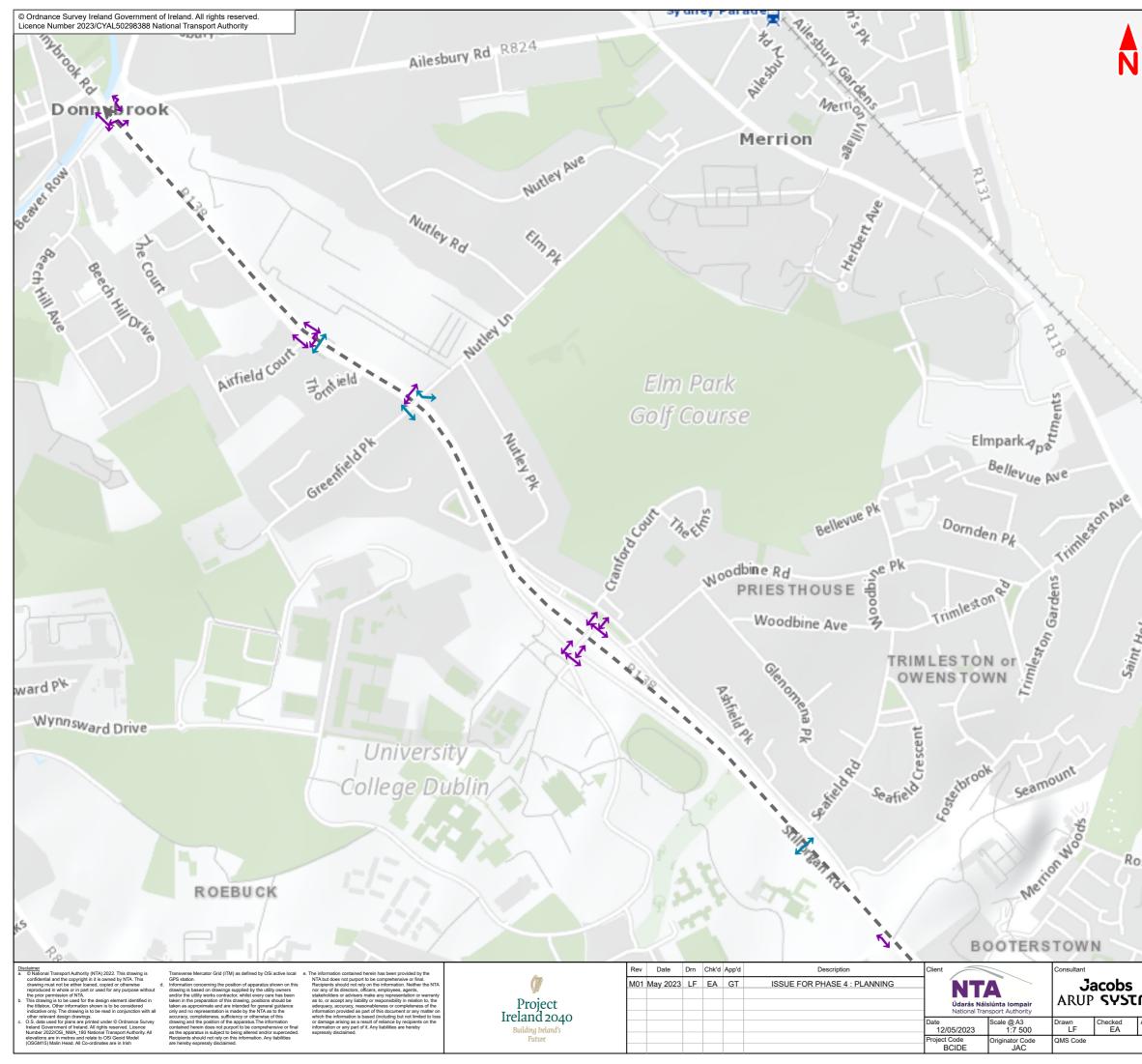
0	0	0.1	0.1	0.2	0.2 km
		BAI	R SCALE		

		Programme Title
5		COR
τ	ſA	Drawing Title
	Approved	1

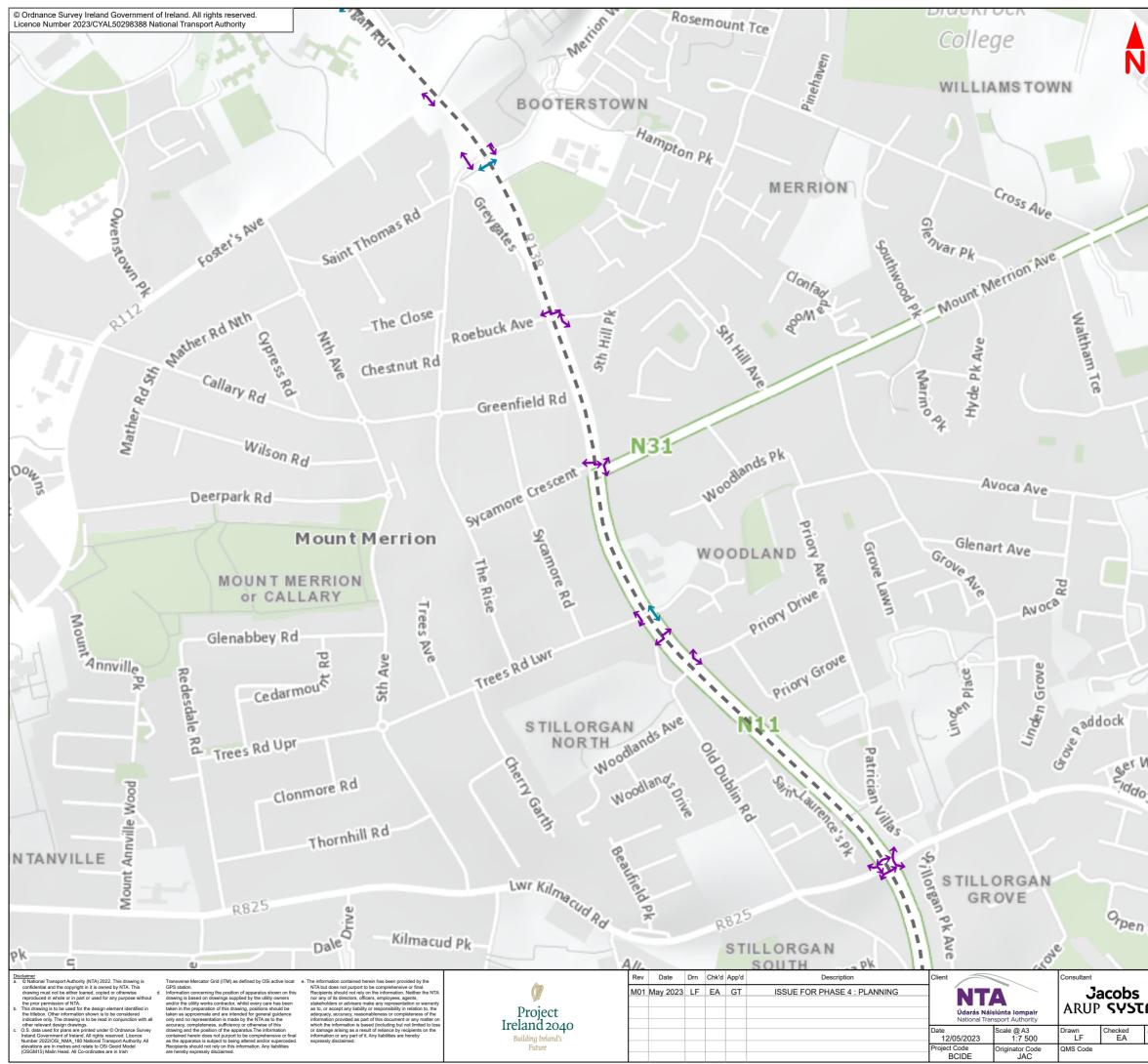
Title	BUSCONNECTS DUBLIN
CORE BUS C	ORRIDORS INFRASTRUCTURE WORKS

Bray to City Centre Core Bus Corridor Scheme Figure 6.3a Baseline Pedestrian Facilities

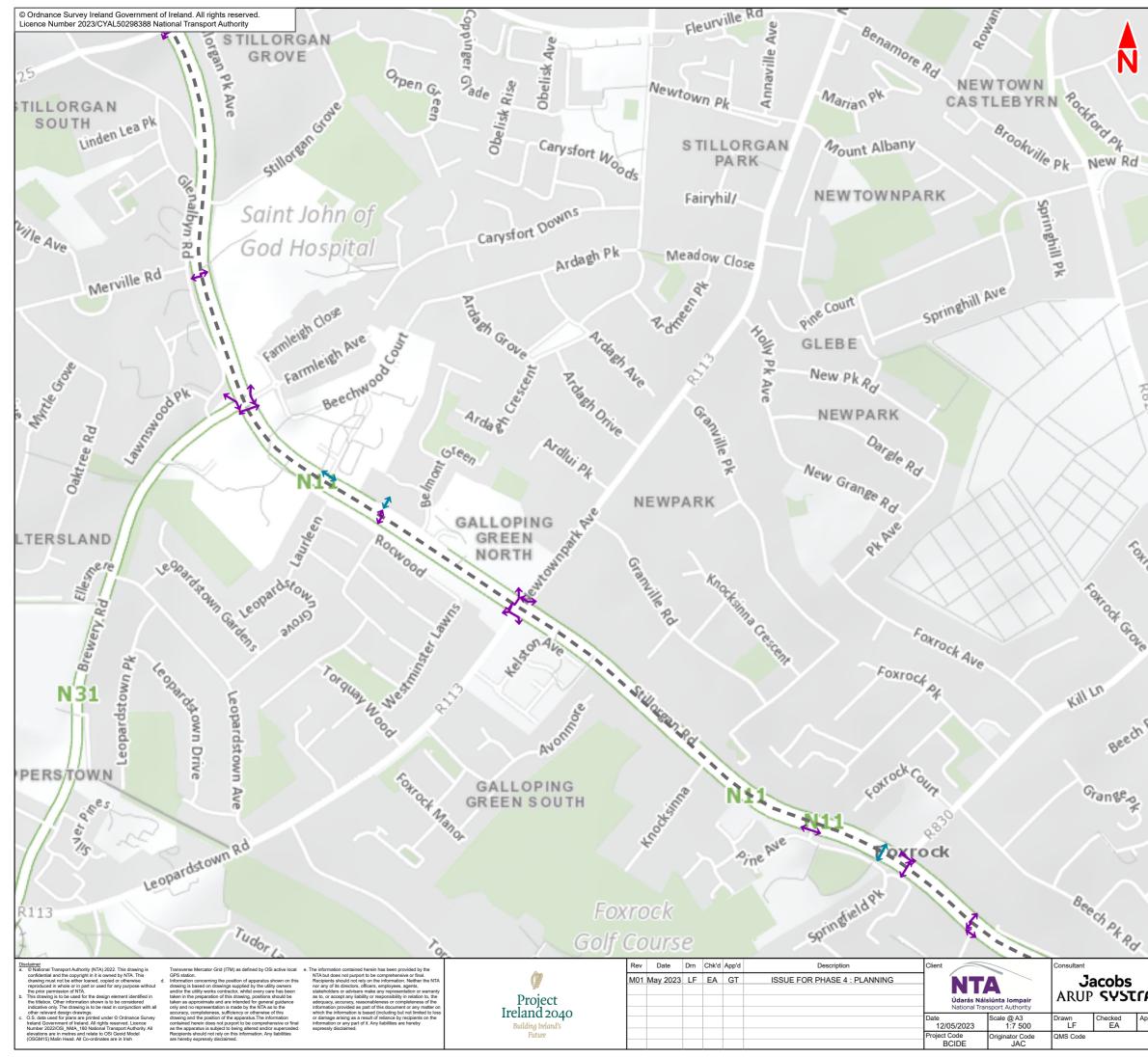
	Drawing File Name BCIDE-JAC-ENV_TT-0013_XX_00-DR-GG-0202	Sheet Number 2 of 2	Status A	Rev M01
	BCIDE-JAC-ENV_TT-0013_XX_00-DR-GG-0202	2 of 2	A	M01



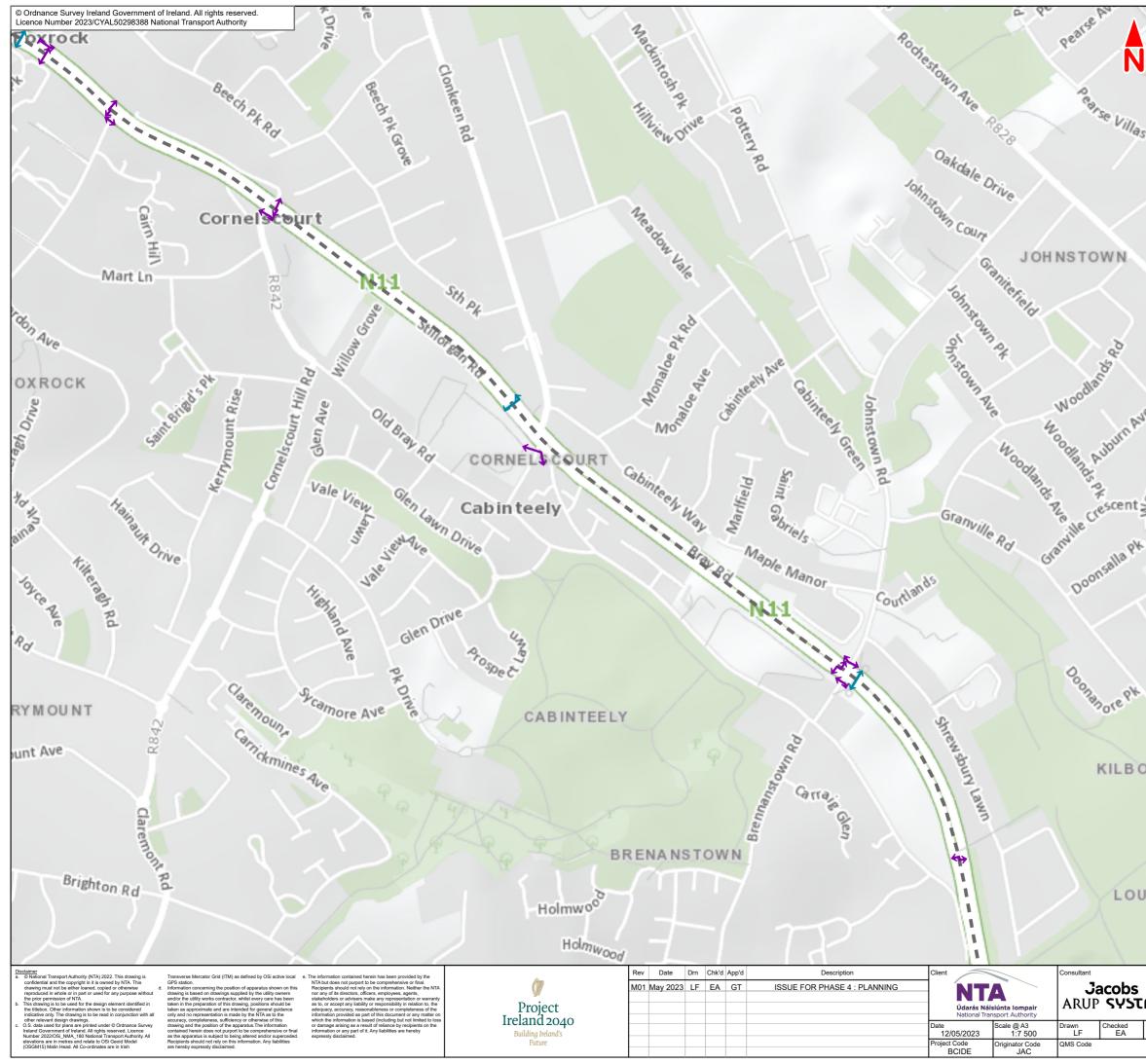
	Clonskeagh illtown hdy Arbour ur chtown Dundrum Mount Mc2ion N113 of The Sallynoggin Dalke Glasthule N113 of The Sallynoggin Dalke Cabinteely Killiney
	Section 2
	Donnybrook (Anglesea Rd junction) to
	Loughlinstown Roundabout
	Indicative Existing Pedestrian Crossings
ĸ	↔ Signalised Crossing
X	←→ Uncontrolled Crossing
X	
>	
Rd	
.0	
len	
He	
2	
/	
/	
/	Note 1: Facilities contained within the Bray to City Centre Core
1	Bus Corridor Scheme boundary are displayed; those outside the
	scheme boundary are not shown
	Note 2: Drawing not to scale, facilities shown in this map are
osemoi	shown indicatively for context
	This drawing is not to be used in whole or in part other than for the intended purpose and project as defined on this drawing. Contains Irish Public Sector Data licensed
J	under a Creative Commons Attribution 4.0 International (CCBY4.0) licence
	0 0.1 0.1 0.2 0.3 0.4 km
	BAR SCALE
	Programme Title BUSCONNECTS DUBLIN
	CORE BUS CORRIDORS INFRASTRUCTURE WORKS
LLU	Drawing Title Bray to City Centre Core Bus Corridor Scheme
Approved	Figure 6.3b Baseline Pedestrian Facilities
GT	Drawing File Name Rev
	BCIDE-JAC-ENV_TT-0013_XX_00-DR-GG-0203 1 of 5 A M01



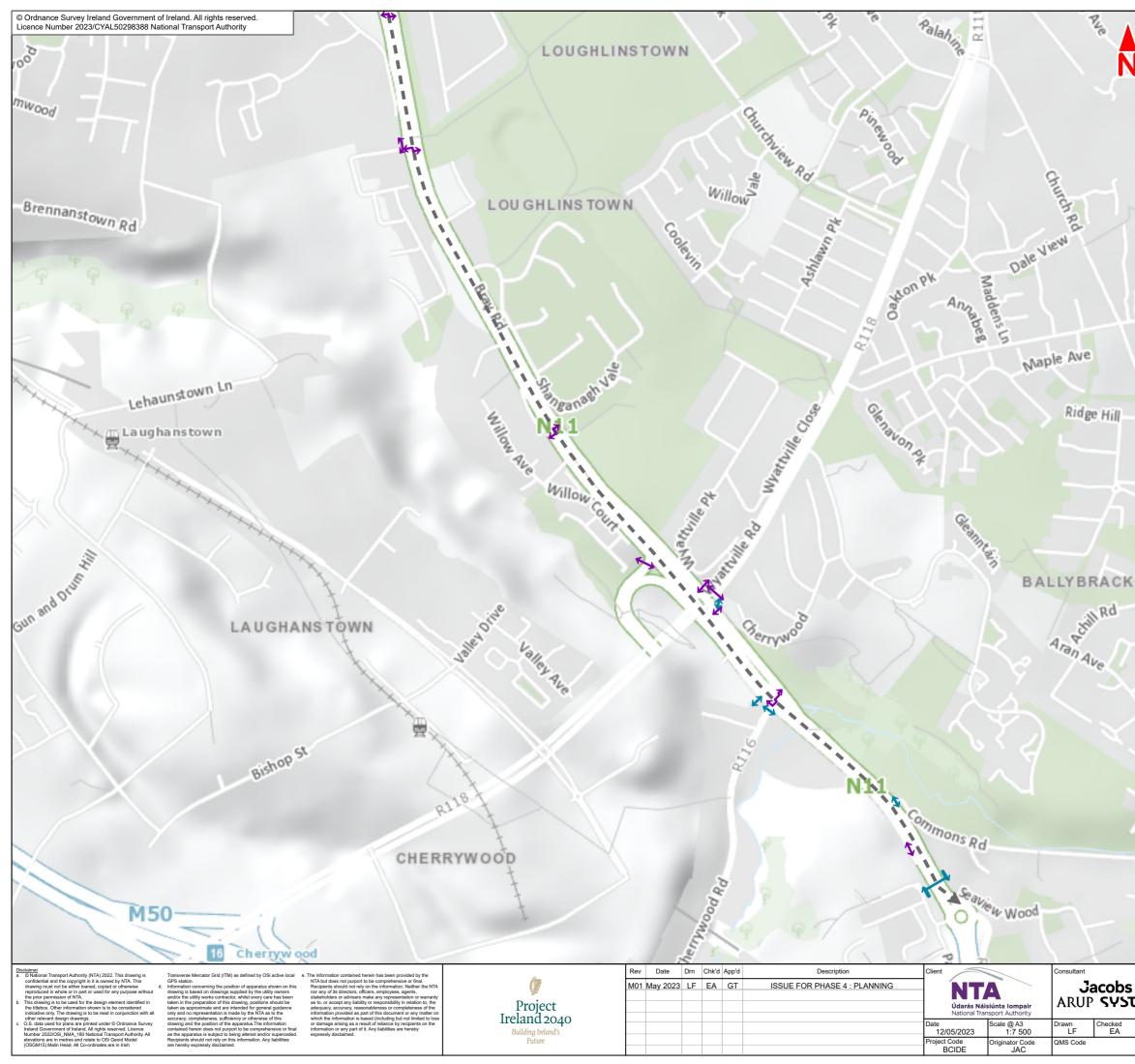
	Clonskeagh I Booterstown ndy Arbour ur chtown Dundrum Mount Ma2ion N113 of The Sallynoggin Dalke Grange Cabin&ely Killiney
	Section 2
BI	Donnybrook (Anglesea Rd junction) to
	Loughlinstown Roundabout
- P	 Indicative Existing Pedestrian Crossings ↔ Signalised Crossing
Gree	
	←→ Uncontrolled Crossing
_	
Avoca Pk	
ca	
PK	
00	
- 2	
Wood DD	
22	
0	Note 1: Facilities contained within the Bray to City Centre Core
Ro	Bus Corridor Scheme boundary are displayed; those outside the scheme boundary are not shown
\leq	Note 2: Drawing not to scale, facilities shown in this map are shown indicatively for context
- 2	This drawing is not to be used in whole or in part other than for the intended purpose and project as defined on this drawing. Contains Irish Public Sector Data licensed
	under a Creative Commons Attribution 4.0 International (CCBY4.0) licence
G.	0 0.1 0.1 0.2 0.3 0.4 km
en	BAR SCALE
	Programme Title BUSCONNECTS DUBLIN
IA	CORE BUS CORRIDORS INFRASTRUCTURE WORKS Drawing Title Draw to City Control Core Due Consider Scheme
Approved	Bray to City Centre Core Bus Corridor Scheme Figure 6.3b Baseline Pedestrian Facilities
GT	Drawing File Name Sheet Number Status Rev
	BCIDE-JAC-ENV_TT-0013_XX_00-DR-GG-0204 2 of 5 A M01



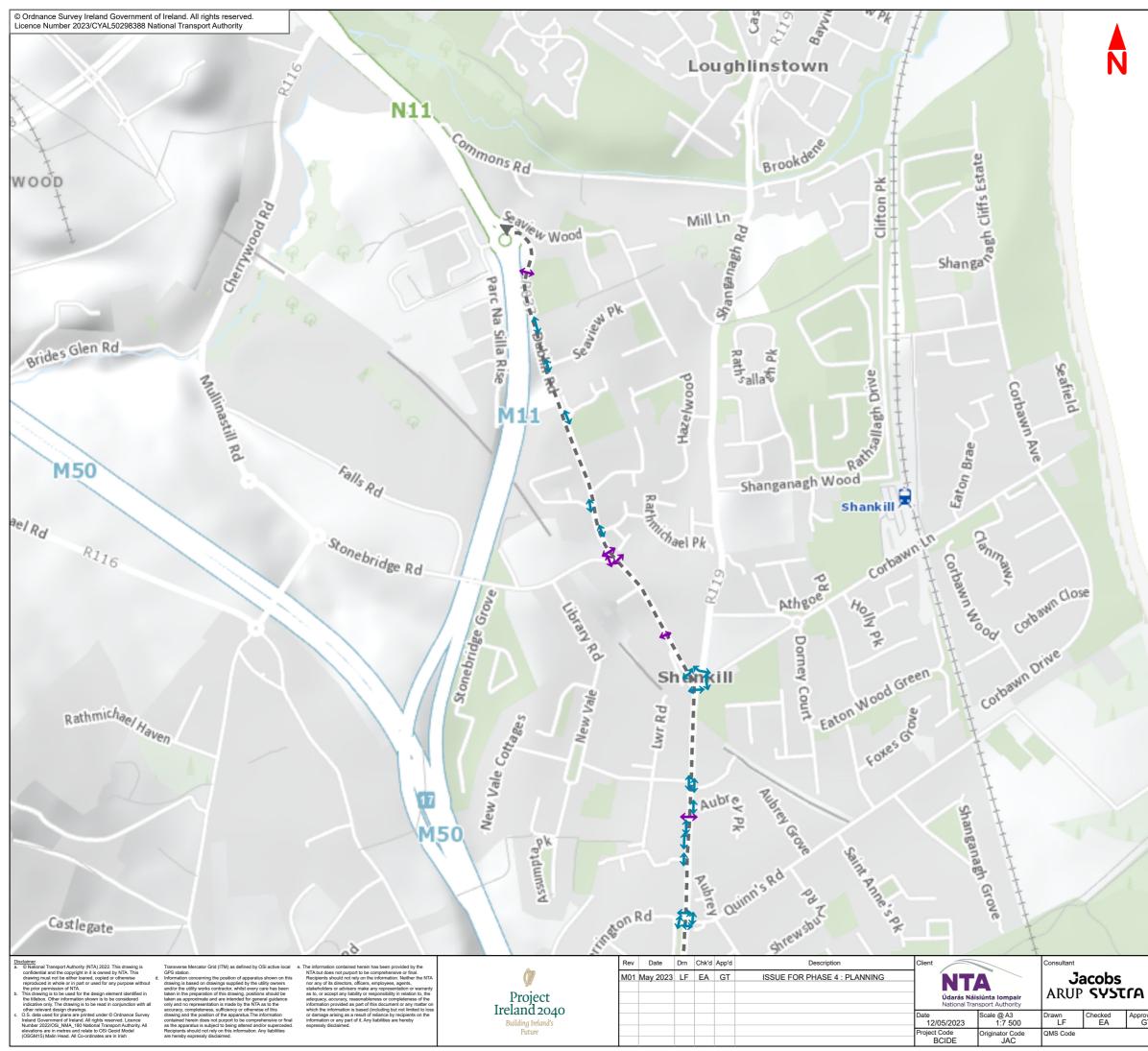
	Clonskeagh IIlltown Ndy Arbour ur chtown Nount Mc2rion N31 Mount Stown
	Dundrum Glasthule N113 of The Sallynoggin Dalker Grange Stepaside Cabindreely Killiney
T	Legend : Section 2
$\langle \rangle$	 Donnybrook (Anglesea Rd junction) to Loughlinstown Roundabout Indicative Existing Pedestrian Crossings
1	←→ Signalised Crossing
282	← Uncontrolled Crossing
Dea	
confoct Clor	
200	
D PK AV	
Beech	Note 1: Facilities contained within the Bray to City Centre Core Bus Corridor Scheme boundary are displayed; those outside the
/	scheme boundary are not shown Note 2: Drawing not to scale, facilities shown in this map are
	shown indicatively for context This drawing is not to be used in whole or in part other than for the intended purpose and project as defined on this drawing. Contains Irish Public Sector Data licensed under a Creative Commons Attribution 4.0 International (CCBY4.0) licence
~	0 0.1 0.1 0.2 0.3 0.4 km
\sim	Programme Title BUSCONNECTS DUBLIN
	Drawing Title
Approved	Bray to City Centre Core Bus Corridor Scheme Figure 6.3b Baseline Pedestrian Facilities
GT	Drawing File Name Sheet Number Status Rev BCIDE-JAC-ENV TT-0013 XX 00-DR-GG-0205 3 of 5 A M01



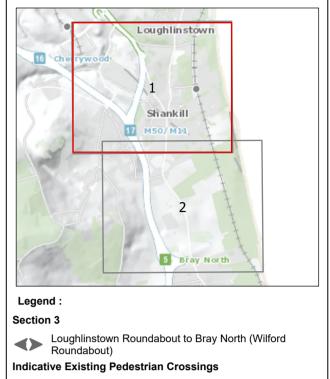
90	Merrion
	Clonskeagh Illtown 1 Booterstown
	ndy Arbour Mount Me2rion Wonkstown
is.	Dundrum Glasthule
	N113 of The Sallynoggin Dalker
	inteer ¹³ Sandyford
	Cabin4eely Killiney
	ue Stepaside M50 5 Ballybrack
	Mountain Loughlinstown
	Legend :
	Section 2
	Donnybrook (Anglesea Rd junction) to Loughlinstown Roundabout
	Indicative Existing Pedestrian Crossings ↔ Signalised Crossing
\sum	
Nº PUB	
Wooder Port	
Ner.	
Voo	
6	
\sim	
OGGE	
	Note 1: Facilities contained within the Bray to City Centre Core
	Bus Corridor Scheme boundary are displayed; those outside the scheme boundary are not shown
	Note 2: Drawing not to scale, facilities shown in this map are shown indicatively for context
UGHL	This drawing is not to be used in whole or in part other than for the intended purpose and project as defined on this drawing. Contains Irish Public Sector Data licensed under a Creative Commons Attribution 4.0 International (CCBY4.0) licence
	0 0.1 0.1 0.2 0.3 0.4 km
	BAR SCALE
	Programme Title BUSCONNECTS DUBLIN
TA	CORE BUS CORRIDORS INFRASTRUCTURE WORKS Drawing Title
Approved	Bray to City Centre Core Bus Corridor Scheme Figure 6.3b Baseline Pedestrian Facilities
GT	Drawing File Name Sheet Number Status Rev BCIDE-JAC-ENV_TT-0013_XX_00-DR-GG-0206 4 of 5 A M01



	Merrion Clonskeagh
	lilltown 1 Booterstown
~	
	ndy Arbour Mount Mozrion Monkstown
	Dundrum Glasthule
	N113 Kill of The Sallynoggin Dalker
	N31 Grange
	Inteer Sandyford
	Cabindeety Killiney
Shank	N11
ang	M50 S Ballybrack
	Three Rock Mountain
	Legend :
	Section 2
	Donnybrook (Anglesea Rd junction) to Loughlinstown Roundabout
	Indicative Existing Pedestrian Crossings
	←→ Signalised Crossing
	←→ Uncontrolled Crossing
Alba	
Alba	
-	
Lou	
	Note 1: Facilities contained within the Bray to City Centre Core
	Bus Corridor Scheme boundary are displayed; those outside the
	scheme boundary are not shown
	Note 2: Drawing not to scale, facilities shown in this map are shown indicatively for context
	This drawing is not to be used in whole or in part other than for the intended purpose
Mill	and project as defined on this drawing. Contains Irish Public Sector Data licensed under a Creative Commons Attribution 4.0 International (CCBY4.0) licence
	0 0.1 0.1 0.2 0.3 0.4 km
	BAR SCALE
	Programme Title
	BUSCONNECTS DUBLIN CORE BUS CORRIDORS INFRASTRUCTURE WORKS
A13	Drawing Title Bray to City Centre Core Bus Corridor Scheme
Approved	Figure 6.3b Baseline Pedestrian Facilities
GT	Drawing File Name Sheet Number Status Rev BCIDE-JAC-ENV_TT-0013_XX_00-DR-GG-0207 5 of 5 A M01







- ←→ Signalised Crossing
- ←→ Uncontrolled Crossing

Note 1: Facilities contained within the Bray to City Centre Core Bus Corridor Scheme boundary are displayed; those outside the scheme boundary are not shown

Note 2: Drawing not to scale, facilities shown in this map are shown indicatively for context

This drawing is not to be used in whole or in part other than for the intended purpose and project as defined on this drawing. Contains Irish Public Sector Data licensed under a Creative Commons Attribution 4.0 International (CCBY4.0) licence

0	0.1	0.1	0.2	0.3	0.4 km
		BAF	R SCALE		

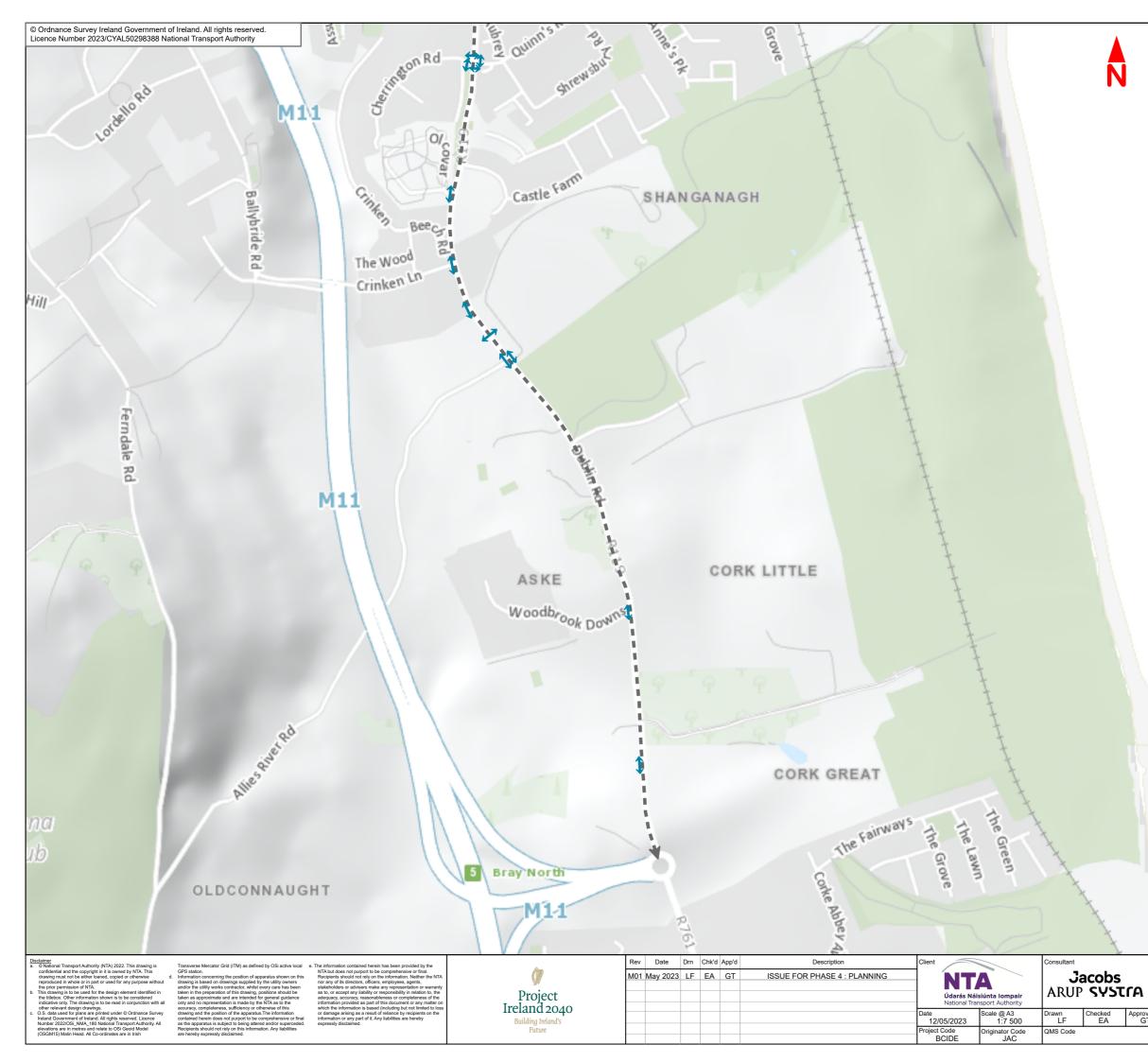
Programme Title Drawing Title

Approved GT

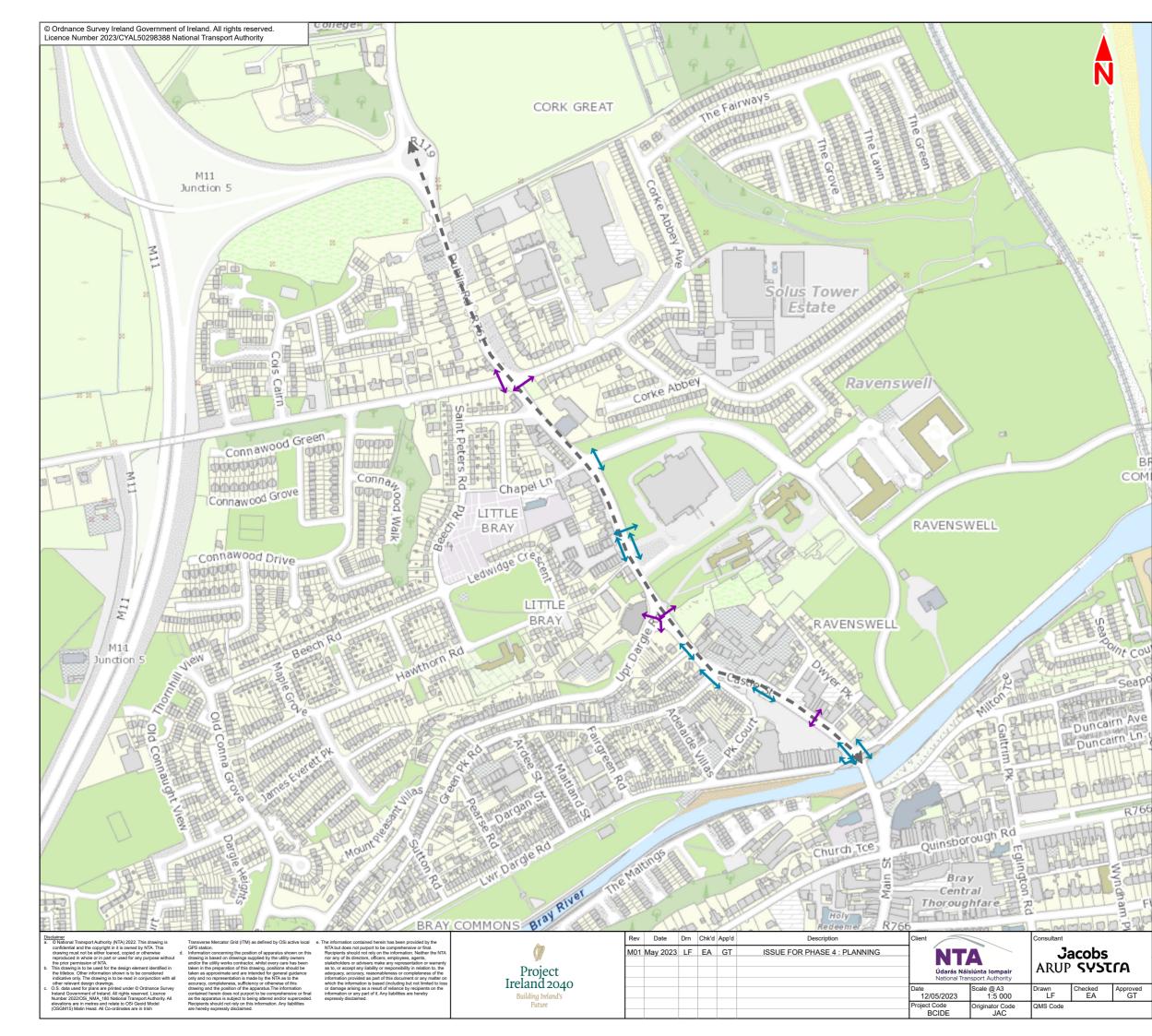
Title BUSCONNECTS DUBLIN CORE BUS CORRIDORS INFRASTRUCTURE WORKS

Bray to City Centre Core Bus Corridor Scheme Figure 6.3c Baseline Pedestrian Facilities

Drawing File Name	Sheet Number	Status	Rev
BCIDE-JAC-ENV_TT-0013_XX_00-DR-GG-0208	1 of 2	A	M01



	Loughlinstown
	16 Cherrywood
	Shankill 17 MSO/Mba
	17 M50/M14,
	2
	5 Bray North
	Legend : Section 3
	Loughlinstown Roundabout to Bray North (Wilford Roundabout)
	Indicative Existing Pedestrian Crossings
	← Signalised Crossing
	←→ Uncontrolled Crossing
\geq	
7	
	Note 1: Facilities contained within the Bray to City Centre Core Bus Corridor Scheme boundary are displayed; those outside the scheme boundary are not shown
	Note 2: Drawing not to scale, facilities shown in this map are shown indicatively for context
1	This drawing is not to be used in whole or in part other than for the intended purpose and project as defined on this drawing. Contains Irish Public Sector Data licensed under a Creative Commons Attribution 4.0 International (CCBY4.0) licence
1	0 0.1 0.1 0.2 0.3 0.4 km
1	BAR SCALE
	Programme Title BUSCONNECTS DUBLIN CORE BUS CORRIDORS INFRASTRUCTURE WORKS
	Drawing Title Bray to City Centre Core Bus Corridor Scheme
ved T	Figure 6.3c Baseline Pedestrian Facilities
	Drawing File Name Sheet Number Status Rev BCIDE-JAC-ENV TT-0013 XX 00-DR-GG-0209 2 of 2 A M01



2 m Cont
5 Bray North
M11 Bray
6 Bray Central

Legend : Section 4

Bray North (Wilford Roundabout) to Bray South (Fran O'Toole Bridge)

Indicative Existing Pedestrian Crossings

- ←→ Signalised Crossing

←→ Uncontrolled Crossing

Note 1: Facilities contained within the Bray to City Centre Core Bus Corridor Scheme boundary are displayed; those outside the scheme boundary are not shown

Note 2: Drawing not to scale, facilities shown in this map are shown indicatively for context

This drawing is not to be used in whole or in part other than for the intended purpose and project as defined on this drawing. Contains Irish Public Sector Data licensed under a Creative Commons Attribution 4.0 International (CCBY4.0) licence

0	0	0.1	0.1	0.2	0.2 km
		BA	R SCALE		
		D/ ((OO/ LE		

rogramme Title

Drawing Title

Title BUSCONNECTS DUBLIN CORE BUS CORRIDORS INFRASTRUCTURE WORKS

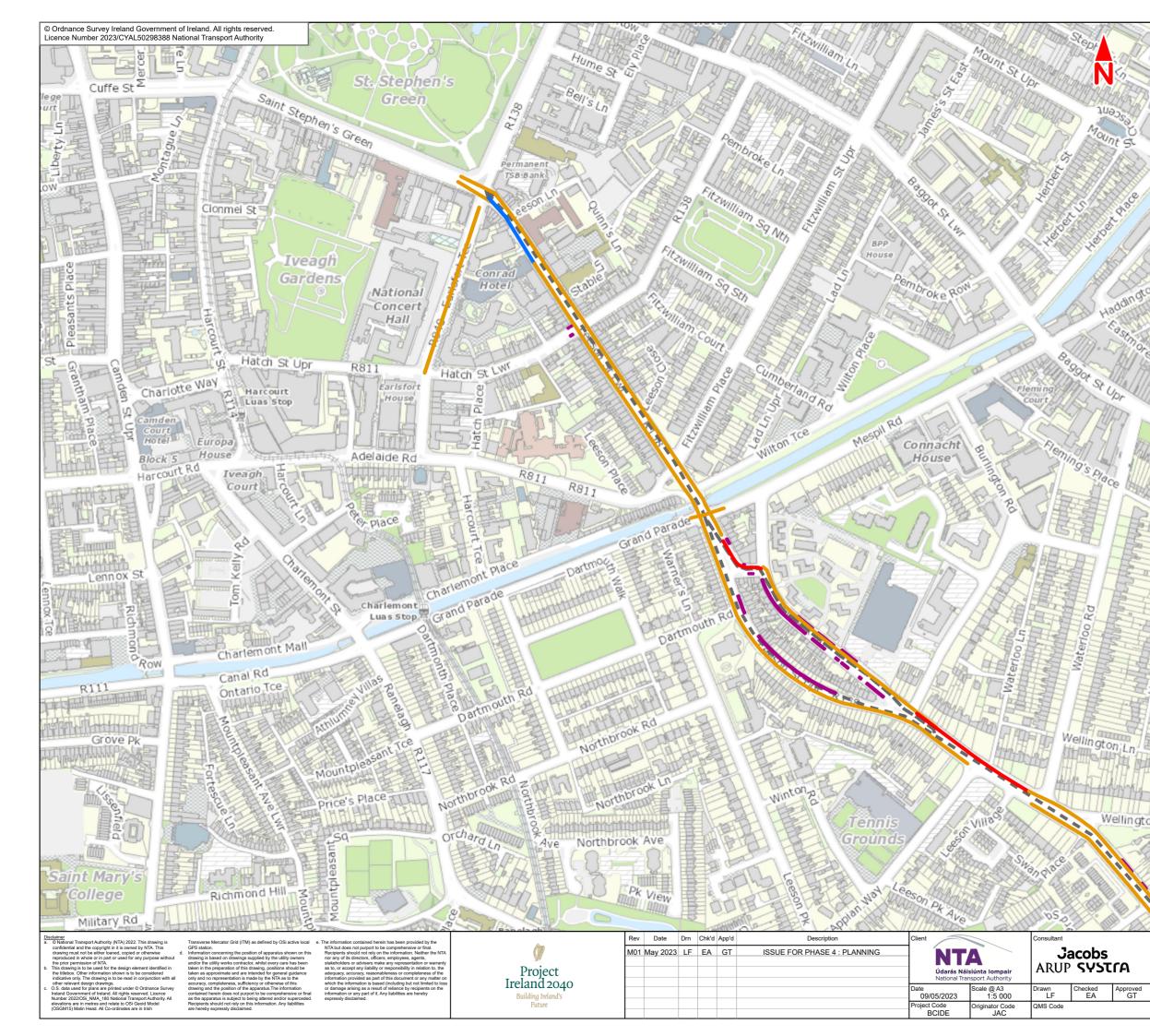
Bray to City Centre Core Bus Corridor Scheme Figure 6.3d Baseline Pedestrian Facilities

Drawing File Name	Sheet Number	Status	Rev
BCIDE-JAC-ENV_TT-0013_XX_00-DR-GG-0210	1 of 1	A	M01
	-		

6.4 Baseline Cycle Facilities









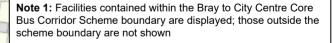
Legend :

Section 1

Leeson St to Donnybrook (Anglesea Rd junction)

Cycle Facilities

- Combined Bus and Cycle Lane
- Cycle Track
- Cycle Lane
- Existing Cycle Parking



This drawing is not to be used in whole or in part other than for the intended purpose and project as defined on this drawing. Contains Irish Public Sector Data licensed under a Creative Commons Attribution 4.0 International (CCBY4.0) licence

0	0	0.1	0.1	0.2	0.2 km
		BA	R SCALE		

D/ (i v

Programme Title

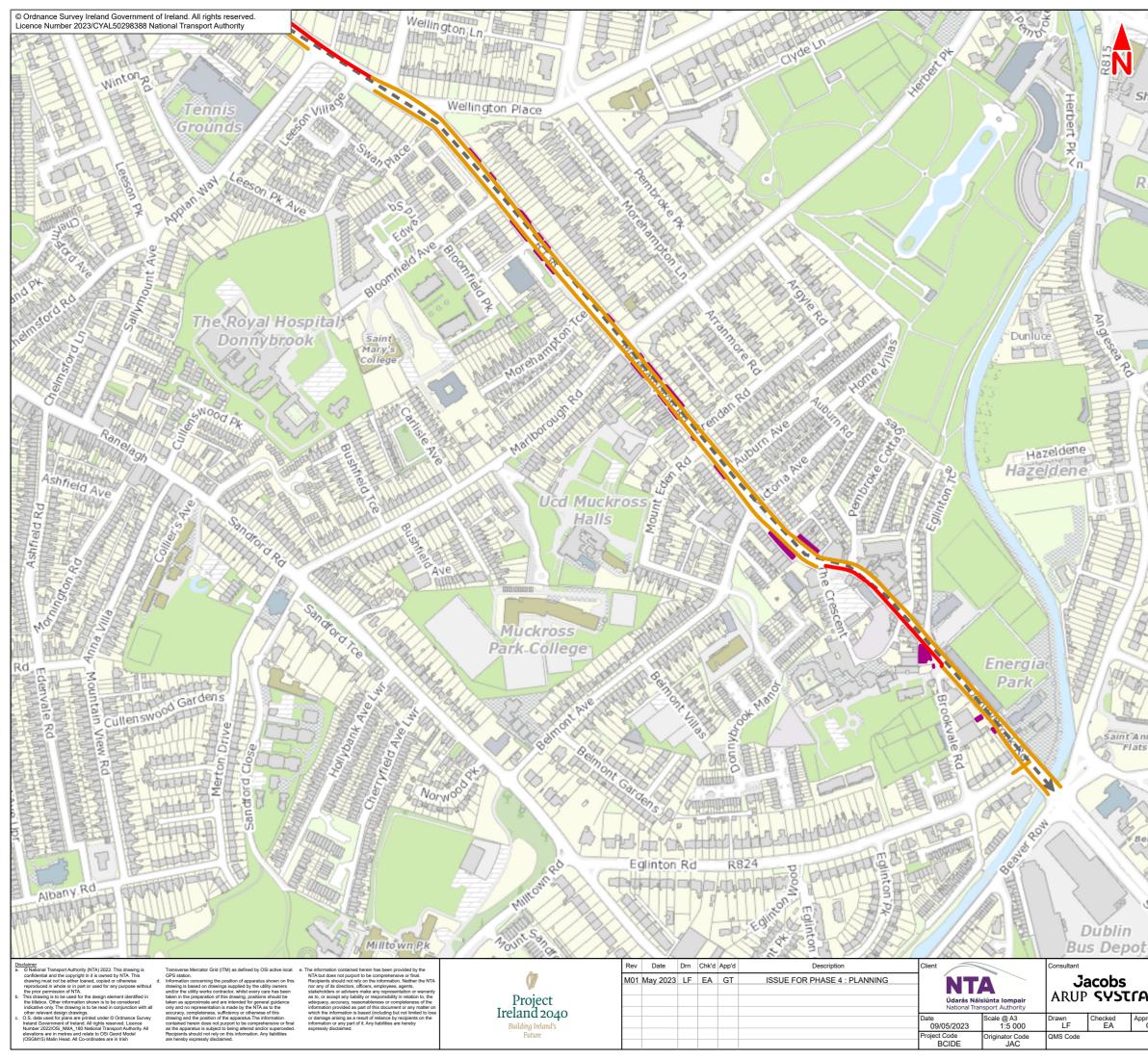
Drawing Title

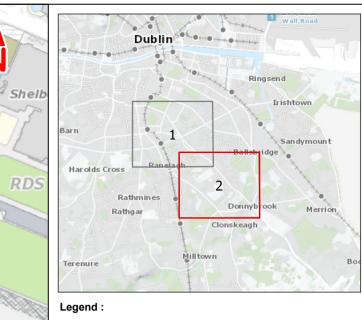
Title BUSCONNECTS DUBLIN CORE BUS CORRIDORS INFRASTRUCTURE WORKS

Bray to City Centre Core Bus Corridor Scheme

Figure 6.4a Baseline Cycle Facilities

Drawing File Name	Sheet Number	Status	Rev
BCIDE-JAC-ENV_TT-0013_XX_00-DR-GG-0301	1 of 2	A	M01





Section 1

1

Leeson St to Donnybrook (Anglesea Rd junction)

Cycle Facilities

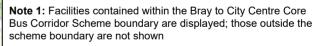
- Combined Bus and Cycle Lane
- Cycle Lane
- Existing Cycle Parking



Belvil

Stillor

Approved GT



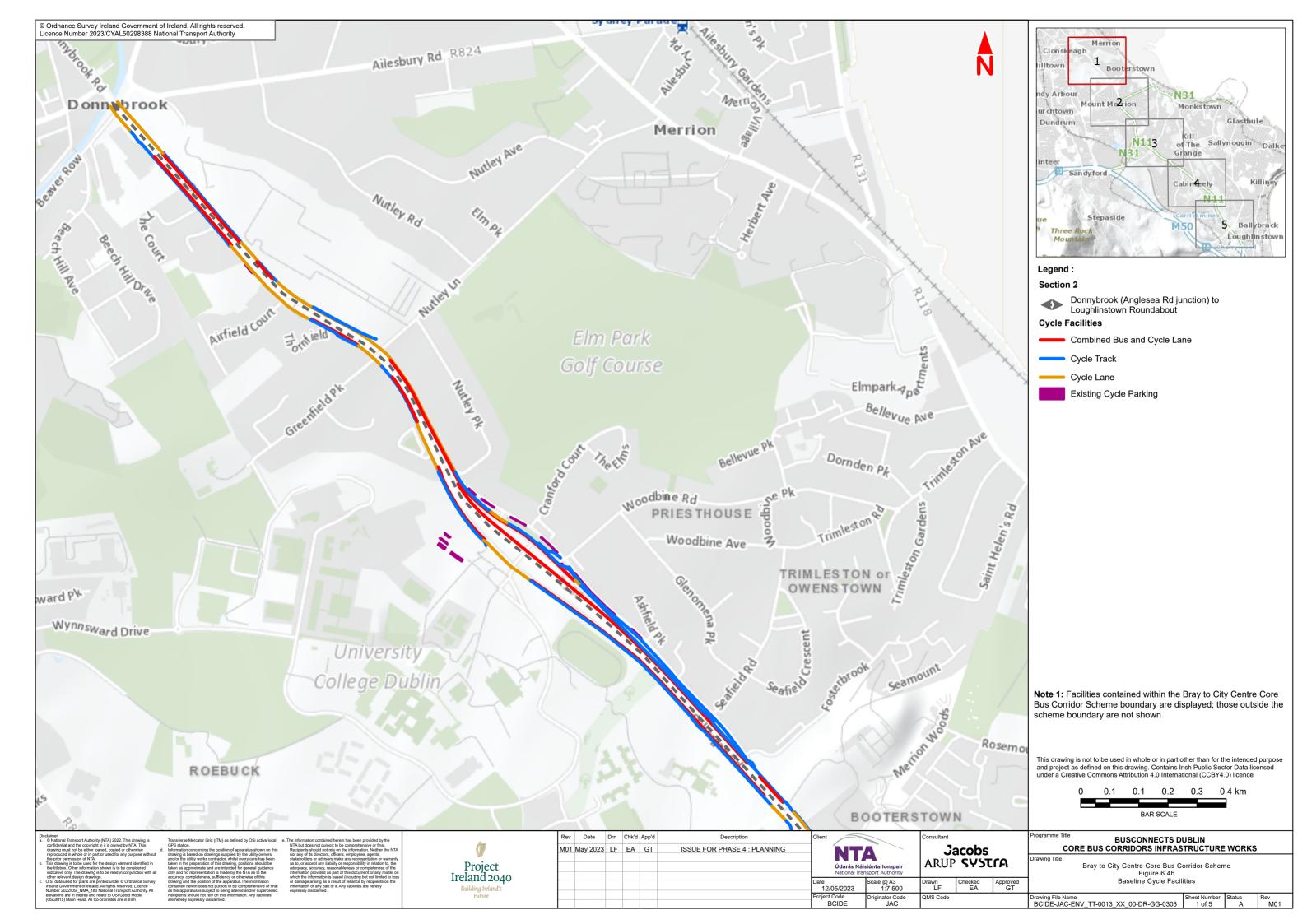
This drawing is not to be used in whole or in part other than for the intended purpose and project as defined on this drawing. Contains Irish Public Sector Data licensed under a Creative Commons Attribution 4.0 International (CCBY4.0) licence

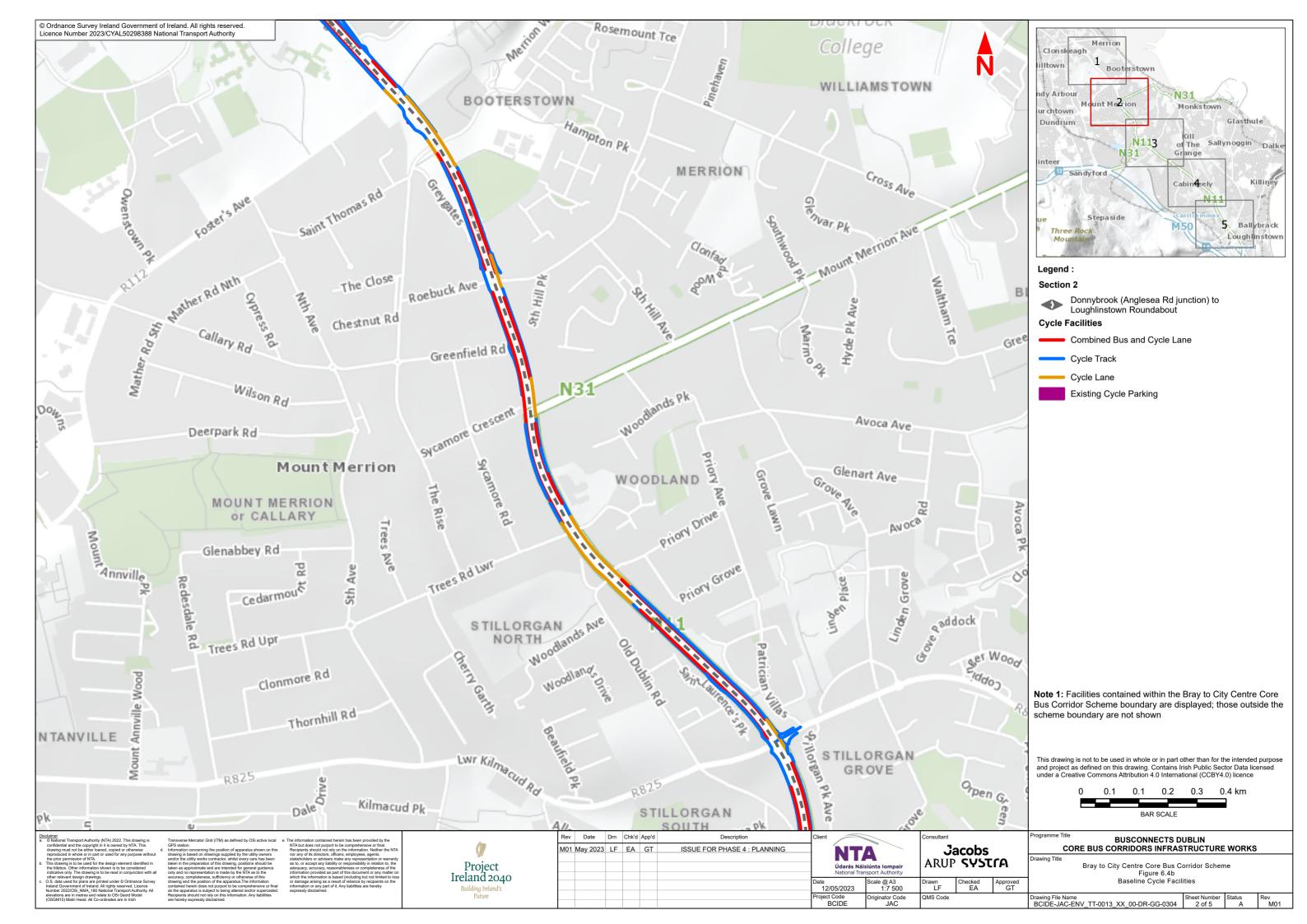
0	0	0.1	0.1	0.2	0.2 km
		BA	R SCALE		

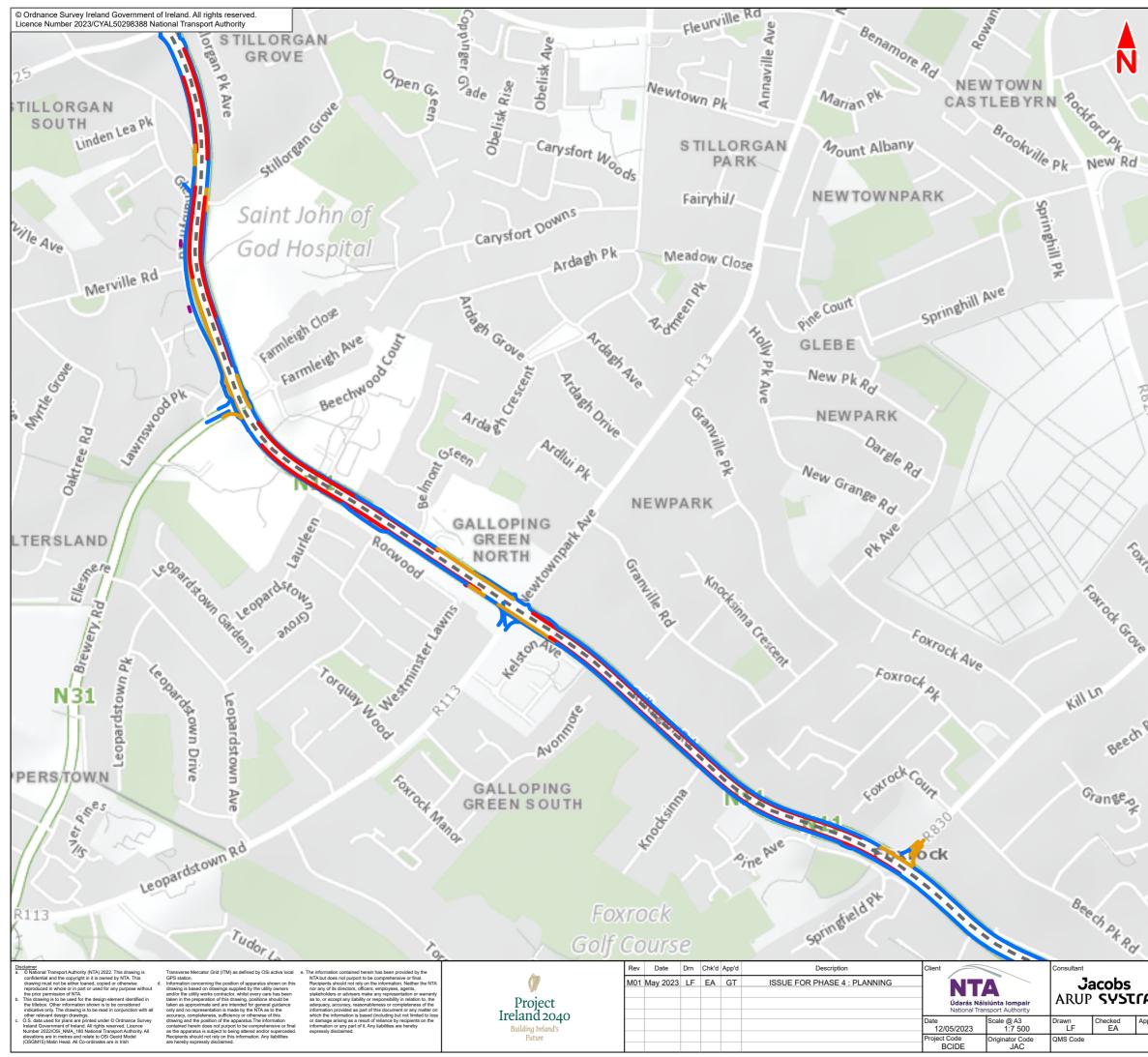
	Programme Titl	BUSCONNECTS DUBLIN ORE BUS CORRIDORS INFRASTRUCTURE WORKS
A	Drawing Title	Provite City Centre Core Pue Cerrider Scheme
		Bray to City Centre Core Bus Corridor Scheme

ntre Core Bus Corridor Scheme Figure 6.4a Baseline Cycle Facilities

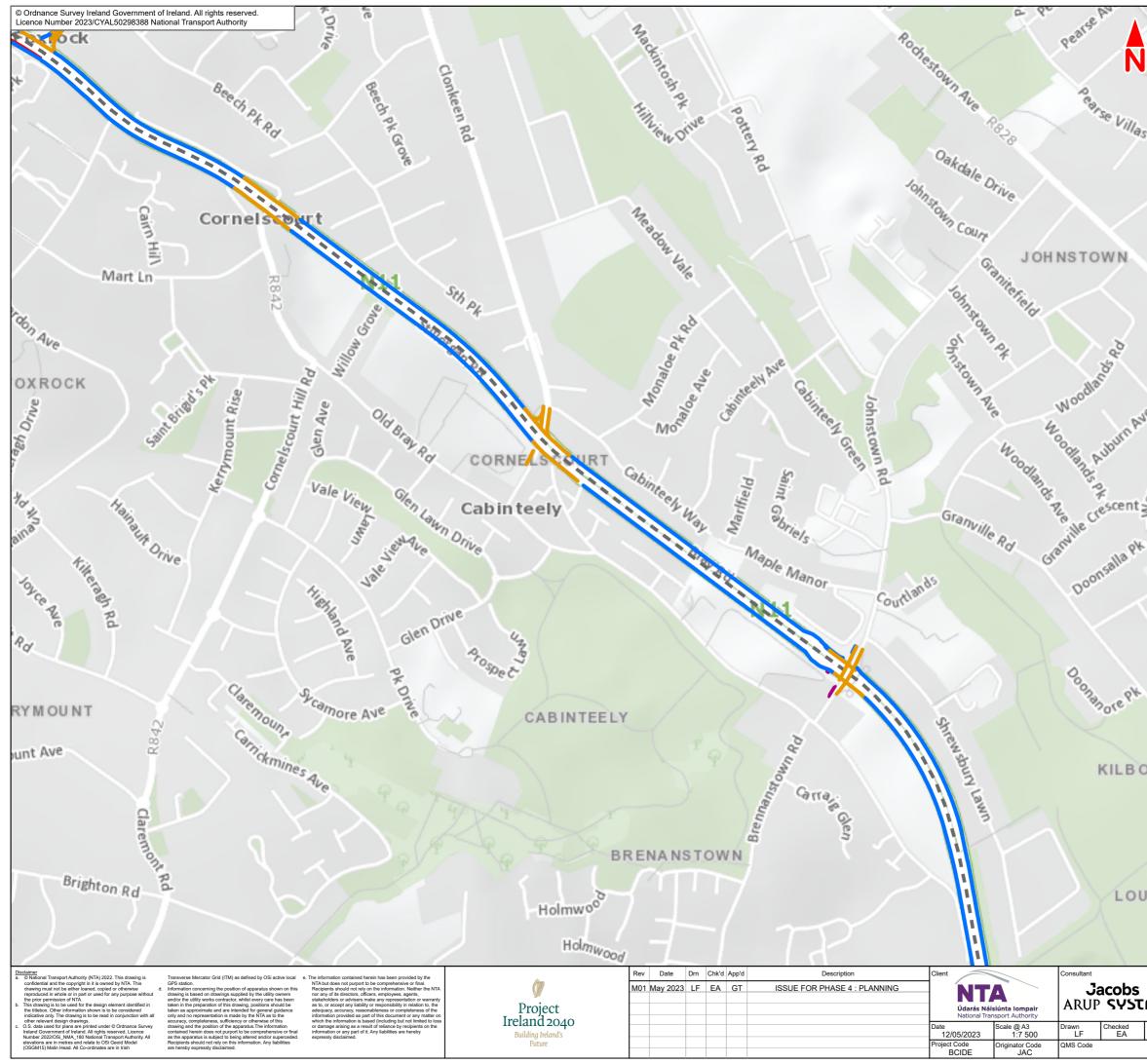
Drawing File Name	Sheet Number	Status	Rev
BCIDE-JAC-ENV_TT-0013_XX_00-DR-GG-0302	2 of 2	A	M01



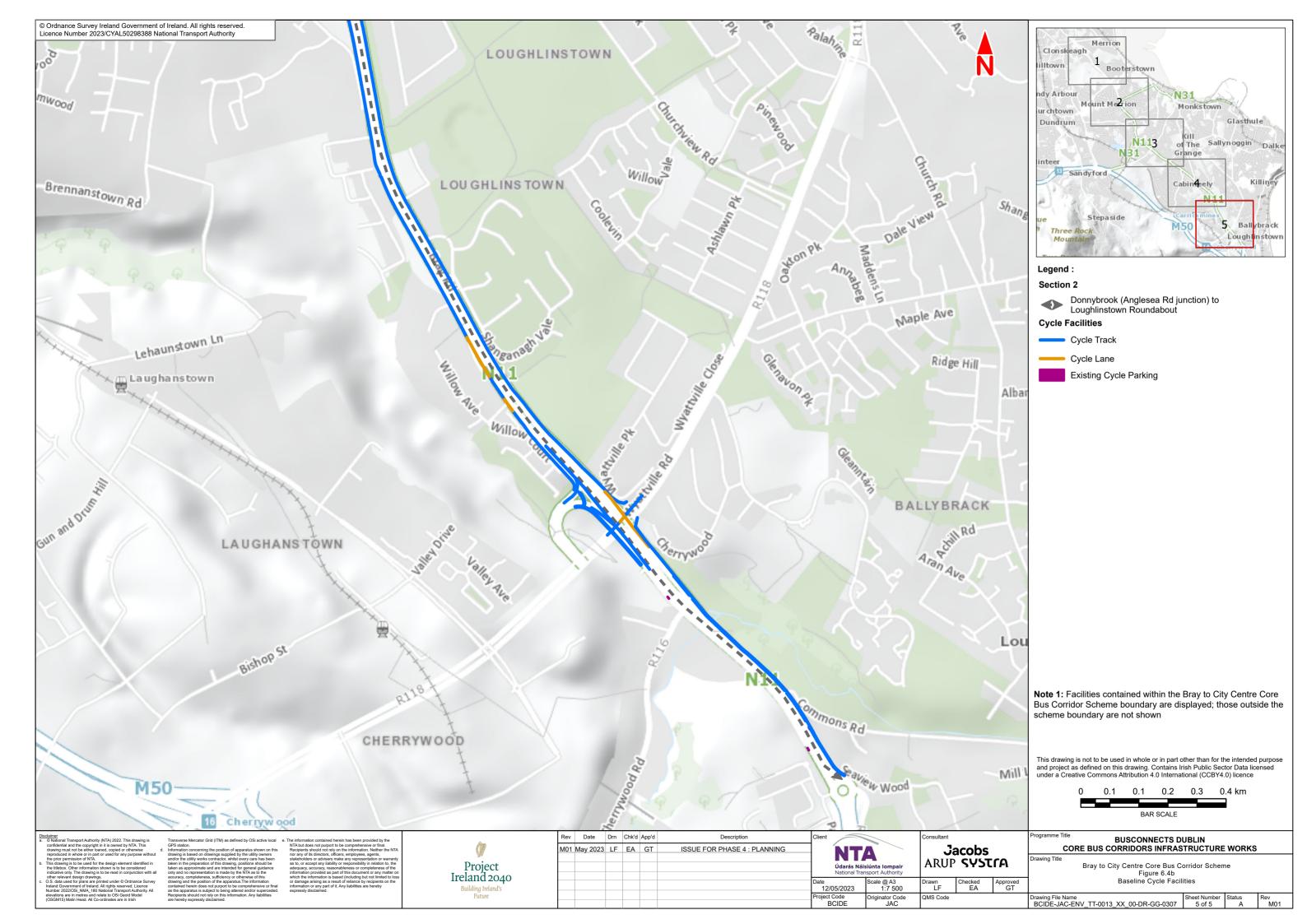


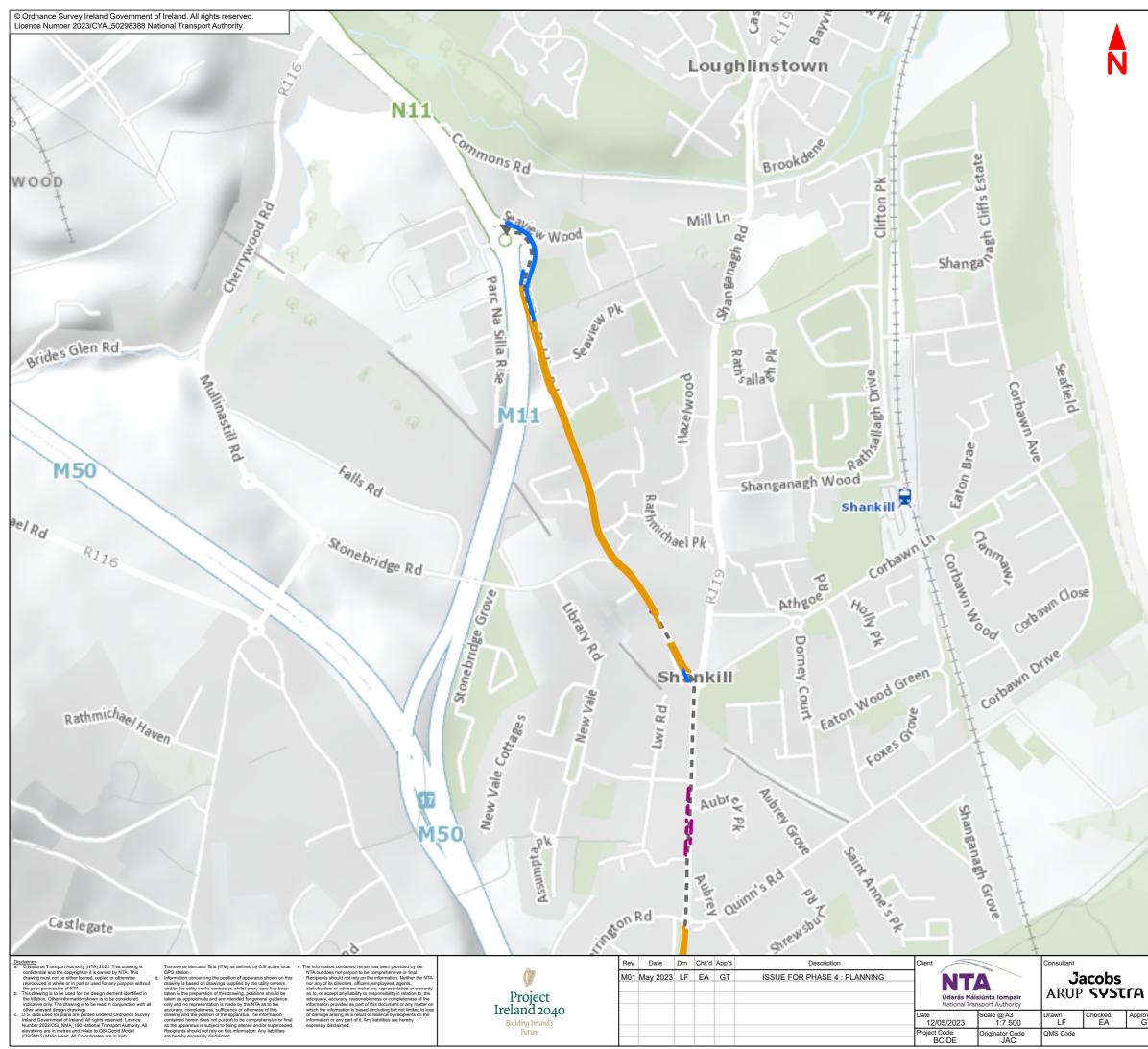


	Clonskeagh IIItown ndy Arbour ur chtown Dundrum N113 of The Sallynoggin Dalket
d	Inteer Sandyford Cabindeely Killiney
	Section 2 Donnybrook (Anglesea Rd junction) to Loughlinstown Roundabout Cycle Facilities
R827	Combined Bus and Cycle Lane Cycle Track Cycle Lane Existing Cycle Parking
Dean	
CONTOCH CLO	
040	
Ch PK AN	
deedi.	Note 1: Facilities contained within the Bray to City Centre Core Bus Corridor Scheme boundary are displayed; those outside the scheme boundary are not shown
	This drawing is not to be used in whole or in part other than for the intended purpose and project as defined on this drawing. Contains Irish Public Sector Data licensed under a Creative Commons Attribution 4.0 International (CCBY4.0) licence 0 0.1 0.1 0.2 0.3 0.4 km
~	BAR SCALE
	Programme Title BUSCONNECTS DUBLIN CORE BUS CORRIDORS INFRASTRUCTURE WORKS
Approved	Drawing Title Bray to City Centre Core Bus Corridor Scheme Figure 6.4b Baseline Cycle Facilities
GT	Drawing File Name Sheet Number Status Rev BCIDE-JAC-ENV_TT-0013_XX_00-DR-GG-0305 3 of 5 A M01

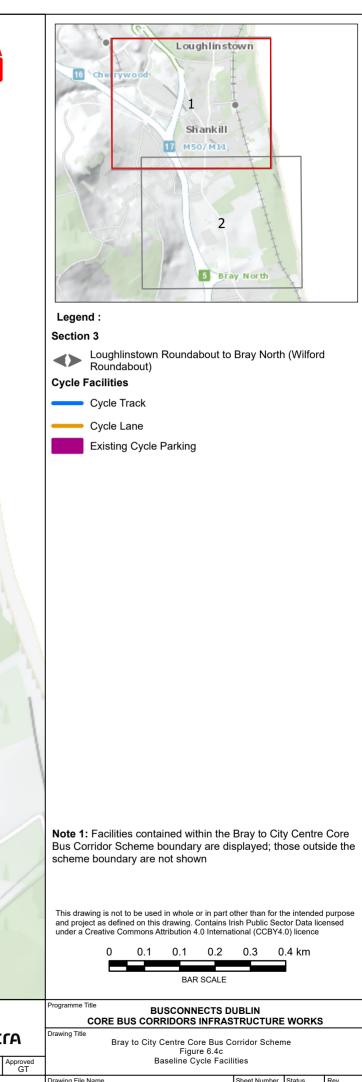


90	Clonskeagh illtown ndy Arbour ur chtown Dundrum I Sandyford Clonskeagh 1 Booterstown N31 Monkstown Glasthule Glasthule Glasthule Cabinteely Cabinteely N11 Cabinteely Ca
\leq	Legend : Section 2
Nº PU	 Donnybrook (Anglesea Rd junction) to Loughlinstown Roundabout Cycle Facilities Combined Bus and Cycle Lane Cycle Track
T - Woodley Por Ort	Cycle Lane Existing Cycle Parking
	Note 1: Facilities contained within the Bray to City Centre Core Bus Corridor Scheme boundary are displayed; those outside the scheme boundary are not shown
UGHL	This drawing is not to be used in whole or in part other than for the intended purpose and project as defined on this drawing. Contains Irish Public Sector Data licensed under a Creative Commons Attribution 4.0 International (CCBY4.0) licence 0 0.1 0.1 0.2 0.3 0.4 km BAR SCALE
	Programme Title BUSCONNECTS DUBLIN CORE BUS CORRIDORS INFRASTRUCTURE WORKS
Approved GT	Drawing Title Bray to City Centre Core Bus Corridor Scheme Figure 6.4b Baseline Cycle Facilities
1 0'	Drawing File Name Sheet Number Status Rev BCIDE-JAC-ENV_TT-0013_XX_00-DR-GG-0306 4 of 5 A M01

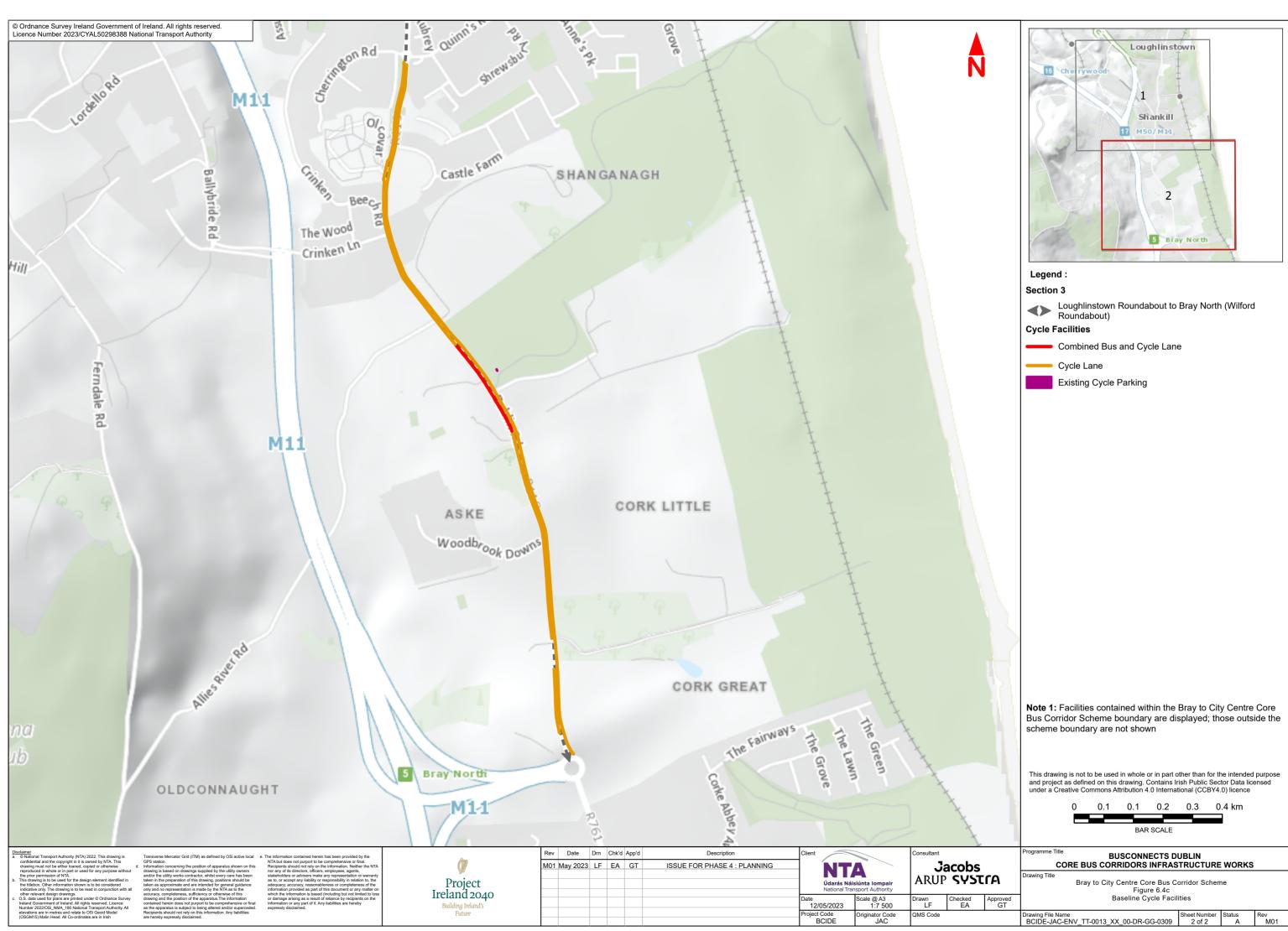




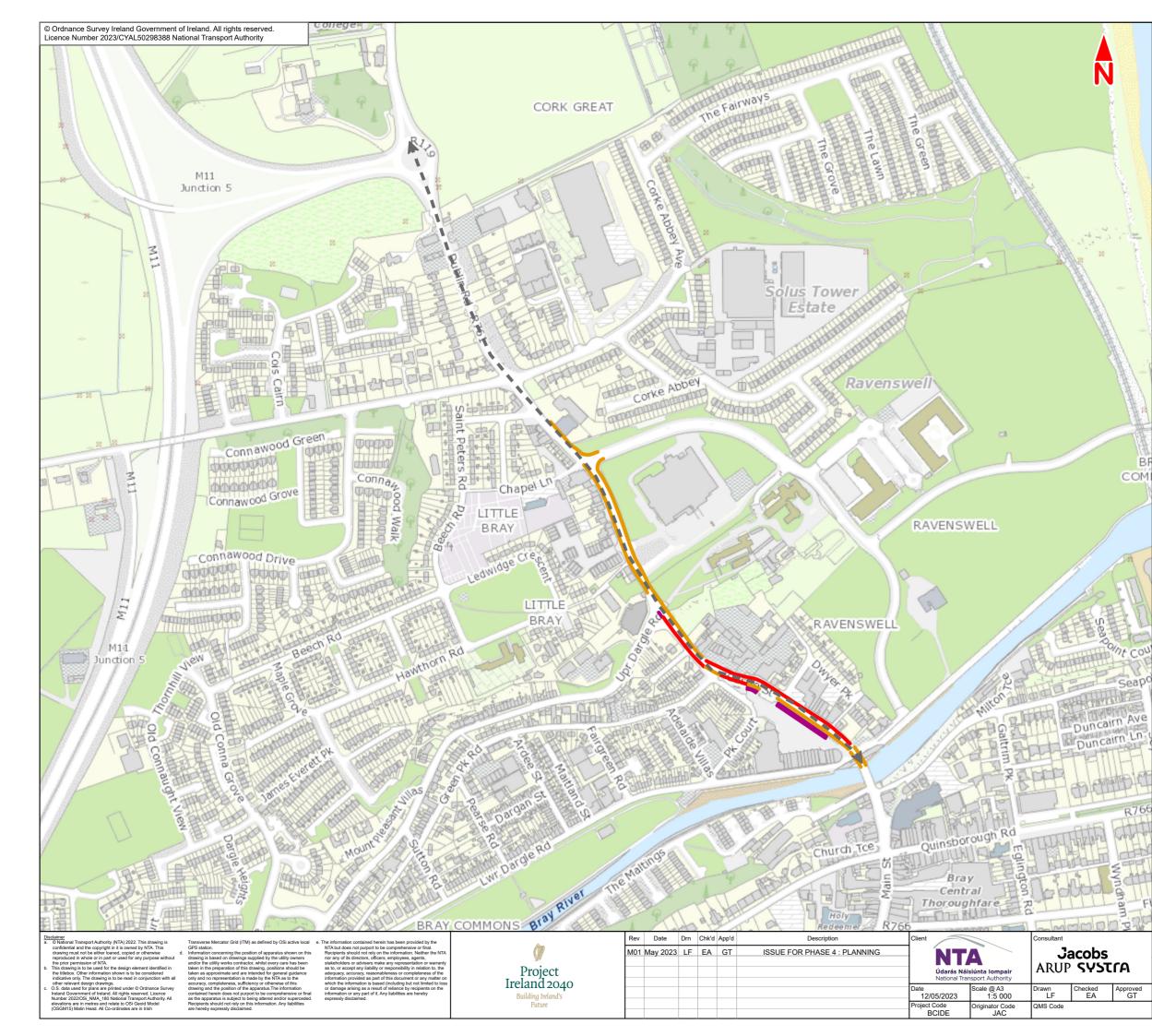




	Sheet Number	Status	Rev
BCIDE-JAC-ENV_TT-0013_XX_00-DR-GG-0308	1 of 2	A	M01



	Sneet Number	Status	Rev
BCIDE-JAC-ENV_TT-0013_XX_00-DR-GG-0309	2 of 2	A	M01

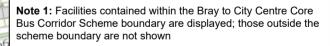


5 Bray North
Cartan 1
Mil
Bray
Bray Central
Legend :
Section 4

- Bray North (Wilford Roundabout) to Bray South (Fran O'Toole Bridge) \checkmark

Cycle Facilities

- Combined Bus and Cycle Lane
- Cycle Lane
- Existing Cycle Parking



This drawing is not to be used in whole or in part other than for the intended purpose and project as defined on this drawing. Contains Irish Public Sector Data licensed under a Creative Commons Attribution 4.0 International (CCBY4.0) licence

0	0	0.1	0.1	0.2	0.2 km	
BAR SCALE						

Programme Title

Drawing Title

Title BUSCONNECTS DUBLIN CORE BUS CORRIDORS INFRASTRUCTURE WORKS

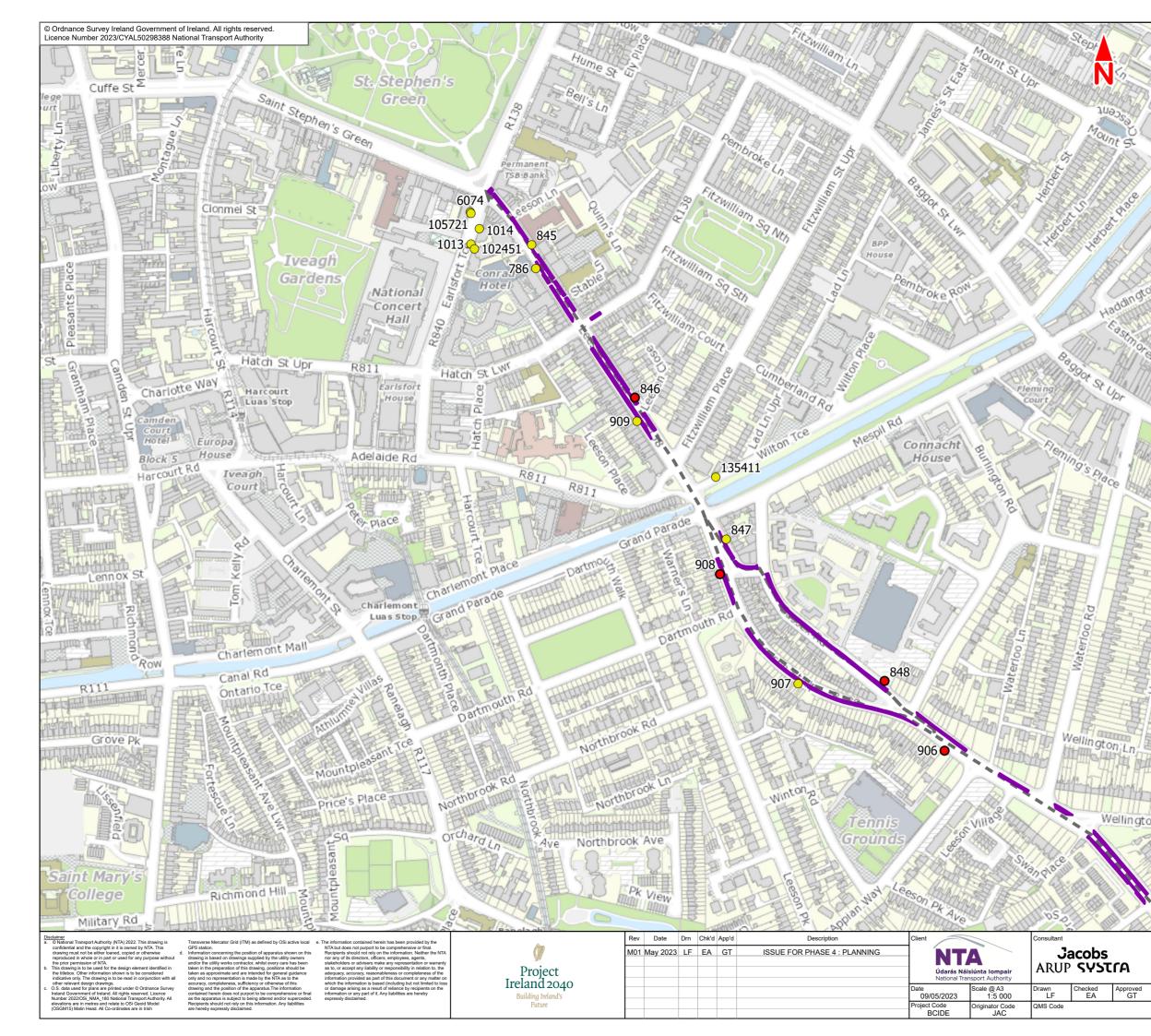
Bray to City Centre Core Bus Corridor Scheme Figure 6.4d Baseline Cycle Facilities

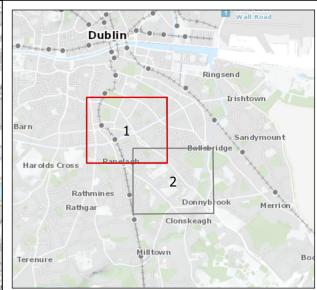
		Status	Rev
BCIDE-JAC-ENV_TT-0013_XX_00-DR-GG-0310	1 of 1	A	M01

6.5 Baseline Bus Facilities









Legend :

Section 1

Leeson St to Donnybrook (Anglesea Rd junction)

Bus Facilities

- •
- Existing Bus Stop with Shelter Existing Bus Stop without Shelter
 - Existing Bus Lane

Note 1: Facilities contained within the Bray to City Centre Scheme boundary are displayed; those outside the scheme boundary are not shown

This drawing is not to be used in whole or in part other than for the intended purpose and project as defined on this drawing. Contains Irish Public Sector Data licensed under a Creative Commons Attribution 4.0 International (CCBY4.0) licence

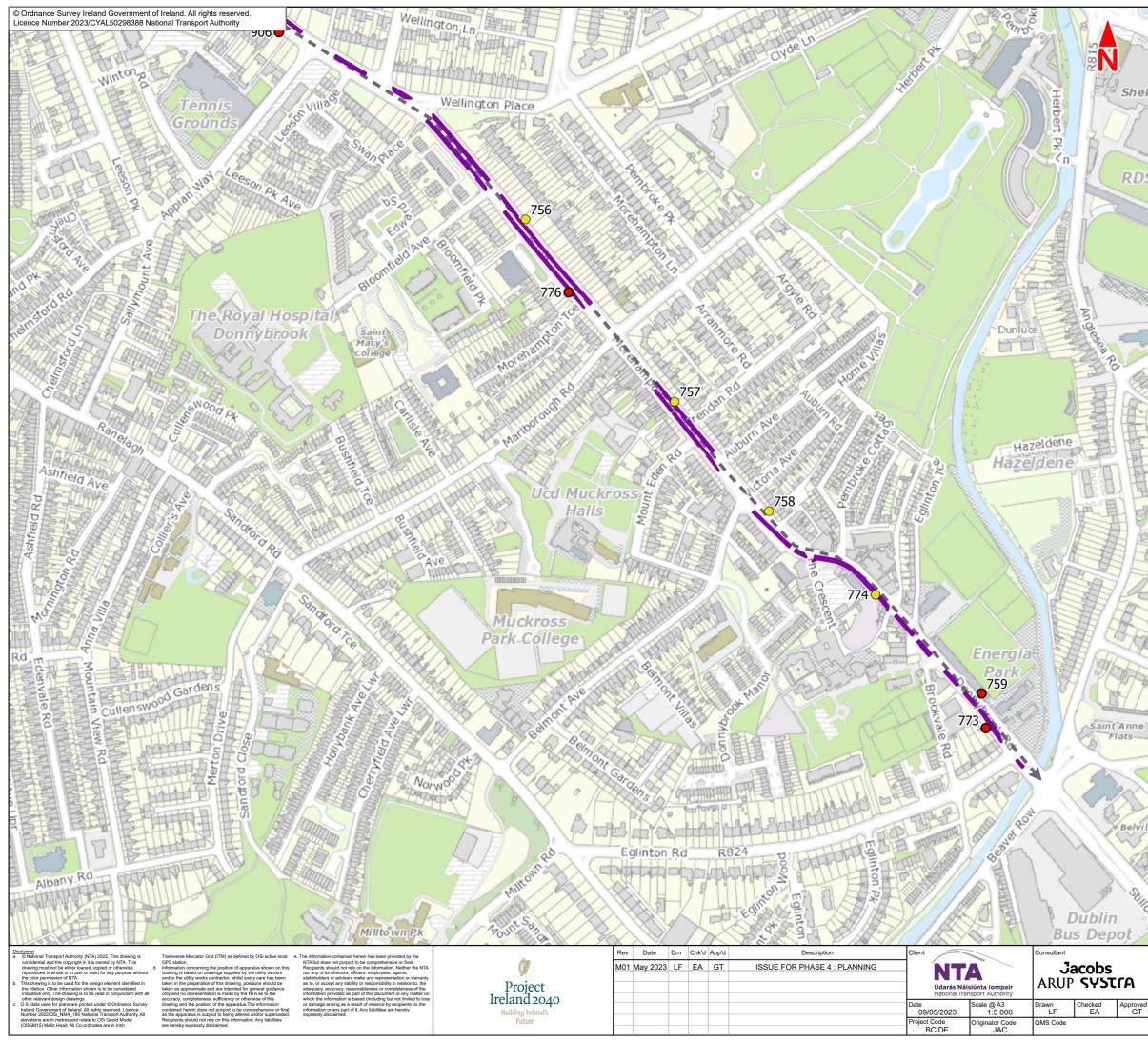
0	0	0.1	0.1	0.2	0.2 km
		BA	R SCALE		

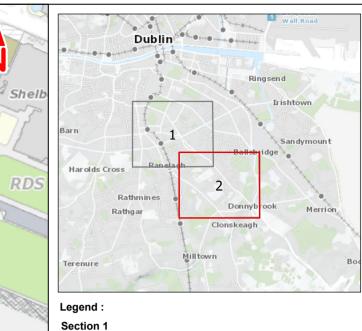
Title BUSCONNECTS DUBLIN CORE BUS CORRIDORS INFRASTRUCTURE WORKS

Bray to City Centre Core Bus Corridor Scheme Figure 6.5a

Figure 6.5a Baseline Bus Facilities

Drawing File Name BCIDE-JAC-ENV TT-0013 XX 00-DR-GG-0401	Sheet Number 1 of 2	Status A	Rev M01
DOIDE-0AO-EITV_11-0013_707_00-DIT-00-0401	1012	~	10101





1

Leeson St to Donnybrook (Anglesea Rd junction)

Bus Facilities

- Existing Bus Stop with Shelter
- Existing Bus Stop without Shelter
 - Existing Bus Lane



Still

Approved GT

Note 1: Facilities contained within the Bray to City Centre Scheme boundary are displayed; those outside the scheme boundary are not shown

This drawing is not to be used in whole or in part other than for the intended purpose and project as defined on this drawing. Contains Irish Public Sector Data licensed under a Creative Commons Attribution 4.0 International (CCBY4.0) licence

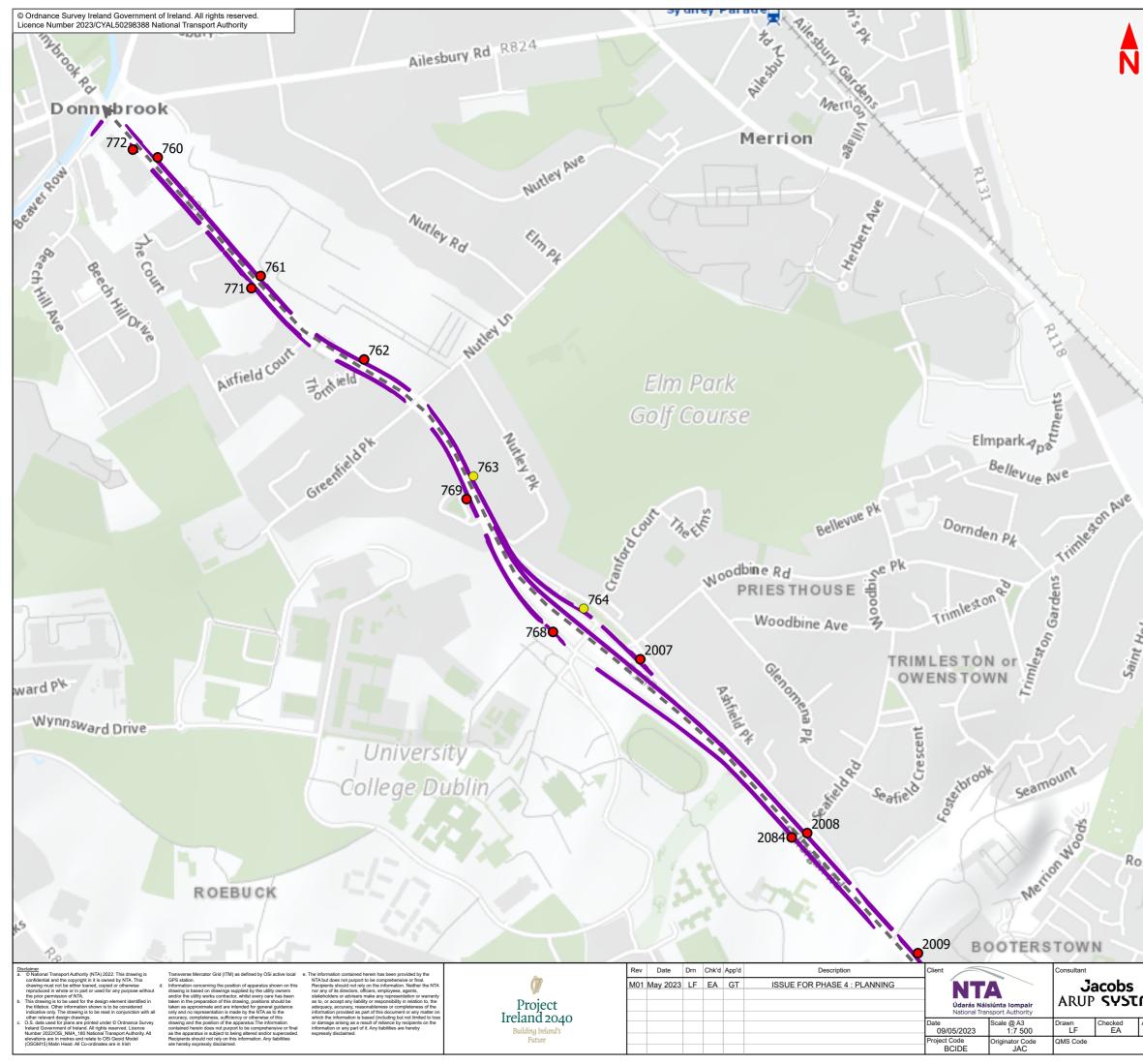
0	0	0.1	0.1	0.2	0.2 km
		BA	R SCALE		

3/	
	Programme Title BU
	CORE BUS CORF
I	Drawing Title Bray to City C

USCONNECTS DUBLIN RIDORS INFRASTRUCTURE WORKS

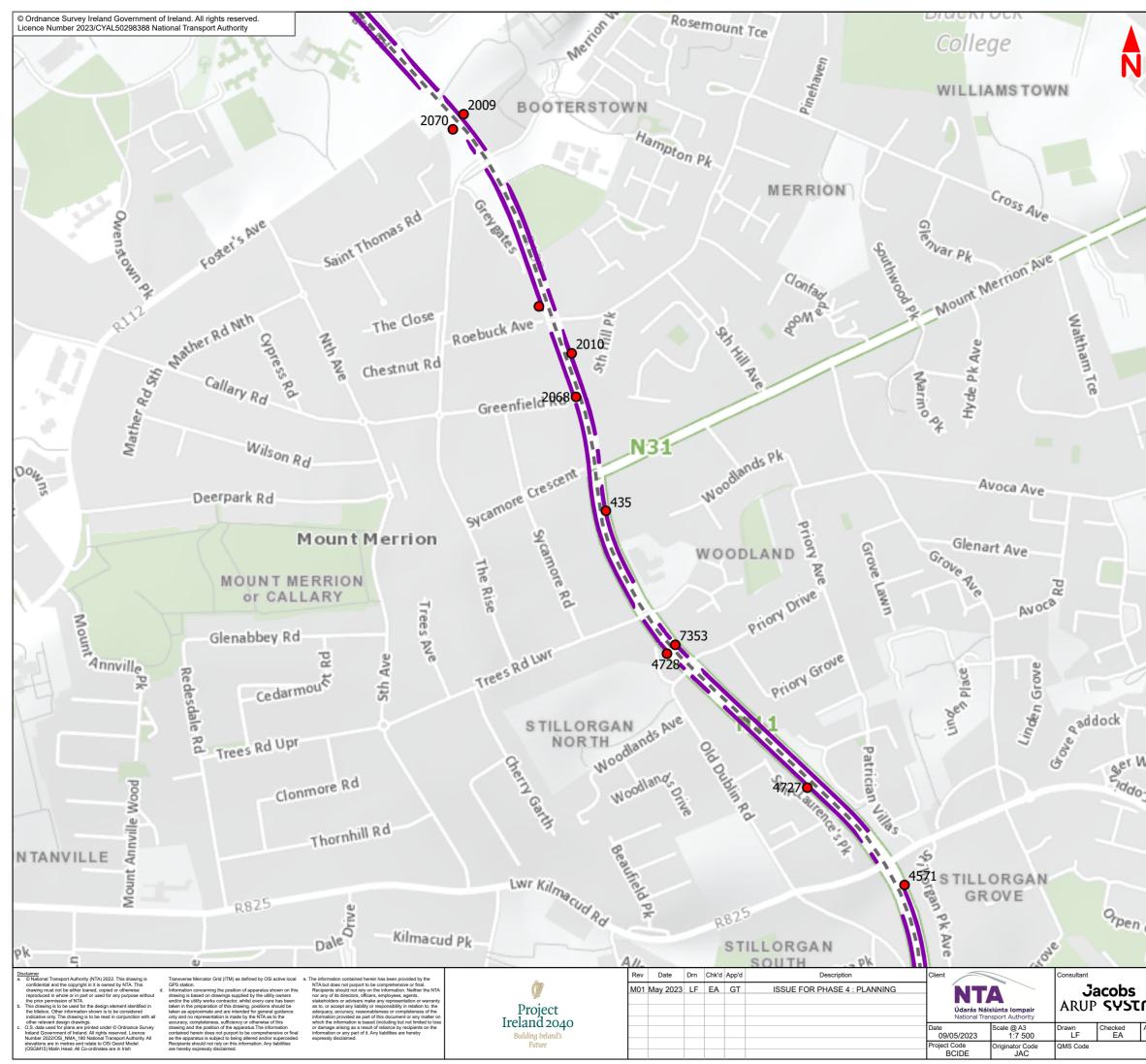
Centre Core Bus Corridor Scheme Figure 6.5a Baseline Bus Facilities

	Drawing File Name	Sheet Number	Status	Rev
	BCIDE-JAC-ENV_TT-0013_XX_00-DR-GG-0402	2 of 2	A	M01
-				



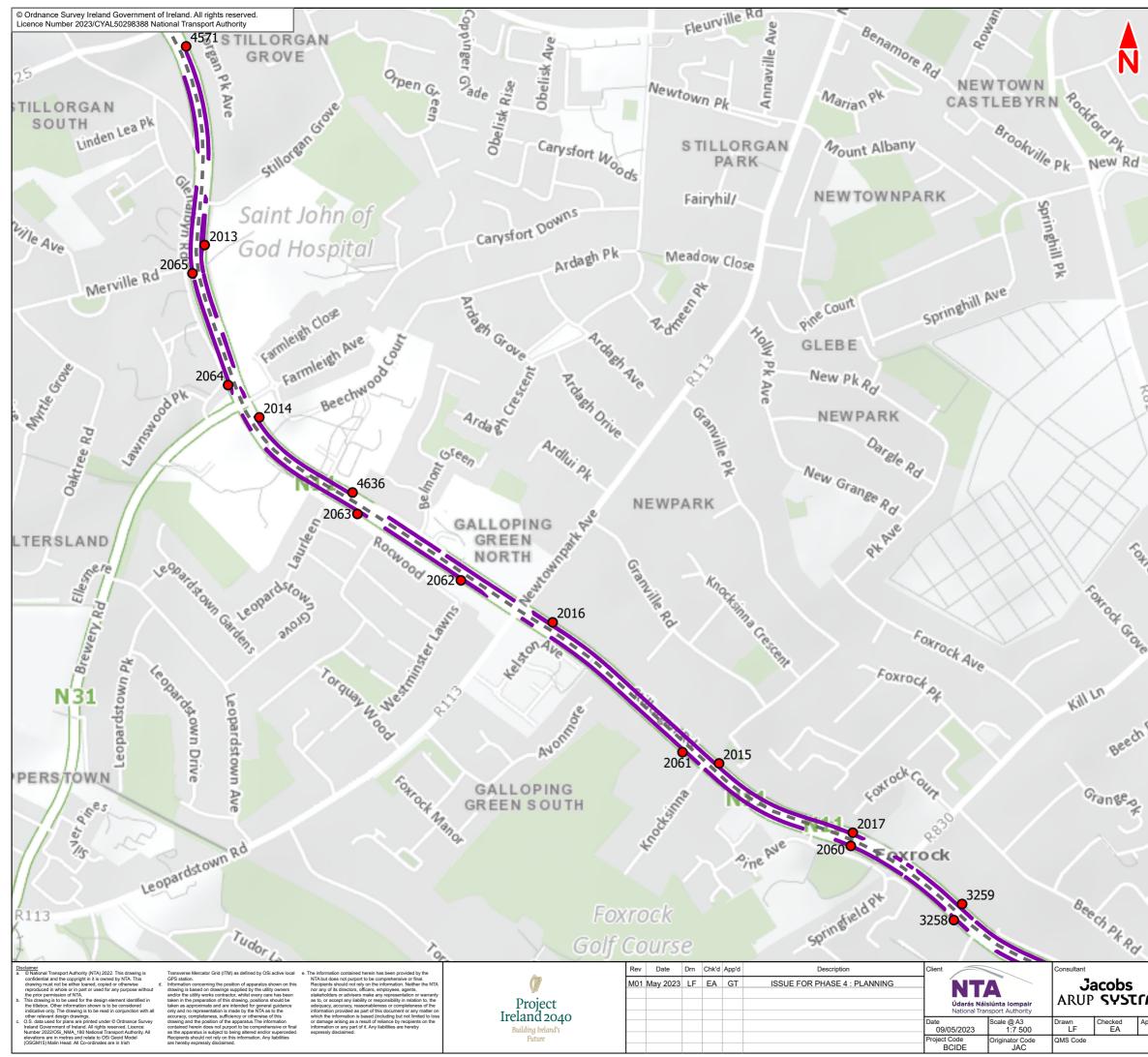
	Clonskeagh I Booterstown Indy Arbour Indy
	Legend :
	Section 2 Donnybrook (Anglesea Rd junction) to Loughlinstown Roundabout Bus Facilities
X	Existing Bus Stop with Shelter
X	 Existing Bus Stop without Shelter Existing Bus Lane
Helen's Rd	
	Note 1: Facilities contained within the Bray to City Centre Scheme boundary are displayed; those outside the scheme boundary are not shown
osemo	
	This drawing is not to be used in whole or in part other than for the intended purpose and project as defined on this drawing. Contains Irish Public Sector Data licensed under a Creative Commons Attribution 4.0 International (CCBY4.0) licence
	0 0.1 0.1 0.2 0.3 0.4 km
	BAR SCALE
	Programme Title
5	BUSCONNECTS DUBLIN CORE BUS CORRIDORS INFRASTRUCTURE WORKS
, TA	Drawing Title Bray to City Centre Core Bus Corridor Scheme
Approved	Figure 6.5b Baseline Bus Facilities
GT	1

Drawing File Name	Sheet Number	Status	Rev
BCIDE-JAC-ENV_TT-0013_XX_00-DR-GG-0403	1 of 5	A	M01



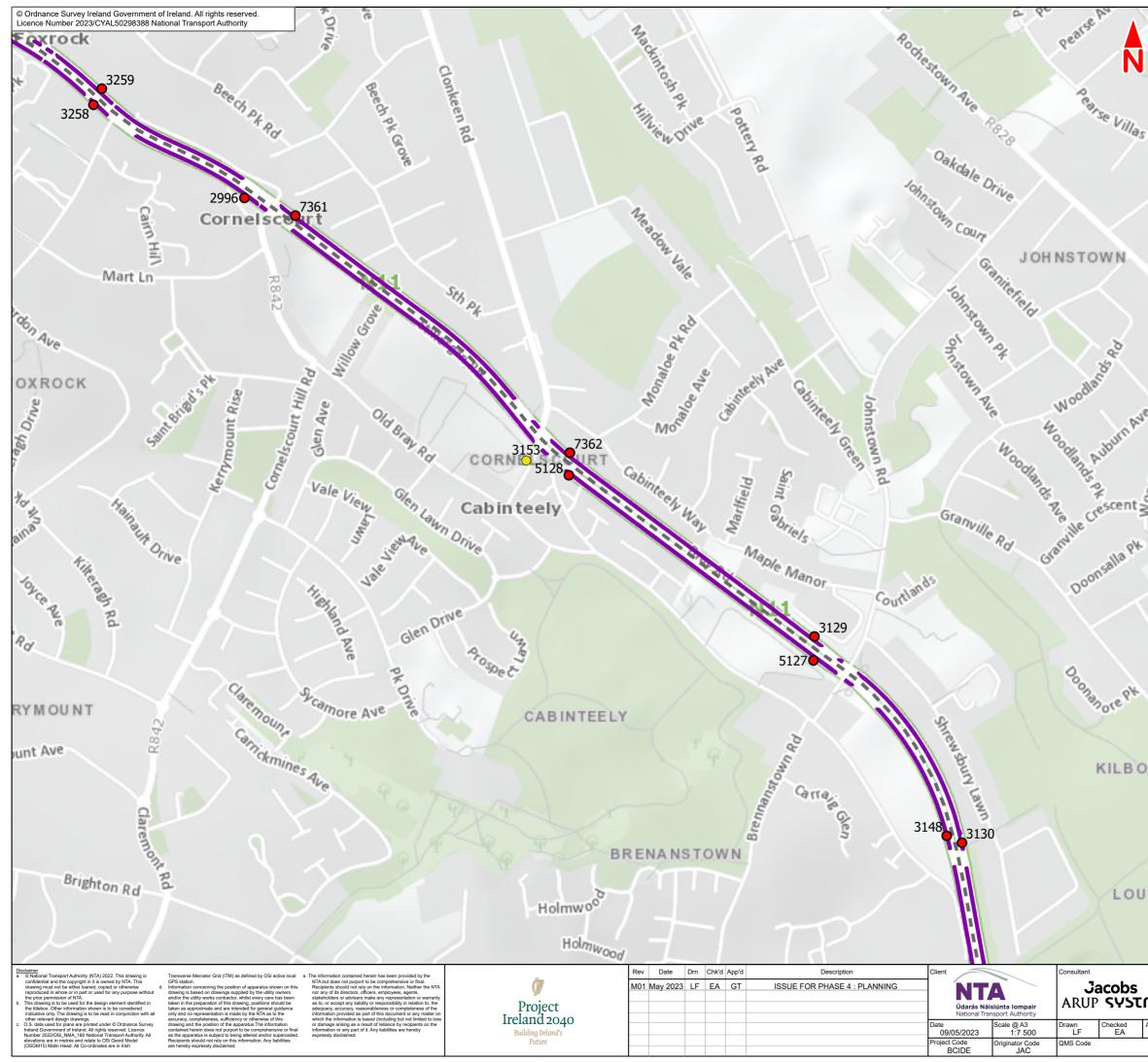
	Merrion
	illtown 1 Booterstown
\sim	
\sim	ndy Arbour N31
	urchtown Mount Me2rion Monkstown
	Dundrum Glasthule
-	N113 of The Sallynoggin Dalke
	inteer N31 Grange
	13 Sandyford Cabin4-ely Killiney
	ue Stepaside M50 5 Ballybrack
2	Mountain Loughlin stown
	Legend :
в	Section 2
	Donnybrook (Anglesea Rd junction) to Loughlinstown Roundabout
	Bus Facilities
Gree	Existing Bus Stop with Shelter
Gio	 Existing Bus Stop without Shelter
_	Existing Bus Lane
_	
~	
-69-69	
-	
-	
Avo	
ca	
Avoca Pk	
2	
00	
n 🔨	
Nood	
Nood	
2	Note 1: Facilities contained within the Bray to City Centre Scheme
Ro	boundary are displayed; those outside the scheme boundary are not shown
1	
_	This drawing is not to be used in whole or in part other than for the intended purpose
-	and project as defined on this drawing. Contains Irish Public Sector Data licensed under a Creative Commons Attribution 4.0 International (CCBY4.0) licence
6	0 0.1 0.1 0.2 0.3 0.4 km
şee	BAR SCALE
E.	
	Programme Title BUSCONNECTS DUBLIN CORE BUS CORRIDORS INFRASTRUCTURE WORKS
rA	Drawing Title Bray to City Centre Core Bus Corridor Scheme
Approved	Figure 6.5b Baseline Bus Facilities
GT	

	Sheet Number	Status	Rev
BCIDE-JAC-ENV_TT-0013_XX_00-DR-GG-0404	2 of 5	A	M01

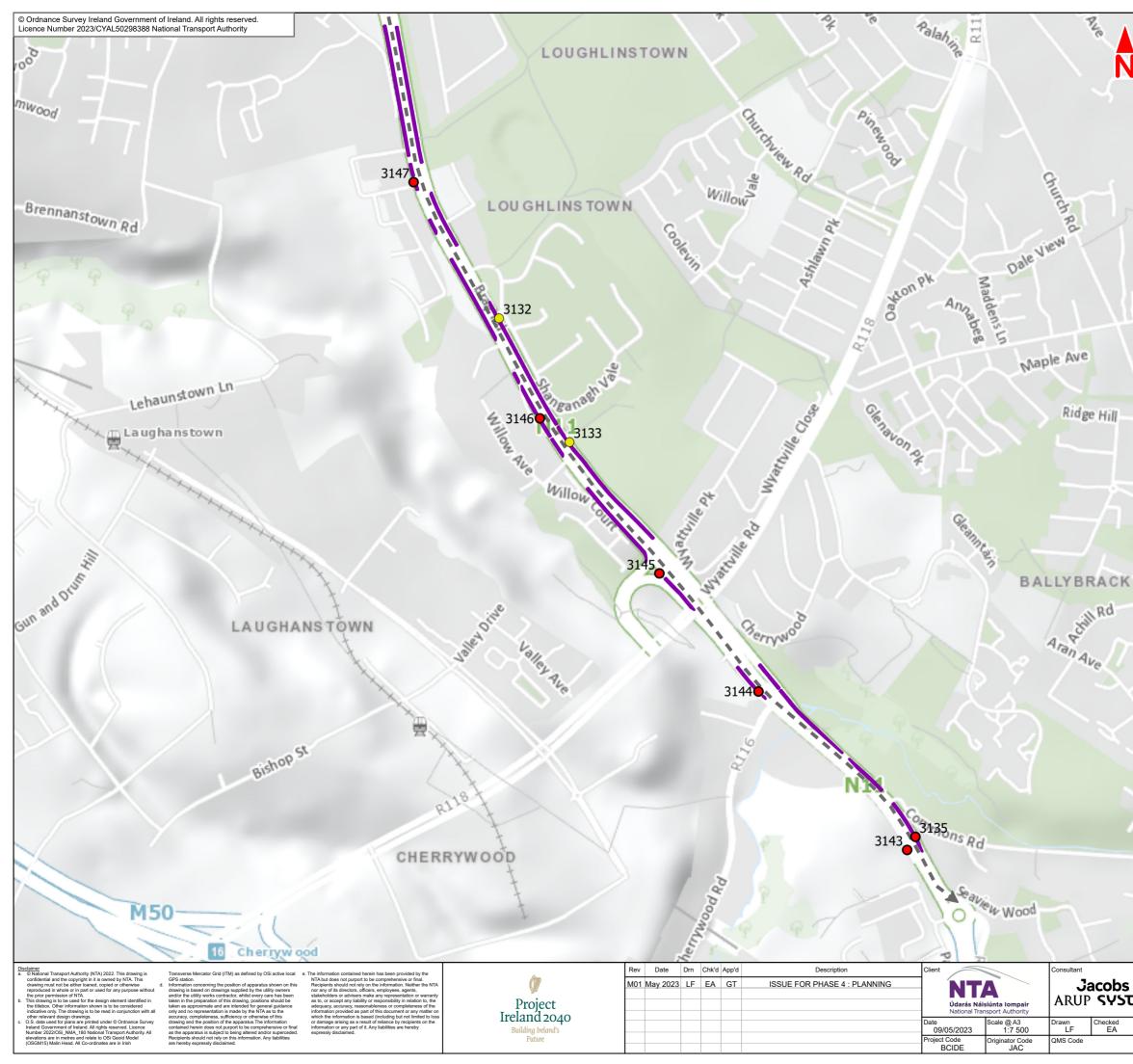


	Merrion Clonskeagh
	lilltown 1 Booterstown
•	
	ndy Arbour N31 Mount Marion Monkstown
\sim	ur chtown Dundrum Glasthule
d	N113 of The Sallynoggin Dalke
	inteer 19 Sandyford
	Cabin4eely Killiney
	N11
	ue Stepaside Carrickmines
	Three Rock Mountain Mountain
	the and the second second
1	Legend :
	Section 2
	Donnybrook (Anglesea Rd junction) to
	Loughlinstown Roundabout Bus Facilities
R82	 Existing Bus Stop with Shelter Existing Bus Stop without Shelter
B-	
	Existing Bus Lane
\rangle	
De	
dir	
7	
CO ₄	
foot Oo	
10	
Ň	
20	
D	
N IN	
ch PK AV	
Jee	
ok G	Note 1: Facilities contained within the Bray to City Centre Scheme boundary are displayed; those outside the scheme boundary are
	not shown
<	
2	This drawing is not to be used in whole or in part other than for the intended purpose
\checkmark	and project as defined on this drawing. Contains Irish Public Sector Data licensed under a Creative Commons Attribution 4.0 International (CCBY4.0) licence
	0 0.1 0.1 0.2 0.3 0.4 km
×	BAR SCALE
	Programme Title BUSCONNECTS DUBLIN
ſA	CORE BUS CORRIDORS INFRASTRUCTURE WORKS Drawing Title
	Bray to City Centre Core Bus Corridor Scheme Figure 6.5b Baceline Bus Condition
Approved GT	Baseline Bus Facilities Drawing File Name Sheet Number Status Rev
	Lawing the Name I Rev I Status I Rev

BCIDE-JAC-ENV_TT-0013_XX_00-DR-GG-0405	3 of 5	A	M01
	Sheet Number	Status	Rev



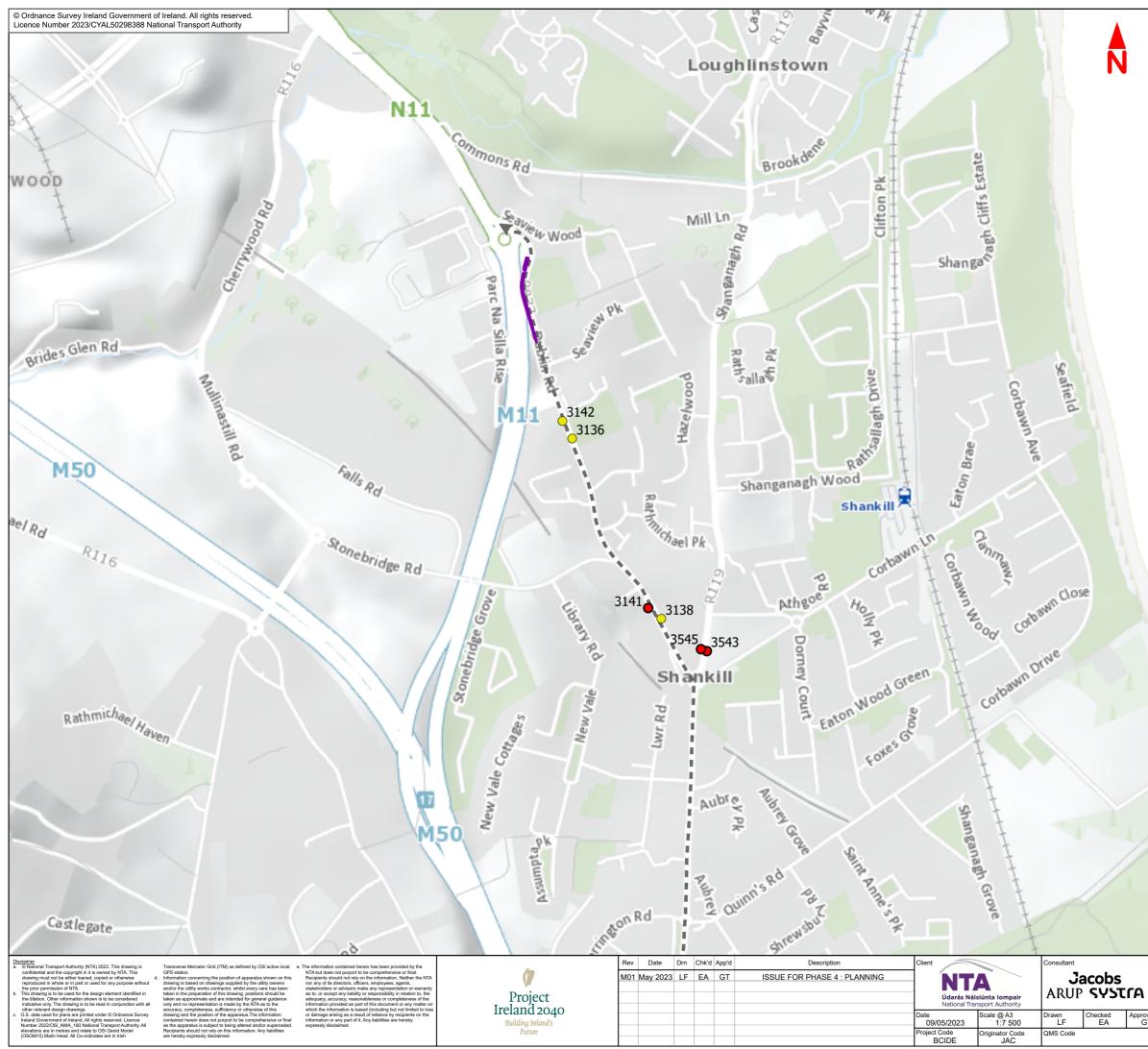
000	Clonskeagh Illtown N31 Wount Mezrion Uur chtown Dundrum Glasthule
	N113 of The Sallynoggin Dalke Grange Inteer Sandyford Cabindeely N11 Cabindeely N11 Killiney N11 Killiney N11 Killiney N11 Cabindeely N11 Sandyford Cabindeely N11 Sandyford Cabindeely N11 Sandyford Cabindeely N11 Sandyford Cabindeely N11 Sandyford Cabindeely N11 Sandyford Cabindeely N11 Sandyford Cabindeely N11 Sandyford Stepaside Ste
	Legend :
	Section 2
	 Donnybrook (Anglesea Rd junction) to Loughlinstown Roundabout Bus Facilities
	Existing Bus Stop with Shelter
\sim	 Existing Bus Stop without Shelter
S AUD	Existing Bus Lane
Wooder P. and	
(Pool	
Wo	
4	
1	
× 1	
$\left \right\rangle$	
OGGE	
	Note 1: Facilities contained within the Bray to City Centre Scheme boundary are displayed; those outside the scheme boundary are not shown
UGHL	This drawing is not to be used in whole or in part other than for the intended purpose and project as defined on this drawing. Contains Irish Public Sector Data licensed under a Creative Commons Attribution 4.0 International (CCBY4.0) licence
	0 0.1 0.1 0.2 0.3 0.4 km
	BAR SCALE
	Programme Title BUSCONNECTS DUBLIN
rra	CORE BUS CORRIDORS INFRASTRUCTURE WORKS
Approved	Bray to City Centre Core Bus Corridor Scheme Figure 6.5b Baseline Bus Facilities
GT	Drawing File Name Sheet Number Status Rev
	BCIDE-JAC-ENV_TT-0013_XX_00-DR-GG-0406 4 of 5 A M01



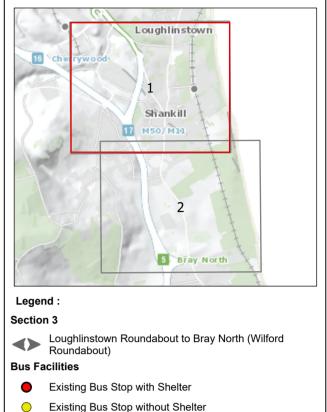
Shang	Three Rock M50 S Ballybrack
	Mountain
	Legend :
5	Section 2
XC	Donnybrook (Anglesea Rd junction) to Loughlinstown Roundabout
	Bus Facilities
	Existing Bus Stop with Shelter
	Existing Bus Stop without Shelter
	Existing Bus Lane
Albar	
J.	
Ľ	
۲-	
~	
21	
5	
5	
~ 1	
Lou	
X	
\times	Note 1: Facilities contained within the Bray to City Centre Scheme boundary are displayed; those outside the scheme boundary are not shown
Mill	This drawing is not to be used in whole or in part other than for the intended purpose and project as defined on this drawing. Contains Irish Public Sector Data licensed under a Creative Commons Attribution 4.0 International (CCBY4.0) licence
0	0 0.1 0.1 0.2 0.3 0.4 km
-	BAR SCALE
	Programme Title BUSCONNECTS DUBLIN
	CORE BUS CORRIDORS INFRASTRUCTURE WORKS Drawing Title Deput to City Constant Come Run Consider Scheme
Approved	Bray to City Centre Core Bus Corridor Scheme Figure 6.5b Baseline Bus Facilities
GT	

 Drawing File Name
 Sheet Number
 Status
 Rev

 BCIDE-JAC-ENV_TT-0013_XX_00-DR-GG-0407
 5 of 5
 A
 M01







- Existing Bus Stop without Shelter
- Existing Bus Lane

Note 1: Facilities contained within the Bray to City Centre Scheme
boundary are displayed; those outside the scheme boundary are
not shown

This drawing is not to be used in whole or in part other than for the intended purpose and project as defined on this drawing. Contains Irish Public Sector Data licensed under a Creative Commons Attribution 4.0 International (CCBY4.0) licence

0	0.1	0.1	0.2	0.3	0.4 km
		BAF	SCALE		

Programme Title

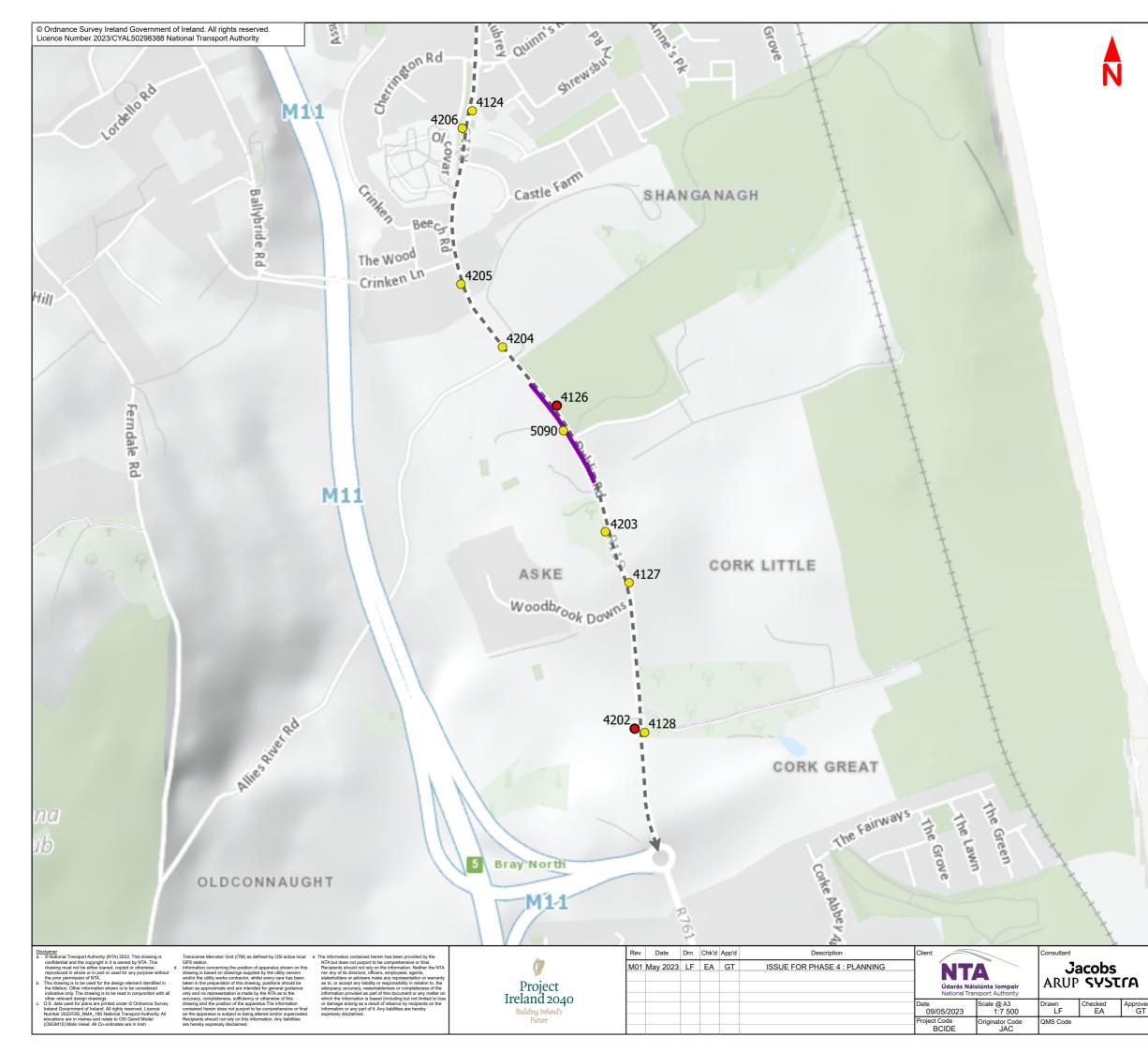
Drawing Title

Title BUSCONNECTS DUBLIN CORE BUS CORRIDORS INFRASTRUCTURE WORKS

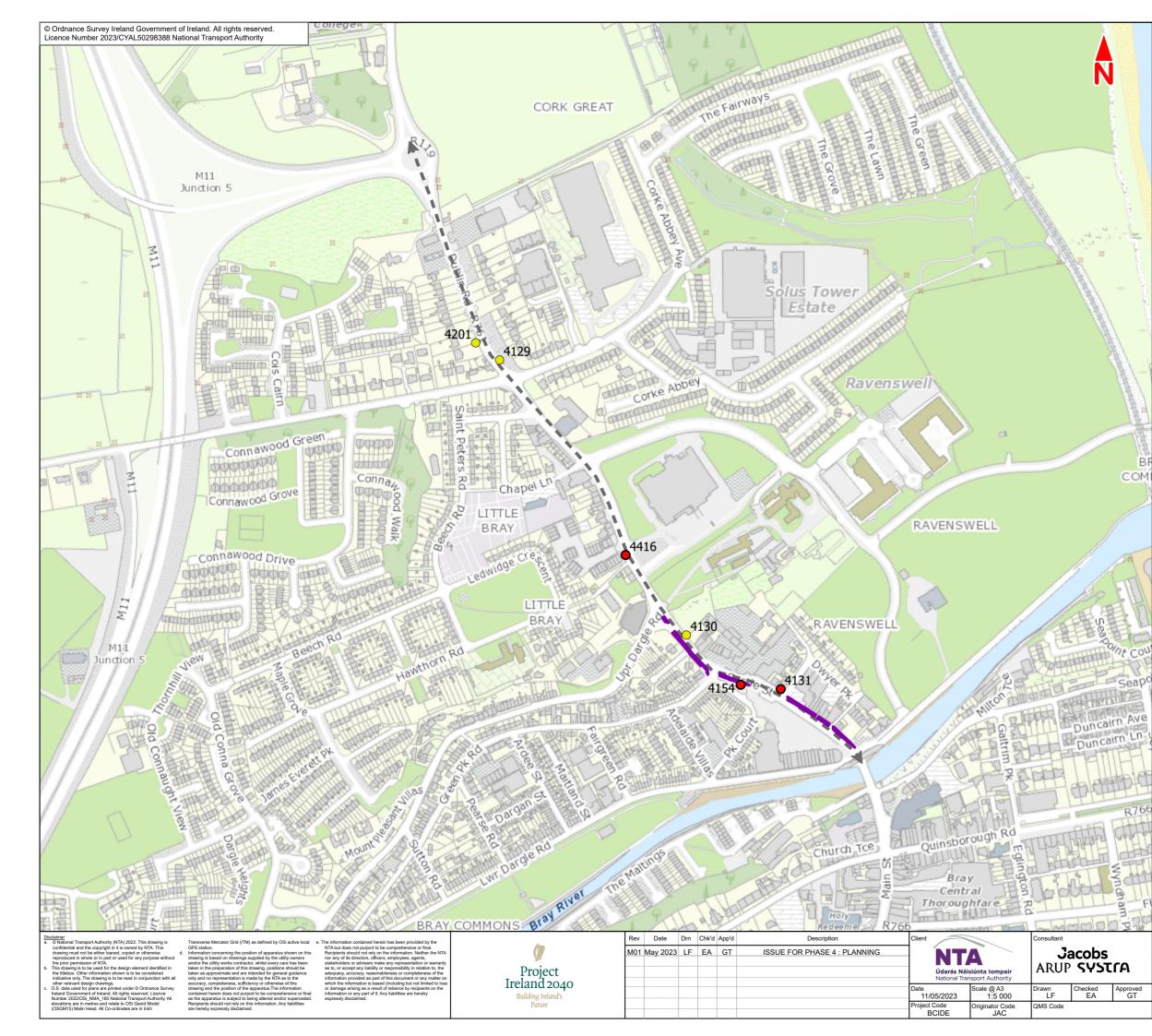
Approved GT

Bray to City Centre Core Bus Corridor Scheme Figure 6.5c Baseline Bus Facilities

		Status	Rev
BCIDE-JAC-ENV_TT-0013_XX_00-DR-GG-0408	1 of 2	A	M01



	Cherrywood 1 Shiankill 7 MSO/M24 2 5 Bray North
	Legend : Section 3 Loughlinstown Roundabout to Bray North (Wilford Roundabout) Bus Facilities Existing Bus Stop with Shelter
	Existing Bus Stop without Shelter
	Existing Bus Lane
	Note 1: Facilities contained within the Bray to City Centre Scheme boundary are displayed; those outside the scheme boundary are not shown
	This drawing is not to be used in whole or in part other than for the intended purpose
	and project as defined on this drawing. Contains Irish Public Sector Data licensed under a Creative Commons Attribution 4.0 International (CCBY4.0) licence
	0 0.1 0.1 0.2 0.3 0.4 km
	BAR SCALE
	DAROUALL
	Programme Title BUSCONNECTS DUBLIN
	CORE BUS CORRIDORS INFRASTRUCTURE WORKS
	Drawing Title Bray to City Centre Core Bus Corridor Scheme
ed .	Figure 6.5c Baseline Bus Facilities
,u	
	Drawing File Name Sheet Number Status Rev



	BIST \$
	B Bray North
	FT SSA.
1/2	M11 Bray
	Bray Central
3-1	KAR AND

Legend : Section 4

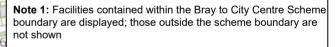
Bray North (Wilford Roundabout) to Bray South (Fran O'Toole Bridge) \rightarrow

Bus Facilities

0 \bigcirc Existing Bus Stop without Shelter

Existing Bus Stop with Shelter

Existing Bus Lane



This drawing is not to be used in whole or in part other than for the intended purpose and project as defined on this drawing. Contains Irish Public Sector Data licensed under a Creative Commons Attribution 4.0 International (CCBY4.0) licence

0	0	0.1	0.1	0.2	0.2 km
		BA	R SCALE		

rogramme Title

Drawing Title

Title BUSCONNECTS DUBLIN CORE BUS CORRIDORS INFRASTRUCTURE WORKS


Bray to City Centre Core Bus Corridor Scheme Figure 6.5d Baseline Bus Facilities

		Drawing File Name BCIDE-JAC-ENV_TT-0013_XX_00-DR-GG-0410	Sheet Number 1 of 1	Status A	Rev M01
--	--	---	------------------------	-------------	------------

6.6 Aerial Views of Key Junctions







nal Transport Authority (NTA) 2023. This drawing is tial and the copyright in it is owned by NTA. This must not be either learned copied or otherwise.

NTA but doe Recipients sh nor any of its as to, or acc

	M01	Ma
Project		
Ireland 2040		
Building Ireland's		
Future		

Rev	Date	Drn	Chk'd	App'd	Description	Údarás Náisiúnta Iompair National Transport Authority		Consultant		
M01	May 2023	LF	EA	GT	ISSUE FOR PHASE 4 : PLANNING				acobs SYST	٢
						Date 05/05/2023	Scale @ A3 1:500	Drawn LF	Checked EA	A
						Project Code BCIDE	Originator Code JAC	QMS Code		

	Legend A) R110 St Stephen's Green / R138 Leeson Street Lower B) R138 Leeson Street Lower / Hatch Street Lower Four-Arm Signalized Junction
	This drawing is not to be used in whole or in part other than for the intended purpose and project as defined on this drawing. Contains Irish Public Sector Data licensed under a Creative Commons Attribution 4.0 International (CCBY4.0) licence 0 5 10 15 20 25 m
	BAR SCALE
	Programme Title BUSCONNECTS DUBLIN CORE BUS CORRIDORS INFRASTRUCTURE WORKS
CO	Drawing Title

Â				
	Approved GT			

	BUSCONN	ECTS DUBLI	N
ORE BUS	CORRIDORS	INFRASTRU	CTURE WO

Figure 6.6 Aerial Views of Key Junctions

Drawing File Name	Sheet Number	Status	Rev
BCIDE-JAC-ENV TT-0013 XX 00-DR-GG-0501	1 of 14	A	M01



B) R138 LEESON STREET UPPER/BURLINGTON ROAD

© Natio confide drawin (NTA) 2023 Thi pyright in it is owned by NTA. This

()
Project
Ireland 2040
Building Ireland's
Future

1	Rev	Date	Drn	Chk'd	App'd	Description	Client		Consultant			Programme Title BUSCONNECTS DUBLIN				
	/01	May 2023	LF	EA	GT	ISSUE FOR PHASE 4 : PLANNING	NTA Jacobs Drawing Title						WORKS	6		
							Údarás N	isiúnta Iompair ansport Authority	ARUP SYSTIA			Drawing Title Figure 6.6 Aerial Views of Key Junctions				
							Date 05/05/2023	Scale @ A3 1:500	Drawn LF	Checked EA	Approved GT					
-							Project Code BCIDE	Originator Code JAC	QMS Code			Drawing File Name BCIDE-JAC-ENV_TT-0013_XX_00-DR-GG-0502	Sheet Number 2 of 14	Status A	Rev M01	

0	5	10	15	20	25 m	



© Nati ned by NTA. This

Ø
Project Ireland 2040
Building Ireland's Future

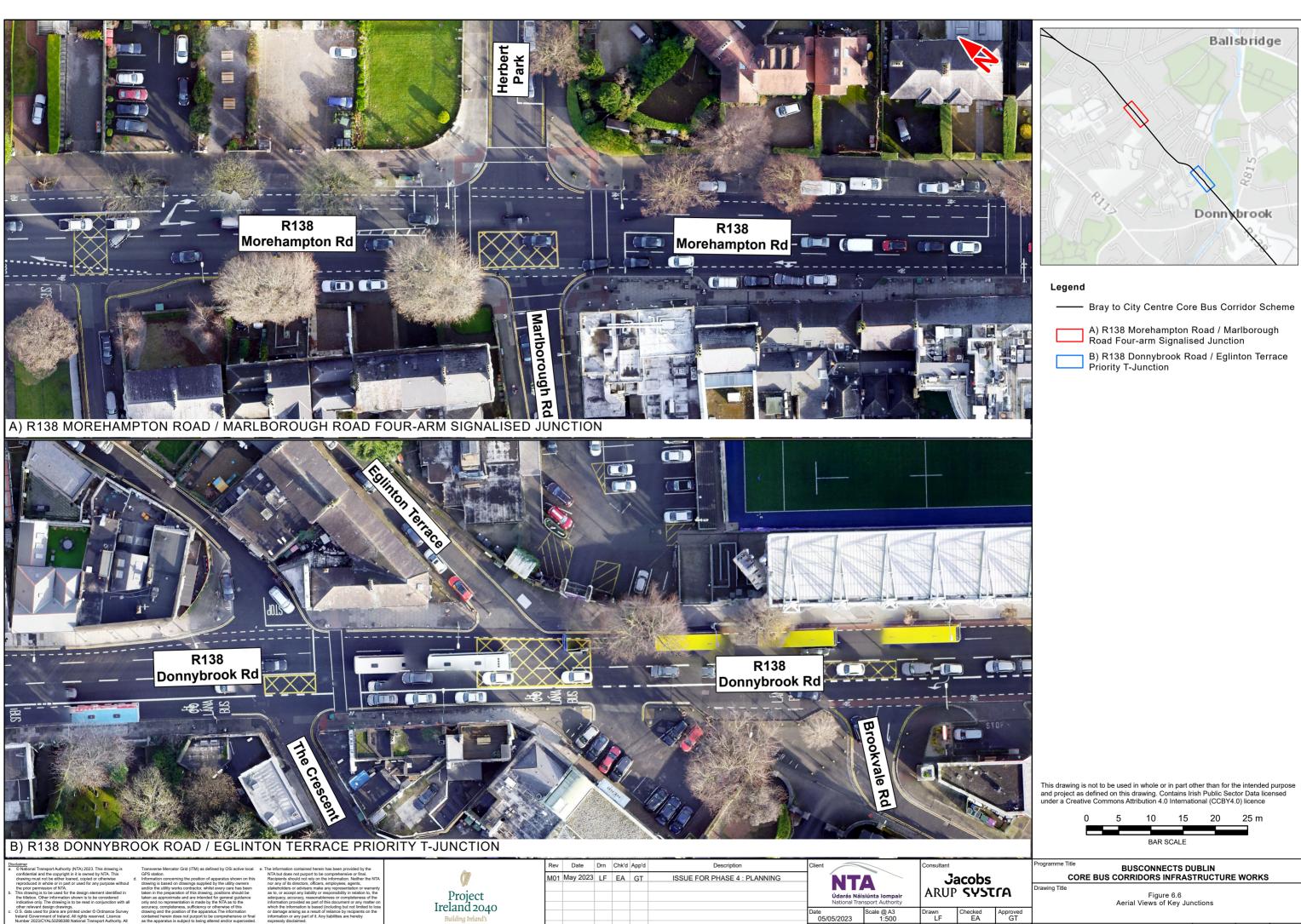
1	Rev	Date	Drn	Chk'o	d App'd	Description	NTA Údarás Nálsiúnta Iompair National Transport Authority		Consultant Jacobs			Programme Title BUSCONNECTS DUBLIN CORE BUS CORRIDORS INFRASTRUCTURE WORKS				
Ν	M01	May 2023	LF	EA	GT	ISSUE FOR PHASE 4 : PLANNING										
												Drawing Title Figure 6.6 Aerial Views of Key Junctions				
									Drawn LF	Checked EA	Approved GT					
							Project Code BCIDE	Originator Code JAC	QMS Code			Drawing File Name Sheet Number Status Re BCIDE-JAC-ENV_TT-0013_XX_00-DR-GG-0503 3 of 14 A A	ev M01			





- A) R138 Leeson Street Upper / Appian Way Three-arm Signalised Junction
- B) R138 Leeson Street Upper / Wellington Place Three-arm Signalised Junction

0	5	10	15	20	25 m	



Ø
Project
Ireland 2040
Building Ireland's
Future

Rev	Date	Drn	Chk'd	App'd	Description	Client		Consultant		
MO	May 2023	LF	EA	GT	ISSUE FOR PHASE 4 : PLANNING		National Transport Authority			1
						Date 05/05/2023	Scale @ A3 1:500	Drawn LF	Checked EA	ſ
						Project Code BCIDE	Originator Code JAC	QMS Code	•	-

Drawing File Name	Sheet Number	Status	Rev
BCIDE-JAC-ENV_TT-0013_XX_00-DR-GG-0504	4 of 14	A	M01





Sclaimer © Nation (NITA) 2022 TH pyright in it is owned by NTA. This



Rev	Date	Drn	Chk'd	App'd	Description	NTA		Jacobs ARUP SYSTIA			
M01	May 2023	LF	EA	GT	ISSUE FOR PHASE 4 : PLANNING						
						Date 05/05/2023	Scale @ A3 1:650	Drawn LF	Checked EA	Approved GT	
						Project Code BCIDE	Originator Code JAC	QMS Code			

1 k		Merrio
UCK	×	
IC I		PRIESTHO

Legend

----- Bray to City Centre Core Bus Corridor Scheme



- A) R138 Stillorgan Road / Airfield Park Four-arm Signalised Junction
- B) Belfield Interchange, Southbound Side Three-arm Signalised Junction

This drawing is not to be used in whole or in part other than for the intended purpose and project as defined on this drawing. Contains Irish Public Sector Data licensed under a Creative Commons Attribution 4.0 International (CCBY4.0) licence


0	6	12	18	24	30 m			
BAR SCALE								

Title BUSCONNECTS DUBLIN CORE BUS CORRIDORS INFRASTRUCTURE WORKS

Figure 6.6							
Aerial Views of Key Junctions							

Drawing Title

Drawing File Name	Sheet Number	Status	Rev
BCIDE-JAC-ENV_TT-0013_XX_00-DR-GG-0505	5 of 14	A	M01



B) R138 STILLORGAN ROAD / BOOTERSTOWN AVENUE THREE-ARM SIGNALISED JUNCTION

Diactaimer a. © National Transport Authority (NTA) 2023. This drawing is confidential and the copyright in it is owned by NTA. This drawing must not be either loaned, copied or otherwell with the prior permission of NTA. The discrimination of NTA. The discrimination of NTA. The discrimination of NTA. Configuration of NTA. Configuratio of NTA. Configuratio

ation. The second sec lose not purport to be competensive or final. a should not rive to the information. Neither the NTA it is directors, officars, employees, agents, ters or advisers makes any representation or warranty accept any liability or responsibility in relation to, the accuracy, reasonableness or completeness of the n provided as part of this document or any matter on information a based (including but on tilmed to lose an or any part of it. Any liabilities are hereby disclaimed.

()	
Project Ireland 2040 Building Ireland's Future	

Rev	Date	Drn	Chk'd	App'd	Description	Client NTTA Údarás Náisiúnta Iompair National Transport Authority		Consultant			
M01	May 2023	LF	EA	GT	ISSUE FOR PHASE 4 : PLANNING			Jacobs ARUP SYSTIA			
						Date 05/05/2023	Scale @ A3 1:550	Drawn LF	Checked EA	Approved GT	
						Project Code BCIDE	Originator Code JAC	QMS Code			

	WILL MERRION or CALLARY Mount Merrion
1	
1	Legend
E.	Bray to City Centre Core Bus Corridor Scheme
No.	A) R138 Stillorgan Road / R112 Fosters Avenue Three-arm Signalised Junction
	B) R138 Stillorgan Road / Booterstown Avenue Three-arm Signalised Junction
00322	
1	
	This drawing is not to be used in whole or in part other than for the intended purpose and project as defined on this drawing. Contains Irish Public Sector Data licensed under a Creative Commons Attribution 4.0 International (CCBY4.0) licence 0 5 10 15 20 25 m BAR SCALE
	Programme Title BUSCONNECTS DUBLIN CORE BUS CORRIDORS INFRASTRUCTURE WORKS
	Drawing Title

Figure 6.6 Aerial Views of Key Junctions

	Sheet Number	Status	Rev
BCIDE-JAC-ENV_TT-0013_XX_00-DR-GG-0506	6 of 14	A	M01



Declarer a: © National Transport Authority (NTA) 2023. This drawing is confidential and the copyright in it is owned by NTA. This drawing must hole either Canach copied or otherwise d. reproduced in whole or in part or used for any purpose without the prior permission of NTA. b. This drawing is to be used for the design element identified in the titlebox. Other information holenon is to be considered indicative only. The drawing is to be read in conjunction with all other relevant design drawings. c. O.S. data used for plans are priori during Drawing Surany c. O.S. data used for plans are priori during the means of the titlebox. Or the design drawings.

Metcator (Inf) (IM) as demined by US active local e. In feit NIA sector (IM) (IM) as demined by US active local e. In feit NIA sade on drawings supplied by the utility owners of drawings supplied by the utility owners end preparation of this drawing, positions should be as to proparation of this drawing, positions should be as to information and are intended of general guidance representation is made by the NIA as to the information of the apparatus. The information of the position of the apparatus. The information of the drawing position be competentiave of this which drawing positions the out of the output of the competencies of this that not rely on this information. Any labilities expressed indicating drawing and the second second second second thould not rely on this information. Any labilities

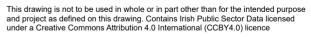
NTA but does not purport to be comprehensive or final. Recipients should not rely on the information. Nether the NTA nor any of its directors, officers, employees, agents, stakeholders or advisers make any representation or warranty as to, or accept any liability or responsibility in relation to, the adequazy, accuracy, reasonabilities or completeness of the information provided as part of finis document or any matter on which the information is based findunding but not finited to loss or dramage arising as a result of reliance by recipients on the information or any part of it. Any liabilities are hereby expressly disclamed.

()
Project Ireland 2040
Building Ireland's
Future

Rev	Date	Drn	Chk'd	App'd	Description	Client NTA Údarás Nálsiúnta Iompair National Transport Authority		Consultant				
M01	May 2023	LF	EA	GT	ISSUE FOR PHASE 4 : PLANNING			Jacobs ARUP SYSTIA				
						Date 05/05/2023	Scale @ A3 1:600	Drawn LF	Checked EA	Approve GT		
						Project Code BCIDE	Originator Code JAC	QMS Code				



- A) N11 Stillorgan Road / Trees Road Lower Four-arm Signalised Junction
- - B) N11 Stillorgan Road / R825 Lower Kilmacud Road Four-arm Junction




0	6	12	18	24	30 m

OGRAMME TITLE BUSCONNECTS DUBLIN CORE BUS CORRIDORS INFRASTRUCTURE WORKS


Figure 6.6 Aerial Views of Key Junctions

Drawing Title

Drawing File Name BCIDE-JAC-ENV_TT-0013_XX_00-DR-GG-0507	Sheet Number 7 of 14	Status A	Rev M01
		-	



A) N11 STILLORGAN ROAD / R113 LEOPARDSTOWN ROAD FOUR-ARM SIGNALISED JUNCTION



B) N11 STILLORGAN ROAD / R830 KILL LANE THREE-ARM SIGNALISED JUNCTION

Disclaimer a: © National Transport Authority (NTA) 2023. This drawing is confidential and the copyright in it is owned by NTA. This drawing must not be either leaded, copied or otherwisehout the prior permission of NTA. This drawing is to be used for the design element identified in the titlebox. Other information shown is to be considered indicative on/). The drawing is to be read in columicon with a other relevant design drawings. O. S. data used for plans are printed under © Ordnance Survey Neurober 2022/CVALS/0289389 haltonut Transport Authority, AU Neurober 2022/CVALS/0289389 haltonut Transport Authority, AU


ation. This concerning the position of apparatus shown on this is based on drawings supplied by the utility owners the trip synch score care has been the preparation of this drawing, positions should be a sproximate and are intereded for general guidance a in or representation is made by the NTA as to the in or consistence of the apparatus. The information and the position of the apparatus. The information final opparatus is subject to being altered and/or superceded ents should not rely on this information. Any liabilities the verynessly dictaimed.

NTA but does not purport to be comprehensive or final. Recipients should not rely on the information. Neither the NT nor any of 1s directors, officers, employees, agents, stakeholders or advisers make any representation or warran as to, or accorpt any liability or responsibility in relation to, the adequade, accuracy, reasonableness or complements of the information provided as part of this document or any matter or damage arising as a result of reliance by the opticipation on the information or any part of it. Any liabilities are hereby expressly disclaimed.

Rev	Date	Drn	Chk'd	App'd	Description	ΝΤΔ		Consultant		
M01	May 2023	LF	EA	GT	ISSUE FOR PHASE 4 : PLANNING				acobs SYST	ſ
						Date 05/05/2023	Scale @ A3 1:650	Drawn LF	Checked EA	Γ
						Project Code BCIDE	Originator Code JAC	QMS Code		

	GREEN NOR TH NEWPARK ALL OP ING EEN SOUTH DEAI Corn Corn Legend Bray to City Centre Core Bus Corridor Scheme A) N11 Stillorgan Road / R113 Leopardstown Road four-arm Signalised Junction B) N11 Stillorgan Road / R830 Kill Lane Three- arm Signalised Junction
	This drawing is not to be used in whole or in part other than for the intended purpose and project as defined on this drawing. Contains Irish Public Sector Data licensed under a Creative Commons Attribution 4.0 International (CCBY4.0) licence 0 6 12 18 24 30 m
	BAR SCALE Programme Title BUSCONNECTS DUBLIN
ſA	Drawing Title Figure 6.6
Approved	Aerial Views of Key Junctions

	Sheet Number	Status	Rev
BCIDE-JAC-ENV_TT-0013_XX_00-DR-GG-0508	8 of 14	A	M01



Γ	Dis	claimer		
	а.	© National Transport Authority (NTA) 2023. This drawing is		Transv
		confidential and the copyright in it is owned by NTA. This		GPS s
		drawing must not be either loaned, copied or otherwise	d.	Inform
		reproduced in whole or in part or used for any purpose without		drawin
		the prior permission of NTA.		and/or
	b.	This drawing is to be used for the design element identified in		taken
		the titlebox. Other information shown is to be considered		taken
		indicative only. The drawing is to be read in conjunction with all		only a
		other relevant design drawings.		accura
	C.	O.S. data used for plans are printed under © Ordnance Survey		drawir



Re	/ Date	Drn	Chk'd	App'd	Description	Client					rogramme Title BUSCONNECTS DUBLIN				
MO	1 May 2023	B LF	EA	GT	ISSUE FOR PHASE 4 : PLANNING	NT/				Jacobs			CORE BUS CORRIDORS INFRAS	STRUCTURE	WORKS
_		-													
	-	-					nsport Authority				Aerial Views of Key Junctions				
						Date 05/05/2023	Scale @ A3 1:650	Drawn LF	Checked EA	Approved GT			_		
-		-				Project Code BCIDE	Originator Code JAC	QMS Code			Drawing File Name BCIDE-JAC-ENV_TT-0013_XX_00-DR-GG-0509	Sheet Number 9 of 14	Status A	Rev M01	

1 prineto purt	
	ЛОН
Cabinteely	
CABINTEELY	X
States States	X

Legend

----- Bray to City Centre Core Bus Corridor Scheme



- A) N11 Bray Road / R842 Old Bray Road Four-arm Signalised Junction
- B) N11 Bray Road / Johnstown Road

I his drawing is not to be used in whole or in part other than for the intended pur	pose
and project as defined on this drawing. Contains Irish Public Sector Data license	ed
under a Creative Commons Attribution 4.0 International (CCBY4.0) licence	

0	6	12	18	24	30 m				
BAR SCALE									



B) N11 BRAY ROAD SOUTHBOUND / WYATTVILLE LINK ROAD INTERCHANGE ARRANGEMENT

Disclaimer © National Transpa-confidential and the drawing must t Authority (NTA) 2023. This dra Authority (NTA) 2023. This drawing is opyright in it is owned by NTA. This

cator Grid (ITM) as defined by OSi active local e. The

NTA but doe Recipients s nor any of its



Rev	Date	Drn	Chk'd	App'd	Description	Client	Client		Consultant			
M01	May 2023	LF	EA	GT	ISSUE FOR PHASE 4 : PLANNING	Údarás Náisiúnta Iompair National Transport Authority			Jacobs ARUP SYSTIA			
						Date 05/05/2023	Scale @ A3 1:700	Drawn LF	Checked EA	Approved GT		
						Project Code BCIDE	Originator Code JAC	QMS Code				

	NI 1 LOU GH LINS TOWN
1.	
T	Legend
	Bray to City Centre Core Bus Corridor Scheme
	A) N11 Bray Road / Druids Glen Road Junction

- B) N11 Bray Road Southbound / Wyattville Link Road Interchange Arrangement

This drawing is not to be used in whole or in part other than for the intended purpose and project as defined on this drawing. Contains Irish Public Sector Data licensed under a Creative Commons Attribution 4.0 International (CCBY4.0) licence

0	7	14	21	28	35 m	
		BAR S	SCALE			

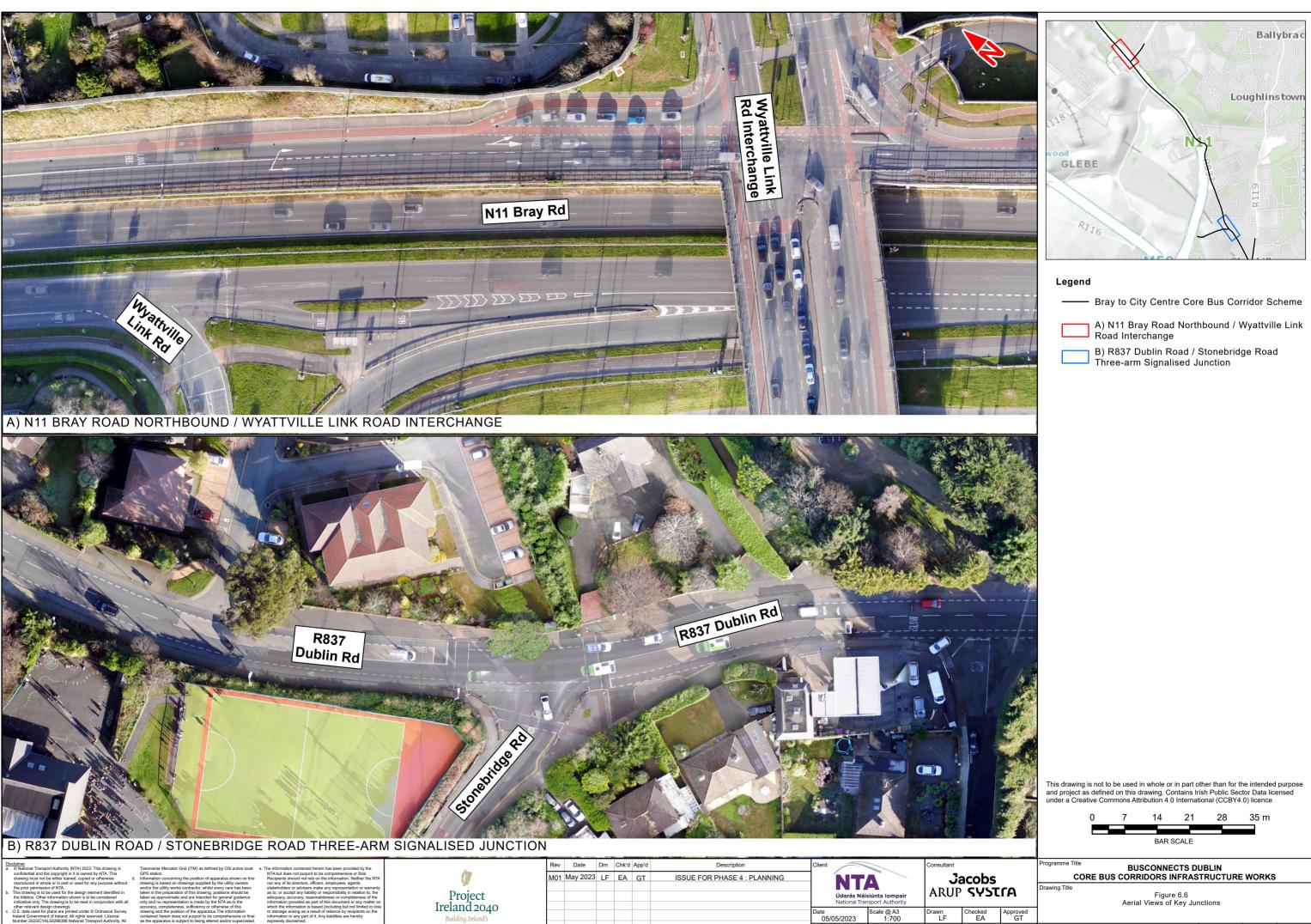
Title BUSCONNECTS DUBLIN CORE BUS CORRIDORS INFRASTRUCTURE WORKS rogramme Title

C	٢	ſ	J	

Drawing Title

Figure 6.6
Aerial Views of Key Junctions

Drawing File Name BCIDE-JAC-ENV_TT-0013_XX_00-DR-GG-0510	Sheet Number 10 of 14	Status A	Rev M01





Building Ireland's Future

Rev	Date	Drn	Chk'd	App'd	Description	Client		Consultant		
M01	May 2023	LF	EA	GT	ISSUE FOR PHASE 4 : PLANNING		siúnta lompair nsport Authority		acobs SYST	ſ
						Date 05/05/2023	Scale @ A3 1:700	Drawn LF	Checked EA	A
						Project Code BCIDE	Originator Code JAC	QMS Code		

	Sheet Number		Rev
BCIDE-JAC-ENV_TT-0013_XX_00-DR-GG-0511	11 of 14	A	M01





B) R119 DUBLIN ROAD / OLCOVAR PRIORITY JUNCTION ARRANGEMENT

isclaimer © National Tra t Authority (NTA) 2023 This confidential and the copyright in it is owned by NTA. This

Ô Project Ireland 2040 Building Ireland's Future

Rev	Date	Drn	Chk'd	App'd	Description	Client		Consultant	
M01	May 2023	LF	EA	GT	ISSUE FOR PHASE 4 : PLANNING		siúnta lompair nsport Authority		acobs SYST
						Date 05/05/2023	Scale @ A3 1:650	Drawn LF	Checked EA
						Project Code BCIDE	Originator Code JAC	QMS Code	

This drawing is not to be used in whole or in part other than for the intended purpose and project as defined on this drawing. Contains Irish Public Sector Data licensed under a Creative Commons Attribution 4.0 International (CCBY4.0) licence



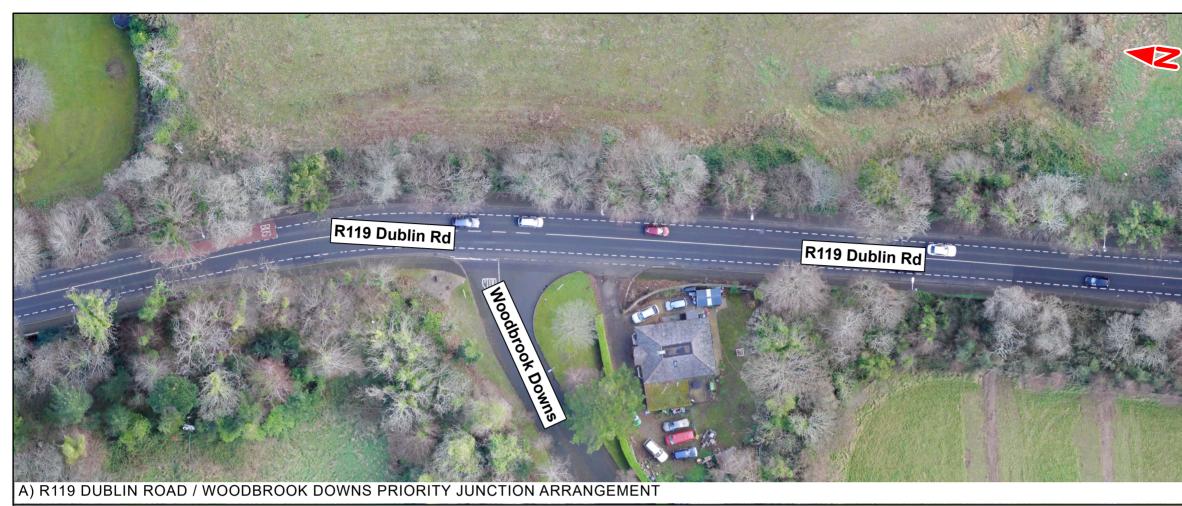
Programme Title Title BUSCONNECTS DUBLIN CORE BUS CORRIDORS INFRASTRUCTURE WORKS

Figure 6.6 Aerial Views of Key Junctions

C	ſA
	Approved GT

Drawing Title

au -				
	Drawing File Name BCIDE-JAC-ENV_TT-0013_XX_00-DR-GG-0512	Sheet Number 12 of 14	Status A	Rev M01



R761 Dublin Rd R761 Dublin Rd T Connaught Ave 0%

B) R761 DUBLIN ROAD/OLD CONNAUGHT AVENUE/CORKE ABBEY AVENUE JUNCTION

Confiden



Rev	Date	Drn	Chk'd	App'd	Description	Client		Consultant			Programme Title BUSCONNECTS DUBLIN				
M01	May 2023	LF	EA	GT	ISSUE FOR PHASE 4 : PLANNING	- NT	Jacobs			CORE BUS CORRIDORS INFRA	STRUCTURE	WORKS	3		
							Údarás Nálsiúnta Iompair National Transport Authority		Drawing Title Figure 6.6 Aerial Views of Key Ju	unctions					
						Date 05/05/2023	Scale @ A3 1:650			Approved GT]				
						Project Code BCIDE	Originator Code JAC	QMS Code			Drawing File Name BCIDE-JAC-ENV_TT-0013_XX_00-DR-GG-0513	Sheet Number 13 of 14	Status A	Rev M01	

ASKE	CORK LITTLE
	2 t
Read of the second seco	t
5 Bray North	CC
1426	

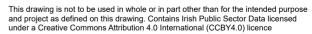
Legend

----- Bray to City Centre Core Bus Corridor Scheme



0.

A) R119 Dublin Road / Woodbrook Downs Priority Junction Arrangement B) R761 Dublin Road/Old Connaught Avenue/ Corke Abbey Avenue junction








confidential and the copyright in it is owned by NTA. This drawing must not be either leaned, copied or otherwise of the prior permission of NTA. The prior permission of NTA. The prior permission of NTA. The prior permission of NTA. The second second second second second second the titlebac. Other information shown is to be considered indicative only. The drawing is to be considered indicative only. The drawing is to be considered to S. data used for plans are printed under 0. Ordnance Survey Number 2023/CVALE0203588 National Trimsport Authority, AI elevations are interest and relate to CSI Good Model	Transverse Mercator Grid (ITM) as defined by OSI active local GPS station. Information concerning the position of apparatus shown on this drawing is based on drawings supplied by the utility owners and/or the utility works contractor, whilst every care have been approximately on the information. Neither the NTA transverse Mercator of this drawing, positions should be only and no representation is made by the NTA as to be accuracy, completeness, sufficiency or otherwise of this contained herein does not purport to be comprehensive or final only and no representation is made by the NTA as to be information position of the sufficiency or otherwise of this contained herein does not purport to be comprehensive or final as the apparatus is sufficient being lattered and/or supervised. Re hereby expressly disclaimed.	â	Rev	Date	Drn (Chk'd App'd	Description	Client		Consultant			
		Recipients should not rely on the information. Neither the NTA nor any of its directors, differse, employees, agents, stakeholders or advisers make any representation or warranty as to, or accept any liability or responsibility in relation to, the adequacy, accuracy, reasonableness or completeness of the information provided as part of this document or any matter on	Project	M01 May 2		May 2023 LF		ISSUE FOR PHASE 4 : PLANNING	Údarás Náisiúnta Iompair National Transport Authority		Jacobs ARUP SYSTIA		
		or damage arising as a result of reliance by recipients on the information or any part of it. Any liabilities are hereby	Ireland 2040 Building Ireland's Future						Date 05/05/2023	Scale @ A3 1:600	Drawn LF	Checked EA	Approved GT
									Project Code BCIDE	Originator Code JAC	QMS Code		

-	t t							
	5 Bray North CORK							
	HT GREAT							
	Legend							
	Bray to City Centre Core Bus Corridor Scheme A) R761 Dublin Road / Chapel Lane Priority							
4	Junction Arrangement							

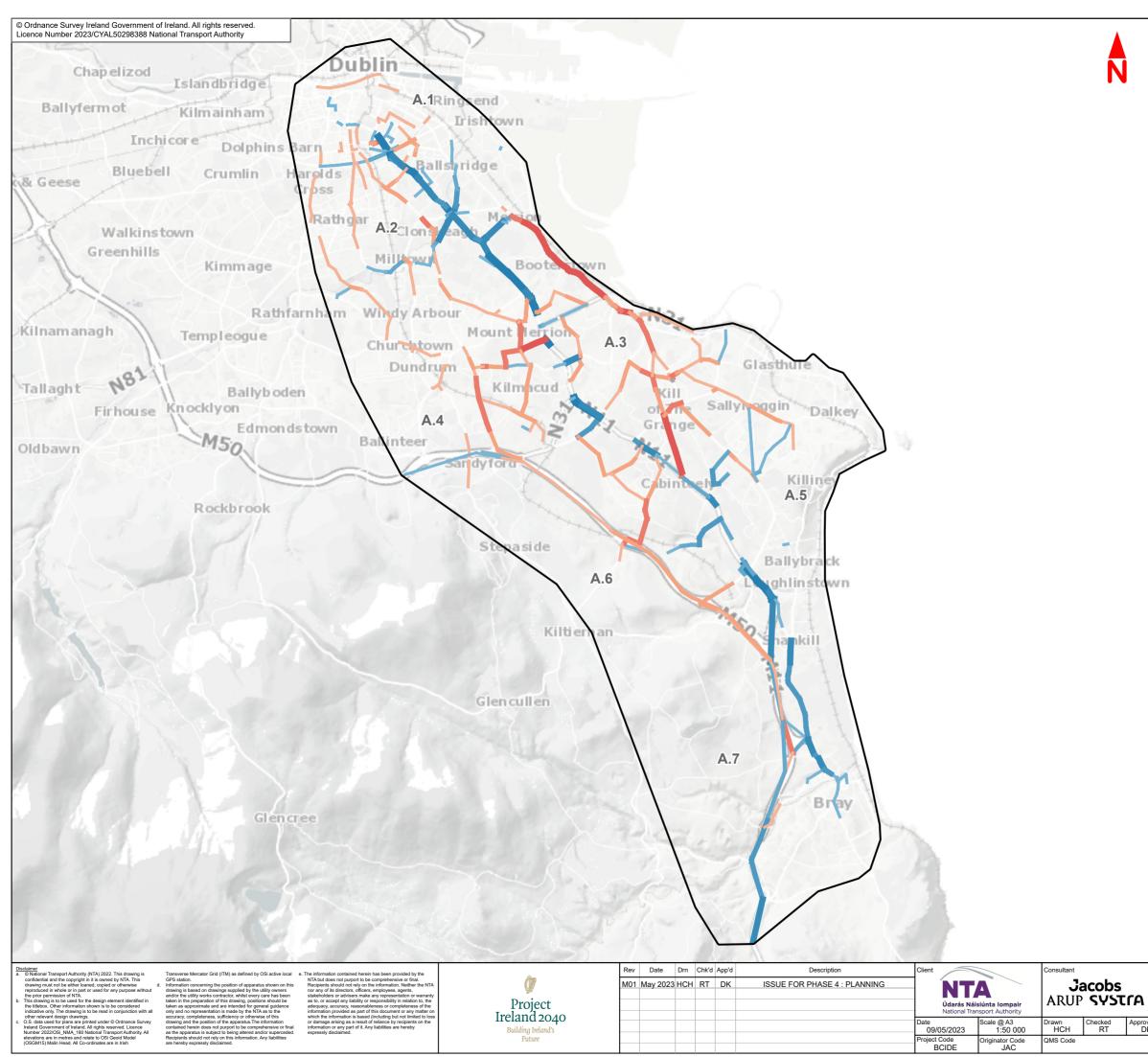
This drawing is not to be used in whole or in part other than for the intended purpose and project as defined on this drawing. Contains Irish Public Sector Data licensed under a Creative Commons Attribution 4.0 International (CCBY4.0) licence

	0 6 12 18 24 30 m							
BAR SCALE								
Programme Title BUSCONNECTS DUBLIN CORE BUS CORRIDORS INFRASTRUCTURE WORKS								
Drawing Title Figure 6.6 Aerial Views of Key Junctions								
	Drawing File Name Sheet Number Status Rev BCIDE-JAC-ENV_TT-0013_XX_00-DR-GG-0514 14 of 14 A M01							


6.7 Flow Difference on Road Links 2028 Opening Year DoMinimum vs DoSomething AM Peak Hour








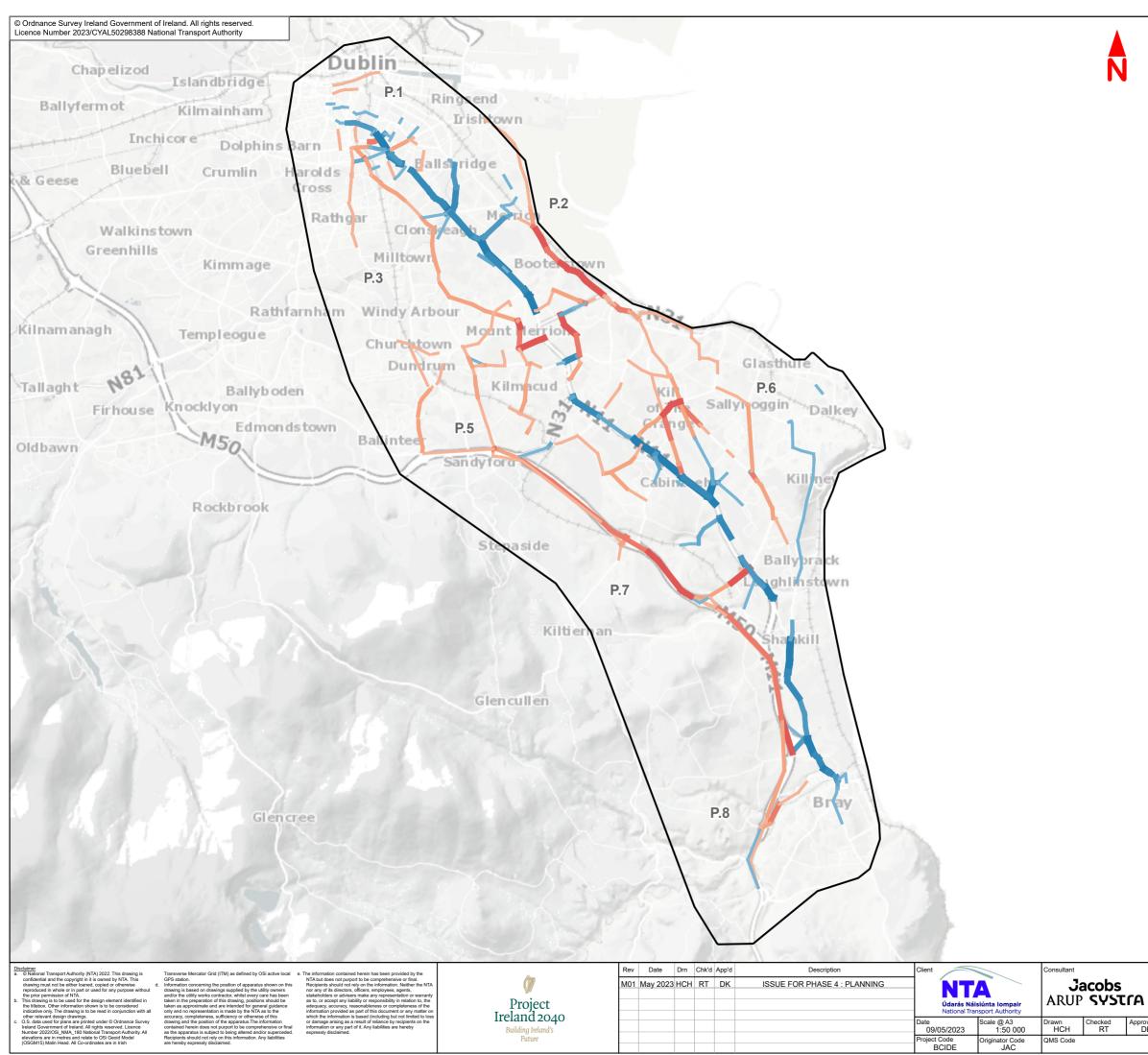




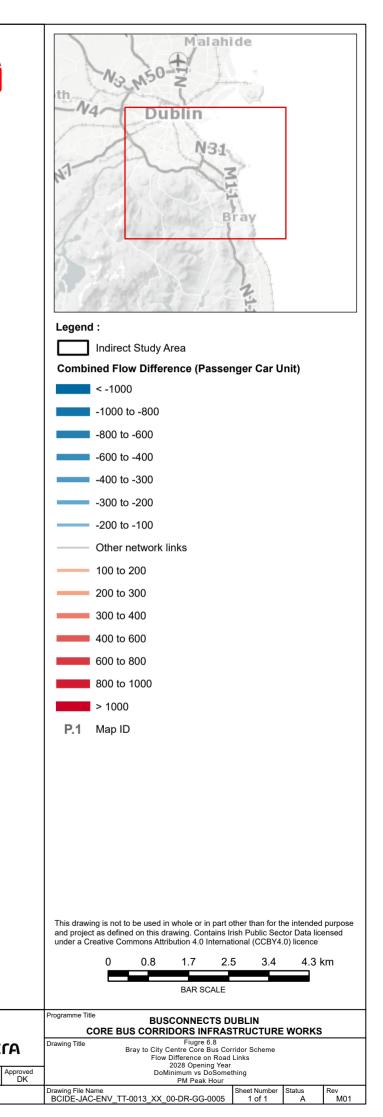
6.8 Flow Difference on Road Links 2028 Opening Year DoMinimum vs DoSomething PM Peak Hour







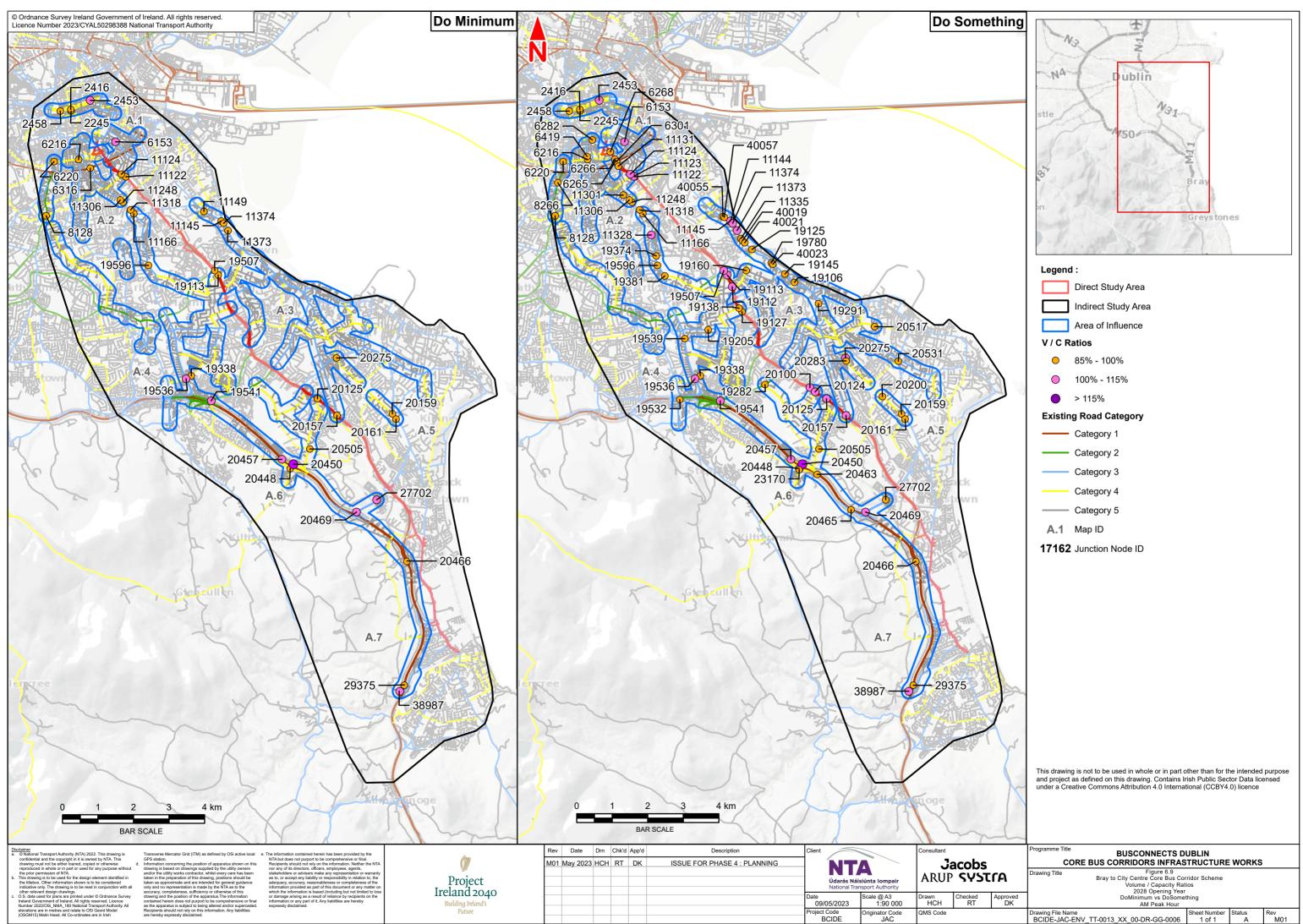




6.9 Volume/Capacity Ratios 2028 Opening Year DoMinimum vs DoSomething AM Peak Hour





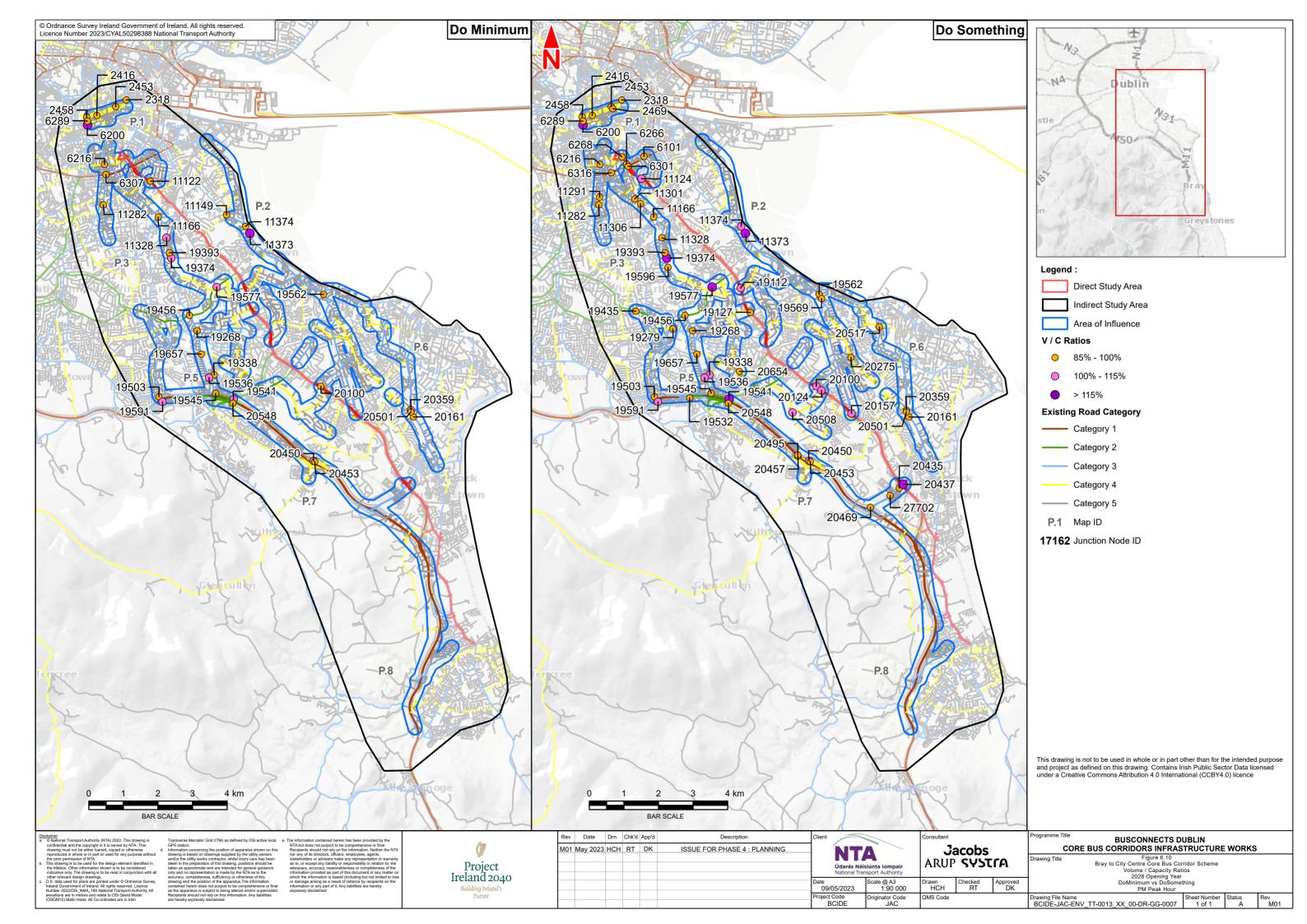


Drawing File Name	Sheet Number	Status	Rev
BCIDE-JAC-ENV_TT-0013_XX_00-DR-GG-0006	1 of 1	A	M

6.10 Volume/Capacity Ratios 2028 Opening Year DoMinimum vs DoSomething PM Peak Hour



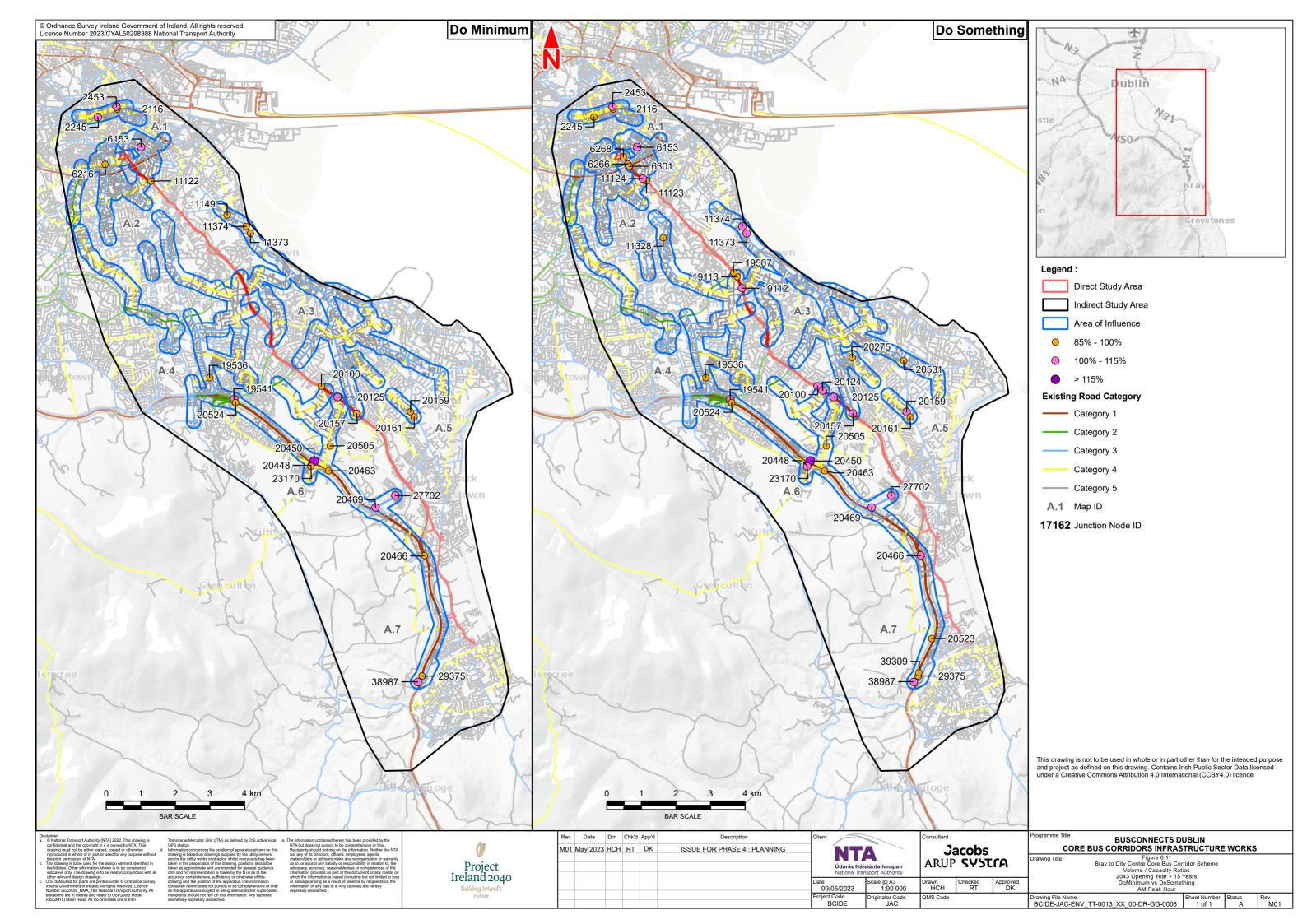





6.11 Volume/Capacity Ratios 2043 Opening Year + 15 Years DoMinimum vs DoSomething AM Peak Hour



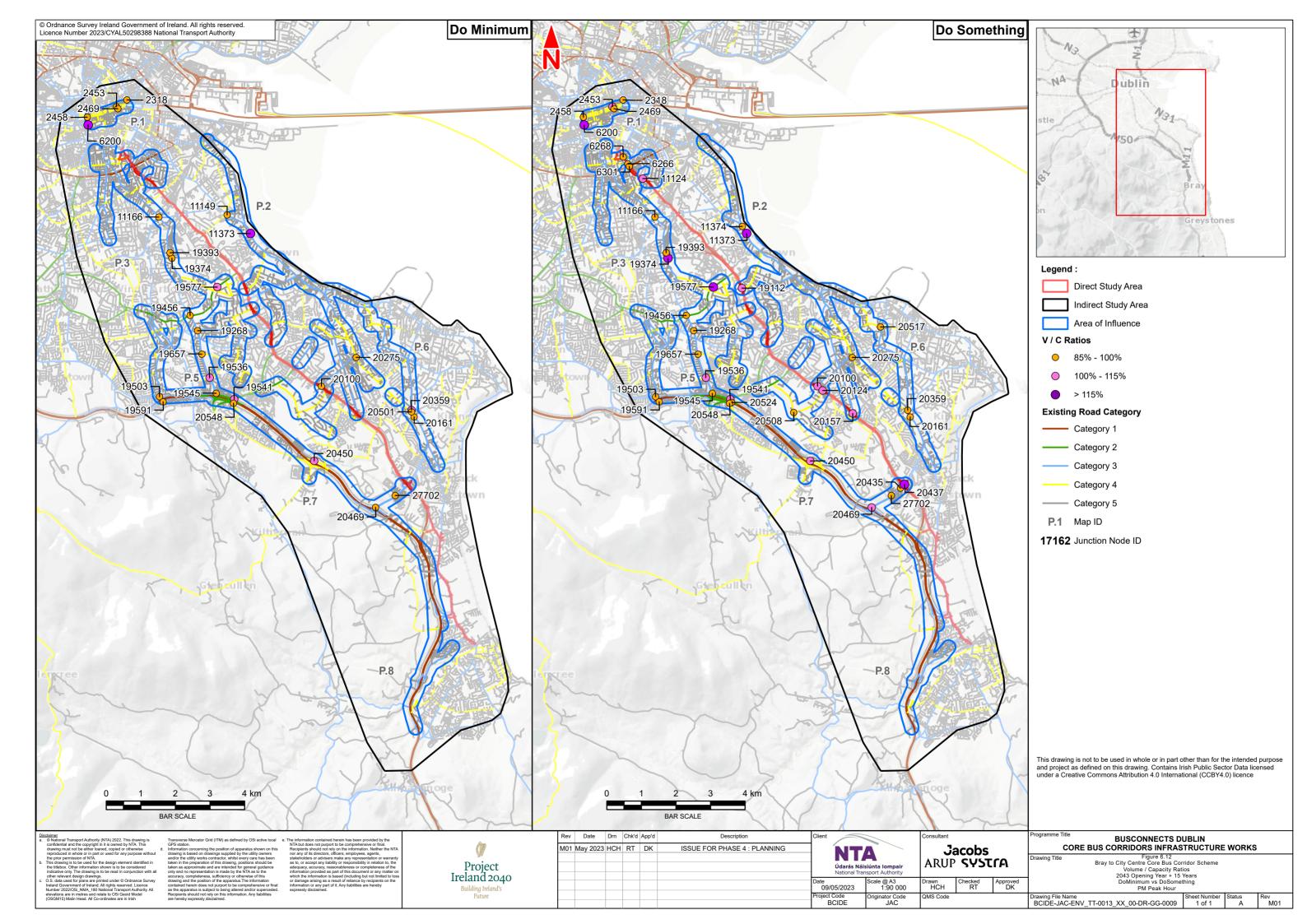




6.12 Volume/Capacity Ratios 2043 Opening Year + 15 Years DoMinimum vs DoSomething PM Peak Hour



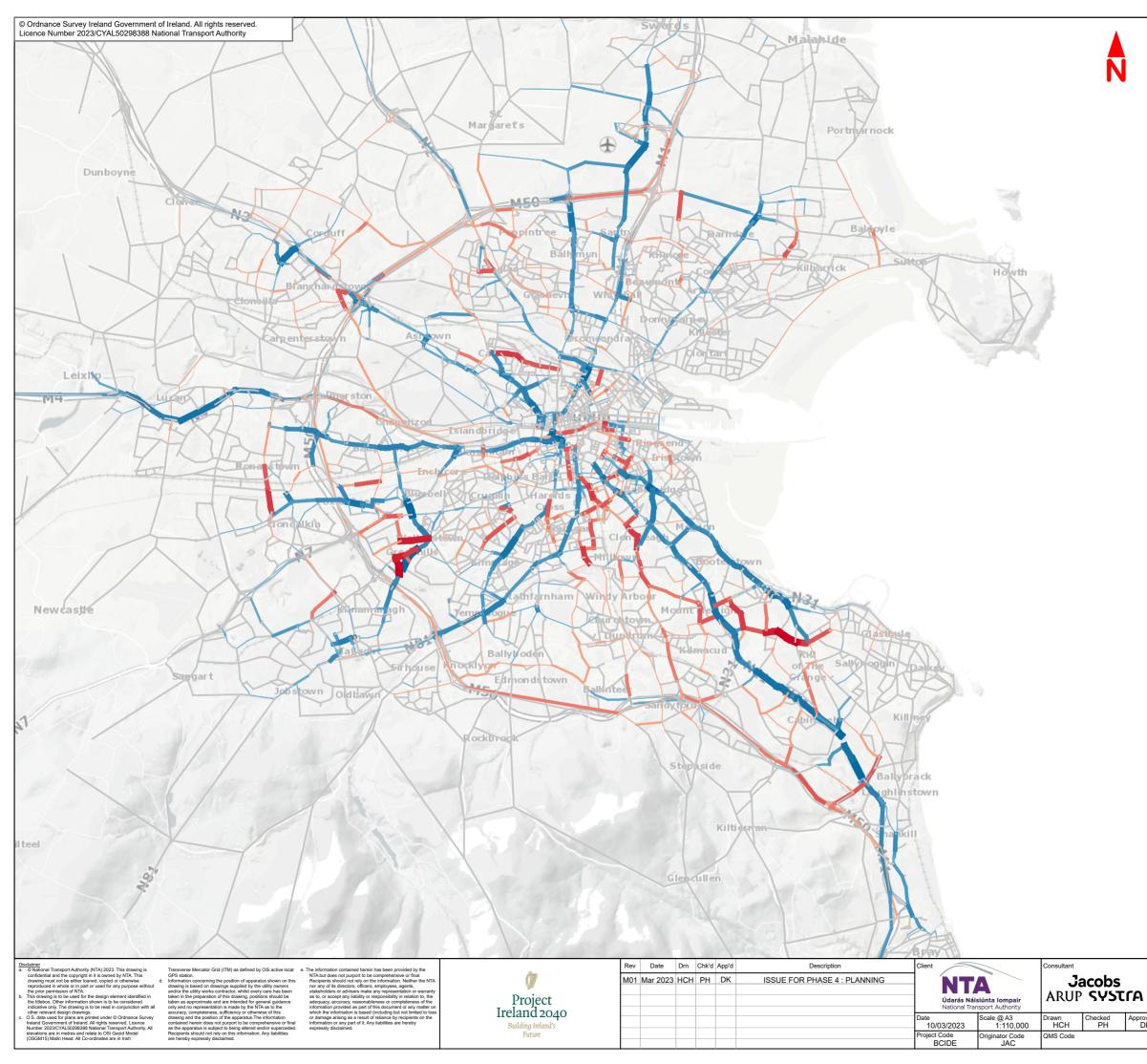





6.13 Flow Distribution 2028 Post Construction Scenario (AM) All Core Bus Corridors








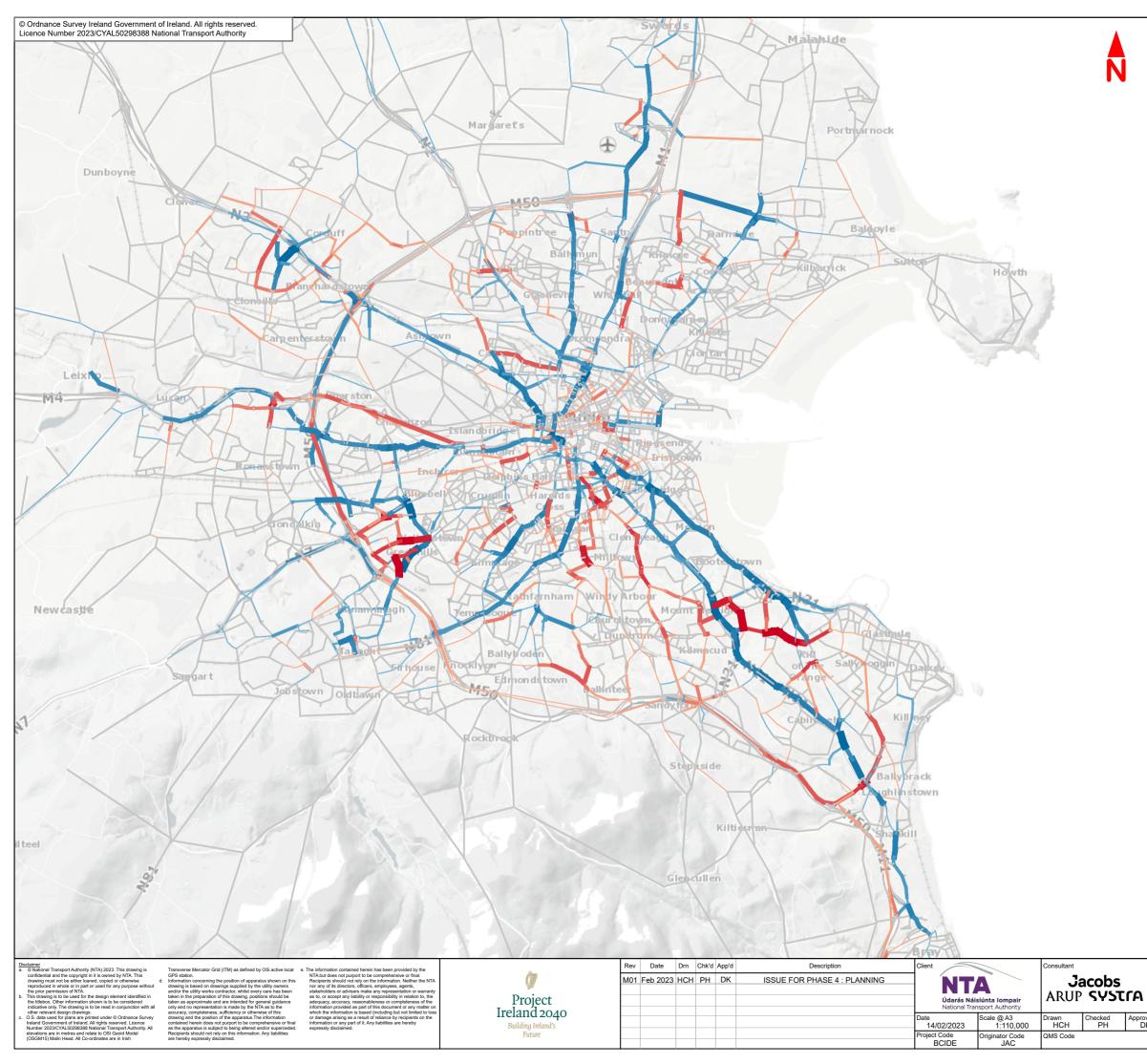





6.14 Flow Distribution 2028 Post Construction Scenario (PM) All Core Bus Corridors









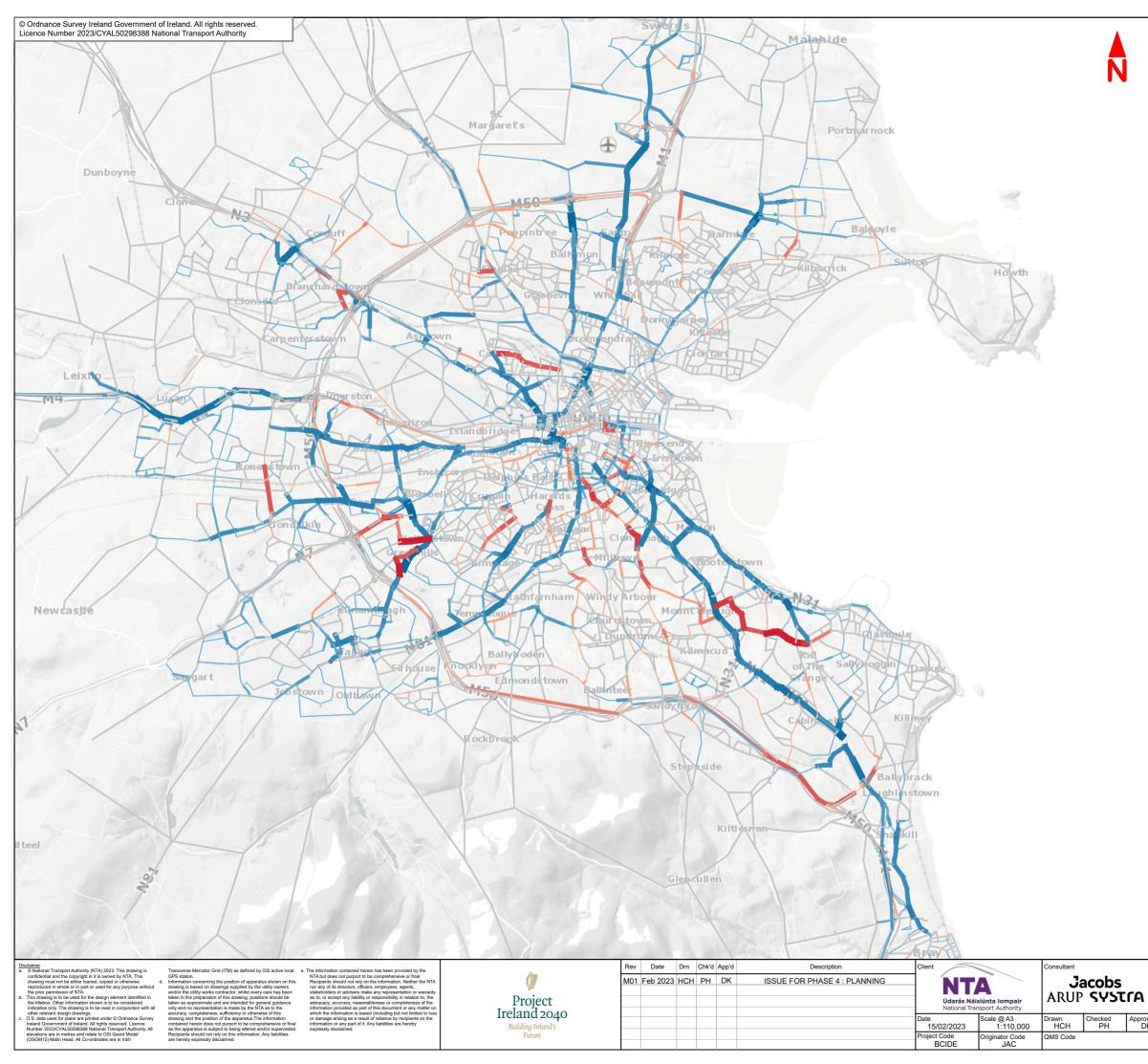


Drawing File Name Sheet Number BCIDE-JAC-PMG_ZZ-0000_XX_00-DR-GG-0002 1 of 1 Status A Rev M01


6.15 Flow Distribution 2043 Post Construction Scenario (AM) All Core Bus Corridors











6.16 Flow Distribution 2043 Post Construction Scenario (PM) All Core Bus Corridors





